_	
OWNERS' S	TATEMENT:
	AT WE ARE THE ONLY OWNERS OF AND HOLDERS OF
A SECURITY INTEREST	IN THE REAL PROPERTY
SUBDIVIDED AND SHOW	MN ON THIS MAP, AND DO HEREBY CONSENT TO THE CORDATION OF THIS MAP ENTITLED "FINAL MAP 10062."
	WE, THE UNDERSIGNED, HAVE CAUSED THIS STATEMENT
TO BE EXECUTED.	WE, THE UNDERSIGNED, HAVE GROSED THIS STATEMENT
OWNER:	
MW540DEHA LP, A CA	ALIFORNIA LIMITED PARTNERSHIP, FORMERLY KNOWN AS
	CALIFORNIA LIMITED LIABILITY COMPANY
	LC, A CALIFORNIA LIMITED LIABILITY COMPANY,
ITS GENERAL PARTNE	R ELA
BY: THOMAS F. MURF	PHY, MANAGER BY: EMMET BRENDAN WARD, MANAGER
DI. HIOMAS P. MOR	TH, MANAGEN DI. EMIMET BRENDAN WARD, MANAGEN
BENEFICIARY: PREF	REPUBIC BANK )
heard	Plana
Run A T	SOF SCALLED MONTON DATES
SIGNED	PRINTED NAME TITLE
SIGNED	FRINTED NAME ITTLE
OWNER'S ACK	(NOWLEDGMENT:
	OTHER OFFICER COMPLETING THIS CERTIFICATE VERIFIES ONLY THE DUAL WHO SIGNED THE DOCUMENT TO WHICH THIS CERTIFICATE IS
	E TRUTHFULNESS, ACCURACY OR VALIDITY OF THAT DOCUMENT.
فللمان المستجد والمستجل ويستخلف والمستجل والمستجل المنتيا ويستحدها	
STATE OF Calfor	
COUNTY OF <u>San Fr</u> ON <u>January 21,203</u>	rancisco
BEFORE ME,	
	ED THOMAS F. MURPHY
	ON THE BASIS OF SATISFACTORY EVIDENCE TO BE THE
PERSON(S) WHOSE NA	AME(S) IS/ARE SUBSCRIBED TO THE WITHIN INSTRUMENT
	TO ME THAT HE/SHE/THEY EXECUTED THE SAME IN
	IORIZED CAPACITY(IES), AND THAT BY HIS/HER/THEIR E INSTRUMENT THE PERSON(S), OR THE ENTITY UPON
	E PERSON(S) ACTED, EXECUTED THE INSTRUMENT.
	NALTY OF PERJURY UNDER THE LAWS OF THE STATE
	THE FOREGOING PARAGRAPH IS TRUE AND CORRECT.
WITNESS MY HAND AN	
	Y OTHORE SERE
SIGNATURE	
PRINTED NAME	1 Cathy Bront
(SEAL OPTIONAL IF TH	HE FOLLOWING IS COMPLETED)
PRINCIPAL COUNTY O	F BUSINESS San Francisco
	March 19, 2022
COMMISSION NUMBER	2231761
OWNER'S ACK	(NOWLEDGMENT:
	OTHER OFFICER COMPLETING THIS CERTIFICATE VERIFIES ONLY THE DUAL WHO SIGNED THE DOCUMENT TO WHICH THIS CERTIFICATE IS
	E TRUTHFULNESS, ACCURACY OR VALIDITY OF THAT DOCUMENT.
STATE OF Califo	
COUNTY OF <u>San</u>	
	why Brant, NOTARY PUBLIC,
······	ED EMMET BRENDAN WARD
	ON THE BASIS OF SATISFACTORY EVIDENCE TO BE THE
PERSON(S) WHOSE N	AME(S) IS/ARE SUBSCRIBED TO THE WITHIN INSTRUMENT
	TO ME THAT HE/SHE/THEY EXECUTED THE SAME IN
SIGNATURF(S) ON TH	IORIZED CAPACITY(IES), AND THAT BY HIS/HER/THEIR E INSTRUMENT THE PERSON(S), OR THE ENTITY UPON
	E PERSON(S) ACTED, EXECUTED THE INSTRUMENT.
	NALTY OF PERJURY UNDER THE LAWS OF THE STATE
	THE FOREGOING PARAGRAPH IS TRUE AND CORRECT.
WITNESS MY HAND AN	• • • • • • • • • • • • • • • • • • • •
SIGNATURE	
PRINTED NAME	Carly Byent
	HE FOLLOWING IS COMPLETED)
(SEAL OPTIONAL IF TH	
(SEAL OPTIONAL IF TH PRINCIPAL COUNTY O	F BUSINESS <u>Sonfrancisco</u>
(SEAL OPTIONAL IF TH PRINCIPAL COUNTY O	F BUSINESS <u>Sontrancisco</u> March 19 2022
(SEAL OPTIONAL IF TH PRINCIPAL COUNTY O COMMISSION EXPIRES	March 19 2022
(SEAL OPTIONAL IF TH PRINCIPAL COUNTY O COMMISSION EXPIRES COMMISSION NUMBER	March 19 2022 2231761
(SEAL OPTIONAL IF TH PRINCIPAL COUNTY O COMMISSION EXPIRES COMMISSION NUMBER	March 19 2022 2231761
(SEAL OPTIONAL IF TH PRINCIPAL COUNTY O COMMISSION EXPIRES COMMISSION NUMBER SURVEYOR'	S STATEMENT:
(SEAL OPTIONAL IF TH PRINCIPAL COUNTY O COMMISSION EXPIRES COMMISSION NUMBER SURVEYOR' THIS MAP WAS PREPA	March 19 2022 2231761
(SEAL OPTIONAL IF TH PRINCIPAL COUNTY O COMMISSION EXPIRES COMMISSION NUMBER <b>SURVEY IN CONFORM</b> LOCAL ORDINANCE, A	S STATEMENT: ARED BY ME, OR UNDER MY DIRECTION, AND IS BASED UPON A FIELD ANCE WITH THE REQUIREMENTS OF THE SUBDIVISION MAP ACT AND T THE REQUEST OF EMMET WARD IN MARCH OF OF 2014. I HEREBY
(SEAL OPTIONAL IF TH PRINCIPAL COUNTY O COMMISSION EXPIRES COMMISSION NUMBER SURVEY IN NUMBER SURVEY IN CONFORMA LOCAL ORDINANCE, A STATE THAT ALL THE	S STATEMENT: ARED BY ME, OR UNDER MY DIRECTION, AND IS BASED UPON A FIELD ANCE WITH THE REQUIREMENTS OF THE SUBDIVISION MAP ACT AND THE REQUEST OF EMMET WARD IN MARCH OF OF 2014. I HEREBY MONUMENTS ARE OF THE CHARACTER AND OCCUPY THE
(SEAL OPTIONAL IF TH PRINCIPAL COUNTY O COMMISSION EXPIRES COMMISSION NUMBER SURVEY IN CONFORMA LOCAL ORDINANCE, A STATE THAT ALL THE POSITIONS INDICATED	S STATEMENT: ARED BY ME, OR UNDER MY DIRECTION, AND IS BASED UPON A FIELD ANCE WITH THE REQUIREMENTS OF THE SUBDIVISION MAP ACT AND T THE REQUEST OF EMMET WARD IN MARCH OF OF 2014. I HEREBY MONUMENTS ARE OF THE CHARACTER AND OCCUPY THE AND THAT THE MONUMENTS ARE SUFFICIENT TO ENABLE
(SEAL OPTIONAL IF TH PRINCIPAL COUNTY O COMMISSION EXPIRES COMMISSION NUMBER SURVEY IN CONFORMA LOCAL ORDINANCE, A STATE THAT ALL THE POSITIONS INDICATED THE SURVEY TO BE F	<b>S STATEMENT:</b> ARED BY ME, OR UNDER MY DIRECTION, AND IS BASED UPON A FIELD ANCE WITH THE REQUIREMENTS OF THE SUBDIVISION MAP ACT AND T THE REQUEST OF EMMET WARD IN MARCH OF OF 2014. I HEREBY MONUMENTS ARE OF THE CHARACTER AND OCCUPY THE AND THAT THE MONUMENTS ARE SUFFICIENT TO ENABLE RETRACED, AND THAT THIS FINAL MAP SUBSTANTIALLY
(SEAL OPTIONAL IF TH PRINCIPAL COUNTY O COMMISSION EXPIRES COMMISSION NUMBER SURVEYOR THIS MAP WAS PREPA SURVEY IN CONFORMA LOCAL ORDINANCE, A STATE THAT ALL THE POSITIONS INDICATED THE SURVEY TO BE F CONFORMS TO THE C	<b>S STATEMENT:</b> ARED BY ME, OR UNDER MY DIRECTION, AND IS BASED UPON A FIELD ANCE WITH THE REQUIREMENTS OF THE SUBDIVISION MAP ACT AND T THE REQUEST OF EMMET WARD IN MARCH OF OF 2014. I HEREBY MONUMENTS ARE OF THE CHARACTER AND OCCUPY THE AND THAT THE MONUMENTS ARE SUFFICIENT TO ENABLE RETRACED, AND THAT THIS FINAL MAP SUBSTANTIALLY
(SEAL OPTIONAL IF TH PRINCIPAL COUNTY O COMMISSION EXPIRES COMMISSION NUMBER SURVEY IN NUMBER THIS MAP WAS PREPA SURVEY IN CONFORMA LOCAL ORDINANCE, A STATE THAT ALL THE POSITIONS INDICATED THE SURVEY TO BE F CONFORMS TO THE C	<b>S STATEMENT:</b> ARED BY ME, OR UNDER MY DIRECTION, AND IS BASED UPON A FIELD ANCE WITH THE REQUIREMENTS OF THE SUBDIVISION MAP ACT AND T THE REQUEST OF EMMET WARD IN MARCH OF OF 2014. I HEREBY MONUMENTS ARE OF THE CHARACTER AND OCCUPY THE AND THAT THE MONUMENTS ARE SUFFICIENT TO ENABLE RETRACED, AND THAT THIS FINAL MAP SUBSTANTIALLY CONDITIONALLY APPROVED TENTATIVE MAP.
(SEAL OPTIONAL IF TH PRINCIPAL COUNTY O COMMISSION EXPIRES COMMISSION NUMBER SURVEY IN NUMBER SURVEY IN CONFORMA LOCAL ORDINANCE, A STATE THAT ALL THE POSITIONS INDICATED THE SURVEY TO BE F CONFORMS TO THE C	<b>S STATEMENT:</b> ARED BY ME, OR UNDER MY DIRECTION, AND IS BASED UPON A FIELD ANCE WITH THE REQUIREMENTS OF THE SUBDIVISION MAP ACT AND T THE REQUEST OF EMMET WARD IN MARCH OF OF 2014. I HEREBY MONUMENTS ARE OF THE CHARACTER AND OCCUPY THE AND THAT THE MONUMENTS ARE SUFFICIENT TO ENABLE RETRACED, AND THAT THIS FINAL MAP SUBSTANTIALLY CONDITIONALLY APPROVED TENTATIVE MAP.
(SEAL OPTIONAL IF TH PRINCIPAL COUNTY O COMMISSION EXPIRES COMMISSION NUMBER SURVEY IN CONFORMA LOCAL ORDINANCE, A STATE THAT ALL THE POSITIONS INDICATED THE SURVEY TO BE F CONFORMS TO THE C DATE:	<b>S STATEMENT:</b> ARED BY ME, OR UNDER MY DIRECTION, AND IS BASED UPON A FIELD ANCE WITH THE REQUIREMENTS OF THE SUBDIVISION MAP ACT AND ANCE WITH THE REQUIREMENTS OF THE SUBDIVISION MAP ACT AND THE REQUEST OF EMMET WARD IN MARCH OF OF 2014. I HEREBY MONUMENTS ARE OF THE CHARACTER AND OCCUPY THE AND THAT THE MONUMENTS ARE SUFFICIENT TO ENABLE RETRACED, AND THAT THIS FINAL MAP SUBSTANTIALLY CONDITIONALLY APPROVED TENTATIVE MAP. ANUARY 28, 2020 M ZZAMM
(SEAL OPTIONAL IF TH PRINCIPAL COUNTY O COMMISSION EXPIRES COMMISSION NUMBER SURVEY IN CONFORMA LOCAL ORDINANCE, A STATE THAT ALL THE POSITIONS INDICATED THE SURVEY TO BE F CONFORMS TO THE C DATE:	<b>S STATEMENT:</b> ARED BY ME, OR UNDER MY DIRECTION, AND IS BASED UPON A FIELD ANCE WITH THE REQUIREMENTS OF THE SUBDIVISION MAP ACT AND T THE REQUEST OF EMMET WARD IN MARCH OF OF 2014. I HEREBY MONUMENTS ARE OF THE CHARACTER AND OCCUPY THE AND THAT THE MONUMENTS ARE SUFFICIENT TO ENABLE RETRACED, AND THAT THIS FINAL MAP SUBSTANTIALLY CONDITIONALLY APPROVED TENTATIVE MAP.

### BENEFICIARY'S ACKNOWLEDGMENT:

A NOTARY PUBLIC OR OTHER OFFICER COMPLETING THIS CERTIFICATE VERIFIES ONLY THE IDENTITY OF THE INDIVIDUAL WHO SIGNED THE DOCUMENT TO WHICH THIS CERTIFICATE IS ATTACHED, AND NOT THE TRUTHFULNESS, ACCURACY OR VALIDITY OF THAT DOCUMENT.

STATE OF CALIFORNIA COUNTY OF SAN FRANCISCO ON JANUARY 24, 2020 BEFORE ME. ROBERT DE VERE HUNT PERSONALLY APPEARED RICHARD A. ISRAEL

WHO PROVED TO ME ON THE BASIS OF SATISFACTORY EVIDENCE TO BE THE PERSON(S) WHOSE NAME(S) IS/ARE SUBSCRIBED TO THE WITHIN INSTRUMENT AND ACKNOWLEDGED TO ME THAT HE/SHE/THEY EXECUTED THE SAME IN HIS/HER/THEIR AUTHORIZED CAPACITY(IES), AND THAT BY HIS/HER/THEIR SIGNATURE(S) ON THE INSTRUMENT THE PERSON(S), OR THE ENTITY UPON BEHALF OF WHICH THE PERSON(S) ACTED, EXECUTED THE INSTRUMENT.

I CERTIFY UNDER PENALTY OF PERJURY UNDER THE LAWS OF THE STATE OF CALIFORNIA THAT THE FOREGOING PARAGRAPH IS TRUE AND CORRECT WITNESS MY HAND AND OFFICIAL SEAL

SIGNATURE RAL HUST PRINTED NAME ROBERT DE VERE HUNT (SEAL OPTIONAL IF THE FOLLOWING IS COMPLETED) PRINCIPAL COUNTY OF BUSINESS SAN FRANCISCO COMMISSION EXPIRES MARCH 13, 2023 COMMISSION NUMBER 2277332

## TAX STATEMENT:

I, ANGELA CALVILLO, CLERK OF THE BOARD OF SUPERVISORS OF THE CITY AND COUNTY OF SAN FRANCISCO, STATE OF CALIFORNIA, DO HEREBY STATE THAT THE SUBDIVIDER HAS FILED A STATEMENT FROM THE TREASURER AND TAX COLLECTOR OF THE CITY AND COUNTY OF SAN FRANCISCO, SHOWING THAT ACCORDING TO THE RECORDS OF HIS OR HER OFFICE THERE ARE NO LIENS AGAINST THIS SUBDIVISION OR ANY PART THEREOF FOR UNPAID STATE, COUNTY, MUNICIPAL OR LOCAL TAXES, OR SPECIAL ASSESSMENTS COLLECTED AS TAXES.

DATED \_\_\_\_\_ DAY OF \_\_\_\_\_

CLERK OF THE BOARD OF SUPERVISORS CITY AND COUNTY OF SAN FRANCISCO STATE OF CALIFORNIA

# CLERK'S STATEMENT:

I. ANGELA CALVILLO, CLERK OF THE BOARD OF SUPERVISORS OF THE CITY AND COUNTY OF SAN FRANCISCO, STATE OF CALIFORNIA, HEREBY STATE THAT SAID BOARD OF SUPERVISORS BY ITS MOTION NO. \_\_\_\_\_ ADOPTED 20\_\_\_\_, APPROVED THIS MAP ENTITLED "FINAL MAP 10062." IN TESTIMONY WHEREOF, I HAVE HEREUNTO SUBSCRIBED MY HAND AND CAUSED THE SEAL OF THE OFFICE TO BE AFFIXED.

> BY: CLERK OF THE BOARD OF SUPERVISORS

\_, NOTARY PUBLIC,

DATE: \_\_\_\_

CITY AND COUNTY OF SAN FRANCISCO, STATE OF CALIFORNIA

## BOARD OF SUPERVISORS' APPROVAL:

\_\_\_, 20\_\_\_, THE BOARD OF SUPERVISORS OF THE CITY AND ON \_\_\_\_\_ COUNTY OF SAN FRANCISCO, STATE OF CALIFORNIA, APPROVED AND PASSED MOTION NO. \_\_\_\_\_, A COPY OF WHICH IS ON FILE IN THE OFFICE OF THE BOARD OF SUPERVISORS IN FILE NO.

#### **APPROVALS:** THIS MAP IS APPROVED THIS \_\_\_\_\_ DAY OF \_\_\_\_\_ . 20\_\_\_\_ BY ORDER NO. DATE: BY: MOHAMMED NURU

DIRECTOR OF PUBLIC WORKS AND ADVISORY AGENCY

CITY AND COUNTY OF SAN FRANCISCO STATE OF CALIFORNIA

## CITY AND COUNTY SURVEYOR'S STATEMENT:

I HEREBY STATE THAT I HAVE EXAMINED THIS MAP: THAT THE SUBDIVISION AS SHOWN IS SUBSTANTIALLY THE SAME AS IT APPEARED ON THE TENTATIVE MAP, AND ANY APPROVED ALTERATIONS THEREOF; THAT ALL PROVISIONS OF THE CALIFORNIA SUBDIVISION MAP ACT AND ANY LOCAL ORDINANCES APPLICABLE AT THE TIME OF APPROVAL OF THE TENTATIVE MAP HAVE BEEN COMPLIED WITH; CIONAL LANO AND THAT I AM SATISFIED THIS MAP IS TECHNICALLY CORRECT. CE R. STO BRUCE R. STORRS, CITY AND COUNTY SURVEYOR

CITY AND COUNTY OF SAN FRANCISCO DATE: FERNVARY 12 ZOZO

BRUCE R. STORRS, P.L.S. 6914

#### APPROVED AS TO FORM:

DENNIS J. HERRERA, CITY ATTORNEY

BY: DEPUTY CITY ATTORNEY CITY AND COUNTY OF SAN FRANCISCO

# **RECORDER'S STATEMENT:**

FILED THIS \_\_\_\_\_\_ DAY OF \_\_\_\_\_, 20\_, AT \_\_\_\_\_M. IN BOOK \_\_\_\_\_ OF

FINAL MAPS, AT PAGES \_\_\_\_\_\_, AT THE REQUEST OF RICHARD L. LANGFORD, P.L.S.

SIGNED:

COUNTY RECORDER CITY AND COUNTY OF SAN FRANCISCO STATE OF CALIFORNIA



A 16 UNIT RESIDENTIAL CONDOMINIUM SUBDIVISION OF THE REAL PROPERTY DESCRIBED IN THE DEED RECORDED DECEMBER 27, 2019 AS DOCUMENT 2019-K883963-00 IN THE OFFICIAL RECORDS OF THE CITY AND COUNTY OF SAN FRANCISCO, STATE OF CALIFORNIA A PORTION OF POTRERO NUEVO BLOCK 163

DECEMBER 2019




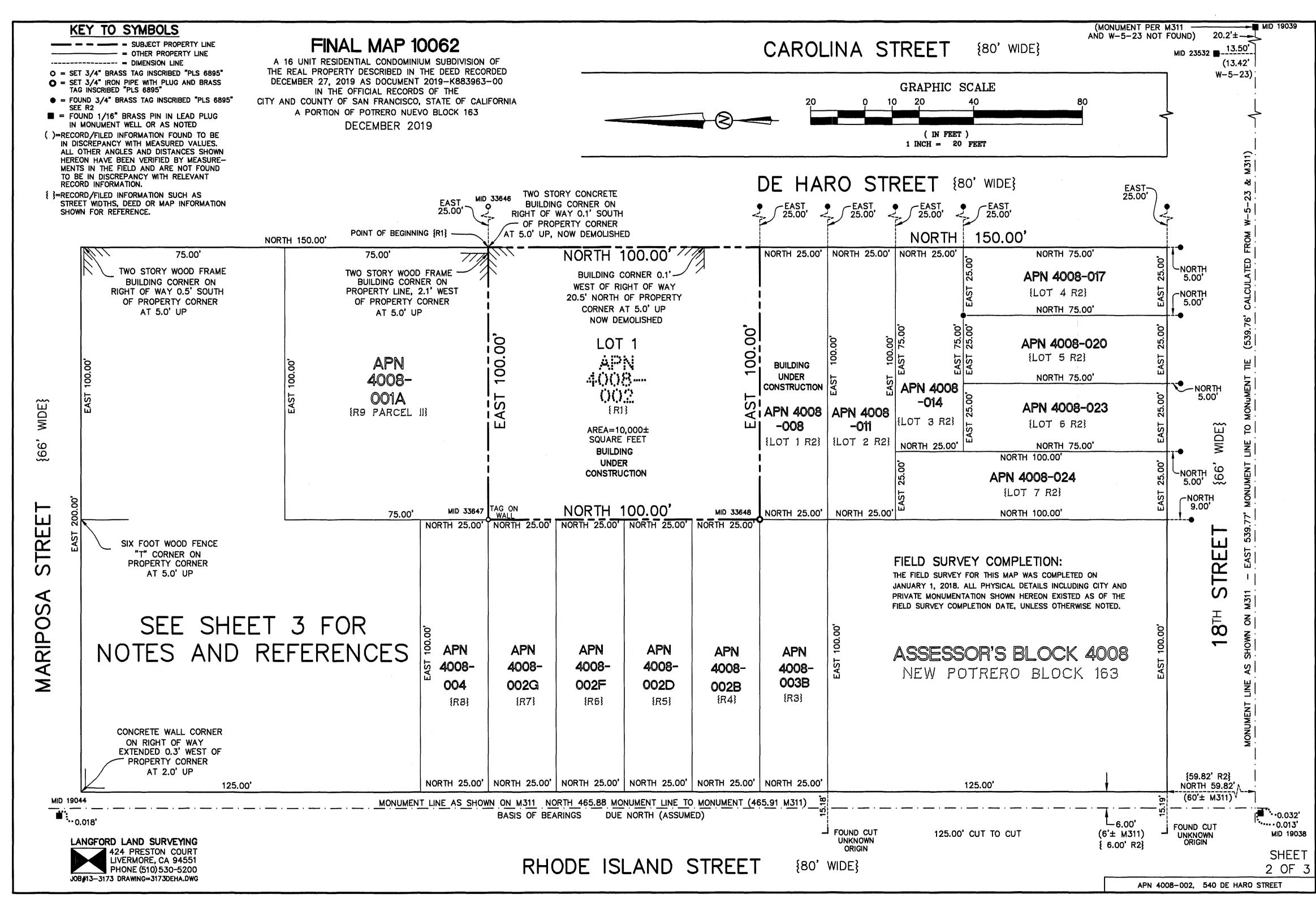
SHEET 1 OF 3

APN 4008-002, 540 DE HARO STREET

NO. 6914

OF CALL







## LEGEND/REFERENCES

- O.R. = OFFICIAL RECORDS OF THE CITY AND COUNTYOF SAN FRANCISCO, CALIFORNIA
- R1 = THAT DEED RECORDED ON DECEMBER 27, 2019AS O.R. DOCUMENT 2019-K883963-00
- R2 = FINAL MAP 8454, FILED ON MAY 31, 2017, IN BOOK 132 OF CONDOMINIUM MAPS, O.R., AT PAGES 33 & 34
- R3 = THAT DEED RECORDED ON AUGUST 5, 2009AS O.R. DOCUMENT 2009-1811538-00
- R4 = THAT DEED RECORDED ON SEPTEMBER 3, 2015AS O.R. DOCUMENT 2015-K128106-00
- R5 = THAT DEED RECORDED ON AUGUST 18, 2008
- AS O.R. DOCUMENT 2008-I 629184-00 R6 = THAT DEED RECORDED ON SEPTEMBER 29, 2006
- AS O.R. DOCUMENT 2006-1264025-00
- R7 = THAT DEED RECORDED ON MAY 29, 2015
- AS O.R. DOCUMENT 2015-K068487-00
- R8 = THAT DEED RECORDED ON SEPTEMBER 21, 2006AS O.R. DOCUMENT 2006-1258441-00
- R9 = THAT DEED RECORDED ON OCTOBER 9, 1987AS O.R. DOCUMENT E070299
- M311 = CITY OF SAN FRANCISCO MONUMENT MAP 311, ON FILE IN THE OFFICE OF THE CITY AND COUNTY SURVEYOR
- W-5-23 = CITY OF SAN FRANCISCO MONUMENT MAP W-5-23ON FILE IN THE OFFICE OF THE CITY AND COUNTY SURVEYOR
  - APN = ASSESSOR'S PARCEL NUMBER (BLOCK-PARCEL)
- MID XXXXX = MONUMENT IDENTIFICATION PER CITY AND COUNTY OF SAN FRANCISCO DATABASE

#### NOTE: THE PROPOSED ASSESSOR PARCEL NUMBERS SHOWN HEREON ARE FOR INFORMATIONAL USE ONLY AND SHOULD NOT BE RELIED UPON FOR ANY OTHER PURPOSE.

UNIT NO.	PROPOSED APN
201	4008-025
202	4008-026
203	4008-027
204	4008-028
205	4008-029
301	4008-030
302	4008-031
303	4008-032
304	4008-033
305	4008-034
401	4008-035
402	4008-036
403	4008-037
501	4008-038
502	4008-039
503	4008-040

### NOTES:

- AND IMPROVEMENTS.
- STREET, TAKEN TO BE DUE NORTH (ASSUMED).
- CONSISTENT WITH THE PURPOSE OF THE SURVEY.

1. ALL DISTANCES ARE MEASURED IN FEET AND DECIMAL FEET. 2. ALL ANGLES ARE 90 DEGREES UNLESS OTHERWISE NOTED. 3. THE DISTANCES SHOWN FROM MONUMENT LINES TO RIGHT-OF-WAY LINES REPRESENT A BOUNDARY SOLUTION BASED ON THE ANALYSIS OF BOUNDARY EVIDENCE, INCLUDING A REVIEW OF DOCUMENTS AND FIELD MEASUREMENTS TO MONUMENTS

4. THE BASIS OF BEARINGS IS THE MONUMENT LINE IN RHODE ISLAND 5. THIS SURVEY SHOWS MONUMENTS OF RECORD OR NON-RECORD 6. REFER TO THE NOTICE OF SPECIAL RESTRICTIONS RECORDED ON AUGUST 17, 2016 AS O.R.DOCUMENT NUMBER 2016-K306904-00. 7. REFER TO THE DECLARATION OF USE LIMITATION RECORDED ON DECEMBER 19, 2016 AS O.R.DOCUMENT NUMBER 2016-K377073-00. 8. REFER TO THE DECLARATION OF USE LIMITATION RECORDED ON DECEMBER 19, 2016 AS O.R.DOCUMENT NUMBER 2016-K377074-00. 9. REFER TO THE DECLARATION OF USE LIMITATION RECORDED ON DECEMBER 19, 2016 AS O.R.DOCUMENT NUMBER 2016-K377075-00. 10. REFER TO THE DECLARATION OF USE LIMITATION RECORDED ON DECEMBER 19, 2016 AS O.R.DOCUMENT NUMBER 2016-K377076-00. 11. REFER TO THE DECLARATION OF USE LIMITATION RECORDED ON DECEMBER 19, 2016 AS O.R.DOCUMENT NUMBER 2016-K377077-00. 12. REFER TO THE DECLARATION OF USE LIMITATION RECORDED ON DECEMBER 19, 2016 AS O.R.DOCUMENT NUMBER 2016-K377078-00. 13. REFER TO THE DECLARATION OF USE LIMITATION RECORDED ON DECEMBER 19, 2016 AS O.R.DOCUMENT NUMBER 2016-K377079-00. 14. REFER TO THE DECLARATION OF USE LIMITATION RECORDED ON DECEMBER 19, 2016 AS O.R.DOCUMENT NUMBER 2016-K377080-00. 15. REFER TO THE DECLARATION OF USE LIMITATION RECORDED ON DECEMBER 19, 2016 AS O.R.DOCUMENT NUMBER 2016-K377081-00. 16. REFER TO THE DECLARATION OF USE LIMITATION RECORDED ON APRIL 11, 2019 AS O.R.DOCUMENT NUMBER 2019-K753129-00.

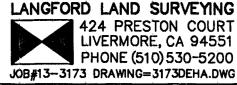
#### **GENERAL NOTES:**

- A. THIS MAP IS THE SURVEY MAP PORTION OF A CONDOMINIUM PLAN AS DESCRIBED IN CALIFORNIA CIVIL CODE SECTIONS 4120 AND 4285. THIS CONDOMINIUM PROJECT IS LIMITED TO A MAXIMUM NUMBER OF SIXTEEN DWELLING UNITS.
- B. ALL INGRESS(ES), EGRESS(ES), PATH(S) OF TRAVEL, FIRE/EMERGENCY EXIT(S), AND EXITING COMPONENTS, EXIT PATHWAY(S) AND PASSAGEWAY(S), STAIRWAY(S), CORRIDOR(S), ELEVATOR(S), AND COMMON USE ACCESSIBLE FEATURE(S) AND FACILITIES SUCH AS RESTROOMS THAT THE BUILDING CODE REQUIRES FOR COMMON USE SHALL BE HELD IN COMMON UNDIVIDED INTEREST.
- C. UNLESS SPECIFIED OTHERWISE IN THE GOVERNING DOCUMENTS OF A CONDOMINIUM HOMEOWNERS' ASSOCIATION, INCLUDING ITS CONDITIONS, COVENANTS AND RESTRICTIONS, THE HOMEOWNERS' ASSOCIATION SHALL BE RESPONSIBLE, IN PERPETUITY, FOR THE MAINTENANCE, REPAIR, AND REPLACEMENT OF: (i) ALL GENERAL USE COMMON AREA IMPROVEMENTS; AND (ii) ALL FRONTING SIDEWALKS. ALL PERMITTED OR UNPERMITTED PRIVATE ENCROACHMENTS AND PRIVATELY MAINTAINED STREET TREES FRONTING THE PROPERTY, AND ANY OTHER OBLIGATION IMPOSED ON PROPERTY OWNERS FRONTING A PUBLIC RIGHT-OF-WAY PURSUANT TO THE PUBLIC WORKS CODE OR OTHER APPLICABLE MUNICIPAL CODES.
- D. IN THE EVENT THE AREAS IDENTIFIED IN (C) (ii) ARE NOT PROPERLY MAINTAINED, REPAIRED, AND REPLACED ACCORDING TO THE CITY REQUIREMENTS, EACH HOMEOWNER SHALL BE RESPONSIBLE TO THE EXTENT OF HIS/HER PROPORTIONATE OBLIGATION TO THE HOMEOWNERS' ASSOCIATION FOR THE MAINTENANCE, REPAIR, AND REPLACEMENT OF THOSE AREAS. FAILURE TO UNDERTAKE SUCH MAINTENANCE, REPAIR, AND REPLACEMENT MAY RESULT IN CITY ENFORCEMENT AND ABATEMENT ACTIONS AGAINST THE HOMEOWNERS' ASSOCIATION AND/OR THE INDIVIDUAL HOMEOWNERS, WHICH MAY INCLUDE, BUT NOT BE LIMITED TO, IMPOSITION OF A LIEN AGAINST THE HOMEOWNER'S PROPERTY.
- E. APPROVAL OF THIS MAP SHALL NOT BE DEEMED APPROVAL OF THE DESIGN, LOCATION, SIZE, DENSITY OR USE OF ANY STRUCTURE(S) OR ANCILLARY AREAS OF THE PROPERTY ASSOCIATED WITH STRUCTURES, NEW OR EXISTING, WHICH HAVE NOT BEEN REVIEWED OR APPROVED BY APPROPRIATE CITY AGENCIES, NOR SHALL SUCH APPROVAL CONSTITUTE A WAIVER OF THE SUBDIVIDER'S OBLIGATION TO ABATE ANY OUTSTANDING MUNICIPAL CODE VIOLATIONS. ANY STRUCTURES CONSTRUCTED SUBSEQUENT TO APPROVAL OF THIS FINAL MAP SHALL COMPLY WITH ALL RELEVANT MUNICIPAL CODES, INCLUDING BUT NOT LIMITED TO THE PLANNING, HOUSING AND BUILDING CODES, IN EFFECT AT THE TIME OF ANY APPLICATION FOR REQUIRED PERMITS.
- F. BAY WINDOWS, FIRE ESCAPES AND OTHER ENCROACHMENTS (IF ANY SHOWN HEREON, HEREON, THAT EXIST, OR THAT MAY BE CONSTRUCTED) ONTO OR OVER DE HARO STREET ARE PERMITTED THROUGH AND ARE SUBJECT TO THE RESTRICTIONS SET FORTH IN THE BUILDING CODE AND PLANNING CODE OF THE CITY AND COUNTY OF SAN FRANCISCO. THIS MAP DOES NOT CONVEY ANY OWNERSHIP INTEREST IN SUCH ENCROACHMENT AREAS TO THE CONDOMINIUM UNIT OWNER(S).
- G. SIGNIFICANT ENCROACHMENTS, TO THE EXTENT THEY WERE VISIBLE AND OBSERVED, ARE NOTED HEREON. HOWEVER, IT IS ACKNOWLEDGED THAT OTHER ENCROACHMENTS FROM/ONTO ADJOINING PROPERTIES MAY EXIST OR BE CONSTRUCTED. IT SHALL BE THE RESPONSIBILITY SOLELY OF THE PROPERTY OWNERS INVOLVED TO RESOLVE ANY ISSUES THAT MAY ARISE FROM ANY ENCROACHMENTS WHETHER DEPICTED HEREON OR NOT. THIS MAP DOES NOT PURPORT TO CONVEY ANY OWNERSHIP INTEREST IN AN ENCROACHMENT AREA TO ANY PROPERTY OWNER.

# **FINAL MAP 10062**

A 16 UNIT RESIDENTIAL CONDOMINIUM SUBDIVISION OF THE REAL PROPERTY DESCRIBED IN THE DEED RECORDED DECEMBER 27, 2019 AS DOCUMENT 2019-K883963-00 IN THE OFFICIAL RECORDS OF THE CITY AND COUNTY OF SAN FRANCISCO, STATE OF CALIFORNIA A PORTION OF POTRERO NUEVO BLOCK 163

DECEMBER 2019



3 OF 3

SHEET

APN 4008-002, 540 DE HARO STREET

