BOARD of SUPERVISORS



City Hall
Dr. Carlton B. Goodlett Place, Room 244
San Francisco 94102-4689
Tel. No. 554-5184
Fax No. 554-5163
TDD/TTY No. 554-5227

MEMORANDUM

LAND USE AND TRANSPORTATION COMMITTEE SAN FRANCISCO BOARD OF SUPERVISORS

TO: Supervisor Aaron Peskin, Chair, Land Use and Transportation Committee

FROM: Erica Major, Assistant Clerk, Land Use and Transportation Committee

DATE: May 19, 2020

SUBJECT: COMMITTEE REPORT, BOARD MEETING

Tuesday, May 19, 2020

The following file should be presented as a **COMMITTEE REPORT** at the Board meeting, Tuesday, May 19, 2020. This item was acted upon at the Committee Meeting on Monday, May 18, 2020, at 1:30 p.m., by the votes indicated.

Item No. 20 File No. 200397

Ordinance ordering the summary vacation of a portion of 25th Street, which is generally bounded by Assessor's Parcel Block No. 4241, Lot No. 002 to the north, Seawall Lot No. 355 (portions of Assessor's Parcel Block No. 4298, Lot No. 002, Assessor's Parcel Block No. 4299, Lot No. 001, and Assessor's Parcel Block No. 4300, Lot No. 001) to the south, Michigan Street to the west, and Seawall Lot No. 356 to the east, to enable extended operation of a temporary Navigation Center for homeless residents; affirming the Planning Department's determination under the California Environmental Quality Act; adopting findings that the actions contemplated in this legislation are consistent with the General Plan, and eight priority policies of Planning Code, Section 101.1; and authorizing official acts in furtherance of this Ordinance, as defined herein.

RECOMMENDED AS A COMMITTEE REPORT

Vote: Supervisor Aaron Peskin - Aye

Supervisor Ahsha Safai - Aye Supervisor Dean Preston - Aye

c: Board of Supervisors
Angela Calvillo, Clerk of the Board
Alisa Somera, Legislative Deputy
Anne Pearson, Deputy City Attorney
Kristen Jensen, Deputy City Attorney

File No.	200397	Committee Item No.	1	
_		Board Item No.	20	

COMMITTEE/BOARD OF SUPERVISORS

AGENDA PACKET CONTENTS LIST

Committee:	Land Use and Transportation Committee Date May 18, 2020
	pervisors Meeting Date May 19, 2020
Cmte Board	·
	Motion
	Resolution
$egin{array}{ccc} oxtx & oxtx \\ oxtx & oxtx \end{array}$	Ordinance
	Legislative Digest
	Budget and Legislative Analyst Report
	Youth Commission Report
	Introduction Form
	Department/Agency Cover Letter and/or Report
	MOU
	Grant Information Form
	Grant Budget
	Subcontract Budget
	Contract/Agreement
H	Form 126 – Ethics Commission
H	Award Letter
H	Application Public Correspondence
	Public Correspondence
OTHER	(Use back side if additional space is needed)
\boxtimes X	_PW Order No. 203038 042120
\boxtimes X	PLN GPR 041720
\boxtimes X	_SUR Map No. 2016-20
\boxtimes X	PLN CEQA Exemption 040220
\boxtimes X	_BOS File No. 160961 Board Pkt 101116
\square	
	Referral FYI 042920
	Referral FYI 042920 MOU 042820
	Referral FYI 042920
	Referral FYI 042920 MOU 042820
	Referral FYI 042920 MOU 042820 Hearing Notice 051820
Completed	Referral FYI 042920 MOU 042820 Hearing Notice 051820 by: Erica Major Date May 14, 2020

1	[Summary Street Vacation - 25th Street - Continued Operation of Temporary Navigation Center for Homeless Residents]
2	
3	Ordinance ordering the summary vacation of a portion of 25th Street, which is
4	generally bounded by Assessor's Parcel Block No. 4241, Lot No. 002 to the north,
5	Seawall Lot No. 355 (portions of Assessor's Parcel Block No. 4298, Lot No. 002,
6	Assessor's Parcel Block No. 4299, Lot No. 001, and Assessor's Parcel Block No. 4300,
7	Lot No. 001) to the south, Michigan Street to the west, and Seawall Lot No. 356 to the
8	east, to enable extended operation of a temporary Navigation Center for homeless
9	residents; affirming the Planning Department's determination under the California
10	Environmental Quality Act; adopting findings that the actions contemplated in this
11	legislation are consistent with the General Plan, and eight priority policies of Planning
12	Code, Section 101.1; and authorizing official acts in furtherance of this Ordinance, as
13	defined herein.
14	NOTE: Unchanged Code text and uncodified text are in plain Arial font. Additions to Codes are in single-underline italics Times New Roman font.
15	Deletions to Codes are in strikethrough italies Times New Roman font. Board amendment additions are in double-underlined Arial font.
16	Board amendment deletions are in strikethrough Arial font. Asterisks (* * * *) indicate the omission of unchanged Code
17	subsections or parts of tables.
18	
19	Be it ordained by the People of the City and County of San Francisco:
20	
21	Section 1. Findings.
22	(a) A significant number of people in San Francisco cannot obtain adequate or
23	appropriate shelter. According to the San Francisco biennial "Point-in-Time" homeless count
24	and survey taken in January 2019, there were 8,035 adults experiencing homelessness
25	including 5,180 people living unsheltered.

- (b) With the enactment of Ordinance Nos. 60-19 and 61-19 on April 24 2019, the Board of Supervisors and Mayor Breed acknowledged homelessness in Francisco to be at a crisis point, and passed these Ordinances to expedite the process of opening new shelters and service programs to respond to that crisis; and
- (c) The inability to obtain adequate or appropriate shelter threatens the health, safety, and welfare of homeless people. Homelessness is an independent risk factor for a number of illnesses through its association with exposure to harsh weather, high stress levels, sleep deprivation, general unsanitary surroundings, lack of access to hygiene facilities, and poor nutrition. For example, sleep deprivation impairs cognitive processes and increases the risk of heart disease, heart attack, heart failure, irregular heartbeat, high blood pressure, stroke, and diabetes.
- (d) The City has partnered and collaborated with community-based nonprofit organizations serving the homeless to develop and implement new strategies to shelter and identify housing for difficult-to-serve homeless populations, including residents of encampments, people who have not accessed the traditional shelter system, the long-term homeless population, and Homeward Bound clients. Since 2015, the City has successfully piloted a temporary Homeless Shelter model (the "Navigation Center" model) that reduces barriers to participation and seeks to connect clients to stable income, public benefits, and permanent housing outside of the Navigation Center. This ordinance would facilitate the expansion of the Navigation Center model and the successful transition of difficult-to-serve homeless populations to services and permanent housing.
- (e) Due to the vital need to find locations for temporary homeless shelters and to provide such facilities and related services and amenities to homeless people, the Board of Supervisors, in Ordinance No. 214-16, summarily vacated a portion of public right-of-way on 25th Street that is depicted on Public Works ("PW") SUR Map No. 2016-20, dated October 3,

- 2016 (the "Vacation Area"), to enable the siting and operation of the Central Waterfront
 Navigation Center. The Board of Supervisors conditioned the summary street vacation so
 that the street vacation would be in effective for 42 months from the effective date of that
 ordinance. A copy of Ordinance No. 214-16 and the SUR map are on file with the Clerk of the
 Board of Supervisors in File No. 160961 are is incorporated herein by reference.
 - (f) Presently, the presence and spread of COVID-19 poses unprecedented challenges to the City and exacerbates challenges facing homeless individuals in the City. The City must procure, preserve, and utilize all available temporary and permanent residential facilities, including homeless shelters, in its efforts to quickly and safely address the spread of the virus.
 - (g) According to Administrative Code Chapter 106.3(b), the City is authorized to enter into agreements with nonprofit organizations to provide services relating to Navigation Centers. On September 13, 2016 the Port Commission approved a Memorandum of Understanding ("MOU") between the Port of San Francisco and the Department of Homelessness and Supportive Housing to authorize the use of 600 25th Street for use as a temporary navigation center. For the duration of the existing MOU, Central Waterfront Navigation Center residents have indicated satisfaction with the effectiveness of the Central Waterfront Navigation Center and neighborhood residents have indicated satisfaction with the current management of the Central Waterfront Navigation Center. While the current MOU is set to expire in May 2020, the City proposes to renew and extend the MOU for an additional five years. Approval of the amended MOU, which is on file with the Clerk of the Board of Supervisors in File No. 200397 ("Amended MOU"), and is calendared for review and consideration by the Port Commission on April 24, 2020.
 - (h) On March 13, 2019, the Dogpatch Neighborhood Association sent a letter to the Department of Homelessness and Supportive Housing supporting an extension of the Central Waterfront Navigation Center because the Navigation Center has proven to be an effective

- and attractive choice for people experiencing homelessness, providing them with a safe place to be, services, and access to resources to help end their homelessness. Since opening the Central Waterfront Navigation Center has been a good neighbor, well-maintained and an invaluable resource in addressing encampments in the Dogpatch neighborhood.
 - (i) For the reasons set forth in this ordinance, the Board of Supervisors determines that it would be in the best interests of the City to extend the temporary vacation of the applicable street and roadway area to allow for the continued operation of the Central Waterfront Navigation Center to provide services and amenities to homeless people.
 - (j) The Vacation Area is located on property under the jurisdiction of the Port Commission. Any continued use of the Vacation Area as a navigation center and extension of the street vacation corresponding to the Vacation Area shall require approval of a Port Commission resolution determining that the Vacation Area is not needed for public trust purposes, including access to San Francisco Bay, and the proposed use of the Vacation Area for a temporary Navigation Center is an acceptable interim use of Port of San Francisco property.
 - (k) California Streets and Highways Code Sections 8300 et seq. and San Francisco Public Works Code Section 787(a) establish the process for the Board of Supervisors to vacate a street, highway, or public easement. Streets and Highways Code Sections 8334 and 8334.5 provide that the legislative body of a local agency may summarily vacate an excess right-of-way of a street under certain circumstances.
 - (I) The physical attributes of the Vacation Area satisfy the requirements necessary for a summary street vacation under Streets and Highways Code Sections 8334 and 8334.5.

 These attributes are as follows: the Vacation Area is not necessary for street purposes as (1) the Vacation Area does not continue through Seawall Lot 356, and therefore, is a dead end, and (2) the Vacation Area is excess right-of-way not required for street purposes or for access

to San Francisco Bay. In addition, the Vacation Area is not needed for public trust purposes and the proposed use is an acceptable interim use of Port of San Francisco property. There are no in-place functioning utilities that would be affected by the street vacation, and therefore, the Vacation Area qualifies for summary street vacation under Streets and Highways Code Section 8334.5. Based on these factors and the need to temporarily house homeless residents based on general public health and safety considerations, and the particular challenges posed by COVID-19, the Vacation Area may be summarily vacated in accordance with Streets and Highways Code Sections 8334 and 8334.5 and the established public noticing and hearing procedures of the Clerk of the Board of Supervisors for summary street vacations.

(m) In PW Order No. 203038, dated April 21, 2020, the Director of Public Works (the "PW Director") determined (1) the Vacation Area may remain vacated based on the factors and findings identified in this Subpart (m); (2) the Vacation Area is unnecessary for the City's present or prospective public street, sidewalk, and service easement purposes; (3) there are no in-place functioning public or private utilities that will be affected by the vacation of the Vacation Area, based on the absence of any objections from any utility company or entity to the street vacation; (4) the public interest, convenience, and necessity do not require that any easements or other rights be reserved for any public or private utility facilities that may be in place in the Vacation Area; and (5) any rights based upon any such public or private utility facilities identified in the preceding (3) and (4) shall be extinguished automatically upon the effectiveness of the vacation. The PW Director also found that the street vacation shall be temporary and recommended that the City reserve, and except from vacation, rights in the Vacation Area for future street, roadway, and emergency vehicle access purposes pursuant to Streets and Highways Code Section 8340. The PW Director also recommended that the Vacation Area cease to be vacated and revert to street and roadway use and publicly

- dedicated street and right-of-way as authorized under Streets and Highways Code Sections 8340 and 8341 upon the earliest to occur of any of the following:
 - (A) removal, for any reason, of the Central Waterfront Navigation Center from the Vacation Area; or
 - (B) the expiration, termination, abandonment, and/or revocation of the Memorandum of Understanding or similar instrument between the Port Commission and the Department of Homelessness and Supportive Housing ("HSH"); or
 - (C) a determination by the HSH Director and the PW Director that an equivalent number of permanent shelter beds has been created at an alternate location or locations and all homeless residents housed at the Central Waterfront Navigation Center will have access to such location or locations.

A copy of this PW Order is on file with the Clerk of the Board of Supervisors in File No. 200397 and is incorporated herein by reference.

- (n) Pursuant to California Streets and Highways Code Sections 892 and 8314, the PW Director in PW Order No. 203038 also finds that the Vacation Area is currently not necessary for non-motorized transportation, as there are numerous other streets in the immediate area available for such transportation and those members of the public availing themselves of non-motorized transportation will not be inconvenienced by the street vacation. Moreover, the public convenience, necessity, and welfare would be enhanced by the continuation of the use of the Vacation Area to operate the Central Waterfront Navigation Center.
- (o) The PW Director recommends that the Board of Supervisors approve the temporary vacation of the Vacation Area: (1) subject to the City's reservation of rights in the Vacation Area, which shall be excepted from the vacation, for future street use pursuant to Streets and Highways Code Section 8340; and (2) to take effect and to be implemented by

- the City on or after the Effective Date of this ordinance upon the approval and execution of the Amended MOU.
 - (p) The PW Director recommends that the Board of Supervisors adopt as its own the recommendations of the PW Director as set forth in PW Order No. 203038 concerning the vacation of the Vacation Area. The Board hereby incorporates such recommendations and findings by reference as though fully set forth herein. The Board of Supervisors adopts as its own the recommendations and findings in PW Order No. 203038.
 - (q) In a letter dated April 2, 2020, the Planning Department determined that the actions contemplated in this ordinance are exempt from the California Environmental Quality Act (California Public Resources Code Sections 21000 et seq.). The Board of Supervisors hereby affirms this determination. A copy of said letter is on file with the Clerk of the Board of Supervisors in File No. 200397 and is incorporated herein by reference.
 - (r) In addition, in a letter dated April 17, 2020, the Planning Department determined the actions contemplated in this ordinance are consistent, on balance, with the City's General Plan and the eight priority policies of Planning Code Section 101.1. The Board of Supervisors hereby adopts as its own the General Plan and Planning Code findings in this letter. A copy of said letter is on file with the Clerk of the Board of Supervisors in File No. 200397 and is incorporated herein by reference.
 - (s) In recognition of the importance of providing public notice and the opportunity for public comment on extension of the term of the prior street vacation and continued operation the Central Waterfront Navigation Center, the Board of Supervisors has provided and will continue to provide posted notice of this street vacation following the same procedures it uses for conventional street vacations.
 - (t) The Clerk of the Board published and the Department of Public Works posted notice of a public hearing on the street vacation action that is the subject of this ordinance.

Evidence of this public notice is on file with the Clerk of the Board of Supervisors in File No. 200397.

- Section 2. Conditional and Temporary Summary Street Vacation.
- (a) The actions contemplated in this ordinance are being taken in accordance with the provisions of Streets and Highways Code Sections 8300 et seq. for summary street vacations.
- (b) Pursuant to California Streets and Highways Code Sections 8300 et seq., the Vacation Area, as shown on SUR Map No. 2016-20, is hereby ordered temporarily and summarily vacated on or after the effective date of this ordinance and pursuant and subject to the conditions described in Sections 2(c) and 2(d) below.
- (c) The temporary vacation of the Vacation Area: (1) shall be subject to the City's reservation of rights in the Vacation Area, which shall be excepted from the vacation, for future street, roadway, and emergency vehicle access purposes pursuant to Streets and Highways Code Section 8340; and (2) shall become effective and shall be implemented by the City on or after the effective date of this ordinance and upon the approval and execution of the Amended MOU.
- (d) The Board of Supervisors finds that the Vacation Area is unnecessary for present or prospective public street use; provided, however, that the street vacation is temporary and the Vacation Area shall cease to be vacated and shall revert to street and roadway use and its status as publicly dedicated street and right-of-way, as authorized under California Streets and Highways Code Sections 8340 and 8341 upon the earliest to occur of any of the following:
- (1) removal, for any reason, of the Central Waterfront Navigation Center from the Vacation Area; or

1	(2) the expiration, termination, abandonment, and/or revocation of the
2	Memorandum of Understanding or similar instrument between the Port Commission and the
3	DHSH; or
4	(3) a determination by the DHSH Director and the PW Director that an
5	equivalent number of permanent shelter beds has been created at an alternate location or
6	locations and all homeless residents housed at the subject temporary Navigation Center will
7	have access to such location or locations.
8	(e) The public interest and convenience require that the vacation proceed as declared
9	in this ordinance.
10	
11	Section 3. Official Acts in Connection with this Ordinance.
12	(a) The Board of Supervisors hereby authorizes and directs the Mayor, the Clerk of the
13	Board of Supervisors, the PW Director, the County Surveyor, the Port Director, and the
14	Director of the Division of Real Estate to take any and all actions which they or the City
15	Attorney may deem necessary or advisable in order to effectuate the purpose and intent of
16	this ordinance (including, without limitation, the filing of this ordinance in the Official Records
17	of the City and County of San Francisco).
18	(b) This ordinance shall be recorded immediately upon the effective date of this
19	ordinance.
20	
21	Section 4. Effective Date. This ordinance shall become effective 30 days after
22	enactment. Enactment occurs when the Mayor signs the ordinance, the Mayor returns the
23	ordinance unsigned or does not sign the ordinance within ten days of receiving it, or the Board
24	of Supervisors overrides the Mayor's veto of the ordinance.

2	DENNIS J. HERRERA, City Attorney
3	By: <u>/s/</u>
4	By: /s/ CHRISTOPHER T. TOM Deputy City Attorney
5	n:\legana\as2020\2000397\01441843.docx
6	
7	
8	
9	
10	
11	
12	
13	
14	
15	
16	
17	
18	
19	
20	
21	
22	
23	
24	
25	

LEGISLATIVE DIGEST

[Summary Street Vacation - 25th Street - Continued Operation of Temporary Navigation Center for Homeless Residents]

Ordinance ordering the summary vacation of a portion of 25th Street, which is generally bounded by Assessor's Parcel Block No. 4241, Lot No. 002 to the north, Seawall Lot No. 355 (portions of Assessor's Parcel Block No. 4298, Lot No. 002, Assessor's Parcel Block No. 4299, Lot No. 001, and Assessor's Parcel Block No. 4300, Lot No. 001) to the south, Michigan Street to the west, and Seawall Lot No. 356 to the east, to enable extended operation of a temporary Navigation Center for homeless residents; affirming the Planning Department's determination under the California Environmental Quality Act; adopting findings that the actions contemplated in this legislation are consistent with the General Plan, and eight priority policies of Planning Code, Section 101.1; and authorizing official acts in furtherance of this Ordinance, as defined herein.

Existing Law

San Francisco Public Works Code Section 787 and California Streets and Highways Code Sections 8300 et seq. establish the process and procedures that the City follows to vacate streets and public service easements. California Street and Highways Code Sections 8334 and 8334.5 permit the summary vacation of a public street or public service easement if certain conditions are satisfied. A summary street vacation may proceed more expeditiously than a standard street vacation. California Street and Highways Code Sections 8340 and 8341 allow the City to reserve future rights for street purposes under which the street vacation area would revert to its prior street use status upon the occurrence of certain conditions.

Amendments to Current Law

The ordinance would extend the temporary and conditional vacation of a portion of 25th Street ("Vacation Area"), which was temporarily and conditionally vacated in 2016 pursuant to Ordinance No. 214-16, to enable the extended operation of the Central Waterfront Navigation Center, a temporary navigation center for homeless residents. As specified in this ordinance, the street vacation would be temporary and the Vacation Area will cease to be vacated and will revert to street use and its status as publicly dedicated street and right-of-way, as authorized under California Streets and Highways Code Section 8340, upon the earliest of any of the following occurrences: (1) removal, for any reason, of the Central Waterfront Navigation Center from the Vacation Area; (2) the expiration, termination, abandonment, and/or revocation of the Memorandum of Understanding or similar instrument between the Port Commission and the Department of Homelessness and Supportive Housing ("HSH"); or (3) a determination by the HSH Director and the Public Works Director that an equivalent

BOARD OF SUPERVISORS Page 1

number of permanent shelter beds has been created at an alternate location or locations and all homeless residents housed at the Central Waterfront Navigation Center will have access to such location or locations. The ordinance would also reserve rights in the Vacation Area, which shall be excepted from the vacation, for future street use pursuant to Streets and Highways Code Section 8340. In addition, the ordinance would affirm the Planning Department's findings that the actions contemplated in the ordinance are exempt from the California Environmental Quality Act and the Planning Department's findings that the actions contemplated in the ordinance are consistent with the City's General Plan and eight priority policies of Planning Code Section 101.1.

Background Information

In 2016, due to the vital need to find locations for temporary homeless shelters and to provide such facilities and related services and amenities to homeless residents, the Board of Supervisors, in Ordinance No. 214-16, summarily vacated the Vacation Area that is depicted on Public Works SUR Map No. 2016-20, dated October 3, 2016, to enable the siting and operation of the Central Waterfront Navigation Center. The Board of Supervisors conditioned the summary street vacation so that the street vacation would be in effective for 42 months from the effective date of Ordinance No. 214-16.

n:\legana\as2020\2000397\01442704.docx

BOARD OF SUPERVISORS Page 2



San Francisco Public Works
General – Director's Office
City Hall, Room 348
1 Dr. Carlton B. Goodlett Place, S.F., CA 94102
(415) 554-6920 www.SFPublicWorks.org

Public Works Order No: 203038

Determination to recommend the summary vacation of a portion of 25th Street, which is generally bounded by Assessor's Parcel Block No. 4241/Lot 002 to the north, Seawall Lot 355 (portions of Assessor's Parcel Block No. 4298/Lot 002, Assessor's Parcel Block No. 4299/Lot 001, and Assessor's Parcel Block No. 4300/Lot 001) to the south, Michigan Street to the west, and Seawall Lot 356 to the east, to enable extended operation of a temporary Navigation Center for homeless residents, pursuant to California Streets and Highways Code Sections 8300 et seq. and Public Works Code Section 787.

WHEREAS, Most public streets and sidewalks are owned in fee by the City and County of San Francisco as public right-of-way; and

WHEREAS, The Vacation Area is generally bounded by Assessor's Parcel Block No. 4241/Lot 002 to the north, Seawall Lot 355 (portions of Assessor's Parcel Block No. 4298/Lot 002, Assessor's Parcel Block No. 4299/Lot 001, and Assessor's Parcel Block No. 4300/Lot 001) to the south, Michigan Street to the west, and Seawall Lot 356 to the east; and

WHEREAS, The Vacation Area is depicted on SUR Map 2016-020, dated September 30, 2016, and is located on Port of San Francisco property; and

WHEREAS, Due to the vital need to find locations for temporary homeless shelters and to provide such facilities and related services and amenities to homeless people, in October 2016, the Board of Supervisors approved Ordinance No. 214-16, which authorized the temporary summary vacation of the Vacation Area for a period of 42 months to enable the siting and operation of the Central Waterfront Navigation Center pursuant to a Memorandum of Understanding ("MOU") between the Port of San Francisco and the Department of Homelessness and Supportive Housing to authorize the use of 600 25th Street for use as a temporary navigation center; and

WHEREAS, In March 2019, the Dogpatch Neighborhood Association, in written correspondence to the Department of Homelessness and Supportive Housing, expressed support for the extended operation of the Central Waterfront Navigation Center because the navigation center has proven to be an effective and attractive choice for people experiencing homelessness, providing them with a safe place to be, services, and access to

resources to help end their homelessness; and the Central Waterfront Navigation Center has been a good neighbor, well-maintained and an invaluable resource in addressing encampments in the Dogpatch neighborhood; and

WHEREAS, The temporary street vacation authorized under Ordinance No. 214-16 is near expiration; and

WHEREAS, While the current MOU is set to expire in May 2020, the City proposes to renew and extend the MOU for an additional five years, and approval of the amended MOU; and

WHEREAS, Currently, the presence and spread of COVID-19 poses unprecedented challenges to the City and exacerbates challenges facing homeless individuals in the City; and

WHEREAS, California Streets and Highways Code Sections 8300 et seq. and San Francisco Public Works Code Section 787(a) establish the process for the Board of Supervisors to vacate a street, highway, or public easement. Streets and Highways Code Sections 8334 and 8334.5 provide that the legislative body of a local agency may summarily vacate an excess right-of-way of a street under certain circumstances that are satisfied regarding the Vacation Area; and

WHEREAS, The physical attributes of the Vacation Area satisfy the requirements necessary for a summary street vacation under Streets and Highways Code Sections 8334 and 8334.5. These attributes are as follows: (1) the Vacation Area is not necessary for public street, sidewalk, and service easement purposes, as the Vacation Area does not continue through Seawall Lot 356, and therefore, is a dead end, and the Vacation Area is excess right-of-way not required for street purposes or for access to San Francisco Bay; (2) there are no in-place functioning public or private utilities that will be affected by the vacation of the Vacation Area, based on the absence of any objections from any utility company or entity to the street vacation; (3) the public interest, convenience, and necessity do not require that any easements or other rights be reserved for any public or private utility facilities that may be in place in the Vacation Area; and (4) any rights based upon any such public or private utility facilities identified in the preceding (2) and (3) shall be extinguished automatically upon the effectiveness of the vacation; and

WHEREAS, In addition, the Vacation Area has been deemed unnecessary for public trust purposes and the proposed use has been deemed an acceptable interim use of Port of San Francisco property.

WHEREAS, Pursuant to the California Streets and Highways. Code, the Department of Public Works, Bureau of Street Use and Mapping (the "Department") has initiated the process to vacate the Vacation Area; and

WHEREAS, The Department provided notice of the proposed street vacation, SUR Drawing No. 2016-20, and a DPW referral letter to the Department of Technology, the San Francisco Municipal Transportation Agency, AT&T, Sprint, the San Francisco Fire Department, the San Francisco Water Department, Pacific Gas and Electric, the Bureau of Light, Heat and Power, the Bureau of Engineering, the Department of Parking and Traffic, the Utility Engineering Bureau, and the San Francisco Public Utilities Commission. No agency or utility company objected to.

the proposed vacation, and the Vacation Area is unnecessary for the City's present or prospective public street purposes; and

WHEREAS, The public interest, convenience, and necessity require that no other easements or other rights should be reserved by City for any public or private utilities or facilities that may be in place in the Vacation Area and that any rights based upon any such public or private utilities or facilities are unnecessary and should be extinguished; and

WHEREAS, Pursuant to the Streets and Highways Code Section 892, the Department determines that the Vacation Area is unnecessary for non-motorized transportation as there are multiple streets surrounding that Vacation Area that remain available for such transportation and those members of the public availing themselves of non-motorized transportation will not be inconvenienced by the proposed street vacation; and

WHEREAS, The Director of Public Works for the City and County of San Francisco has determined the following:

- 1. The vacation is being carried out pursuant to the California Streets and Highways Code Sections 8300 et seq.
- 2. The vacation is being carried out pursuant to San Francisco Public Works Code Section 787.
- 3. The Vacation Area can be summarily vacated under Streets and Highway Code Sections 8334 and 8334.5 because the Vacation Area meets the criteria for excess right-of-way and the other factors necessary for a summary street vacation as described in the above findings.
- 4. The Vacation Area is shown on the SUR Map No. 2016-020.
- 5. There will be no physical public or private utilities affected by the vacation of the Vacation Area, based on the absence of any objections from any utility company, and the public interest, convenience, and necessity do not require any easements or other rights be reserved for any public or private utility facilities that are in place in the Vacation Area.
- 6. Any rights based upon any such public or private utility facilities shall be extinguished automatically upon the effectiveness of the vacation.
- 7. The Vacation Area is unnecessary for the City's present or prospective public street, sidewalk, or public service easement purposes.
- 8. Pursuant to the Streets and Highways Code Section 892, the Vacation Area is not useful as a non-motorized transportation facility for the reasons set forth herein.
- 9. The public interest, convenience, and necessity require that the City reserve from the vacation of the Vacation Area rights for future street use pursuant to Streets and Highways Code Section 8340.

NOW THEREFORE BE IT ORDERED THAT:

The Director approves the attached ordinance to vacate the Vacation Area. Previously, the Director approved the above referenced SUR Map No. 2016-020 pursuant to Public Works Order No. 185343.

The Director recommends that the Board of Supervisors approve the temporary street vacation subject to the conditions herein, including that the City reserve, and except from vacation, rights in the Vacation Area for future street, roadway, and emergency vehicle access purposes pursuant to Streets and Highways Code Section 8340, and that the Vacation Area shall cease to be vacated and shall revert to street use and publicly dedicated street and right-of-way as authorized under Streets and Highways Code Section 8340 upon the earliest of any of the following occurrences:

- 1. removal, for any reason, of the Central Waterfront Navigation Center from the Vacation Area; or
- 2. the expiration, termination, abandonment, and/or revocation of the Memorandum of Understanding or similar instrument between the Port Commission and the Department of Homelessness and Supportive Housing ("HSH"); or
- 3. a determination by the HSH Director and the PW Director that an equivalent number of permanent shelter beds has been created at an alternate location or locations and all homeless residents housed at the Central Waterfront Navigation Center will have access to such location or locations.

The Director further recommends that the Board of Supervisors approve the ordinance to temporarily vacate said Vacation Area, provided that the San Francisco Port Commission makes a determination that the Vacation Area continues to be unnecessary for public trust purposes and the proposed use continues to be an acceptable interim use of Port of San Francisco property.

The Director further recommends the Board of Supervisors approve all actions set forth herein and heretofore taken by the Officers of the City with respect to this vacation.

The Director further recommends the Board of Supervisors authorize the Mayor, Clerk of the Board, Director of Property, County Surveyor, and Director of Public Works to take any and all actions which they or the City Attorney may deem necessary or advisable in order to effectuate the purpose and intent of this Ordinance.

Docusigned by:
Bruw Storrs
Storrs, Bruce 97ABC41507B0494...

Storrs, Bruce^{97ABC41507B0494}... County Surveyor DocuSigned by:

Degrafinried, Alarie 336C84404A5...

Acting Director



Certificate Of Completion

Envelope Id: EFCE69F2BC5E4DFF9809C0F5A54F1193

Subject: Order 203038 - Street Vacation Extension for 25th Street Navigation Center

Source Envelope:

Document Pages: 5 Signatures: 2 Certificate Pages: 5 Initials: 0

AutoNav: Enabled

Envelopeld Stamping: Enabled

Time Zone: (UTC-08:00) Pacific Time (US & Canada)

Envelope Originator:

Status: Completed

DPW DocuSign

30 Van Ness Ave. Suite 4400 San Francisco, CA 94102 dpw-docusign.service@sfdpw.org

IP Address: 208.121.64.7

Record Tracking

Status: Original

4/21/2020 10:01:39 AM

Holder: DPW DocuSign

dpw-docusign.service@sfdpw.org

Location: DocuSign

Signer Events

Bruce Storrs

Bruce.Storrs@sfdpw.org

Public Works

Security Level: Email, Account Authentication

(None)

Signature

Bruce Storrs

97ABC41507B0494..

Signature Adoption: Pre-selected Style Using IP Address: 208.121.64.13

Timestamp

Timestamp

Sent: 4/21/2020 10:01:40 AM Viewed: 4/21/2020 10:02:28 AM Signed: 4/21/2020 11:12:37 AM

Electronic Record and Signature Disclosure:

Not Offered via DocuSign

Degrafinried, Alaric

Alaric Degrafinried@sfdpw.org

City and County of San Francisco

Security Level: Email, Account Authentication

(None)

DocuSigned by: Obacc Deggji 8179336C84404A5.

Signature Adoption: Drawn on Device Using IP Address: 208.121.64.7

Sent: 4/21/2020 11:12:39 AM Viewed: 4/21/2020 11:13:25 AM Signed: 4/21/2020 11:15:07 AM

Electronic Record and Signature Disclosure:

Accepted: 2/3/2020 3:14:41 PM

Editor Delivery Events

ID: 1ffb5d1a-126a-4ea2-b728-9526f997d85c

In Person Signer Events Signature **Timestamp**

Agent Delivery Events Status **Timestamp**

Status

Intermediary Delivery Events Status Timestamp

Certified Delivery Events Status Timestamp

Carbon Copy Events Status **Timestamp**

Wong, Jason

jason.c.wong1@sfdpw.org

Public Works

Security Level: Email, Account Authentication

(None)

Electronic Record and Signature Disclosure:

Not Offered via DocuSign

Sent: 4/21/2020 10:01:41 AM COPIED

Witness Events Signature **Timestamp**

Notary Events	Signature	Timestamp				
Envelope Summary Events	Status	Timestamps				
Envelope Sent	Hashed/Encrypted	4/21/2020 11:12:39 AM				
Certified Delivered	Security Checked	4/21/2020 11:13:25 AM				
Signing Complete	Security Checked	4/21/2020 11:15:07 AM				
Completed	Security Checked	4/21/2020 11:15:07 AM				
Payment Events Status Timestamps						
Electronic Record and Signature Disclosure						

Electronic Record and Signature Disclosure created on: 10/25/2016 8:43:42 AM

Parties agreed to: Degrafinried, Alaric

ELECTRONIC RECORD AND SIGNATURE DISCLOSURE

From time to time, Public Works (we, us or Company) may be required by law to provide to you certain written notices or disclosures. Described below are the terms and conditions for providing to you such notices and disclosures electronically through your DocuSign, Inc. (DocuSign) Express user account. Please read the information below carefully and thoroughly, and if you can access this information electronically to your satisfaction and agree to these terms and conditions, please confirm your agreement by clicking the 'I agree' button at the bottom of this document.

Getting paper copies

At any time, you may request from us a paper copy of any record provided or made available electronically to you by us. For such copies, as long as you are an authorized user of the DocuSign system you will have the ability to download and print any documents we send to you through your DocuSign user account for a limited period of time (usually 30 days) after such documents are first sent to you. After such time, if you wish for us to send you paper copies of any such documents from our office to you, you will be charged a \$0.00 per-page fee. You may request delivery of such paper copies from us by following the procedure described below.

Withdrawing your consent

If you decide to receive notices and disclosures from us electronically, you may at any time change your mind and tell us that thereafter you want to receive required notices and disclosures only in paper format. How you must inform us of your decision to receive future notices and disclosure in paper format and withdraw your consent to receive notices and disclosures electronically is described below.

Consequences of changing your mind

If you elect to receive required notices and disclosures only in paper format, it will slow the speed at which we can complete certain steps in transactions with you and delivering services to you because we will need first to send the required notices or disclosures to you in paper format, and then wait until we receive back from you your acknowledgment of your receipt of such paper notices or disclosures. To indicate to us that you are changing your mind, you must withdraw your consent using the DocuSign 'Withdraw Consent' form on the signing page of your DocuSign account. This will indicate to us that you have withdrawn your consent to receive required notices and disclosures electronically from us and you will no longer be able to use your DocuSign Express user account to receive required notices and consents electronically from us or to sign electronically documents from us.

All notices and disclosures will be sent to you electronically

Unless you tell us otherwise in accordance with the procedures described herein, we will provide electronically to you through your DocuSign user account all required notices, disclosures, authorizations, acknowledgements, and other documents that are required to be provided or made available to you during the course of our relationship with you. To reduce the chance of you inadvertently not receiving any notice or disclosure, we prefer to provide all of the required notices and disclosures to you by the same method and to the same address that you have given us. Thus, you can receive all the disclosures and notices electronically or in paper format through the paper mail delivery system. If you do not agree with this process, please let us know as described below. Please also see the paragraph immediately above that describes the consequences of your electing not to receive delivery of the notices and disclosures electronically from us.

How to contact Public Works:

You may contact us to let us know of your changes as to how we may contact you electronically, to request paper copies of certain information from us, and to withdraw your prior consent to receive notices and disclosures electronically as follows:

To contact us by email send messages to: dannie.tse@sfdpw.org

To advise Public Works of your new e-mail address

To let us know of a change in your e-mail address where we should send notices and disclosures electronically to you, you must send an email message to us at dannie.tse@sfdpw.org and in the body of such request you must state: your previous e-mail address, your new e-mail address. We do not require any other information from you to change your email address..

In addition, you must notify DocuSign, Inc to arrange for your new email address to be reflected in your DocuSign account by following the process for changing e-mail in DocuSign.

To request paper copies from Public Works

To request delivery from us of paper copies of the notices and disclosures previously provided by us to you electronically, you must send us an e-mail to dannie.tse@sfdpw.org and in the body of such request you must state your e-mail address, full name, US Postal address, and telephone number. We will bill you for any fees at that time, if any.

To withdraw your consent with Public Works

To inform us that you no longer want to receive future notices and disclosures in electronic format you may:

i. decline to sign a document from within your DocuSign account, and on the subsequent page, select the check-box indicating you wish to withdraw your consent, or you may; ii. send us an e-mail to dannie.tse@sfdpw.org and in the body of such request you must state your e-mail, full name, IS Postal Address, telephone number, and account number. We do not need any other information from you to withdraw consent.. The consequences of your withdrawing consent for online documents will be that transactions may take a longer time to process..

Required hardware and software

Operating Systems:	Windows2000? or WindowsXP?		
Browsers (for SENDERS):	Internet Explorer 6.0? or above		
Browsers (for SIGNERS):	Internet Explorer 6.0?, Mozilla FireFox 1.0,		
	NetScape 7.2 (or above)		
Email:	Access to a valid email account		
Screen Resolution:	800 x 600 minimum		
Enabled Security Settings:	•Allow per session cookies		
	•Users accessing the internet behind a Proxy Server must enable HTTP 1.1 settings via proxy connection		

^{**} These minimum requirements are subject to change. If these requirements change, we will provide you with an email message at the email address we have on file for you at that time providing you with the revised hardware and software requirements, at which time you will have the right to withdraw your consent.

Acknowledging your access and consent to receive materials electronically

To confirm to us that you can access this information electronically, which will be similar to other electronic notices and disclosures that we will provide to you, please verify that you were able to read this electronic disclosure and that you also were able to print on paper or electronically save this page for your future reference and access or that you were able to e-mail this disclosure and consent to an address where you will be able to print on paper or save it for your future reference and access. Further, if you consent to receiving notices and disclosures exclusively in electronic format on the terms and conditions described above, please let us know by clicking the 'I agree' button below.

By checking the 'I Agree' box, I confirm that:

- I can access and read this Electronic CONSENT TO ELECTRONIC RECEIPT OF ELECTRONIC RECORD AND SIGNATURE DISCLOSURES document; and
- I can print on paper the disclosure or save or send the disclosure to a place where I can print it, for future reference and access; and
- Until or unless I notify Public Works as described above, I consent to receive from exclusively through electronic means all notices, disclosures, authorizations, acknowledgements, and other documents that are required to be provided or made available to me by Public Works during the course of my relationship with you.

General Plan Referral

1650 Mission St. Suite 400 San Francisco, CA 94103-2479

Date: April 17th, 2020

Case No. 2020-004566GPR

Reception: 415.558.6378

Extension of Temporary Street Vacation at 600 25th Street for Use as Central Waterfront Navigation Center on Port Land

Fax: **415.558.6409**

Block/Lot No.: Block 4241/002 to the north, Seawall Lot 335 (portions of Block

Planning Information: 415.558.6377

4298/002, Block 4299/001, Block 4300/001) to the South, Michigan

Street to the west, and Seawall Lot 356 (Block 1399/000) to the east

Project Sponsor: Department of Homelessness and Supportive Housing

1155 Market Street, 3rd Floor San Francisco, CA 94103

Applicant: Emily Cohen

Department of Homelessness and Supportive Housing

1155 Market Street, 3rd Floor San Francisco, CA 94103

Staff Contact: James Pappas – (415) 575-9053

james.pappas@sfgov.org

Recommendation: Finding the project, on balance, is in conformity with

the General Plan

Rich Hillis (Apr 17, 2020)

Recommended

Rich Hillis (Apr 17, 2020)

By:

Rich Hillis, Director of Planning

PROJECT DESCRIPTION

The Central Waterfront Navigation Center opened in June 2017, transforming the end of 25th Street (an underutilized street) on property owned by the Port of San Francisco into a 64-bed homeless shelter for an initial period of three years, per the Memorandum of Understanding (MOU) that was approved by the Port Commission on September 13, 2016.

The Department of Homelessness and Supportive Housing intends to continue operations of the Central Waterfront Navigation Center for five additional years and is in the process of amending the MOU with the Port to allow for this extension. The Port MOU amendment requires a temporary street vacation ordinance to permit continued use of 25th Street.

The Central Waterfront Navigation Center will continue to serve up to 64 adults experiencing homelessness at any one time. The site operations are 24/7, and the program offers beds, showers, bathrooms, meals, client laundry, case management, and property and bicycle storage for on-site guests. The facility will include dorms, restrooms/showers, a dining/community room, client computer stations, meeting rooms, property storage, and space for the Department of Public Health exam room and Human Services Agency benefits program.

ENVIRONMENTAL REVIEW

The proposed extension of the Central Waterfront Navigation Center at 600 25th Street complies with the criteria set forth in Assembly Bill 101, California Government Code Sections 65660 – 65668 (AB 101). It meets the definition of a low barrier navigation center set forth in Government Code section 65660(a) and meets the criteria set forth in Government Code section 65662. Accordingly, the proposed extension of the Central Waterfront Navigation Center at 600 25th Street is not subject to CEQA.

GENERAL PLAN COMPLIANCE AND BASIS FOR RECOMMENDATION

The Project is the extension of a street vacation on Port land at 600 25th Street for continued use as the Central Waterfront Navigation Center. The Project is consistent with the Eight Priority Policies of Planning Code Section 101.1 as described in the body of this letter and is, on balance, **in-conformity** with the following Objectives and Policies of the General Plan:

HOUSING ELEMENT

OBJECTIVE 6

REDUCE HOMELESSNESS AND THE RISK OF HOMELESSNESS.

POLICY 6.1

Prioritize permanent housing and service enriched solutions while pursuing both short- and long-term strategies to eliminate homelessness.

POLICY 6.2

Prioritize the highest incidences of homelessness, as well as those most in need, including families and immigrants.

POLICY 6.4

Improve coordination among emergency assistance efforts, existing shelter programs, and health care outreach services.

The Housing Element of the City's General Plan supports reducing homelessness and policies to achieve that objective including increasing service enriched solutions, short-term strategies, prioritization of the highest incidences of homelessness and those most in need, and improved coordination of services. The Navigation Center program provides both shelter and services for people experiencing homelessness, advancing this objective and these policies. The continued use of the 25th Street right of way on Port land as the Central Waterfront Navigation Center will support the City's efforts to reduce homelessness by continuing to provide shelter and services to those experiencing homelessness and facilitating improved living conditions and health and improved access to services and stable housing.

URBAN DESIGN ELEMENT

OBJECTIVE 2

CONSERVATION OF RESOURCES WHICH PROVIDE A SENSE OF NATURE, CONTINUITY WITH THE PAST, AND FREEDOM FROM OVERCROWDING.

POLICY 2.8

Maintain a strong presumption against the giving up of street areas for private ownership or use, or for construction of public buildings.

POLICY 2.9

Review proposals for the giving up of street areas in terms of all the public values that streets afford.

Every proposal for the giving up of public rights in street areas, through vacation, sale or lease of air rights, revocable permit or other means, shall be judged with the following criteria as the minimum basis for review:

- a. No release of a street area shall be recommended which would result in:
 - (1) Detriment to vehicular or pedestrian circulation;
 - (2) Interference with the rights of access to any private property;
 - (3) Inhibiting of access for fire protection or any other emergency purpose, or interference with utility lines or service without adequate reimbursement;
 - (4) Obstruction or diminishing of a significant view, or elimination of a viewpoint; industrial operations;

- (5) Elimination or reduction of open space which might feasibly be used for public recreation;
- (6) Elimination of street space adjacent to a public facility, such as a park, where retention of the street might be of advantage to the public facility;
- (7) Elimination of street space that has formed the basis for creation of any lot, or construction or occupancy of any building according to standards that would be violated by discontinuance of the street;
- (8) Enlargement of a property that would result in (i) additional dwelling units in a multi-family area; (ii) excessive density for workers in a commercial area; or (iii) a building of excessive height or bulk;
- (9) Reduction of street space in areas of high building intensity, without provision of new open space in the same area of equivalent amount and quality and reasonably accessible for public enjoyment;
- (10) Removal of significant natural features, or detriment to the scale and character of surrounding development.
- (11) Adverse effect upon any element of the General Plan or upon an area plan or other plan of the Department of City Planning; or
- (12) Release of a street area in any situation in which the future development or use of such street area and any property of which it would become a part is unknown.

b. Release of a street area may be considered favorably when it would not violate any of the above criteria and when it would be:

- (1) Necessary for a subdivision, redevelopment project or other project involving assembly of a large site, in which a new and improved pattern would be substituted for the existing street pattern;
- (2) In furtherance of an industrial project where the existing street pattern would not fulfill the requirements of modern industrial operations;
- (3) Necessary for a significant public or semi-public use, or public assembly use, where the nature of the use and the character of the development proposed present strong justifications for occupying the street area rather than some other site;

- (4) For the purpose of permitting a small-scale pedestrian crossing consistent with the principles and policies of The Urban Design Element; or
- (5) In furtherance of the public values and purposes of streets as expressed in The Urban Design Element and elsewhere in the General Plan.

While the General Plan's Urban Design Element generally discourages the vacation of streets, it also provides for the release of streets if such an action: 1) would not violate the 12 criteria outlined under a. above, and 2) would support one or more of the five objectives presented under b. above. The continued use of a portion of 25 Street on Port property as a navigation center does not violate any of the 12 criteria in part a. because the vacation area is not necessary due to its dead-end nature and does not provide access to the Bay and is not currently needed for utility purposes; the street vacation meets objective b.(3) above by providing space for the navigation center, a critical use of the land for the city and vulnerable residents experiencing homelessness. Further the vacation is temporary in nature and could potentially be used for right-of-way purposes in the future.

POLICY 2.10

Permit release of street areas, where such release is warranted, only in the least extensive and least permanent manner appropriate to each case.

The use of 25th Street for the navigation center would continue to be authorized as a temporary use for another five years and would not be a permanent loss of the street.

PROPOSITION M FINDINGS - PLANNING CODE SECTION 101.1

Planning Code Section 101.1 establishes Eight Priority Policies and requires review of discretionary approvals and permits for consistency with said policies. The Project, acceptance by the City of Mission Bay Park parcels P5 and P6, is found to be consistent with the Eight Priority Policies as set forth in Planning Code Section 101.1 for the following reasons:

Eight Priority Policies Findings

The subject project is found to be consistent with the Eight Priority Policies of Planning Code Section 101.1 in that:

- 1. That existing neighborhood-serving retail uses be preserved and enhanced and future opportunities for resident employment in and ownership of such businesses enhanced.
 - The Project would have no adverse effect on neighborhood serving retail uses or opportunities for employment in or ownership of such businesses.
- 2. That existing housing and neighborhood character be conserved and protected in order to preserve the cultural and economic diversity of our neighborhood.

The Project would have no adverse effect on the City's housing stock or on neighborhood character.

3. That the City's supply of affordable housing be preserved and enhanced.

The Project would have no adverse effect on the City's supply of affordable housing.

4. That commuter traffic not impede MUNI transit service or overburden our streets or neighborhood parking.

The Project would not result in commuter traffic impeding MUNI's transit service, overburdening the streets or altering current neighborhood parking.

5. That a diverse economic base be maintained by protecting our industrial and service sectors from displacement due to commercial office development, and that future opportunities for residential employment and ownership in these sectors be enhanced.

The Project would not affect the existing economic base in this area.

6. That the City achieve the greatest possible preparedness to protect against injury and loss of life in an earthquake.

The Project would not adversely affect achieving the greatest possible preparedness against injury and loss of life in an earthquake.

7. That landmarks and historic buildings be preserved.

The Project would have no impact on landmarks or historic buildings.

8. That our parks and open space and their access to sunlight and vistas be protected from development.

The Project would have no adverse effect on parks and open space or their access to sunlight and vista.

RECOMMENDATION: Finding the Project, on balance, in-conformity with the General Plan

GENERAL PLAN REFERRAL

CASE NO.2020-004566GPR EXTENSION OF STREET VACATION AT 600 25TH STREET FOR CENTRAL WATERFRONT NAVIGATION CENTER

GPR - 600 25th St

Final Audit Report 2020-04-17

Created: 2020-04-16

By: Deborah Sanders (deborah.sanders@sfgov.org)

Status: Signed

Transaction ID: CBJCHBCAABAAWMAb_Uu1cF1q8ab5V4EpFNzwUEnBLj8

"GPR - 600 25th St" History

Document created by Deborah Sanders (deborah.sanders@sfgov.org)
2020-04-16 - 11:29:09 PM GMT-IP address: 108.91.112.80

Document emailed to Rich Hillis (rich.hillis@sfgov.org) for signature 2020-04-16 - 11:30:21 PM GMT

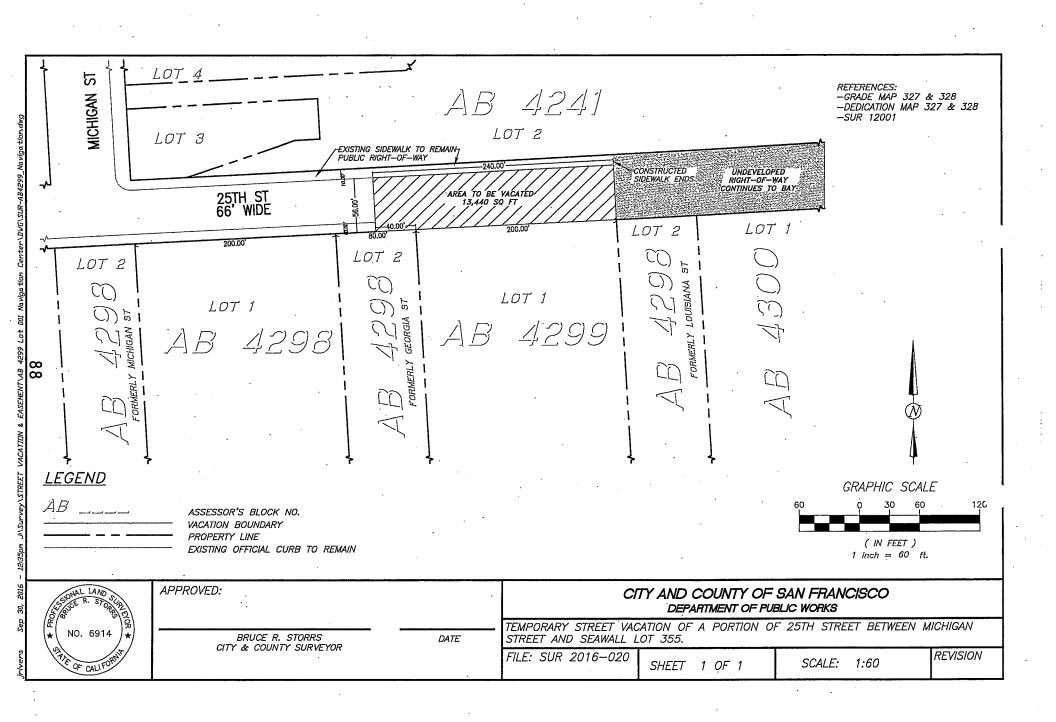
Email viewed by Rich Hillis (rich.hillis@sfgov.org)
2020-04-17 - 0:26:50 AM GMT- IP address: 71,202,122,82

Document e-signed by Rich Hillis (rich.hillis@sfgov.org)

Signature Date: 2020-04-17 - 1:54:14 PM GMT - Time Source: server- IP address: 108.91.112.80

 Signed document emailed to Rich Hillis (rich.hillis@sfgov.org) and Deborah Sanders (deborah.sanders@sfgov.org)

2020-04-17 - 1:54:14 PM GMT





MEMO

TO: Emily Cohen

Department of Homelessness and Supportive Housing

FROM: Joy Navarrete, Principal Environmental Planner

DATE: April 2, 2020

PROJECT: Extension of the Central Waterfront Navigation Center at 600 25th Street

SUBJECT: Planning Department / Environmental Review Officer Concurrence

California Environmental Quality Act (CEQA) Exemption per AB 101

This memorandum is in response to a memorandum from Department of Homelessness and Supportive Housing dated April 1, 2020 requesting Planning Department confirmation that no environmental review is required for the Extension of the Central Waterfront Navigation Center at 600 25th Street. The memo will confirm that the Extension of the Central Waterfront Navigation Center is not subject to the California Environmental Quality Act (CEQA) under the terms of recent changes to California law set forth in Assembly Bill 101, California Government Code Sections 65660 – 65668 (AB 101).

AB 101 provides that a low barrier navigation center that meets certain criteria and is located in a mixed-use zoning district or a non-residential zone that permits multifamily uses is a use by right and is not subject to CEQA (Government Code Section 65660(b)). A "use by right" is defined in Government Code Section 65583.2(i) to mean that the local government's review of the use may not require a conditional use permit, planned unit development permit, or other discretionary local government review or approval that would constitute a "project" for purposes of CEQA.

The zoning designation for this site is PDR-1. A Homeless Shelter is currently allowed by right in the PDR-1 Zoning District. This Zoning District (and all PDR Districts) could be classified as a "mixed-use zone" because it permits a mix of uses including industrial, institutional, residential (homeless shelters), retail, and more. It could also be classified as a "non-residential zone" because most of the allowed uses are non-residential. Further, it can be classified as permitting "multifamily uses" because homeless shelters serve multifamily populations.

The memorandum dated April 1, 2020 from the Department of Homelessness and Supportive Housing explained how the Extension of the Central Waterfront Navigation Center at 600 25th Street complies with the criteria set forth in AB 101. It meets the definition of a low barrier navigation center set forth in Government Code Section 65660(a) and meets the criteria set forth in Government Code Section 65662. Accordingly, the Extension of the Central Waterfront Navigation Center at 600 25th Street is not subject to CEQA.

File No	160961	Committee It Board Item N	tem No. No	<u>3</u>	
C	COMMITTEE/BOAR AGENDA PACKE	D OF SUP	ERVIS	,	,
Committee:	Land Use and Transporta	tion	Date(October 3, 2	2016
Board of Suj	pervisors Meeting		Date <u>0</u>	elober 25	2016
Cmte Boar	d Motion Resolution				e e
	Ordinance Legislative Digest Budget and Legislative A Youth Commission Repo		rt	, 4	
	Introduction Form Department/Agency Cov Memorandum of Unders Grant Information Form	er Letter and/	_	ort	
	Grant Budget Subcontract Budget Contract/Agreement Form 126 - Ethics Comm	ission		·	
	Award Letter Application Form 700 Vacancy Notice				
	Information Sheet Public Correspondence				
OTHER	(Use back side if addition	nal space is r	needed)		
	CEDA Determination Certificate of Determina SUR Map 2014.020 DPW Order No. 105813 Notice of Public Hearing				

Completed by: Alisa Somera

Completed by: 1704mg

1	
2	
3	
4	
5	
6	
7	
8	
9	
10	
1	
2	
3	
4	
5	
6	
7	
8	
9	
20	
21	
22	
23	

25

[Summary	Street \	/acation -	25th	Street -	Temporary	Navigation	Center for	Homeless
Residents]						_		

Ordinance ordering the summary street vacation of a portion of 25th Street, which is generally bounded by Assessor's Parcel Block No. 4241, Lot No. 002 to the north, Seawall Lot 355 (portions of Assessor's Parcel Block No. 4298, Lot No. 002, Assessor's Parcel Block No. 4299, Lot No. 001, and Assessor's Parcel Block No. 4300, Lot No. 001) to the south, Michigan Street to the west, and Seawall Lot 356 (Assessor's Parcel Block No.1399, Lot No. 000) to the east, to facilitate construction of a temporary Navigation Center for homeless residents; authorizing the operation of a Navigation Center on the vacated portion of 25th Street for more than two years pursuant to Administrative Code, Section 106.3(b); affirming the Planning Department's determination under the California Environmental Quality Act; adopting findings that the actions contemplated in this Ordinance are consistent with the General Plan, and the eight priority policies of Planning Code, Section 101.1; and authorizing official acts in connection with this Ordinance.

NOTE: Unchanged Code text and uncodified text are in plain Arial font.

Additions to Codes are in single-underline italics Times New Roman font.

Deletions to Codes are in strikethrough italics Times New Roman font.

Board amendment additions are in double-underlined Arial font.

Board amendment deletions are in strikethrough Arial font.

Asterisks (* * * *) indicate the omission of unchanged Code subsections or parts of tables.

Be it ordained by the People of the City and County of San Francisco:

Section 1. Findings.

(a) A significant number of people in San Francisco cannot obtain adequate or appropriate shelter. According to the San Francisco biennial "Point-in-Time" homeless count

and survey taken in January 2015, there were 6,686 adults and 853 youth without a place to live, constituting a total of 7,539 homeless residents. Between the January 2013 homeless count and survey and the January 2015 homeless count and survey, the number of homeless people rose in seven of the 11 San Francisco supervisorial districts. A 10-year trend of comparable Point-in-Time data (excluding the targeted youth count) identified a 7% increase in the number of homeless people in San Francisco between 2005 and 2015.

- (b) As San Francisco's homeless population ages, additional health services are needed to address the homeless population's deteriorating health. According to the January 2015 homeless count and survey, 22% of the homeless were between the ages of 51 and 60, up from 14% in 2013, and 8% were 61 or older, up from 3% in 2013.
- (c) The inability to obtain adequate or appropriate shelter threatens the health, safety, and welfare of homeless people. Homelessness is an independent risk factor for a number of illnesses through its association with exposure to harsh weather, high stress levels, sleep deprivation, general unsanitary surroundings, lack of access to hygiene facilities, and poor nutrition. For example, sleep deprivation impairs cognitive processes and increases the risk of heart disease, heart attack, heart failure, irregular heartbeat, high blood pressure, stroke, and diabetes.
- (d) The City has partnered and collaborated with community-based nonprofit organizations serving the homeless to develop and implement new strategies to shelter and identify housing for difficult-to-serve homeless populations, including residents of encampments, people who have not accessed the traditional shelter system, the long-term homeless population, and Homeward Bound clients. Since 2015, the City has successfully piloted a temporary Homeless Shelter model (the "Navigation Center" model) that reduces barriers to participation and seeks to connect clients to stable income, public benefits, and permanent housing outside of the Navigation Center. This ordinance would facilitate the

expansion of the Navigation Center model and the successful transition of difficult-to-serve homeless populations to services and permanent housing.

- (e) According to Administrative Code Chapter 106 (effective as of July 31, 2016 pursuant to Ordinance No. 117-16), the City is required to open and operate no fewer than six Navigation Centers within twenty-four months of the effective date of Ordinance No. 117-16, develop plans for the equitable distribution of shelter and housing resources, and identify sustainable revenue sources for the development of new permanent housing for homeless individuals. Administrative Code Section 106.3(b) requires Board of Supervisors' authorization to operate a Navigation Center for over two years.
- (f) California Streets and Highways Code Sections 8300 et seq. and San Francisco Public Works Code Section 787(a) establish the process for the Board of Supervisors to vacate a street, highway, or public easement. Streets and Highways Code Sections 8334 and 8334.5 provide that the legislative body of a local agency may proceed with an expedited process to summarily vacate an excess right-of-way of a street under certain circumstances. Due to the vital need to find locations for temporary homeless shelters and the fact that such a location has been identified on a portion of public right-of-way, the Board of Supervisors determines that it would be in the best interests of the City to temporarily vacate that street area to allow for the establishment of a Navigation Center. The conventional street vacation process as set forth in the Streets and Highways Code Sections 8300 et seq. and as recognized in Public Works Code Section 787(a) would delay the expedited establishment of this Navigation Center. However, in recognition of the importance of providing public notice and the opportunity for public comment on the street vacation and establishment of the Navigation Center, the Board of Supervisors will provide notice of this street vacation following the same procedures it uses for summary street vacations.

- (g) The portion of 25th Street to be vacated is more particularly shown on the Public Works ("PW") SUR Map No. 2016-020, dated October 3, 2016 (the "Vacation Area"). A copy of this map is on file with the Clerk of the Board of Supervisors in File No. 160961 and is incorporated herein by reference.
- (h) The Vacation Area is located on property under the jurisdiction of the Port Commission. By its approval of Resolution No. 16-38 on October 3, 2016, the Port Commission determined that the Vacation Area is not needed for public trust purposes, including access to San Francisco Bay, and the proposed use of the Vacation Area for a temporary Navigation Center is an acceptable interim use of Port of San Francisco property.
- (i) The physical attributes of the Vacation Area satisfy the requirements necessary for a summary street vacation under Streets and Highways Code Sections 8334 and 8334.5.

 These attributes are as follows: the Vacation Area is not necessary for street purposes as (1) the Vacation Area does not continue through Seawall Lot 356, and therefore, is a dead end, and (2) the Vacation Area is excess right-of-way not required for street purposes or for access to San Francisco Bay. In addition, the Vacation Area is not needed for public trust purposes and the proposed use is an acceptable interim use of Port of San Francisco property. There are no in-place functioning utilities that would be affected by the street vacation, and therefore, the Vacation Area qualifies for summary street vacation under Streets and Highways Code Section 8334.5. Based on these factors and the need to temporarily house homeless residents based on public health and safety considerations, the Vacation Area may be summarily vacated in accordance with Streets and Highways Code Sections 8334 and 8334.5 and the established public noticing and hearing procedures of the Clerk of the Board of Supervisors for summary street vacations.
- (j) The vacation of the Vacation Area would enable construction of a Navigation Center on the Vacation Area to offer crucial services and amenities to the City's homeless residents.

1

2

- (k) In PW Order No. 185343, dated October 3, 2016, the Director of Public Works (the "PW Director") determined (1) the Vacation Area may be vacated based on the factors identified in this Section 1 and the other findings set forth below; (2) the Vacation Area is unnecessary for the City's present or prospective public street, sidewalk, and service easement purposes; (3) there are no in-place functioning public or private utilities that will be affected by the vacation of the Vacation Area, based on the absence of any objections from any utility company or entity to the street vacation; (4) the public interest, convenience, and necessity do not require that any easements or other rights be reserved for any public or private utility facilities that may be in place in the Vacation Area; and (5) any rights based upon any such public or private utility facilities identified in the preceding (3) and (4) shall be extinguished automatically upon the effectiveness of the vacation. The PW Director also found that the street vacation shall be temporary and recommended that the City reserve, and except from vacation, an easement in the Vacation Area for future street use pursuant to Streets and Highways Code Section 8340. The PW Director also recommended that the Vacation Area cease to be vacated and revert to street use and publicly dedicated street and right-of-way as authorized under Streets and Highways Code Section 8340 upon the earliest of any of the following occurrences:
 - (1) 42 months from the Effective Date of this ordinance; or
- (2) the expiration, termination, abandonment, and/or revocation of the Conditional Use authorization required to operate the Navigation Center on the Vacation Area; or
- (3) the above-referenced Conditional Use authorization is not issued within eight months of the Effective Date of this ordinance; or
- (4) the expiration, termination, abandonment, and/or revocation of the Memorandum of Understanding or similar instrument between the Port Commission and the

(5) a determination by the DHSH Director and the PW Director that an equivalent number of permanent shelter beds has been created at an alternate location or locations and all homeless residents housed at the subject temporary Navigation Center will have access to such location or locations.

A copy of this PW Order is on file with the Clerk of the Board of Supervisors in File No. 160961 and is incorporated herein by reference.

- (I) Pursuant to California Streets and Highways Code Section 892, the PW Director in PW Order No. 160961 also finds that the Vacation Area is currently not necessary for non-motorized transportation, as there are numerous other streets in the immediate area available for such transportation and those members of the public availing themselves of non-motorized transportation will not be inconvenienced by the street vacation. Further, the public convenience, necessity, and welfare would be enhanced by the proposed use of the vacated street for a temporary Navigation Center.
- (m) The PW Director recommends that the Board of Supervisors approve the temporary vacation of the Vacation Area: (1) subject to the City's reservation of an easement in the Vacation Area, which shall be excepted from the vacation, for future street use pursuant to Streets and Highways Code Section 8340; and (2) to take effect and be implemented by the City on the Effective Date of this ordinance.
- (n) The PW Director recommends that the Board of Supervisors adopt as its own the recommendations of the PW Director as set forth in PW Order No. 185343 concerning the vacation of the Vacation Area. The Board hereby incorporates herein such recommendations and findings by reference as though fully set forth herein. The Board of Supervisors adopts as its own the recommendations and findings in PW Order No. 185343.

- (o) In a letter dated September 8, 2016 (the "Planning Letter"), the Planning Department determined that the actions contemplated in this ordinance are exempt from the California Environmental Quality Act (California Public Resources Code Sections 21000 et seq.). The Board hereby affirms this determination. A copy of said letter is on file with the Clerk of the Board of Supervisors in File No. 160961 and is incorporated herein by reference.
- (p) On September 22, 2016, after a duly noticed public hearing, the Planning Commission, in Motion No. 19742, adopted findings that the actions contemplated in this ordinance are consistent, on balance, with the City's General Plan and the eight priority policies of Planning Code Section 101.1. A copy of said Motion is on file with the Clerk of the Board of Supervisors in File No. 160961, and is incorporated herein by reference. The Board of Supervisors adopts these findings as its own.
- (q) The Clerk of the Board published and the Department of Public Works posted notice of a public hearing on the street vacation action that is the subject of this ordinance. Evidence of this public notice is on file with the Clerk of the Board of Supervisors in File No. 160961.

Section 2. Conditional and Temporary Vacation

(a) Notwithstanding California Streets and Highways Code Sections 8300 et seq. for conventional street vacations, the Board of Supervisors, in accordance with San Francisco Administrative Code Sections 1.51 et seq. and in light of the significant need to temporarily house homeless people due to public health and safety considerations, chooses to follow its own procedures for vacating the subject street in order to provide adequate public notice and an opportunity for public comment. The actions contemplated in this ordinance are being

taken in accordance with the provisions of Streets and Highways Code Sections 8300 et seq. for summary street vacations.

- (b) Pursuant to California Streets and Highways Code Sections 8300 et seq., the Vacation Area, as shown on SUR Map No. 2016-020, is hereby ordered temporarily vacated upon the Effective Date of this ordinance and subject to the conditions described in Sections 2(c) and 2(e) below.
- (c) The temporary vacation of the Vacation Area: (1) shall be subject to the City's reservation of an easement in the Vacation Area, which shall be excepted from the vacation, for future street use pursuant to Streets and Highways Code Section 8340; and (2) shall become effective and be implemented by the City on the Effective Date of this ordinance.
- (d) Pursuant to Administrative Code Section 106.3(b), the Board of Supervisors hereby authorizes the operation of a Navigation Center in the Vacation Area for more than two years.
- (e) The Board of Supervisors finds that the Vacation Area is unnecessary for present or prospective public street use; provided, however, that the street vacation is temporary and the Vacation Area shall cease to be vacated and shall revert to street use and its status as publicly dedicated street and right-of-way, as authorized under California Streets and Highways Code Section 8340, upon the earliest of any of the following occurrences:
 - (1) 42 months from the Effective Date of this ordinance; or
- (2) the expiration, termination, abandonment, and/or revocation of the Conditional Use authorization required to operate the Navigation Center on the Vacation Area; or
- (3) the above-referenced Conditional Use authorization is not issued within eight months of the Effective Date of this ordinance; or

- (4) the expiration, termination, abandonment, and/or revocation of the Memorandum of Understanding or similar instrument between the Port Commission and DHSH; or
- (5) a determination by the DHSH Director and the PW Director that an equivalent number of permanent shelter beds has been created at an alternate location or locations and all the homeless residents housed at the subject temporary Navigation Center will have access to such location or locations.
- (f) The public interest and convenience require that the vacation proceed as declared in this ordinance.
 - Section 3. Official Acts in Connection with this Ordinance.
- (a) The Board of Supervisors hereby authorizes and directs the Mayor, the Clerk of the Board of Supervisors, the PW Director, the County Surveyor, the Port Director, and the Director of the Division of Real Estate to take any and all actions which they or the City Attorney may deem necessary or advisable in order to effectuate the purpose and intent of this ordinance (including, without limitation, the filing of this ordinance in the Official Records of the City and County of San Francisco).
- (b) This ordinance shall be recorded immediately upon the Effective Date of this ordinance.
- Section 4. Effective Date. This ordinance shall become effective 30 days after enactment. Enactment occurs when the Mayor signs the ordinance, the Mayor returns the

ordinance unsigned or does not sign the ordinance within ten days of receiving it, or the Board

Supervisors overrides the Mayor's veto of the ordinance.

APPROVED AS TO FORM: DENNIS J. HERRERA, City Attorney

By:

Christopher T. Tom Deputy City Attorney

n:\legana\as2016\1600712\01133651.docx

LEGISLATIVE DIGEST

[Summary Street Vacation - 25th Street - Temporary Navigation Center for Homeless Residents]

Ordinance ordering the summary street vacation of a portion of 25th Street, which is generally bounded by Assessor's Parcel Block No. 4241, Lot No. 002 to the north, Seawall Lot 355 (portions of Assessor's Parcel Block No. 4298, Lot No. 002, Assessor's Parcel Block No. 4299, Lot No. 001, and Assessor's Parcel Block No. 4300, Lot No. 001) to the south, Michigan Street to the west, and Seawall Lot 356 (Assessor's Parcel Block No.1399, Lot No. 000) to the east, to facilitate construction of a temporary Navigation Center for homeless residents; authorizing the operation of a Navigation Center on the vacated portion of 25th Street for more than two years pursuant to Administrative Code, Section 106.3(b); affirming the Planning Department's determination under the California Environmental Quality Act; adopting findings that the actions contemplated in this Ordinance are consistent with the San Francisco General Plan, and the eight priority policies of Planning Code, Section 101.1; and authorizing official acts in connection with this Ordinance.

Existing Law

San Francisco Public Works Code Section 787 and California Streets and Highways Code Sections 8300 et seq. establish the process and procedures that the City follows to vacate streets and public service easements. California Street and Highways Code Sections 8334 and 8334.5 permit the summary vacation of a public street or public service easement if certain conditions are satisfied. A summary street vacation allows for in a more expeditious legislative process than a standard street vacation. California Street and Highways Code Sections 8340 and 8341 allow the City to reserve a future easement for street purposes under which the street vacation area would revert to its prior street use status. Administrative Code Section 106.3(b) requires Board of Supervisors' authorization to operate a Navigation Center for over two years.

Amendments to Current Law

This ordinance would summarily vacate a portion of 25th Street ("Vacation Area") to facilitate construction of a temporary Navigation Center for homeless residents. As specified in the ordinance, the street vacation would be temporary and Vacation Area will cease to be vacated and will revert to street use and its status as publicly dedicated street and right-of-way, as authorized under California Streets and Highways Code Section 8340, upon the earliest of any of the following occurrences: (1) 42 months from the effective date of the ordinance; (2) the expiration, termination, abandonment, and/or revocation of the Conditional Use authorization required to operate the Navigation Center on the Vacation Area; (3) the above-referenced Conditional Use authorization is not issued within eight months of the effective date of the ordinance; (4) the expiration, termination, abandonment, and/or revocation of the

FILE NO. 160961

Memorandum of Understanding or similar instrument between the Port Commission and the Department of Homelessness and Supportive Housing ("DHSH"); or (5) a determination by the DHSH Director and the PW Director that an equivalent number of permanent shelter beds has been created at an alternate location or locations and all the homeless residents housed at the subject temporary Navigation Center will have access to such location or locations. The ordinance would also reserve an easement in the Vacation Area, which shall be excepted from the vacation, for future street use pursuant to Streets and Highways Code Section 8340. The ordinance would adopt findings under the California Environmental Quality Act and findings that the legislative actions are consistent with the City's General Plan and eight priority policies of Planning Code Section 101.1. In addition, the ordinance would authorize the operation of a Navigation Center in the Vacation Area for more than two years pursuant to Administrative Code Section 106.3(b).

n:\legana\as2016\1600712\01133714.docx

BOARD of SUPERVISORS



City Hall
Dr. Carlton B. Goodlett Place, Room 244
San Francisco 94102-4689
Tel. No. 554-5184
Fax No. 554-5163
TDD/TTY No. 554-5227

September 14, 2016

File No. 160961

Lisa Gibson Acting Environmental Review Officer Planning Department 1650 Mission Street, Ste. 400 San Francisco, CA 94103

Dear Ms. Gibson:

On September 6, 2016, Mayor introduced the following proposed legislation:

File No. 160961

Ordinance ordering the summary street vacation of a portion of 25th Street, which is generally bounded by Assessor's Parcel Block No. 4241, Lot No. 002 to the north, Seawall Lot 355 (portions of Assessor's Parcel Block No. 4298, Lot No. 002, Assessor's Parcel Block No. 4299, Lot No. 001, and Assessor's Parcel Block No. 4300, Lot No. 001) to the south, Michigan Street to the west, and Seawall Lot 356 (Assessor's Parcel Block No.1399, Lot No. 000) to the east, to facilitate construction of a temporary Navigation Center for homeless residents; authorizing the operation of a Navigation Center on the vacated portion of 25th Street for more than two years pursuant to Administrative Code, Section 106.3(b); affirming the Planning Department's determination under the California Environmental Quality Act; adopting findings that the actions contemplated in this Ordinance are consistent with the General Plan, and the eight priority policies of Planning Code, Section 101.1; and authorizing official acts in connection with this Ordinance.

This legislation is being transmitted to you for environmental review.

Angela Calvillo, Clerk of the Board

By: Alisa Somera, Legislative Deputy Director Land Use and Transportation Committee

Attachment

C:

CEQA clearance under Planning Department Case '

2016-005599ENV 25th Street Navigation Center

Joy Navarrete, Environmental Planning Categorical Exemption, per CEQA Guidelines Section Jeanie Poling, Environmental Planning 15303 or Class 3, issued September 8, 2016.



SAN FRANCISCO PLANNING DEPARTMENT

Certificate of Determination Exemption from Environmental Review

Case No.:

2016-005599ENV

Project Title:

25th Street Navigation Center

Zoning:

Public Right-of-Way located between PDR-1-G (Production,

Distribution and Repair, General) Use District to the north and M-2

(Heavy Industrial) Use District to the south

40-X Height and Bulk Districts to the north and south

Block/Lot:

N/A

Lot Size:

14,000 square feet

Project Sponsor:

Paul De Freitas, San Francisco Public Works

(415) 557-4731

Staff Contact:

Tania Sheyner - (415) 575-9127

tania.sheyner@sfgov.org

PROJECT DESCRIPTION:

The project site is located at the eastern terminus of 25th Street, between Michigan Street and the waterfront, in the city's Potrero Hill neighborhood. The site is owned by the Port of San Francisco and is located on a public right-of-way (ROW), generally bounded by Assessor's Block 4241/Lot 002 to the north, Illinois Street to the west, Assessor's Block 4299/Lot 001 to the south, and Seawall Lot 356 to the east. The proposed project would vacate an approximately 14,000-sf portion of the 25th Street right-of-way to facilitate the construction of a temporary Navigation Center that would provide services and amenities for the city's homeless residents.

EXEMPT STATUS:

Categorical Exemption, Class 3 (California Environmental Quality Act (CEQA) Guidelines Section 15303.

DETERMINATION:

I do hereby certify that the above determination has been made pursuant to State and local requirements.

Lisa M. Gibson

Acting Environmental Review Officer

: Paul DeFreitas, Public Works

Project Sponsor

Supervisor Malia Cohen, District 10

CA 94103-2479

Reception:
415.558.6378

1650 Mission St.

Fax:

Suite 400 San Francisco.

415.558.6409

Planning Information: 415.558.6377

Virna Byrd, M.D.F.

 $\frac{9/8/16}{\text{Date}}$

PROJECT DESCRIPTION (CONTINUED):

The project site is generally rectangular in shape (approximately 271 feet long by approximately 56 feet wide) and is generally flat. It does not contain any permanent or temporary structures or in-place functioning utilities, and is not considered necessary for motorized or non-motorized transportation. The site is bordered by the Sheedy Drayage construction equipment yard to the north (beyond a 3-foot-tall retaining wall) and by the MTA's Muni Metro East facility to the south. Warm Water Cove Park is located approximately 200 feet to the north and east of the project site.

The proposed project would install approximately 16 temporary dorm trailers on the site that would collectively function as a Navigation Center for the city's homeless. The total combined usable space would be approximate 8,000 square feet (sf), and would consist of approximate 2,500 sf of dormitory space (accommodating 68 beds), approximately 2,880 sf of office space, a 2,880-sf community/dining room, and bathrooms and showers. The dorm trailers would be positioned atop a deck that would extend over the entire site and would contain courtyard areas for staff and residents in between the trailers. Temporary ornamental landscaping would be provided throughout the site. The main entrance into the facility would be provided along its western facade. No off-street parking would be provided as part of the project.

The trailers would all be one story or approximately 9 feet in height, with the deck set approximately 3 feet above the existing grade. The trailers would be connected to above-grade utilities, with the exception of the gas and sewer lines, which would require trenching to a depth of approximately 1.5 feet below grade. The Navigation Center structures and the underlying deck would extend to the retailing wall to the north and to an existing sidewalk to the south. The sidewalk would be under an easement that would retain its use for SFFD emergency access (and would also be accessible to Navigation Center staff to conduct periodic clean up), but would be generally inaccessible to Navigation Center residents. With the exception of the gas line trenching and minor excavation to provide sewer line connections, no other excavation would be required to implement the proposed project.

Project construction is anticipated to take approximately four months to complete. The duration of the street vacation and operation of the Navigation Center would be for up to four years. At that time, the project site would revert back to serving as a public right-of-way and all of the temporary structures, including gas and sewer connections, would be removed.

To operate the shelter, the City would partner with community-based nonprofit organizations serving the homeless. The Navigation Center would operate 24 hours a day, 7 days a week, 365 days a year. It would be staffed at all times with "critical operations" staff, while case management and clinical staff would be on site daily from 8 a.m. to 6 p.m. In addition to providing shelter, the facility would also provide housing assistance, benefits advocacy, counseling, medical triage, meals and community activities. It would serve approximately 70 residents and 30 permanent and temporary staff. No off-street parking would be provided by the proposed project.

The proposed project requires the following approvals:

 Port Commission adoption of resolution approving proposed Memorandum of Understanding between the Department of Homelessness and Supportive Housing ("DHSH") and Port of San Francisco permitting DHSH to operate the Central Waterfront Navigation Center on Port property and setting forth rental terms for same, and authorizing Port Executive Director to execute MOU.

- 2. Planning Commission adoption of resolution recommending approval of Planning Code amendment authorizing temporary homeless shelters in the Production, Distribution, and Repair, the WSoMa Mixed Use-Office, and the Service/Arts/Light Industrial zoning districts subject to conditional use authorization.
- 3. Planning Commission adoption of motion to approve Conditional Use authorization for Central Waterfront Navigation Center and making of findings of public convenience, necessity, and welfare under Planning Code Section 302 and makes findings of consistency with the General Plan and the eight priority policies of Planning Code Section 101.1.
- 4. Director of Public Works execution of DPW order recommending temporary vacation of the portion of 25th St. (between Michigan St. and Louisiana St.) on which the Central Waterfront Navigation Center would be located subject to certain conditions, including for a term of no more than 42 months.
- Board of Supervisors' Land Use and Transportation Committee adoption of motion referring or recommending approval of the Street Vacation ordinance and the Planning Code Amendment ordinance.
- Board of Supervisors passing on first reading the Street Vacation ordinance and the Planning Code Amendment ordinance.
- 7. Board of Supervisors passing on second reading the Street Vacation ordinance and the Planning Code Amendment ordinance.
- 8. Mayor signature of the ordinance, at which point it would be enacted.

Approval Action: Approval by the Port Commission is the first approval action for the proposed project. The Approval Action date establishes the start of the 30-day appeal period for this CEQA exemption determination pursuant to Section 31.04(h) of the San Francisco Administrative Code.

REMARKS:

CEQA Guidelines Section 15300.2 establishes exceptions to the application of a categorical exemption for a project. None of the established exceptions applies to the proposed project.

Guidelines Section 15300.2, subdivision (a), provides that a categorical exemption shall not be used where the proposed project may have an impact on an environmental resource of hazardous or critical concern where designated, precisely mapped, and officially adopted pursuant to law by federal, state, or local agencies. As discussed below under "Hazardous Materials," there is no possibility of a significant effect on the environment due to hazardous or critical concerns.

Guidelines Section 15300.2, subdivision (c), provides that a categorical exemption shall not be used for an activity where there is a reasonable **possibility** that the activity will have a significant effect on the environment due to unusual circumstances. As discussed below, there is no possibility of a significant effect on the environment due to unusual circumstances.

Hazardous Materials. The proposed project would require excavation of up to approximately 2 cubic yards of soil to accommodate gas and sewer connections to the proposed structures. Although the project site is located in an area currently and historically associated with industrial uses, the approximately 2 cubic yards of soil excavation would be well below the amount of 50 cubic yards that typically triggers requirements of Article 22A of the San Francisco Health Code, also known as the Maher Ordinance. The

Maher Ordinance is administered and overseen by the Department of Public Health (DPH) and gives DPH authority to require the investigation and remediation of hazardous subsurface conditions to meet the needs of the proposed uses, in accordance with Article 22A. However, as noted above, the proposes excavation would be minor and moreover, the project does not propose permanent residential uses, but rather temporary residential and supportive uses not to exceed four years (with individual residents likely to inhabit the center for even shorter periods). Thus, based on these reasons, the proposed project would not result in a significant hazard to the public or environment from contaminated soil and/or groundwater.

Exemption Class. Under CEQA State Guidelines Section 15303, or Class 3, new construction of small structures of up to 10,000 sf is exempt from environmental review, provided that the project is located in an area where all public services and facilities are available and the area is not environmentally sensitive. The proposed project would construct temporary residential and support services that would total approximately 8,000 sf, which is less than 10,000 sf. In addition, the project site does not provide habitat for any sensitive species or historic resources, and is located in an urbanized area where all public services and facilities are available (as indicated above, the project site is a public right-of-way; however, the adjacent parcels to the north and south are connected to utilities). Based on the above, the proposed project would be exempt from environmental review under Class 3.

Conclusion. The proposed project satisfies the criteria for exemption under the above-cited classification(s). In addition, none of the CEQA Guidelines Section 15300.2 exceptions to the use of a categorical exemption applies to the proposed project. For the above reasons, the proposed project is appropriately exempt from environmental review.



SAN FRANCISCO PLANNING DEPARTMENT

- ☐ Affordable Housing (Sec. 415)
- ☐ Jobs Housing Linkage Program (Sec. 413)
- □ Downtown Park Fee (Sec. 412)
- ☐ First Source Hiring (Admin. Code)
- ☐ Child Care Requirement (Sec. 414)
- ☐ Other

1650 Mission St. Suite 400 San Francisco, CA 94103-2479

Reception: 415.558.6378

Fax:

415.558.6409

Planning Information: 415.558.6377

Planning Commission Motion No. 19742

HEARING DATE: SEPTEMBER 22, 2016

Case No.:

2016-010665CUA

Project Address:

25TH STREET NAVIGATION CENTER

Zoning;

PDR-1-G (Production, Distribution & Repair -1-General);

M-2 (Heavy Manufacturing);

40-X Height and Bulk District

Block/Lot:

Not Applicable

Project Sponsor:

Paul De Freitas

San Francisco Public Works 30 Van Ness Avenue, Suite 4100

San Francisco, CA 94102

Staff Contact:

Ella Samonsky - (415) 575-9112

ella.samonsky@sfgov.org

ADOPTING FINDINGS RELATING TO THE APPROVAL OF CONDITIONAL USE AUTHORIZATION PURSUANT TO SECTIONS 210.3 AND 303 OF THE PLANNING CODE TO ALLOW A TEMPORARY HOMELESS SHELTER WITH ACCESSORY SOCIAL SERVICE FACILITY USE WITHIN THE PDR-1-G (PRODUCTION, DISTRIBUTION AND REPAIR) AND M-2 (HEAVY MANUFACTURING) DISTRICTS AND A 40-X HEIGHT AND BULK DISTRICT, AND ADOPT FINDINGS UNDER THE CALIFORNIA ENVIRONMENTAL QUALITY ACT.

PREAMBLE

On August 17, 2016, San Francisco Public Works (hereinafter "Project Sponsor") filed an application with the Planning Department (hereinafter "Department") for Conditional Use Authorization under Planning Code Section(s) 210.3 and 303 to establish an approximately 9,200 square foot temporary Homeless Shelter use, with accessory Social Service Facility use, in a temporarily vacated right-of-way within the PDR-1-G and M-2 Zoning Districts, and the 40-X Height and Bulk District.

On September 22, 2016, the San Francisco Planning Commission (hereinafter "Commission") conducted a duly noticed public hearing at a regularly scheduled meeting on Conditional Use Application No. 2016-010665CUA.

On September 8, 2016 the Project was determined to be exempt from the California Environmental Quality Act ("CEQA") as a Class 3 Categorical Exemption under CEQA as described in the determination contained in the Planning Department files for this Project.

The Commission has heard and considered the testimony presented to it at the public hearing and has further considered written materials and oral testimony presented on behalf of the applicant, Department staff, and other interested parties.

MOVED, that the Commission hereby authorizes the Conditional Use requested in Application No. 2016-010665CUA, subject to the conditions contained in "EXHIBIT A" of this motion, based on the following findings:

FINDINGS

Having reviewed the materials identified in the preamble above, and having heard all testimony and arguments, this Commission finds, concludes, and determines as follows:

- The above recitals are accurate and constitute findings of this Commission.
- 2. Site Description and Present Use. The Project is located at the eastern terminus of 25th Street, east of the intersection of Michigan Street, adjacent to the entrance to the MTA's Muni Metro East facility. The site is an approximately 14,000 square foot portion of the public right-of-way, which measure 55 feet 9 inches in width and 271 feet in length. The project site consists of an asphalt paved roadway with 6 foot wide concrete sidewalks and street trees on the southern side of the street. Parallel parking is permitted along the northern side and angled parking along the southern side of the street. The area of the project site includes the roadway and the northern sidewalk. Currently, the end of the street is closed by a chain link fence.
- 3. Surrounding Properties and Neighborhood. The immediate vicinity is industrial in character, and includes one-story tall buildings located on large fenced lots. The MTA Muni Metro East facility and yard abuts the project site to the south and to the north is a large drayage yard. Warm Water Cove Park is located approximately 200 feet to the northeast. Retail and residential uses are situated further west along 3rd Street and in the Dogpatch neighborhood approximately 1,000 feet to the northwest of the site.
- 4. Project Description. The Project would establish a temporary Navigation Center, a homeless shelter with accessory social services facility, on a temporarily vacated right-of way at the eastern terminus of 25th Street. The operation of the 25th Street Navigation Center would be for up to three years, with an additional six months of construction and removal of the Navigation Center. The Navigation Center would be constructed of sixteen modular trailers postioned on top of a deck approximately 3 feet above grade. The trailers would be single-story, approximately 9 feet in height and range in length from 20 to 60 feet. The Navigation Center would have 68 beds in four dormitories, with a community room, showers, restrooms and laundry for residents use, and approximately 2,800 square feet of work space for social service providers to meet and provide homeless residents with counseling, housing assistance, benefits advocacy, medical services and meals. The site would have approximately 3,200 square feet of open space provided in three central courtyards, which feature shade trellises, string lights and temporary ornamental

landscaping in planter boxes. The main entrance into the facility would be along the western façade and a 6-foot tall redwood fence would enclose the permeter of the facility. A chain link fence would secure the side walk to the south of the project site as emergency access and the rear of the facility.

The homeless shelter would operate 24 hours a day, seven days a week. The associated social services would operate daily between the hours of 8:00 am and 6:00 pm. An estimated 20 to 25 staff would be on site over three shifts for 24-hour staffing, and additional 3 to 5 service providers would visit the site daily

- Public Comment. To date, the Planning Department has not received correspondence in support or opposition to the project.
- 6. **Planning Code Compliance:** The Commission finds that the Project is consistent with the relevant provisions of the Planning Code in the following manner:
 - A. Homeless Shelter Use. Planning Code Section 210.4 principally permits Homeless Shelters in the M-2 Zoning District, while Planning Code Section 210.3 permits a Homeless Shelters in the PDR-1-G Zoning District with Conditional Use Authorization.

Per Planning Code Section 210.3, a Homeless Shelter Use is permitted with Conditional Use Authorization, only if each such use (a) would operate for no more than four years, and (b) would be owned or leased by, operated by, and/or under the management or day-to-day control of the City and County of San Francisco. If such a use is to be located within a building or structure, the building or structure must be either (a) preexisting, having been completed and previously occupied by a use other than a Homeless Shelter, or (b) temporary.

The proposed shelter would be owned by the City and County of San Francisco (Port of San Francisco) and managed by the Department of Homelessness and Supportive Housing (HSH), in partnership with community based nonprofit organizations for a term of three years. The Navigation Center would be located in temporary structures, which would be completely removed at the end of the operational term of the Navigation Center and the site returned to use as right-of-way.

B. Social Service Facility Use. Planning Code Section 210.3 principally permits a Social Services Facility Use, of less than 5,000 square feet, in the PDR-1-G Zoning District. Planning Code Section 210.4 principally permits Institutional Uses, including a Social Services Facility, in the M-2 Zoning District.

The proposed Navigation Center would have 2,800 square feet of space for social service providers that would be accessory to the principal use of the site as a Homeless Shelter.

7. Planning Code Section 303 establishes criteria for the Planning Commission to consider when reviewing applications for Conditional Use approval. On balance, the project does comply with said criteria in that: A. The proposed use or feature, at the size and intensity contemplated and at the proposed location, will provide a development that is necessary or desirable for, and compatible with, the neighborhood or the community.

The temporary Navigation Center will offer comprehensive health, mental health, and other services to homeless people, and assists moving homeless people off the streets and into housing. The Navigation Center will improve the welfare and safety of individuals and the community as a whole by reducing homelessness and activating an underutilized portion of 25th Street. Furthermore, Ordinance No. 117-16 gives strong preference to use of underutilized City properties for Navigation Centers; after consultation with the Port of San Francisco the project site was identified as one that would have minimal impact to public use.

- B. Such use or feature as proposed will not be detrimental to the health, safety, convenience or general welfare of persons residing or working in the vicinity, or injurious to property, improvements or potential development in the vicinity, with respect to aspects including but not limited to the following:
 - Nature of proposed site, including its size and shape, and the proposed size, shape and arrangement of structures;

The Navigation Center is single-story and oriented around courtyards that provides approximately 3,200 square feet of outdoor space for use by the residents and is screened from the surrounding industrial and transportation related uses.

ii. The accessibility and traffic patterns for persons and vehicles, the type and volume of such traffic, and the adequacy of proposed off-street parking and loading and of proposed alternatives to off-street parking, including provisions of car-share parking spaces, as defined in Section 166 of this Code.

The Planning Code does not require off-street parking or loading for Homeless Shelter uses. The project site is located at the terminus of 25th Street; therefore, the project would have minimal effect on circulation routes and traffic and would not affect Muni transit service. The proposed use is designed to provide services for the homeless residents of the City that are staying at the Navigation Center and should not generate significant amounts of vehicular trips from the immediate neighborhood or citywide.

iii. The safeguards afforded to prevent noxious or offensive emissions such as noise, glare, dust and odor;

The proposed use is primarily residential in nature, with services, such as counseling, housing assistance, benefits advocacy, medical services and meals, being conducted within enclosed buildings. The Navigation Center would have staff on site 24 hours a day supervise the facilities and would not be anticipated to create noxious or offensive emissions.

iv. Treatment given, as appropriate, to such aspects as landscaping, screening, open spaces, parking and loading areas, service areas, lighting and signs;

Motion No. 19742 September 22, 2016

The proposed Navigation Center provides an open space in a central courtyard for the use of residents and ornamental landscaping would be provided throughout the site. The trailers used for the social service facility would be located by the main entrance and would screen and provide some privacy for the dormitories from the street.

C. Such use or feature as proposed will comply with the applicable provisions of this Code and will not adversely affect the General Plan;

The Project complies with all relevant requirements and standards of the Planning Code and is consistent with objectives and policies of the General Plan as detailed below.

D. Such use or feature as proposed will provide development that is in conformity with the stated purpose of the applicable Use District.

The proposed project is consistent with the stated purpose of the applicable use districts in that it is a temporary homeless shelter and social service facility, that and would not diminish the districts suitability for manufacturing, production, distribution, repair and other industrial activities.

8. **General Plan Referral.** San Francisco Charter Section 4.105 and 2A.53 of the San Francisco Administrative Code require that, for projects that include certain actions, the Department or the Commission must review these actions and determine whether the project is in conformity with the objectives and policies of the General Plan, as well as the Priority Policies of Section 101.1. The following aspects of the project trigger the requirement for a General Plan referral:

Sale, Vacation, and Change of Use of a Portion of the 25th Street Right-of-Way, between Michigan Street and Louisiana Street. This right-of-way measures approximately 14,000 gsf. The City would temporarily vacate this portion of the right-of-way, on which the Project would be located, subject to certain conditions, including a term of no more than 42 months.

The Commission finds the street vacation is, on balance, in conformity with the General Plan and the Priority Policies of Section 101.1 (See Below).

9. **General Plan Compliance.** The Project is, on balance, consistent with the following Objectives and Policies of the General Plan:

HOUSING ELEMENT

OBJECTIVE 6:

REDUCE HOMELESSNESS AND THE RISK OF HOMELESSNESS

POLICY 6.1

Prioritize permanent housing and service-enriched solutions while pursuing both short- and long-term strategies to eliminate homelessness.

The 25th Street Navigation Center will provide temporary shelter, services and amenities for the city's homeless residents as well as provide homeless individuals with assistance to locate more permanent housing.

POLICY 6.2

Prioritize the highest incidences of homelessness, as well as those most in need, including families and immigrants.

The 25th Street Navigation Center will provide opportunities to serve the highest incidences of homelessness and other homeless individuals in need of housing and supportive services.

POLICY 6.3

Aggressively pursue other strategies to prevent homelessness and the risk of homelessness by addressing its contributory factors.

In addition to providing shelter, the 25th Street Navigation Center will involve partnerships with community-based nonprofit organizations serving the homeless, as well as provide medical and mental health supportive services to address the contributory factors to homelessness.

POLICY 6.4

Improve coordination among emergency assistance efforts, existing shelter programs, and health care outreach services.

The 25th Street Navigation Center and its services will be coordinated with other existing programs and services for the city's homeless population.

URBAN DESIGN ELEMENT

POLICY 2.8

Maintain a strong presumption against the giving up of street areas for private ownership or use, or for construction of public buildings.

The General Plan very strongly recommends against giving up any street area for non-public use or public buildings. The Urban Design Element has several policies and principles expressing the importance of retaining the street pattern to provide relief from the built environment, provide orienting public vistas, providing open space, moderating the scale of development, and establishing a unique city pattern. The proposed 25th Street Navigation Center will temporarily vacate a 14,000 square foot portion of the 25th Street right-of-way to facilitate construction and operation of a temporary Navigation Center (homeless shelter) for up to 42 months. After that, the project site will revert back to serving as a public right-of-way and all of the temporary structures will be removed. The Project represents no permanent loss of street area.

POLICY 2.9

Review proposals for the giving up of street areas in terms of all the public values that streets afford.

The temporary vacation of a portion of the 25th Street right-of-way to provide urgently needed temporary housing (68 beds), facilities and supportive services for the city's homeless will provide considerable public benefit. Located at the terminus of 25th Street, the Navigation Center will not impact circulation in the area and will provide a full time shelter with 68 beds, community/dining area, and bathrooms and shower facilities. After a maximum of 42 months, the project site will revert back to serving as a public right-of-way and all of the temporary structures will be removed. The Project represents no permanent loss of street area.

- 10. Planning Code Section 101.1(b) establishes eight priority-planning policies and requires review of permits for consistency with said policies. On balance, the project does comply with said policies in that:
 - A. That existing neighborhood-serving retail uses be preserved and enhanced and future opportunities for resident employment in and ownership of such businesses be enhanced.
 - The Project would not affect neighborhood-serving retail uses and future opportunities for resident employment in and ownership of such businesses. The project site does not possess any existing neighborhood-serving retail use.
 - B. That existing housing and neighborhood character be conserved and protected in order to preserve the cultural and economic diversity of our neighborhoods.
 - The Project is located in an industrially zoned area and borders industrial uses. No housing exists within the lots immediately adjacent to the Project site.
 - C. That the City's supply of affordable housing be preserved and enhanced,
 - The Project will help create temporary housing for homeless individuals and will not adversely affect the City's supply of affordable housing. Currently, the project site does not possess any housing.
 - D. That commuter traffic not impede MUNI transit service or overburden our streets or neighborhood parking.
 - The Project will not impede MUNI transit service or overburden local streets or neighborhood parking.
 - E. That a diverse economic base be maintained by protecting our industrial and service sectors from displacement due to commercial office development, and that future opportunities for resident employment and ownership in these sectors be enhanced.
 - Located in the public right-of-way, the Project will not affect industrial or service sector uses or related employment opportunities. Ownership of industrial or service sector businesses will not be affected by the Project. The project does not involve commercial office development.
 - F. That the City achieve the greatest possible preparedness to protect against injury and loss of life in an earthquake.

The Project will not affect preparedness to protect against injury and loss of life in the event of an earthquake.

G. That landmarks and historic buildings be preserved.

No landmarks or historic buildings will be affected by the Project.

H. That our parks and open space and their access to sunlight and vistas be protected from development.

The Project will not affect access to sunlight and vistas in parks and open spaces.

- 11. The Project is consistent with and would promote the general and specific purposes of the Code provided under Section 101.1(b) in that, as designed, the Project would contribute to the character and stability of the neighborhood and would constitute a beneficial development.
- 12. The Commission hereby finds that approval of the Conditional Use authorization would promote the health, safety and welfare of the City.

DECISION

That based upon the Record, the submissions by the Applicant, the staff of the Department and other interested parties, the oral testimony presented to this Commission at the public hearings, and all other written materials submitted by all parties, the Commission hereby APPROVES Conditional Use Application No. 2016-010665CUA subject to the following conditions attached hereto as "EXHIBIT A" in general conformance with plans on file, dated September 14, 2016, and stamped "EXHIBIT B", which is incorporated herein by reference as though fully set forth.

APPEAL AND EFFECTIVE DATE OF MOTION: Any aggrieved person may appeal this Conditional Use Authorization to the Board of Supervisors within thirty (30) days after the date of this Motion No. 19742. The effective date of this Motion shall be the date of this Motion if not appealed (After the 30-day period has expired) OR the date of the decision of the Board of Supervisors if appealed to the Board of Supervisors. For further information, please contact the Board of Supervisors at (415) 554-5184, City Hall, Room 244, 1 Dr. Carlton B. Goodlett Place, San Francisco, CA 94102.

Protest of Fee or Exaction: You may protest any fee or exaction subject to Government Code Section 66000 that is imposed as a condition of approval by following the procedures set forth in Government Code Section 66020. The protest must satisfy the requirements of Government Code Section 66020(a) and must be filed within 90 days of the date of the first approval or conditional approval of the development referencing the challenged fee or exaction. For purposes of Government Code Section 66020, the date of imposition of the fee shall be the date of the earliest discretionary approval by the City of the subject development.

If the City has not previously given Notice of an earlier discretionary approval of the project, the Planning Commission's adoption of this Motion, Resolution, Discretionary Review Action or the Zoning Administrator's Variance Decision Letter constitutes the approval or conditional approval of the development and the City hereby gives **NOTICE** that the 90-day protest period under Government Code Section 66020 has begun. If the City has already given Notice that the 90-day approval period has begun for the subject development, then this document does not re-commence the 90-day approval period.

I hereby certify that the Planning Commission ADOPTED the foregoing Motion on September 22, 2016.

.

Jonas P. Ionin

Commission Secretary

Fong, Hillis, Johnson, Koppel, Moore, Melgar and Richards

NAYS:

AYES:

None

ADOPTED:

September 22, 2016

EXHIBIT A

AUTHORIZATION

This authorization is for a conditional use to allow a Homeless Shelter with accessory Social Service Facility (dba 25th Street Navigation Center) located at the eastern terminus of 25th Street, pursuant to Planning Code Section(s) 210.3 and 303, within the PDR-1-G and M-2 Zoning Districts and a 40-X Height and Bulk District; in general conformance with plans, dated September 14, 2016, and stamped "EXHIBIT B" included in the docket for Case No. 2016-010665CUA and subject to conditions of approval reviewed and approved by the Commission on September 22, 2016 under Motion No. 19742. This authorization and the conditions contained herein run with the property and not with a particular Project Sponsor, business, or operator.

RECORDATION OF CONDITIONS OF APPROVAL

Prior to the issuance of the building permit or commencement of use for the Project the Zoning Administrator shall approve and order the recordation of a Notice in the Official Records of the Recorder of the City and County of San Francisco for the subject property. This Notice shall state that the project is subject to the conditions of approval contained herein and reviewed and approved by the Planning Commission on September 22, 2016 under Motion No. 19742.

PRINTING OF CONDITIONS OF APPROVAL ON PLANS

The conditions of approval under the 'Exhibit A' of this Planning Commission Motion No. 19742 shall be reproduced on the Index Sheet of construction plans submitted with the Site or Building permit application for the Project. The Index Sheet of the construction plans shall reference to the Conditional Use authorization and any subsequent amendments or modifications.

SEVERABILITY

The Project shall comply with all applicable City codes and requirements. If any clause, sentence, section or any part of these conditions of approval is for any reason held to be invalid, such invalidity shall not affect or impair other remaining clauses, sentences, or sections of these conditions. This decision conveys no right to construct, or to receive a building permit. "Project Sponsor" shall include any subsequent responsible party.

CHANGES AND MODIFICATIONS

Changes to the approved plans may be approved administratively by the Zoning Administrator. Significant changes and modifications of conditions shall require Planning Commission approval of a new Conditional Use authorization.

Conditions of Approval, Compliance, Monitoring, and Reporting

PERFORMANCE

1. Validity and Expiration. The authorization and right vested by virtue of this action is valid for three years from the effective date of the Motion. A building permit from the Department of Building Inspection to construct the project and/or commence the approved use must be issued as this Conditional Use authorization is only an approval of the proposed project and conveys no independent right to construct the project or to commence the approved use. The Planning Commission may, in a public hearing, consider the revocation of the approvals granted if a site or building permit has not been obtained within three (3) years of the date of the Motion approving the Project. Once a site or building permit has been issued, construction must commence within the timeframe required by the Department of Building Inspection and be continued diligently to completion. The Commission may also consider revoking the approvals if a permit for the Project has been issued but is allowed to expire and more than three (3) years have passed since the Motion was approved.

For information about compliance, contact Code Enforcement, Planning Department at 415-575-6863, www.sf-planning.org.

- Conformity with Current Law. No application for Building Permit, Site Permit, or other
 entitlement shall be approved unless it complies with all applicable provisions of City Codes in
 effect at the time of such approval.
 - For information about compliance, contact Code Enforcement, Planning Department at 415-575-6863, www.sfplanning.org
- 3. Additional Project Authorization. The Project Sponsor must obtain a Planning Code Text Amendment to Planning Code Section 210.3 authorizing temporary homeless shelters in the Production, Distribution, and Repair (PDR) Zoning Districts and a Street Vacation Ordinance for the temporary vacation of the portion of 25th St. between Michigan St. and Louisiana St. The conditions set forth below are additional conditions required in connection with the Project. If these conditions overlap with any other requirement imposed on the Project, the more restrictive or protective condition or requirement, as determined by the Zoning Administrator, shall apply. This approval is contingent on and will be of no further force and effect until the date that the ordinances approving the Planning Code Text Amendment to the Production, Distribution and Repair Zoning Districts to permit Homeless Shelter Use and the temporary street vacation are affective and operative.

For information about compliance, contact the Case Planner, Planning Department at 415-575-9112, www.sf-planning.org.

DESIGN

4. Garbage, Composting and Recycling Storage. Space for the collection and storage of garbage, composting, and recycling shall be provided within enclosed areas on the property and clearly labeled and illustrated on the architectural addenda. Space for the collection and storage of recyclable and compostable materials that meets the size, location, accessibility and other

standards specified by the San Francisco Recycling Program shall be provided at the ground level of the buildings.

For information about compliance, contact the Case Planner, Planning Department at 415-558-6378, www.sf-planning.org.

MONITORING

- 5. Enforcement. Violation of any of the Planning Department conditions of approval contained in this Motion or of any other provisions of Planning Code applicable to this Project shall be subject to the enforcement procedures and administrative penalties set forth under Planning Code Section 176 or Section 176.1. The Planning Department may also refer the violation complaints to other city departments and agencies for appropriate enforcement action under their jurisdiction. For information about compliance, contact Code Enforcement, Planning Department at 415-575-6863, www.sf-planning.org
- 6. Revocation due to Violation of Conditions. Should implementation of this Project result in complaints from interested property owners, residents, or commercial lessees which are not resolved by the Project Sponsor and found to be in violation of the Planning Code and/or the specific conditions of approval for the Project as set forth in Exhibit A of this Motion, the Zoning Administrator shall refer such complaints to the Commission, after which it may hold a public hearing on the matter to consider revocation of this authorization.

For information about compliance, contact Code Enforcement, Planning Department at 415-575-6863, www.sf-planning.org


OPERATION

- 7. Community Liaison. Prior to issuance of a building permit to construct the project and implement the approved use, the Project Sponsor shall appoint a community liaison officer to deal with the issues of concern to owners and occupants of nearby properties. The Project Sponsor shall provide the Zoning Administrator with written notice of the name, business address, and telephone number of the community liaison. Should the contact information change, the Zoning Administrator shall be made aware of such change. The community liaison shall report to the Zoning Administrator what issues, if any, are of concern to the community and what issues have not been resolved by the Project Sponsor.
 - For information about compliance, contact Code Enforcement, Planning Department at 415-575-6863, www.sf-planning.org
- 8. Sidewalk Maintenance. The Project Sponsor shall maintain the main entrance to the building and all sidewalks abutting the subject property in a clean and sanitary condition in compliance with the Department of Public Works Streets and Sidewalk Maintenance Standards. For information about compliance, contact Bureau of Street Use and Mapping, Department of Public Works, 415-695-2017, http://sfdpw.org/
- 9. Garbage, Recycling, and Composting Receptacles. Garbage, recycling, and compost containers shall be kept within the premises and hidden from public view, and placed outside only when being serviced by the disposal company. Trash shall be contained and disposed of pursuant to garbage and recycling receptacles guidelines set forth by the Department of Public Works.

Motion No. 19742 September 22, 2016

CASE NO. 2016-010665CUA 25th Street Navigation Center

For information about compliance, contact Bureau of Street Use and Mapping, Department of Public Works at 415-554-.5810, http://sfdpw.org



City and County of San Francisco

San -rancisco Public Works

Office of the City and County Surveyor 1155 Market Street, 3rd Floor San Francisco, Ca 94103

(415) 554-5827 # www.sfdpw.org



Edwin M. Lee, Mayor Mohammed Nuru, Director

Bruce R. Storrs, City and County Surveyor

DPW Order No: 185343

Determination to recommend the summary vacation of a portion of 25th Street, which is generally bounded by Assessor's Block 4241/Lot 002 to the north, Seawall Lot 355 (portions of Assessor's Block 4298/002, Assessor's Block 4299/Lot 001, and Assessor's Block 4300/Lot 001) to the south, Michigan Street to the west, and Seawall Lot 356 to the east, pursuant to California Streets and Highways Code Sections 8300 *et seq.* and Public Works Code Section 787.

WHEREAS, Most public streets and sidewalks are owned by the City and County of San Francisco as public right-of-way; and

WHEREAS, The portion of 25th Street that is to be vacated (the "Vacation Area") is generally bounded by Assessor's Block 4241/Lot 002 to the north, Seawall Lot 355 (portions of Assessor's Block 4298/Lot 002, Assessor's Block 4299/Lot 001, and Assessor's Block 4300/Lot 001) to the south, Michigan Street to the west, and Seawall Lot 356 to the east. The Vacation Area is specifically shown on SUR Map 2016-020, dated September 30, 2016; and

WHEREAS, The Vacation Area is located on Port of San Francisco property and will be used to create a temporary navigation center on Port property (the "Central Waterfront Navigation Center") to provide temporary housing and services to homeless individuals as they prepare to return home or to move into permanent housing; and

WHEREAS, In a letter dated September 8, 2016, the Planning Department (Case No. 2016-005599ENV) determined that the proposed street vacation is exempt from the California Environmental Quality Act; and

WHEREAS, By its approval of Resolution No. 16-38 on September 13, 2016, the San Francisco Port Commission determined that use of the Vacation Area for the temporary operation of the Central Waterfront Navigation Center is a permissible interim use of public trust lands because (i) the Vacation Area is not needed for public trust purposes and does not provide access to San Francisco Bay; (ii) the term of the Memorandum of Understanding (the "MOU") between the Port of San Francisco and the Department of Homelessness and Supportive Housing ("DHSH") to operate the Central Waterfront Navigation Center will not exceed 42 months and the Port will have the right to terminate the MOU if this site becomes necessary for public trust purposes; (iii) no permanent structures will be constructed that prevent future public trust uses on this site; and (iv) the Port will receive fair market value rent for the use of this site; and



WHEREAS, On September 22, 2016, at a duly noticed public hearing, the Planning Commission, by Motion No. 19742, approved a Conditional Use authorization to allow a temporary Homeless Shelter with accessory Social Service Facility use in the Vacation Area, finding that the proposed street vacation and creation of the Central Waterfront Navigation Center are, on balance, in conformity with the City's General Plan and the eight priority policies of Planning Code Section 101.1; and

WHEREAS, The Vacation Area is not necessary for street purposes as (1) the Vacation Area does not continue through Seawall Lot 356 and is a dead end, and (2) the Vacation Area is excess right-of-way not required for street purposes or for access to San Francisco Bay. There are no in-place functioning utilities that will be affected by the street vacation. Based on these factors, the Vacation Area may be summarily vacated in accordance with Streets and Highways Code Sections 8334 and 8334.5 and Public Works Code Section 787; and

WHEREAS, Pursuant to the California Streets and Highways Code, the Department of Public Works, Bureau of Street Use and Mapping (the "Department") has initiated the process to vacate the Vacation Area; and

WHEREAS, The Department provided notice of the proposed street vacation, a draft SUR drawing, and a DPW referral letter to the Department of Technology, the San Francisco Municipal Transportation Agency, AT&T, Sprint, the San Francisco Fire Department, the San Francisco Water Department, Pacific Gas and Electric, the Bureau of Light, Heat and Power, the Bureau of Engineering, the Department of Parking and Traffic, the Utility Engineering Bureau, and the San Francisco Public Utilities Commission. No agency or utility company objected to the proposed vacation, and the Vacation Area is unnecessary for the City's present or prospective public street purposes; and

WHEREAS, The public interest, convenience, and necessity require that no other easements or other rights should be reserved by City for any public or private utilities or facilities that may be in place in the Vacation Area and that any rights based upon any such public or private utilities or facilities are unnecessary and should be extinguished; and

WHEREAS, Pursuant to the Streets and Highways Code Section 892, the Department determines that the Vacation Area is unnecessary for non-motorized transportation as there are multiple streets surrounding that Vacation Area that remain available for such transportation and those members of the public availing themselves of non-motorized transportation will not be inconvenienced by the proposed street vacation; and

WHEREAS, The Director of Public Works for the City and County of San Francisco has determined the following:

- 1. The vacation is being carried out pursuant to the California Streets and Highways Code Sections 8300 *et seq*.
- 2. The vacation is being carried out pursuant to San Francisco Public Works Code Section 787.
- 3. The Vacation Area can be summarily vacated under Streets and Highway Code Sections 8334 and 8334.5 because the Vacation Area meets the criteria for excess right-of-way and the other factors necessary for a summary street vacation as described in the above findings.



- 4. The Vacation Area is snown on the SUR Map No. 2016-020.
- 5. There will be no physical public or private utilities affected by the vacation of the Vacation Area, based on the absence of any objections from any utility company, and the public interest, convenience, and necessity do not require any easements or other rights be reserved for any public or private utility facilities that are in place in the Vacation Area and that any rights based upon any such public or private utility facilities shall be extinguished automatically upon the effectiveness of the vacation.
- 6. The Vacation Area is unnecessary for the City's present or prospective public street, sidewalk, or public service easement purposes.
- 7. Pursuant to the Streets and Highways Code Section 892, the Vacation Area is not useful as a non-motorized transportation facility for the reasons set forth herein.
- 8. The public interest, convenience, and necessity require that the City reserve from the vacation of the Vacation Area an easement for future street use pursuant to Streets and Highways Code Section 8340.
- 9. The street vacation shall be temporary and the Vacation Area shall cease to be vacated and shall revert to street use and publicly dedicated street and right-of-way as authorized under Streets and Highways Code Section 8340 upon the earliest of any of the following occurrences:
 - a. 42 months from the effective date of the street vacation ordinance; or
 - b. the expiration, termination, abandonment, and/or revocation of the Conditional Use authorization required to operate the Central Waterfront Navigation Center on the Vacation Area; or
 - c. the above-referenced Conditional Use authorization is not issued within eight months of the effective date of the street vacation ordinance; or
 - d. the expiration, termination, abandonment, and/or revocation of the MOU between the Port Commission and DHSH; or
 - e. a determination by the DHSH Director and the PW Director that an equivalent number of permanent shelter beds has been created at an alternate location or locations and all homeless residents housed at the Central Waterfront Navigation Center will have access to such location or locations.

NOW THEREFORE BE IT ORDERED THAT,

The Director approves all of the following documents either attached hereto or referenced herein:

- 1. Ordinance to vacate the Vacation Area
- 2. Vacation Area SUR Map No. 2016-020

The Director recommends that the Board of Supervisors move forward with the ordinance to temporarily vacate said Vacation Area to take effect and to be implemented by the City on the effective date of the street vacation ordinance.



The Director recommends the Board of Supervisors approve all actions set forth herein and heretofore taken by the Officers of the City with respect to this vacation. The Director further recommends the Board of Supervisors authorize the Mayor, Clerk of the Board, Director of Property, County Surveyor, and Director of Public Works to take any and all actions which they or the City Attorney may deem necessary or advisable in order to effectuate the purpose and intent of this Ordinance.

9/30/2016

10/3/2016

X · Bruce R. Storrs

Storrs, Bruce
City and County Surveyor
Signed by: Storrs, Bruce



Director Signed by: Nuru, Mohammed

Nuru, Mohammed



PORT COMMISSION CITY AND COUNTY OF SAN FRANCISCO

RESOLUTION NO. <u>16-38</u>

WHEREAS,	Charter Section B3.581 empowers the Port Commission with the power and duty to use, conduct, operate, maintain, manage, regulate and control the Port area of the City and County of San Francisco (City); and
WHEREAS,	under Charter Section B3.581, leases granted or made by the Port Commission shall be administered exclusively by the operating forces of the Port Commission; and
WHEREAS,	there are numerous homeless individuals present in and around Port property; and
WHEREAS,	the Department of Homelessness and Supportive Housing (HSH) proposes to create a temporary Navigation Center on Port property (the "Central Waterfront Navigation Center") to provide temporary housing and services to homeless individuals as they prepare to return home or to move into permanent housing; and
WHEREAS,	HSH wishes to enter into a Memorandum of Understanding (MOU) with the Port for use of a portion of 25 th Street between Michigan Street and Louisiana Street for the Central Waterfront Navigation Center for a period of up to 42 months; and
WHEREAS,	under the proposed MOU, the Port will be paid rent consistent with the Port's Parameter Rent Schedule; and
WHEREAS,	the proposed use of this portion of 25 th Street requires that the Board of Supervisors first vacate this portion of the street, which is a deadend street section not needed for access to adjacent property or to San Francisco Bay, for a temporary period of up to 42 months; and
WHEREAS,	this portion of 25th Street is not needed for public trust purposes, the Navigation Center is an acceptable interim use of Port property, and the Port will have the right to terminate the MOU upon six months' notice if the property is needed for a public trust purpose; and
WHEREAS,	the Port is willing to enter into an MOU on the terms and conditions summarized in the attached Memorandum dated September 9, 2016,

Administrative Code Section 106.3(b); and

Navigation Center for up to 3 years under San Francisco

subject to the Board of Supervisors' approval of the proposed street vacation ordinance and the operation of the Central Waterfront

WHEREAS, the permitted uses in the MOU are temporary in nature and on September 8, 2016, the Planning Department issued a determination that the permitted uses in the MOU satisfied the criteria for a Class 3 Categorical Exemption pursuant to California Environmental Quality Act Guidelines Section 15303; now therefore be it;

RESOLVED, that the Port Commission hereby approves the proposed MOU between the Port and HSH on terms substantially consistent with those described in the attached Memorandum; and be it further

RESOLVED, that the Port Commission hereby finds that the use of the portion of 25th Street between Michigan Street and Louisiana Street for the temporary operation of the Central Waterfront Navigation Center is a permissible interim use of public trust lands because (i) this portion of 25th Street is not needed for public trust purposes and does not provide access to San Francisco Bay; (ii) the term of the MOU will not exceed 42 months and the Port will have the right to terminate the MOU if this site becomes necessary for public trust purposes; (iii) no permanent structures will be constructed that prevent future public trust uses on this site; and (iv) the Port will receive fair market value rent for the use of this site; and be it further

RESOLVED that following approval by the Director of HSH, the Port Commission authorizes the Executive Director of the Port, or her designee, to execute the MOU on terms substantially consistent with those described in the attached Memorandum; and be it further

RESOLVED that the Port Commission authorizes the Executive Director to enter into any additions, amendments or other modifications to the MOU that the Executive Director, in consultation with the City Attorney, determines are in the best interest of the Port, do not materially increase the obligations or liabilities of the Port or materially decrease the public benefits accruing to the Port, and are necessary and advisable to complete the transaction and effectuate the purpose and intent of this Resolution, such determination to be conclusively evidenced by the execution and delivery by the Executive Director of any such documents.

I hereby certify that the foregoing resolution was adopted by the Port Commission at its meeting of September 13, 2016.

Amy Quesada

Diginally lajaed by Amy Quasda

Ditramsking Quesada o-Port of San
Fandica, our-Port Executive

Emiliarany quasd-defigion zoon, c-US
Date: 2016.10.00 000.0238-07007

Secretary

Tuesday, September 20, 2016



Angela Calvillo Clerk of the Board, City Hall City and County of San Francisco 1 Dr. Carlton Goodlett Place, Room 244 San Francisco, CA 94105

RE: Temporary abandonment of a portion of 25th Street

Dear Ms. Calvillo:

PG&E has no utility facilities within the proposed temporary vacated area of a portion of 25th Street between Michigan Street and Maryland Street, fronting Assessor's Blocks 4241, 4298 and 4299. Therefore, we do not object to the vacation.

Upon approval of the vacation by the City Council/Board of Supervisors, please send a copy of the Resolution of Vacation to:

Pacific Gas and Electric Company Steven Wu Land & Environmental Management 245 Market Street, N10A, Room 1081 San Francisco, CA 94105

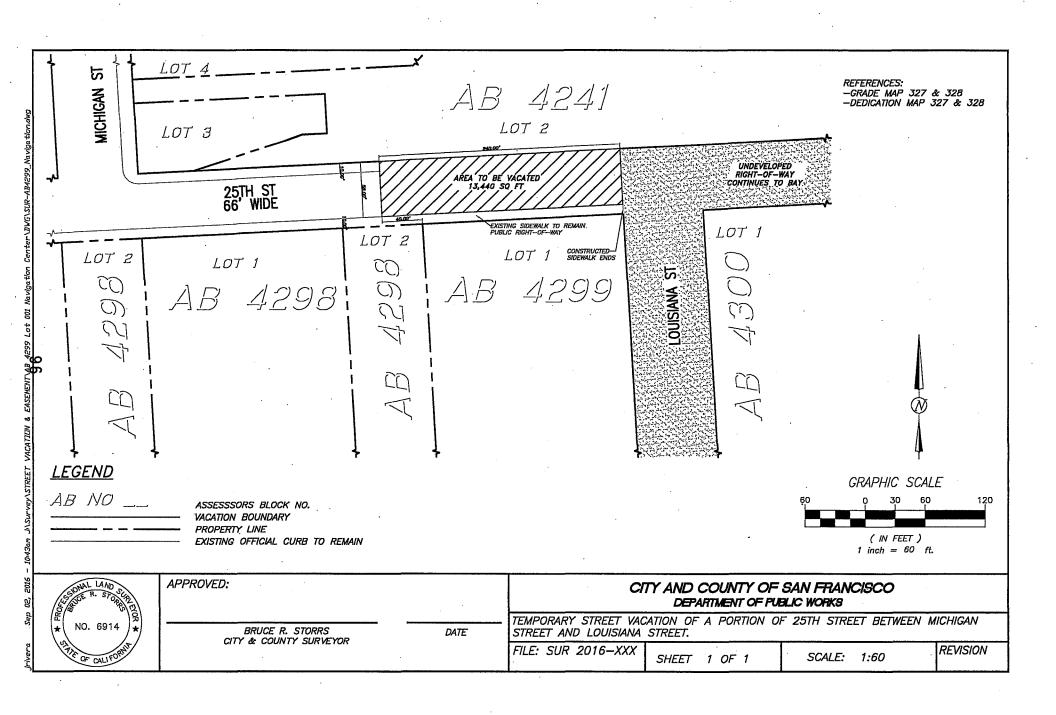
If you have any questions, please contact me at (415) 973-9384. Thank you for your cooperation.

Sincerely,

Steven Wu Land Tech

Cc. Javier Rivera, Assistant Engineer, SPDPW

Enclosure: SF Public Works Street vacation notice and associated SUR2016-xxx Map.





Edwin M. Lee Mayor

Mohammed Nuru Director

Bruce R. Storrs P.L.S. City and County Surveyor

Bureau of Street Use & Mapping 1155 Market St., 3rd floor San Francisco, CA 94103 tel (415) 554-5827 Subdivision.Mapping@sfdpw.org

sfpublicworks.org facebook.com/sfpublicworks twitter.com/sfpublicworks September 2, 2016

RE: Proposed temporary street vacation of a portion of 25th Street between Michigan Street and Maryland Street, fronting Assessor's Blocks 4241, 4298 and 4299.

The Office of the City and County Surveyor has received a request to investigate the street vacation of 25th Street, generally bounded by Assessor's Block 4241/Lot 002 to the north, Seawall Lot 355 (portions of Assessor's Block 4298/002, Assessor's Block 4299/Lot 001, and Assessor's Block 4300/Lot 001) to the south; Michigan Street to the west, and Seawall Lot 356 to the east

The vacation of the street is being requested in order to create a location for temporary homeless shelters as part of the Navigation Center program.

Please inform us within 30 days, whether or not you have any objections to this proposed vacations, or if you need additional time/information for review.

In the event that you must refer the documents to a public hearing, or a departmental committee, please notify us with the date and time of the scheduled hearing.

Should you have any objections, please state them in writing and include any pertinent maps or other documentation. If you have no objections please state so by return letter or email.

Your prompt response to this request is appreciated. If you have any question please call or email me at 415-554-5864 or <u>Javier.Rivera@sfdpw.org</u>.

Sincerely,

Favier Rivera

Javier Rivera

Assistant Engineer

Office of the County Surveyor





SMALL BUSINESS COMMISSION OFFICE OF SMALL BUSINESS.

CITY AND COUNTY OF SAN FRANCISCO EDWIN M. LEE, MAYOR

October 7, 2016

Ms. Angela Calvillo, Clerk of the Board City Hall Room 244 1 Dr. Carlton B. Goodlett Place San Francisco, CA 94102-4689

RE: BOS File No. 160961 [Summary Street Vacation - 25th Street - Temporary Navigation Center for Homeless Residents]

Small Business Commission Recommendation to the Board of Supervisors: Approval

Dear Ms. Calvillo,

On October 3, 2016, the Small Business Commission voted (6-0, 1 absent) to recommend that the Board of Supervisors approve BOS File No. 160961.

The Commission thanks the Department of Homelessness and Supportive Housing for its efforts to reduce homelessness in San Francisco. The 25th Street Navigation Center project has involved adequate public outreach and consensus-building efforts with residents and small businesses. The Commission is hopeful that the Navigation Centers will continue to achieve success in helping homeless individuals transition to permanent housing, an outcome that would benefit the individuals as well as the broader community of residents and local businesses. The Commission is pleased that the City recognizes the small business community as a key stakeholder in this important issue and extends its support for the proposed legislation.

Thank you for considering the Commission's comments. Please feel free to contact me should you have any questions.

Sincerely,

AMDick- Lidenzie

Regina Dick-Endrizzi

Director, Office of Small Business

cc:

Jason Elliott, Mayor's Office

Nicole Elliott, Mayor's Office

Jeff Kositsky, Department of Homelessness and Supportive Housing Sam Dodge, Department of Homelessness and Supportive Housing Lisa Pagan, Office of Economic and Workforce Development

Alisa Somera, Land Use & Transportation Committee



Central Waterfront Navigation Center: Street Vacation Ordinance Extension

Land Use & Transportation Committee May 18, 2020



Central Waterfront Navigation Center: Background

2

There are currently over 8,000 people experiencing homelessness in San Francisco, with over 5,000 people living unsheltered.

HSH has opened 8 Navigation Centers with 6 currently in operation. HSH opened the CWNC in 2017.





Central Waterfront Navigation Center: Current Operation

3

HSH contracts with Episcopal Community Services and Providence Foundation to operate the program

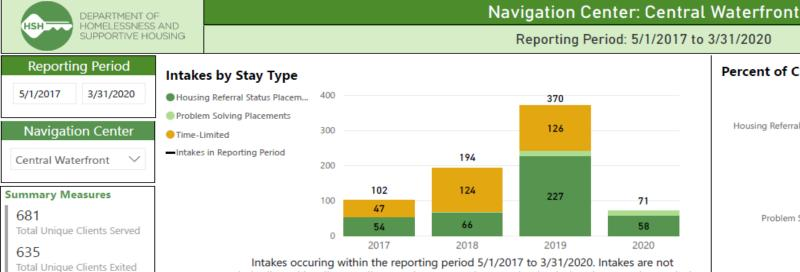
Onsite services include:

- Case management
- Medical care
- Housing assistance
- Benefits enrollment



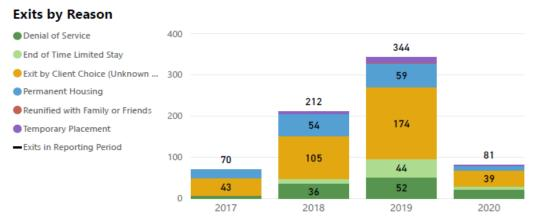


Central Waterfront Navigation Center: Stats

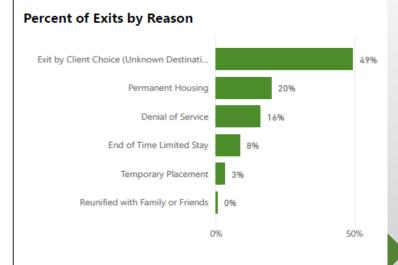


deduplicated by client. A client can have more than one intake during the reporting period.

Percent of Clients by Stay Type 57% Housing Referral Status Placements 38% Time-Limited Problem Solving Placements 50%



Exits occurring within the reporting period 5/1/2017 to 3/31/2020. Exits are not deduplicated by client. A client can have more than one exit during the reporting period.





Central Waterfront Navigation Center: Community Outreach

5

- → Prior to the opening in 2017, HSH & the Port led a significant community outreach process that resulted in an interagency community agreement.
- → Prior to the extension HSH, Port, SFPD and Public Works updated that agreement in partnership with the Dogpatch Neighborhood Association (DNA).
- ► Both Supervisor Walton and the DNA support the 5-year extension of the CWNC.
- April 28, 2020 the Port Commission approved the MOU to extend operations at the CWNC

Terms of Extension

- The original street vacation ordinance was limited to 3.5 years.
- This ordinance extends the vacation for 5 years, in alignment with the new MOU between HSH and the Port of San Francisco.



City Hall
1 Dr. Carlton B. Goodlett Place, Room 244
San Francisco 94102-4689
Tel. No. 554-5184
Fax No. 554-5163
TDD/TTY No. 554-5227

NOTICE OF PUBLIC HEARING BOARD OF SUPERVISORS OF THE CITY AND COUNTY OF SAN FRANCISCO LAND USE AND TRANSPORTATION COMMITTEE

NOTICE IS HEREBY GIVEN THAT the Land Use and Transportation Committee will hold a public hearing to consider the following proposal and said public hearing will be held as follows, at which time all interested parties may attend and be heard:

Date:

Monday, October 3, 2016

Time:

1:30 p.m.

Location:

Legislative Chamber, Room 250, located at City Hall 1 Dr. Carlton B. Goodlett Place, San Francisco, CA

Subject:

File No. 160961. Ordinance ordering the summary street vacation of a portion of 25th Street, which is generally bounded by Assessor's Parcel Block No. 4241, Lot No. 002 to the north, Seawall Lot 355 (portions of Assessor's Parcel Block No. 4298, Lot No. 002, Assessor's Parcel Block No. 4299, Lot No. 001, and Assessor's Parcel Block No. 4300, Lot No. 001) to the south, Michigan Street to the west, and Seawall Lot 356 (Assessor's Parcel Block No.1399, Lot No. 000) to the east, to facilitate construction of a temporary Navigation Center for homeless residents; authorizing the operation of a Navigation Center on the vacated portion of 25th Street for more than two years pursuant to

Administrative Code, Section 106.3(b); affirming the Planning Department's determination under the California Environmental Quality Act; adopting findings that the actions contemplated in this Ordinance are consistent with the General Plan, and the eight priority policies of Planning Code, Section 101.1; and

authorizing official acts in connection with this Ordinance.

In accordance with Administrative Code, Section 67.7-1, persons who are unable to attend the hearing on this matter may submit written comments to the City prior to the time the hearing begins. These comments will be made part of the official public record in this matter, and shall be brought to the attention of the members of the Committee. Written comments should be addressed to Angela Calvillo, Clerk of the Board, City Hall, 1 Dr. Carlton Goodlett Place, Room 244, San Francisco, CA 94102. Information relating to this matter is available in the Office of the Clerk of the Board. Agenda information relating to this matter will be available for public review on Friday, September 30, 2016.

Angela Calvillo Clerk of the Board

DATED: September 16, 2016

PUBLISHED: September 18 and 25, 2016

POSTED: September 19, 2016

CALIFORNIA NEWSPAPER SERVICE BUREAU DAILY JOURNAL CORPORATION

Mailing Address: 915 E FIRST ST, LOS ANGELES, CA 90012 Telephone (800) 788-7840 / Fax (800) 464-2839 Visit us @ www.LegalAdstore.com

Alisa Somera CCSF BD OF SUPERVISORS (OFFICIAL NOTICES) 1 DR CARLTON B GOODLETT PL #244 SAN FRANCISCO, CA 94102

COPY OF NOTICE

Notice Type:

GPN GOVT PUBLIC NOTICE

Ad Description

AS - 10/3/16 Land Use - 160961 Summary Street

Vacation

To the right is a copy of the notice you sent to us for publication in the SAN FRANCISCO EXAMINER. Thank you for using our newspaper. Please read this notice carefully and call us with ny corrections. The Proof of Publication will be filed with the County Clerk, if required, and mailed to you after the last date below. Publication date(s) for this notice is (are):

09/18/2016, 09/25/2016

EXM# 2926326

EXM# 2926326

NOTICE OF PUBLIC HEARING

BOARD OF SUPERVISORS
OF THE CITY AND
COUNTY OF SAN FRANCISCO
LAND USE AND TRANSPORTATION COMMITTEE
MONDAY, OCTOBER 3,
2016 - 1:30 PM
CITY HALL, LEGISLATIVE
CHAMBER, ROOM 250
1 DR. CARLTON B.
GOODLETT PLACE, SAN
FRANCISCO, CA
NOTICE IS HEREBY GIVEN
THAT the Land Use and
Transportation Committee
will hold a public hearing to
consider the following
proposal and said public
hearing will be held as
follows, at which time all
interested parties may attend
and be heard: File No.
160961. Ordinance ordening
the summary street vacation
of a portion of 25th Street,
which is generally bounded
by Assessor's Parcel Block
No. 4241, Lot No. 002 to the
north, Seawall Lot 355
(portions of Assessor's
Parcel Block No. 4298, Lot (portions of Assessor's Parcel Block No. 4298, Lot No. 002, Assessor's Parcel Block No. 4299, Lot No. 001, An invoice will be sent after the last of a temporary No. 4300, Lot No. 001) to the south, Michigan Street to the west, and Seawall Lot 356 (Assessor's Parcel Block No. 1399, Lot No. 000) to the charge(s) for this order is as follows. An invoice will be sent after the last of a temporary Navigation of a temporary Navigation Center for homeless authorizing the operation of a Navigation Center on the vacated portion of 25th Street for more than two years pursuant to Administrative Code, Section 108.3(b); affirming the Planning Department's determination No. 4300, Lot No. 001) to the affirming the Planning Department's determination under the California Environmental Quality Act; adopting findings that the actions contemplated in this adopting findings that the actions contemplated in this Ordinance are consistent with the General Plan, and the eight priority policies of Planning Code, Section 101.1; and authorizing official acts in connection with this Ordinance. In accordance with Administrative Code, Section 67.7-1, persons who are unable to attend the hearing on this matter may submit written comments to the City prior to the time the hearing begins. These comments will be made part of the official public record in this matter, and shall be brought to the attention of the members of the Committee. Written comments should be addressed to Angela Calvillo, Clerk of the Board, City Hall,

1 Dr. Cariton Goodlett Place, Room 244, San Francisco, CA 94102. information relating to this matter is available in the Office of the Clerk of the Board, Agenda information relating to this matter will be available for public review on Friday, September 30, 2016. -Angela Calvillo, Clerk of the Board



Legislative File No.



City Hall
1 Dr. Carlton B. Goodlett Place, Room 244
San Francisco 94102-4689
Tel. No. 554-5184
Fax No. 554-5163
TDD/TTY No. 544-5227

PROOF OF POSTING

160961

Description of Items:
Ordinance ordering the summary street vacation of a portion of 25th Street, which is generally bounded by Assessor's Parcel Block No. 4241, Lot No. 002 to the north, Seawall Lot 355 (portions of Assessor's Parcel Block No. 4298, Lot No. 002, Assessor's Parcel Block No. 4299, Lot No. 001, and Assessor's Parcel Block No. 4300, Lot No. 001) to the south, Michigan Street to the west, and Seawall Lot 356 (Assessor's Parcel Block No.1399, Lot No. 000) to the east, to facilitate construction of a temporary Navigation Center for homeless residents; authorizing the operation of a Navigation Center on the vacated portion of 25th Street for more than two years pursuant to Administrative Code, Section 106.3(b); affirming the Planning Department's determination under the California Environmental Quality Act; adopting findings that the actions contemplated in this Ordinance are consistent with the General Plan, and the eight priority policies of Planning Code, Section 101.1; and authorizing official acts in connection with this Ordinance.
I, Afred J. Carrero Jr , an employee of the City and County of San Francisco, posted the above described document(s) in at least three (3) public places along the street(s) to be affected at least ten (10) days in advance of the hearing (pursuant to CA Streets and Highways Code, Section 970.5):
Date: 9-16-/6
Time: $9A - 10A$
Location: 25 th ST
Signature:
Instructions: Upon completion, original must be filed in the above referenced file.



City Hall
1 Dr. Carlton B. Goodlett Place
Room 244
San Francisco, CA 94102-4689
Tel. No. 554-5184
Fax No. 554-5163
TDD/TTY No. 544-5227

September 20, 2016

SENT CERTIFIED MAIL (Return Receipt Requested)

Pacific Gas and Electric Company Land Management 111 Almaden Boulevard San Jose, CA 95113-2098 Attn: David Neal Pacific Gas and Electric Company Land and Environmental Management 245 Market Street, N10A, Room 1081 San Francisco, CA 94105 Attn: Steven Wu

SUBJECT: Summary Street Vacation - 25th Street (Temporary Navigation Centers)

Dear Messrs. Neal and Wu:

Enclosed, please find a copy of the following legislation, which will be considered by the Board of Supervisors Land Use and Transportation Committee on Monday, October 3, 2016, at 1:30 p.m. at City Hall, Legislative Chamber, Room 250 (Hearing Notice also enclosed):

File No. 160961 - Ordinance ordering the summary street vacation of a portion of 25th Street, which is generally bounded by Assessor's Parcel Block No. 4241, Lot No. 002 to the north, Seawall Lot 355 (portions of Assessor's Parcel Block No. 4298, Lot No. 002, Assessor's Parcel Block No. 4299, Lot No. 001, and Assessor's Parcel Block No. 4300, Lot No. 001) to the south, Michigan Street to the west, and Seawall Lot 356 (Assessor's Parcel Block No.1399, Lot No. 000) to the east, to facilitate construction of a temporary Navigation Center for homeless residents; authorizing the operation of a Navigation Center on the vacated portion of 25th Street for more than two years pursuant to Administrative Code, Section 106.3(b); affirming the Planning Department's determination under the California Environmental Quality Act; adopting findings that the actions contemplated in this Ordinance are consistent with the General Plan, and the eight priority policies of Planning Code, Section 101.1; and authorizing official acts in connection with this Ordinance.

Pacific Gas and Electric Company is receiving notice of this street vacation in response to letters received from Rodger Leatherman, dated July 21, 2015, and from Steven Wu, dated August 29, 2016, requesting that PG&E be notified of the adoption of street vacations and summary street vacations pursuant to California Streets and Highways Code, Sections 8346 and 8347.

Deputy Director, at (415) 554-7711 or email alisa.somera@sfgov.org.

If you have any questions or require additional information, please call Alisa Somera, Legislative

Sincerely,

Angela Calvillo Clerk of the Board

(Attachments)



City Hall
Dr. Carlton B. Goodlett Place, Room 244
San Francisco 94102-4689
Tel. No. 554-5184
Fax No. 554-5163
TDD/TTY No. 554-5227

September 14, 2016

File No. 160961

Lisa Gibson Acting Environmental Review Officer Planning Department 1650 Mission Street, Ste. 400 San Francisco, CA 94103

Dear Ms. Gibson:

On September 6, 2016, Mayor introduced the following proposed legislation:

File No. 160961

Ordinance ordering the summary street vacation of a portion of 25th Street, which is generally bounded by Assessor's Parcel Block No. 4241, Lot No. 002 to the north, Seawall Lot 355 (portions of Assessor's Parcel Block No. 4298, Lot No. 002, Assessor's Parcel Block No. 4299, Lot No. 001, and Assessor's Parcel Block No. 4300, Lot No. 001) to the south, Michigan Street to the west, and Seawall Lot 356 (Assessor's Parcel Block No.1399, Lot No. 000) to the east, to facilitate construction of a temporary Navigation Center for homeless residents; authorizing the operation of a Navigation Center on the vacated portion of 25th Street for more than two years pursuant to Administrative Code, Section 106.3(b); affirming the Planning Department's determination under the California Environmental Quality Act; adopting findings that the actions contemplated in this Ordinance are consistent with the General Plan, and the eight priority policies of Planning Code, Section 101.1; and authorizing official acts in connection with this Ordinance.

This legislation is being transmitted to you for environmental review.

Angela Calvillo, Clerk of the Board

By: Alisa Somera, Legislative Deputy Director Land Use and Transportation Committee

Attachment

 Joy Navarrete, Environmental Planning Jeanie Poling, Environmental Planning04



City Hall
1 Dr. Carlton B. Goodlett Place, Room 244
San Francisco 94102-4689
Tel. No. 554-5184
Fax No. 554-5163
TDD/TTY No. 554-5227

September 14, 2016

Planning Commission Attn: Jonas Ionin 1650 Mission Street, Ste. 400 San Francisco, CA 94103

Dear Commissioners:

On September 6, 2016, Mayor introduced the following proposed legislation:

File No. 160961

Ordinance ordering the summary street vacation of a portion of 25th Street, which is generally bounded by Assessor's Parcel Block No. 4241, Lot No. 002 to the north, Seawall Lot 355 (portions of Assessor's Parcel Block No. 4298, Lot No. 002, Assessor's Parcel Block No. 4299, Lot No. 001, and Assessor's Parcel Block No. 4300, Lot No. 001) to the south, Michigan Street to the west, and Seawall Lot 356 (Assessor's Parcel Block No.1399, Lot No. 000) to the east, to facilitate construction of a temporary Navigation Center for homeless residents; authorizing the operation of a Navigation Center on the vacated portion of 25th Street for more than two years pursuant to Administrative Code, Section 106.3(b); affirming the Planning Department's determination under the California Environmental Quality Act; adopting findings that the actions contemplated in this Ordinance are consistent with the General Plan, and the eight priority policies of Planning Code, Section 101.1; and authorizing official acts in connection with this Ordinance.

The proposed ordinance is being transmitted pursuant to Planning Code, Section 302(b), for public hearing and recommendation. The ordinance is pending before the Land Use and Transportation Committee and will be scheduled for hearing upon receipt of your response.

Angela Calvillo, Clerk of the Board

By: Alisa Somera, Legislative Deputy Director Land Use and Transportation Committee

c: John Rahaim, Director of Planning
Aaron Starr, Acting Manager of Legislative Affairs
Scott Sanchez, Zoning Administrator
Sarah Jones, Chief, Major Environmental Analysis
AnMarie Rodgers, Legislative Affairs
Jeanie Poling, Environmental Planning
Joy Navarrete, Environmental Planning



City Hall
Dr. Carlton B. Goodlett Place, Room 244
San Francisco 94102-4689
Tel. No. 554-5184
Fax No. 554-5163
TDD/TTY No. 554-5227

MEMORANDUM

TO:

Regina Dick-Endrizzi, Director

Small Business Commission, City Hall, Room 448

FROM:

Alisa Somera, Legislative Deputy Director Land Use and Transportation Committee

DATE:

September 15, 2016

SUBJECT:

REFERRAL FROM BOARD OF SUPERVISORS

Land Use and Transportation Committee

The Board of Supervisors' Land Use and Transportation Committee has received the following legislation, which is being referred to the Small Business Commission for comment and recommendation. The Commission may provide any response it deems appropriate within 12 days from the date of this referral.

File No. 160961

Ordinance ordering the summary street vacation of a portion of 25th Street, which is generally bounded by Assessor's Parcel Block No. 4241, Lot No. 002 to the north, Seawall Lot 355 (portions of Assessor's Parcel Block No. 4298, Lot No. 002, Assessor's Parcel Block No. 4299, Lot No. 001, and Assessor's Parcel Block No. 4300, Lot No. 001) to the south, Michigan Street to the west, and Seawall Lot 356 (Assessor's Parcel Block No. 1399, Lot No. 000) to the east, to facilitate construction of a temporary Navigation Center for homeless residents; authorizing the operation of a Navigation Center on the vacated portion of 25th Street for more than two years pursuant to Administrative Code, Section 106.3(b); affirming the Planning Department's determination under the California Environmental Quality Act; adopting findings that the actions contemplated in this Ordinance are consistent with the General Plan, and the eight priority policies of Planning Code, Section 101.1; and authorizing official acts in connection with this Ordinance.

Please return this cover sheet with the Commission's response to me at the Board of Supervisors, City Hall, Room 244, 1 Dr. Carlton B. Goodlett Place, San Francisco, CA 94102.

******************	*****	*******
RESPONSE FROM SMALL BUSINESS COMMISSION -	Date:	
No Comment		•
Recommendation Attached	•	



City Hall
1 Dr. Carlton B. Goodlett Place, Room 244
San Francisco 94102-4689
Tel. No. 554-5184
Fax No. 554-5163
TDD/TTY No. 554-5227

MEMORANDUM

TO:

Mohammed Nuru, Director, Public Works

Elaine Forbes, Interim Executive Director, Port of San Francisco

John Updike, Director, Real Estate Division

Jeff Kositsky, Director, Department of Homelessness and Supportive

Housing

Olson Lee, Director, Mayor's Office of Housing and Community

Development

Tiffany Bohee, Executive Director, Office of Community Investment and

Infrastructure

FROM:

Alisa Somera, Legislative Deputy Director Land Use and Transportation Committee

DATE:

September 15, 2016

SUBJECT:

LEGISLATION INTRODUCED

The Board of Supervisors' Land Use and Transportation Committee has received the following proposed legislation, introduced by Mayor Lee on September 6, 2016:

File No. 160961

Ordinance ordering the summary street vacation of a portion of 25th Street, which is generally bounded by Assessor's Parcel Block No. 4241, Lot No. 002 to the north, Seawall Lot 355 (portions of Assessor's Parcel Block No. 4298, Lot No. 002, Assessor's Parcel Block No. 4299, Lot No. 001, and Assessor's Parcel Block No. 4300, Lot No. 001) to the south, Michigan Street to the west, and Seawall Lot 356 (Assessor's Parcel Block No.1399, Lot No. 000) to the east, to facilitate construction of a temporary Navigation Center for homeless residents; authorizing the operation of a Navigation Center on the vacated portion of 25th Street for more than two years pursuant to Administrative Code, Section 106.3(b); affirming the Planning Department's determination under the California Environmental Quality Act; adopting findings that the actions contemplated in this Ordinance are consistent with the General Plan, and the eight priority policies of Planning Code, Section 101.1; and authorizing official acts in connection with this Ordinance.

If you have comments or reports to be included with the file, please forward them to me at the Board of Supervisors, City Hall, Room 244, 1 Dr. Carlton B. Goodlett Place, San Francisco, CA 94102 or by email at: alisa.somera@sfgov.org.

c: Frank Lee, Public Works
Daley Dunham, Port of San Francisco
Sophie Hayward, Mayor's Office of Housing and Community Development
Claudia Guerra, Office of Community Investment and Infrastructure

Office of the Mayor San Francisco



EDWIN M. LEE

TO:

Angela Calvillo, Clerk of the Board of Supervisors

FROM:

Mayor Edwin M. Lee

RE:

25th Street - Summary Street Vacation in Connection with Temporary

Navigation Center for Homeless Residents

DATE:

September 6, 2016

Attached for introduction to the Board of Supervisors is an ordinance ordering the summary street vacation of a portion of 25th Street, which is generally bounded by Assessor's Block 4241/Lot 002 to the north, Seawall Lot 355 (portions of Assessor's Block 4298/002, Assessor's Block 4299/Lot 001, and Assessor's Block 4300/Lot 001) to the south, Michigan Street to the west, and Seawall Lot 356 (Assessor's Block 1399/Lot 000) to the east, to facilitate construction of a temporary Navigation Center for homeless residents; authorizing the operation of a navigation center on the vacated portion of 25th Street for more than two years pursuant to Administrative Code Section 106.3(b); affirming the Planning Department's determination under the California Environmental Quality Act; adopting findings that the actions contemplated in this ordinance are consistent with the San Francisco General Plan and eight Priority Policies of Planning Code Section 101.1; and authorizing official acts in connection with this ordinance.

I respectfully request a waiver of the 30-day hold and that this item be calendared in Land Use Committee.

Should you have any questions, please contact Nicole Elliott (415) 554-7940.

SANFRAHCISCO 2016 SEP -6 PH 3: 47

Office of the Mayor SAN FRANCISCO



LONDON N. BREED MAYOR

TO: Angela Calvillo, Clerk of the Board of Supervisors

FROM: Sophia Kittler

RE: Summary Street Vacation - 25th Street - Continued Operation of

Temporary Navigation Center for Homeless Residents

DATE: Tuesday, April 21, 2020

Ordinance ordering the summary vacation of a portion of 25th Street, which is generally bounded by Assessor's Parcel Block No. 4241/Lot 002 to the north, Seawall Lot 355 (portions of Assessor's Parcel Block No. 4298/Lot 002, Assessor's Parcel Block No. 4299/Lot 001, and Assessor's Parcel Block No. 4300/Lot 001) to the south, Michigan Street to the west, and Seawall Lot 356 to the east, to enable extended operation of a temporary Navigation Center for homeless residents; affirming the Planning Department's determination under the California Environmental Quality Act; adopting findings that the actions contemplated in this legislation are consistent with the San Francisco General Plan and eight priority policies of Planning Code, Section 101.1; and authorizing official acts in furtherance of this ordinance.

Please note that Supervisor Walton is a co-sponsor of this legislation.

Should you have any questions, please contact Sophia Kittler at 415-554-6153.