File	No.	200536

Committee Item No.	<u>3</u>	
Board Item No.		

COMMITTEE/BOARD OF SUPERVISORS

AGENDA PACKET CONTENTS LIST

Comm: Public Safety & Neighborhood Services Date: June 11, 202					
Board of Supervisors Meeting: Date:					
Cmte Board					
Motion Resolution Ordinance Legislative Digest Budget and Legislative Analyst Youth Commission Report Introduction Form Department/Agency Cover Lette MOU Grant Information Form Grant Budget Subcontract Budget Contract/Agreement Form 126 – Ethics Commission Award Letter Application Public Correspondence	·	Report			
OTHER					
Tenderloin Neighborhood Plan – May 6, 2020					
FTI Relettal – Iviay 21, 2020	FYI Referral – May 27, 2020				
	Date: <u>J</u> և Date:	ıne 5, 2020			

Tenderloin Neighborhood Plan for COVID-19



Revised May 6, 2020

Administered by the Health Streets Operations Center via the Emergency Operations Center Participating Agencies:









Overview of the Plan:

Since the announcement of the shelter in place health order by Mayor London N. Breed, most neighborhoods throughout the City have complied. The City's emergency response works to ensure that essential services (e.g. food, water, shelter, safety, etc.) continue to be available to all residents of the city, recognizing that some communities face unique social adversities and structural barriers to reasonably shelter in place. While all neighborhoods have been impacted in various ways, the Tenderloin faces compounding, preexisting circumstances that COVID-19 has viciously exacerbated, including an increase in unsheltered homelessness, heightened congregating in permanent supportive housing, and a reduction of quality of life and safety for housed and unhoused residents, alike. The Tenderloin hosts the second largest African American population in the City, multi-generational households from Yemen, Latin America, the Philippines, and other regions, and dozens of vibrant, historic businesses. It is also the densest San Francisco neighborhood, where open-air drug sale and use, sex work, and homelessness are acute. The urgency of a comprehensive City response plan, driven through a lens of human dignity, equity and public health and safety is an expressed priority for Mayor Breed that agencies were instructed to collectively address.

Following the elevated need for City response and coordinated planning by the Human Rights Commission's Tenderloin Community Roundtable, on April 28th, a large, multi-agency and multi-stakeholder block-by-block Tenderloin Neighborhood Safety Assessment administered by the Healthy Streets Operation Center (HSOC) was conducted by over fifty City staff, nonprofit employees and volunteers across six geographic zones. This report compiles findings from these assessments, as well as community feedback, offering recommendations to address the needs of the Tenderloin during this global pandemic.

This report finds consistent challenges relating to:

- 1. inability to comply with social distancing, especially in lines for food and services
- 2. large tent encampments obstructing sidewalks and entrances for businesses and residences
- 3. increases in garbage and waste and resulting environmental health concerns
- 4. food and clean water insecurity for unsheltered individuals
- 5. inadequate access to hygiene stations for unsheltered individuals
- 6. significant concerns around criminal activity, including drug-dealing
- 7. lack of health services and education, especially for unsheltered individuals and residents of SROs
- 8. need to increase support for small businesses and nonprofit organizations
- 9. lack of safe recreational space, particularly for families, seniors and people with disabilities

To address these concerns, this report outlines an array of recommendations for the entire Tenderloin neighborhood, in general, and for 13 highly impacted priority blocks, specifically. These recommendations are community driven, utilizing City and other resources to:

- 1. address encampments by offering safe sleeping alternatives to unsheltered individuals
- 2. facilitate social distancing compliance by closing streets and limiting parking
- 3. ensure that all residents, housed and unhoused, have safe passage and access to their homes and businesses
- 4. improve access to hygiene stations, restrooms and garbage disposal for unhoused individuals
- 5. address food and water insecurity for housed and unhoused residents alike
- 6. increase police presence and activate community care ambassadors to mitigate public safety concerns
- 7. increase health services in the neighborhood
- 8. increased education and outreach to residents and businesses through a community care ambassador program

The work outlined in this plan has already begun. It will grow iteratively throughout the Tenderloin, with a focus on the 13 blocks that were identified through this assessment as having the most challenges, followed by the entire neighborhood. This work will be done in continued collaboration and partnership with the community, using an equity lens to guide these efforts. This plan will serve as a living document that will evolve over time.

Work that has already been started or completed includes:

- 1. installing six water manifolds to provide better access to drinking water
- 2. identifying high-risk unsheltered individuals and offering hotel rooms
- 3. opening a Safe Sleeping Village on Fulton street between Hyde and Larkin streets
- 4. increasing the number of Pit Stops and garbage cans
- 5. marking sidewalks where lines form in order to ensure social distancing
- 6. developing a community care ambassador program with local nonprofits

Immediate next steps include:

- 1. getting regular feedback from community stakeholders
- 2. developing a clear timeline and workplan (see Appendix D for a sample)
- 3. identifying resources required to implement this work
- 4. developing a list of lots, offices and other spaces that can be used to address street conditions
- 5. collaborating with local providers to leverage existing relationships
- 6. Developing a plan for small business outreach
- 7. developing a plan to ensure safe streets as COVID-19 restrictions are lifted

Principles:

The development and implementation of this plan is guided by the following principles:

- 1. Human dignity, equity and public health will be at the forefront of our work in the Tenderloin
- 2. The needs of Tenderloin residents, both housed and unhoused, must be the focus of all activities
- 3. This initiative is a partnership between the City, residents, businesses, nonprofits and other stakeholders
- 4. Efforts to address unsheltered homelessness will take a services-first rather than an enforcement approach
- 5. Special attention will be paid to the needs of families, children, older adults and people with disabilities

This is a living document that will evolve as the situation changes and additional feedback is received.

Process for Developing the Plan:

During the last two weeks of April 2020, numerous assessments and meetings were conducted to better understand the challenges facing the Tenderloin. The information collected has been incorporated into this plan. Below is a description of these assessments.

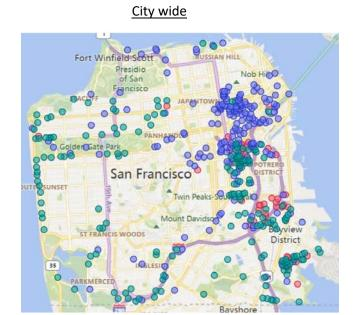
Stakeholder Meetings:

Mayor London N. Breed directed the Human Rights Commission (HRC) to establish a Tenderloin stakeholder roundtable at the end of March to identify and escalate urgent needs to the Emergency Operations Center (EOC). HRC hosted a forum where community members and organizations could collaborate with the City through a trusted agency partner. Through this forum, EOC and HRC received feedback from community members, nonprofit organizations, businesses and other stakeholders. This feedback guides the City's assessment and is incorporated into this plan. It is the City's intention to continue collaborating and partnering with neighborhood stakeholders on this plan.

Quarterly Tent Count:

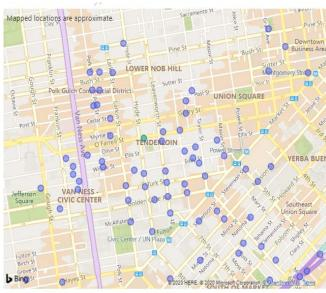
The City conducts quarterly citywide tent and vehicle counts to gauge the state of unsheltered homelessness throughout the City. The most recent tent count was conducted on April 22nd and showed citywide a 71% increase in the number of

tents and structures and a 12% decline in the number of vehicles compared to January 2020. In the Tenderloin neighborhood specifically, the recent count found 268 tents and structures in the Tenderloin including 18 sites with 6 or more tents and structures. This is a 285% increase in tents and structures in the Tenderloin from January 2020.



Legend: Both Tent and Vehicle Tent/Structure Vehicle/RV





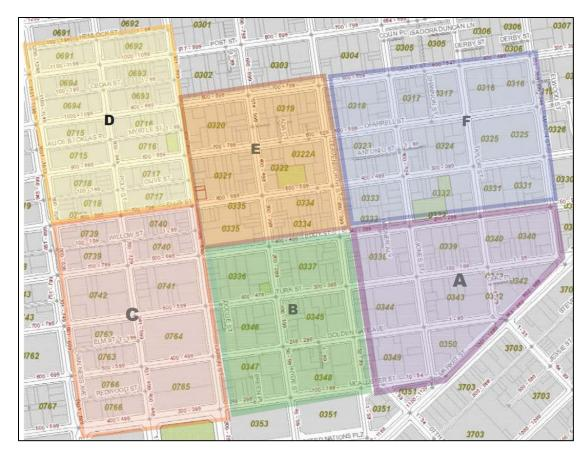
Legend: ● Both Tent and Vehicle ● Tent/Structure ● Vehicle/RV

Environmental Health Assessment:

The Environmental Health (EH) Brand of the SF Department of Public Health assessed three highly impacted areas of the Tenderloin on April 22, 2020: Willow between Larkin and Polk; Fulton between Hyde and Larkin; and Larkin between Eddy and Ellis. Their findings revealed significant issues relating to accumulation of garbage and waste, human feces, and rodents. See Appendix B for a detailed report.

Tenderloin Neighborhood Needs Assessment:

A team of representative City departments from the Healthy Streets Operation Center (Department of Emergency Management, Department of Public Health, Department of Homelessness and Supportive Housing, Human Rights Commission, San Francisco Police Department, San Francisco Fire Department, and Department of Public Works), SF Homeless Outreach Team, Felton Institute, and community groups and stakeholders was assembled to design and implement a robust Tenderloin Neighborhood Needs Assessment. This assessment was conducted on the morning of April 28th and consisted of multi-disciplinary teams walking each block of an area of the Tenderloin broken into six geographic zones. Each team used a standardized survey tool to evaluate each block on a set of safety and quality of life parameters relevant to their respective departments (see Appendix C). SF Homeless Outreach Team workers engaged directly with over 300 unsheltered individuals and collected information on their needs, level of vulnerability, and other information relevant to matching needs with available resources.



Tenderloin Neighborhood Safety Assessment geographic zones

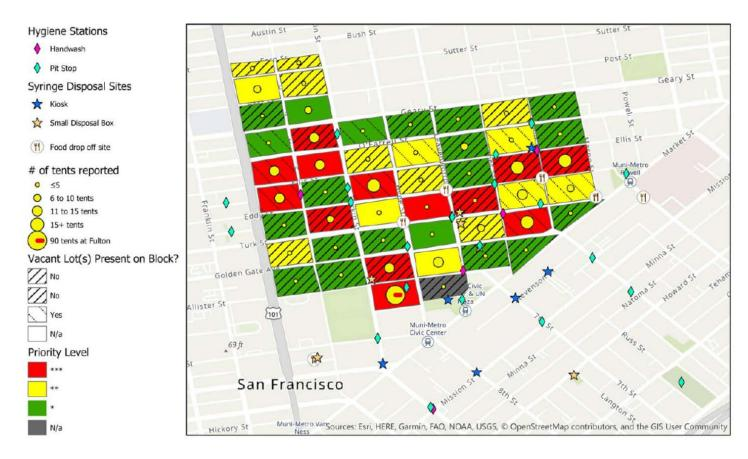
The tables below summarize the key findings from the Tenderloin Neighborhood Safety Assessment. The priority blocks are those with the highest concentration of health and safety concerns identified through the various assessments and discussions with community stakeholders. These blocks present unique challenges to the community and represent an opportunity for bold, multi-sectoral action to improve the health and safety of those in the area.

Overall	Priority Blocks
 49 blocks 251 tents reported 54 encampments 310 individuals engaged 13% qualify for a Shelter in Place room 13 blocks reported 100% SD Compliance 10 blocks reported 0 active businesses 9 blocks reported 0-30% business activity 6 blocks reported with vacant lots 13 blocks have space to close a parking lane 9 blocks have active homeless services present 	 13 blocks 159 tents 32 encampments 153 individuals engaged 15% qualify for a Shelter in Place room 2 blocks reported 100% SD Compliance 4 blocks reported 0 active businesses 5 blocks reported 0-30% business activity 4 blocks reported with vacant lots 7 blocks have space to close a parking lane 6 blocks have homeless services present

Zone	Priority Block #	# People	# tents	# of encampments	All social distancing compliant?	Vacant Lot(s) present?	% Active Businesses	Space to close parking lanes?	Homeless services already present?
Α	0338	3	4	2	Υ	N	25	N	Υ
Α	0343	9	17	2	N	Υ	25	N	N
В	0337	2	0	0	N	na	Υ	Na	Υ
В	0347	11	13	1	N	N	na	Υ	N
В	0353	22	0	1	N	na	na	Υ	N
С	0739	23	14	8	N	Υ	29	Υ	N
С	0741	0	6	na	Na	N	0	N	N
D	0716	14	13	4	N	N	0	Na	na
D	0717	12	15	1	N	na	50	Na	Υ
D	0718	10	14	1	Υ	Υ	0	Υ	Υ
E	0335	4	18	5	N	Υ	0	Υ	Υ
F	0331	17	16	3	N	N	10	Υ	N
F	0332	26	29	4	N	N	10	Υ	Υ

A draft action plan has been developed for each priority block and can be found in Appendix A. These 13 block plans detail the initial action the City and our community partners will be taking to improve conditions in the Tenderloin.

The maps below integrate findings from the assessment with other available data sources on locations of handwashing stations, pit stops, syringe disposal boxes and kiosks, recently implemented food drop off sites for unsheltered individuals, and available vacant lots. The colors and symbols are used to identify resources as well as the highest need areas of the neighborhood (red blocks).



The Human Rights Commission's Tenderloin Roundtable participants were consulted after the initial draft of this plan to ensure that it was informed by the experiences of local residents and organizations. Please refer to Appendix E to see detailed feedback and comments from community members on Tenderloin neighborhood conditions. Some of the greatest concerns expressed were:

- Strong opposition to any kind of citation/legal consequence for violating social-distancing guidelines unless individuals are offered an alternative, safe place to stay;
- Call for more active collaboration and information-sharing with community-based organizations in the Tenderloin; and
- Request that several sites in the area be activated to support resource distribution.

More detailed feedback was incorporated into the block plans found in Appendix A.

Recommendations:

Please note that the following recommendations are in draft form. They will evolve and change with community feedback and as the situation on the ground changes. We have not yet developed a timeline or assessment of the resource needs and availability.

Neighborhood-wide recommendations:

Category	Detail	
Stakeholder engagement	 Establish a program for increased community outreach workers and ambassadors Improve and formalize participation and feedback process with community groups Increase outreach to residents and businesses 	
Address encampments with safe sleeping alternatives	 Follow DPH guidance on best practices for health and safety in encampments Establish sanctioned Safe Sleeping Sites in and outside of the Tenderloin Identify and refer vulnerable, unsheltered individuals to Shelter in Place Sites Develop a clear policy on tents in the neighborhood Implement a re-encampment prevention plan 	
Criminal activity and drug use	 Follow police guidance on methods to address drug dealing and other concerns Work with DPH on increased access to treatment 	
Social distancing	 Follow DPH guidance on social distancing best practices in tents and by individuals Work with service providers to create safe processes for standing in lines for services Implement visual indicators of appropriate social distancing in key areas Shift encampments beyond the borders of the Tenderloin 	
Pedestrian and business safe access	 Ensure neighbors have safe, socially distanced access to entrances and exits Close streets and parking to facilitate safe travel in the neighborhood Activate open spaces for family recreation 	
Sanitation	 Distribute and encourage use of garbage bags to unsheltered individuals Increase access to garbage and safe syringe disposal Address emerging rodent issue through controlling waste and direct mitigation 	
Food and water	 Increase food distribution to food insecure areas Minimize food waste Establish consistent access to potable water for unsheltered individuals 	
Hygiene safety	 Scale up access to hygiene stations and bathrooms based on population size demand Improve access to showers Distribute masks, hygiene kits and other supplies regularly SFPD, SFFD and DPH to identify and address safety violations 	
Health	 Establish Tenderloin COVID-19 testing site Explore opening day-use facilities, including the use of vacant store fronts Expand access to medical services 	

Priority Block Recommendations:

Detailed plans for the thirteen priority blocks can be found in Appendix A. Note this is not meant to imply these are the only blocks where work will occur.

Block	Summary
331: Ellis, Eddy, Taylor, Mason	1. Add a hygiene station at the store front on 100 Eddy. 2. Close westbound lane on Eddy between Mason and Taylor for sidewalk and socially distance. 3. Relocate large encampment on Eddy.
335: Larkin, Hyde, Eddy, Ellis	1. Add a Pit Stop on Eddy. 2. Promote safe sleeping guidelines on Eddy. 3. Address issue with standpipes. 4. Resolve large two large encampments.
332: Jones, Taylor, Ellis, Eddy	1. Close Ellis Street between Jones and Taylor for use by GLIDE (or possibly Taylor). 2. Open various programs 24/7 for restroom access. 3. Establish a safe sleeping area on the sidewalks, possibly on block 0325 and relocate all 29 tents. 4. Ensure consistent access to Boedecker Park for all resident
717: O'Farrell, Ellis, Polk, Larkin - Olive Alley	1. Lease parking on Olive (Civic Center Inn) to thin encampment. 2. Lease parking from Civic Center Inn on Ellis for toilets. 3. Provide portable toilets/handwash. 4. Close parking lane on Ellis. 5. Partner with City Hope for meals and restrooms.
718: O'Farrell, Ellis, Van Ness, Polk - Olive Alley	1. Provide toilet and handwash at Olive/Polk. 2. Close parking lane on Ellis 3. Contact Alexis Park Motel for shelter. 4. Request tent occupants to move away from residential doorways
716: Geary, O'Farrell, Polk, Larkin - Myrtle	1. PIT Stop located at Larkin/Myrtle, closed at 9:00 AM; make sure it is open 24/7. 2. Promote tent separation at encampments. 3. Great American Music Hall on O'Farrell is closed could be used for restrooms. 4. Resolve or sanction the encampment in the alley.
739: Ellis, Polk, Larkin, Eddy, Van Ness - Willow	Take the following steps to address encampment on Willow: 1. Setup a PIT Stop at the northwest corner of Polk and Willow Streets. 2. There is a need for a used needle kiosk if the PIT Stop can't be setup. 3. Physical barriers (k-rails?) need to be implemented to reduce the number of unsheltered population on the block; remove mid-block metal barricades (ineffective). 4. Temporarily remove unsheltered population in order to conduct deep cleanings on a regular basis. 5. Investigate the possibility of utilizing the (2) open spaces found adjacent to City College (750 Eddy Street - Potential Safe Sleeping).
741: Eddy, Larkin, Turk, Polk	1. Remove the installed barricades. 2. Conduct regular deep cleaning (steamer) on a regular basis. 3. Routinely outreach to remind the unsheltered occupants of the need to maintain social distancing.
353: Fulton, Hyde, Larkin, McAllister	Will be establishing a safe sleeping area between the Asian Art Museum and Library to address the large encampment there and offer alternatives to others in the Tenderloin.
347: Larkin, Hyde, Golden Gate, McAllister	Relocate encampment to safe sleeping area on block 353.
337: Eddy, Turk, Hyde, Leavenworth	Set up safe sleeping site or hygiene center at vacant lot on Hyde and Turk.
343: Taylor, Turk, Jones, Golden Gate	Set up a hygiene center at the lot on Turk and Jones.
338: Jones, Turk, Leavenworth, Eddy	1.Reach out to Kroc Center to explore capacity for partnership. 2. Address persistent drug dealing on this block. 3. Continued outreach on social distancing.

Conclusion:

This report is a first step towards better understanding and addressing the complex, urgent issues facing the Tenderloin. Additional input and collaboration from members of the community and city agencies is needed to deliver on these recommendations and to continually assess the health and safety issues in the community moving forward. While this report provides key recommendations for neighborhood-wide improvements, it focused in greater detail on 13 priority blocks. It is hoped that exploring these recommendations in high priority areas will have cascading, positive impact on the broader neighborhood. That said, further work is necessary to ensure the other 36 blocks not specifically identified as initial priority blocks are supported with the services and tools needed to make positive impact.

APPENDIX A: Priority Block Recommendations:

The following block plans detail findings and action steps to address some of the persistent and complex issues on each priority block. While no block is the same and unique solutions should be tailored accordingly, across most of the 13 priority blocks, there were consistent challenges were identified across several blocks.

These consistent issues include: presence of large-scale encampments blocking pedestrian areas, non-compliance with social distancing between tents, individuals gathering on the street, and around service providers and businesses, presence of garbage, food waste, and human waste, food and potable water insecurity, and insufficient access to hygiene stations.

Key consistent recommendations to address these issues include: strategic partial/full street or parking closures to improve pedestrian access and safety, improving number of well-maintained hygiene stations, enforcement of public health orders when appropriate, leveraging closed storefronts for service or supply drop off sites, and activating community organization partnerships to improve access to showers and other vital community-based services and spaces.

Block Number:	331 Zone: F			
Streets:	Ellis, Eddy, Taylor, Mason			
Observations:	This block has three encampments with 15 tents; 12 are at 100 Eddy and needs to be resolved as the sidewalk is totally blocked and the block cannot be safely navigated. Fire department noted numerous violations of fire and health safety. DPH noted inadequate access to restrooms and water as well as the presence of feces on the street.			
Opportunities & Partnerships:	There is an empty store front and Eddy and Taylor that could possibly be used for services (TNDC site). There is the possibility of street closure on Eddy.			
Recommendations	1. Add a hygiene station at the store front on 100 Eddy. 2. Close westbound lane on Eddy between Mason and Taylor for sidewalk and socially distance tents on Eddy or relocate. 3. Explore safe sleeping in nearby blocks with no residences or open businesses.			
	Actions Steps			
DPW	Explore use of nearby open spaces for safe sleeping			
MTA	Possible closure of Eddy			
PUC	None			
REC	None			
SFPD	Promote adherence to social distancing and general health codes whenever possible. Issue citations as a last resort.			
SFFD	Issue fire code violation notices as needed			
DPH	None			
HSH	Talk with TNDC about 100 Eddy Street storefront for restrooms and access to water, etc.			
Community	"MTA's slow streets program is supposed to be a solution to transportation cuts and in the TL the 31 Balboa was cut which runs parallel to Eddy street. Members of the TL Traffic Safety Task Force suggest removing a lane/parking on Eddy (between Polk and Taylor) to allow people to walk in the street and properly social distance."			
Other	None			

Block Number:	332	Zone: F	
Streets:	Jones, Taylor, Ellis, Edd		
Observations:	This is a highly impacted 26 people. There are is safely navigated by reand fire escapes. Publicadequate access to dri	ed block with four encampments and 29 tents. HOT engaged with sources with social distancing (Glide line) and the block cannot be sidents. Fire found numerous violations including blocked entrances c Health identified issues with rodents and garbage and in nking water.	
Opportunities & Partnerships:	•	ofits are located on the block. There are opportunities for street cial distancing at Glide. There is water access (hydrants). There are et closure.	
Recommendations	1. Close Ellis Street between Jones and Taylor for use by GLIDE (or possibly Taylor). 2. Open various programs 24/7 for restroom access. Establish a safe sleeping area on the sidewalks around block 0325 and relocate all 29 tents 3. Ensure consistent access to Boedecker Park for all residents.		
	A	ctions Steps	
DPW	Establish safe sleeping and syringe disposal. C	area on block 0325. Set up line on Ellis Street with garbage cans Conduct cleaning/pest.	
МТА	Explore possibility of s	treet closure on Ellis and sidewalk closure of entire block 0325	
PUC	None		
REC	Ensure consistent access to Boedecker Park		
SFPD	Promote adherence to social distancing and general health codes whenever possible. Issue citations as a last resort.		
SFFD	Issue fire code violation notices as needed		
DPH	Work with Glide, YWAM, Mercy, SFPD to open		
HSH	Develop check-in/staffing plan for safe sleeping area		
Community	 Glide to work with City on improving line and food distribution [300 Ellis Safety Block Group] Need to plan for organic encampment growth on this block if a safe sleeping site is set up here "it sounds like St. Anthony's plan to only close down during business hours has mitigated some of this on the 100 Golden Gate block. However, we also know that it has taken St. Anthony's a substantial amount of staff to safely and effectively do this every day. We want to be transparent about what we are, and are not able to, manage at this time in addition to the essential services we are working hard to maintain." [300 Ellis Safety Block Group]: "We are very concerned that the heavy presence of police officers on 325 will deter folks who generally do not share a positive relationship with law enforcement from essential services such as food, showers, and harm reduction (syringe access, etc.) from the 300 Ellis block" 		
Other	None	- ·	

Block Number:	335	Zone: E
Streets:	Larkin, Hyde, Eddy, Ell	S
Observations:	nine tents not properl	ments and 18 tents. Eddy St southside between Larkin and Hyde, y spaced and need to be distanced from essential businesses. Tent man waste observed on the sidewalk with no evidence of rodents.
Opportunities & Partnerships:		

Recommendations	1. Add a Pit Stop on Eddy. 2. Promote safe sleeping guidelines on Eddy. 3. Address issue with standpipes. 4. Resolve large encampments.		
	Actions Steps		
DPW	Pit Stop on Eddy.		
MTA			
PUC			
REC			
SFPD	Promote distance and obstruction of sidewalk.		
SFFD	Missing caps on standpipes.		
DPH			
нѕн	HOT to inform encampment of need to comply with safe sleeping guidelines.		
Community			
Other	Possible food drop		

Block Number:	717	Zone: D		
Streets:	O'Farrell, Ellis, Polk, La	rkin - Olive Alley		
Observations:	Ellis at Civic Center Inn - 1 encampment of 15 tents noted, tents not 6' apart, sidewalk on north side of Ellis is not passable, garbage noted, no consistent access to food or water, no toilet, handwash or shower access, garbage and belongings scattered on sidewalk, 2 individuals noted without tents. Too many tents for sidewalk space, some will need to be moved.			
Opportunities & Partnerships:	1) Close north parking lane on Ellis to either provide pedestrian passage or protected area for tents. 2) Obtain parking spaces from Civic Center Inn for portable toilets and handwash 3) City Hope at 45 Olive has commercial kitchen and capacity to feed more 4) Civic Center Inn parking on Olive could be used to thin the encampment on Ellis or for portable toilets			
Recommendations	1) Lease parking on Olive (Civic Center Inn) to thin encampment 2) lease parking from Civic Center Inn on Ellis for toilets 3) provide portable toilets/handwash 3) Close parking lane on Ellis 4) Partner with City Hope for meals			
	Actions Steps			
DPW	1) Provide portable toilets/handwash			
МТА	1) Consider closure of north parking lane on Ellis			
PUC	1) Hydrant available to provide water			
REC	None			
SFPD	1) When additional space is obtained move tents to allow for distancing			
SFFD	None			

DPH	1) Syringe disposal
нѕн	 Work with Civic Center Inn to lease parking spaces, front and back Work with City Hope to provide meals
Community	"D6 community organizer from SF Bicycle Coalition here. As a member of the TL Traffic Safety Task Force we ask parking removal happen on Ellis street between Taylor and Polk street"
Other	

Block Number:	718	Zone: D		
Streets:	O'Farrell, Ellis, Van Ness, Polk - Olive Alley Problem Area			
Observations:	closer than 6' from res public restroom facilit	ncampment of 14 tents noted by PD, some fecal matter noted, tents sidential entrances, garbage noted by PD, no syringe disposal units, no ties, 2 people noted by HOT to not be in tents, no water source		
Opportunities & Partnerships:	restrooms and handw	live and Polk could be water source and/or location for portable vash station 2) Possible parking lane closure on Ellis (residential garage under Theater at Polk/O'Farrell is currently unused 4) Possible tel at Ellis/Polk?		
Recommendations	T	handwash at Olive/Polk 2) Look at closing parking lane on Ellis 3) lotel for shelter 4) Request tent occupants to move away from		
		Actions Steps		
DPW	1) Provide toilet and h	handwash at Olive/Polk 2) Provide water 3) Provide showers		
MTA	Consider parking lane closure on Ellis			
PUC	None			
SFPD	None Encourage occupants to stay 6' from doorways			
		to stay of from doorways		
SFFD	None			
DPH	Provide syringe dispos	sal		
нѕн	1) Consider Alexis Park Motel for shelter 2) Contact parking lot owner at Olive/Polk for installation of portable toilets and handwash			
Community				
Other				

Block Number:	716	Zone:	
Streets:	Geary, O'Farrell, Polk & Larkin - Myrtle Alley (problem area)		
Observations:	PD noted 4 separate encampments with a total of 13 tents, tents were not spaced at 6', block could not be Navigated by pedestrians, garbage and fecal matter present. 2 individuals, noted by HOT - not in tents		
Opportunities & Partnerships:			
Recommendations	portable toilet and har	Larkin/Myrtle, closed at 9:00 AM. Make sure it is open24/7 or provide ndwash station. 2)Promote tent separation. 3) Great American Music sed could be used for shelter/restrooms.	
		Actions Steps	
DPW	Open Pit Stop 24/7, Pr	ovide portable toilet/handwash. Provide showers	
MTA	None		
PUC	None		
REC	None		
SFPD	Promote tent spacing		
SFFD	None		
DPH	Provide face coverings		
нѕн	Provide meals - Follow water facilities	up with Great American Music Hall about shelter and/or restroom	
Community			
Other			

Block Number:	739	Zone: C
Streets:	Ellis, Polk, Willow, Lark	kin, Eddy and Van Ness Ave.
Observations:	There are approximate Willow Street. The side extend from Van Ness the street. Fire observed distancing concerns for found there was little washing station found inoperable at the time sidewalk and street. We the unsheltered is a minimal will be sidewalk and street.	ely (30) tents and improvised structures found on the 100 block of ewalks were impassable on both the north and south as the tents. Avenue to Polk Street. There were bicycle parts found on both sides of ed numerous violations. Public Health and PD observed social or the entire block, both for sheltered and unsheltered populations. We to no masks being worn by the unsheltered population. There was a at the southwest corner of Polk and Willow, however, in was a of assessment (0800 hours). There were used needles found on the Ve also observed fecal matter and urine trails. The closest restroom for sobile porta pottie found at the intersection of Willow and Larkin
	available.	e inoperable washing station, there is not a water source currently
Opportunities & Partnerships:	, ,	establishments found at the northwest corner of the intersection of ts. There is also metered parking found on the westside of Polk which r a PIT Stop.

Recommendations	1. Setup a PIT Stop at the northwest corner of Polk and Willow Streets. 2. Increase outreach to remind the unsheltered population of the importance of Social Distancing. 3. Provide the unsheltered population with the following supplies; masks, sanitizer, gloves and prophylactics. 4. There is a need for a used needle kiosk if the PIT Stop can't be setup. 5. Physical barriers (k-rails?) need to be implemented to reduce the number of unsheltered population on the block. 6. Enforcement measures to reduce the risk of fires and COVID - 19 spread (Distancing). 7. Remove mid-block metal barricades (ineffective). 8. Temporarily remove unsheltered population in order to conduct deep cleanings on a regular basis. 9. Investigate the possibility of utilizing the (2) open spaces found adjacent to City College (750 Eddy Street - Potential Safe Sleeping)
	Actions Steps
DPW	Explore the setup of PIT Stop
MTA	None
PUC	None
SFPD	Promote adherence to social distancing and general health codes whenever possible. Issue citations as a last resort.
SFFD	Conduct routine inspections of location to assess fire safety compliance.
DPH	Provide essential health provisions (i.e. water, masks, clean syringes, prophylactics, etc). Assess mental health, substance abuse and COVID-19 symptomatic population on regular basis in area.
нѕн	Assess unsheltered population for shelter consideration and locate at risk individuals for temporary shelter.
Community	Observe and report on area activities to City Officials for immediate concerned matters.
Other	Consider closing area and turning at least part of it into a safe sleeping site in the alley or on the City College parking lot.

Block Number:	741	Zone: C	
Streets:	Eddy, Larkin, Turk and Polk Streets		
Observations:	There was (2-3) tents found at the southwest corner of Eddy and Larkin Streets. The small encampment was found observing social distancing, however, the occupants were utilizing the installed metal barricades as supports for their improvised structure. There was quite a bit of fecal matter and urine trails streaming from the encampment. There encampment was encroaching the sidewalk making it unpassable for our disable population.		
Opportunities & Partnerships:	None		
Recommendations		d barricades. 2. Conduct regular deep cleaning (steamer) on a regular reach to remind the unsheltered occupants of the need to maintain	
	Α	ctions Steps	
DPW	Remove barricades and steam clean regularly.		
МТА	None		
PUC	None		
REC	None		
SFPD	None		
SFFD	None		
DPH	Assess for health conce	erns and provide essential health supplies.	
нѕн	Assess for housing and	locate at risk clientele.	

Community	Observe and report on concerning activity to City Officials.
	"Members of the TL Traffic Safety Task Force suggest a lane closure/parking removal on Turk street between Jones and Leavenworth to accommodate as open space for the hundreds of families that live on that block."
Other	

Block Number:	353	Zone:	В
Streets:	Fulton, Hyde, Larkin, N	/IcAllister	
Observations:			ry and Asian Art Museum with 90 tents and counting. The
	situation is extremely	unsafe and	unhealthy.
Opportunities & Partnerships:	Can use open space to	create sand	ctioned safe sleeping site.
Recommendations	Create a safe sleeping	site in Fulto	n Plaza
		Actions Ste	os
DPW	Conduct a fit test for a	safe sleepir	ng site and develop as appropriate
MTA	Explore street closure		
PUC			
REC			
SFPD	Assist with the assessr	nent of safe	sleeping site. Ensure no other camping in the area
SFFD	Assist with the assessr	nent of safe	sleeping site
DPH	Provide health service	s or a mini h	ealth fair at site
HSH	Identify provider for sa	afe sleeping	site
Community			
Other			

Block Number:	347	Zone: B	
Streets:	Larkin/Hyde/Golden Gate/McAllister		
Observations:	200 Block of McAllister on N/S 13 tents not in compliance with social distancing.		
Opportunities & Partnerships:	None noted.		
Recommendations	Install showers and electrical poles at McAllister and Larkin. Add Sharps disposal containers. Add a Pit Stop unspecified location. Alternatively, move to safe sleeping site on block 353. Community member pointed out two trees on northeast corner of GG and Hyde that are very obstructive and encouraging loitering/illicit activities. Trees could be trimmed back to make space clearer and safer		
Actions Steps			
DPW	See block 0353		
МТА			

_ _ _

PUC	Trim back two trees on NE corner of Golden Gate and Hyde
REC	
SFPD	
SFFD	
DPH	
HSH	
Community	"Jodie Medeiros/Walk SF - The TL Traffic Safety Task Force has identified Golden Gate as a desired street for additional street space. Possible partners could include: Golden Gate Block Safety Group, Madonna House & St Francis Living Room"
Other	

Block Number:	337	Zone: B
Streets:	Eddy/Turk/Hyde/Leaven	worth
Observations:	400 blk of Eddy: 9 tents Hyde(non-specific).	sidewalk filthy, many people hanging out. Eight tents at Turk and
Opportunities & Partnerships:	N/E corner of Turk and H	lyde possible safe sleeping site.
Recommendations	Syringe disposal and har	dwashing stations needed, preferably at site on Turk and Hyde.
	Ac	tions Steps
DPW	Explore lease of site at T	urk and Hyde.
МТА		
PUC		
REC		
SFPD		
SFFD		
DPH		
HSH		
Community	block of Turk. If that block (11 o "There is a vaca (east) side of Hy "Set up harm re services includi "Eliminate park traffic on Turk t difficult." "Jodie Medeiro Hospitality Hou	the map correctly, Block 337 includes the 200 block of Hyde and 300 so, this should be updated to show that there are 18 tents around in Hyde, 1 one Eddy, 2 on Leavenworth, and 4 on Turk)." int lot at Turk & Hyde. There is room to remove parking on the even of where there are the most tents." induction/services at vacant lots to provide a place for people to accessing food and medical screening/testing." ing on the East side of the street to allow pedestrian passage. Slow o increase pedestrian safety. There are eleven tents making passage increase pedestrian safety. There are eleven tents making passage is fall on this block. We should be doing all we can to give sidewalk its. Recommend removing parking on Turk/Eddy (31 bus route) to allow the space."
Other		

Block Number:	Zone: A
Streets:	Taylor, Turk, Jones, Golden Gate
Observations:	Taylor: Mostly clean and clear. No tents. Code Tenderloin located here. Golden Gate theater. Golden Gate: Heavily encamped area. Sidewalks unpassable to pedestrians. Jones: large scale encampment (>20 tents), parking lot at 180 Jones (new fence, empty lot). Turk: Large parking garage, several empty store fronts including a bar. Small number of tents.
Opportunities & Partnerships:	Taylor and Turk recently renovated storefront could be opportunity. Code Tenderloin partnership opportunity. 180 Jones could be used as a safe sleeping site or health/hygiene station.
Recommendations	Add hygiene station to Jones. Continue consistent garbage pickup and washing on Jones and Golden Gate.
	Actions Steps
DPW	Add hygiene station to Jones. Continue consistent garbage pickup and washing on Jones and Golden Gate.
MTA	Explore minimizing parking along Golden Gate and 180 Jones parking lot.
PUC	
REC	
SFPD	Continue to monitor drug dealing in the area to minimize violence.
SFFD	
DPH	
HSH	Connect with Code Tenderloin to discuss partnership opportunities
Community	"Jodie Medeiros/Walk SF - Removing parking could allocated for people space - and free up the sidewalk for safe passage." 180 Jones is perfect location for resources (handwashing stations, bathrooms, outreach access points, etc.
Other	

Block Number:	338	Zone: A		
Streets:	Jones, Turk, Leavenworth, Eddy			
Observations:	•	Eddy: TL PD station. Recently closed Dollar Store. Small grocery store with some fresh		
		g program (SRO). Very low-key block, no tents, minimal or no drug		
	activity.	residential buildings, laundromat, southern end tends to be open air		
	drug dealing area. Fev	-		
	Turk: Corner store without fresh produce, multiple vacant storefronts, auto shop, Kroc Center (PSH site run by Salvation Army). Minimal unsheltered individuals in tents. Handwashing station at Jones and Turk.			
	Jones: Corner store, restaurant service socially distanced, Boys and Girls Club.			
Opportunities & Partnerships:	This block is less directly impacted by unsheltered individuals, however, there is some drug activity and several potential opportunities to service surrounding areas. There are opportunities to ensure this block stays somewhat well controlled and as a place for accessing services.			
	Kroc Center could be used for bathrooms and showers. They also have a basketball court space in their community center that could potentially be leveraged. Multiple corner stores could help with food access issues. Laundromat could assist unsheltered individuals in the area. Partnerships with TL PD station.			
Recommendations	Continue vigilant outre	each to ensure it remains somewhat stable.		
	Reach out to Kroc Cen	ter to explore capacity for partnership.		
	Connect with PD station	on about drug dealing issues.		

	Identify food access locations (corner stores, restaurants) to be leveraged for surrounding areas to ensure social distancing maintained.
	Actions Steps
DPW	Continue consistent cleaning to keep area clear.
MTA	
PUC	
REC	
SFPD	Continue collaboration to ensure drug dealing remains controlled in this area.
SFFD	
DPH	
нѕн	Connect with Kroc Center to assess possible partnership for bathrooms, showers, community areas, etc. Connect with Boys and Girls Club to assess potential for partnership.
Community	
Other	



APPENDIX B: DPH Environment Health Assessment

Location	Observations	SF Health Code Violation
Willow between Larkin and Polk	At the time of inspection, 20+ tents were observed situated along Willow St. Uncontainerized garbage was observed. A pit stop (location indicated by the star on the map below) was present at the time of inspection; however, it was out of service.	SFHC Section 283. Containerization and Binding of Refuse. No commercial establishment, dwelling, householder or other person or entity shall store or place out for collection any refuse that is subject to putrefaction and any other refuse destined for disposal unless it is contained or secured to prevent pets and other animals from gaining access to its contents and to prevent its dispersal by the wind or other elements. SFHC Section 581(b)(1). Any accumulation of filth, garbage, decayed or spoiled food, unsanitary debris or waste material or decaying animal or vegetable matter unless such materials are set out for collection in compliance with Section 283 of this Code.
Fulton between Hyde and Larkin	At the time of inspection, 20+ tents were observed situated along Fulton St. Rodent activity in the form of burrows was also observed. Uncontainerized garbage and medical waste was also observed.	SFHC Section 283. Containerization and Binding of Refuse. No commercial establishment, dwelling, householder or other person or entity shall store or place out for collection any refuse that is subject to putrefaction and any other refuse destined for disposal unless it is contained or secured to prevent pets and other animals from gaining access to its contents and to prevent its dispersal by the wind or other elements. SFHC Section 581(b)(1). Any accumulation of filth, garbage, decayed or spoiled food, unsanitary debris or waste material or decaying animal or vegetable matter unless such materials are set out for collection in compliance with Section 283 of this Code. SFHC Section 581(b)(13) Any violation of SFHC Section 92: Rodent Control. All premises shall immediately and continuously be kept in a clean and sanitary condition, and free of rodents by the owner. All storerooms, warehouses, residences and or other buildings shall be so constructed or repaired as to prevent rodents from gaining access thereto.
Larkin between Eddy and Ellis	At the time of inspection, uncontainerized garbage, including needles, was observed along Larkin St on the sidewalk at the rear of the PG&E substation. Human feces and rodent activity (burrows) were observed behind the fence of the PG&E substation.	SFHC Section 283. Containerization and Binding of Refuse. No commercial establishment, dwelling, householder or other person or entity shall store or place out for collection any refuse that is subject to putrefaction and any other refuse destined for disposal unless it is contained or secured to prevent pets and other animals from gaining access to its contents and to prevent its dispersal by the wind or other elements. SFHC Section 581(b)(1). Any accumulation of filth, garbage, decayed or spoiled food, unsanitary debris or waste material or decaying animal or vegetable matter unless such materials are set out for collection in compliance with Section 283 of this Code. SFHC Section 581(b)(5). Any matter or material which constitutes, or is contaminated by, animal or human excrement, urine or other biological fluids. SFHC Section 581(b)(13) Any violation of SFHC Section 92: Rodent Control. All premises shall immediately and continuously be kept in a clean and sanitary condition, and free of rodents by the owner. All storerooms, warehouses, residences and or other buildings shall be so constructed or repaired as to prevent rodents from gaining access thereto.

APPENDIX C: Tenderloin Neighborhood Assessment Tool

Tenderloin Neighborhood Safety Assessment for COVID-19



Date:	
Zone:	
Block #	
Team Leader:	

Administered by HSOC based at the EOC Participating agencies:











Name of assessor:	Dept: SFPD
Block #:	Date

Item	Answer	Notes
Total encampments (#)		
Total tents (#)		
All tents complying with 6 ft social distancing between each other?	□ Yes	
All tents at least 6 ft from residence entrance?	□ Yes	
All tents at least 6 ft from essential business?	□ Yes	
All tents at least 6 ft from transit stop/hub?	□ Yes	
Can city block be safely navigated by residents?	□ Yes	
Block free from excess belongings/garbage/other items?	□ Yes	

Name of assessor:	Dept: SFFD
Block #:	Date

Item	Answer	Notes
Material used for tents meet flame spread and fire-retardant	□ Yes	
standards?	□ No	
Tents and surrounding areas free from combustible	□ Yes	
waste/material?	□ No	
Area free from open flame concerns associated with smoking,	□ Yes	
BBQs, LPG, flammable/combustible liquids?	□ No	
Egress from buildings are unobstructed by tents and	□ Yes	
accumulation of combustible material?	□ No	
Fire department has access to buildings and fire escapes?	□ Yes	
The department has access to buildings and the escapes:	□ No	
Clear access to water supply and fire protection systems	□ Yes	
(hydrants, FOC, standpipes, etc.)	□ No	
Fire dept has access to confined spaces?	□ Yes	
The dept has access to commed spaces:	□ No	
Area free from health hazards? (discarded needles, fecal	□ Yes	
matter, etc.)	□ No	
Area free from potential booby traps to prevent intruders?	□ Yes	
Area nee nom potential boody traps to prevent intraders:	□ No	
Area free from heaters or other electrical devices?	□ Yes	
Area free from fleaters of other electrical devices:	□ No	
Area free from portable generators?	□ Yes	
Area free from portable generators:	□ No	
Encampment/tents at least 30 feet from open flame?	□ Yes	
Encamplificity tents at least 50 feet from open name:	□ No	
Area free from fuel storage?	□ Yes	
Area nee nom ruer storage:	□ No	

Name of assessor:	Dept: DPW
Block #:	Date

Item	Answer	Notes
Vacant lots, parks, parking lots?	□ Yes	
vacantiots, parks, parking iots:	□ No	
A toto2	□ Yes	
Access to water?	□ No	
Closed public or semi-public buildings	□ Yes	
where facilities may be obtained (e.g.	□ No	
YMCA)?		
د المعادية العدد الع		
Sidewalk width?		
Percentage of buildings with active		
businesses?		
Number of parking lanes?		
Is there space to close one parking	□ Yes	
lane?	□ No	
Is there ongoing construction that	□ Yes	
could be interfered with?	□ No	If yes, building or street?
Potential conflicts with any childcare	□ Yes	
facilities?	□ No	
Presence of services that would have	□ Yes	
people forming lines on sidewalk?	□ No	
	□ Yes	
Presence of homeless services?	□ No	If yes, describe:
	□ Yes	
Potential for street/sidewalk closure?		
	□ No	
Other notes:		

Name of assessor:	Pept: DPH
Block #: Dat	Pate

Item	Answer	Notes
nem	□ Yes	Notes
Individuals have consistent access to food?		
	□ Yes	
Individuals have consistent access to water?		
	□ Yes	
Individuals have consistent access to syringe disposal as needed?		
Individuals have consistent access to handwashing	□ Yes	
stations?	□ No	
	□ Yes	
Individuals have consistent access to showers?	□ No	
	□ Yes	
Individuals have consistent access to bathrooms?	□ No	
	□ Yes	
Individuals have consistent access to face covering?	□ No	
	□ Yes	
Garbage on block is well maintained and orderly?	□ No	
	□ Yes	
Block appears free from any rodent issues?	□ No	
		1
Other considerations?		
Other considerations?		

Name of assessor:	Dept: HSH/SFHOT
Block #:	Date

SFHOT OUTREACH				SFHOT SUPERVISOR					
Name	DOB	Last 4 SSN	Currently unhoused?	Would accept SIPS? If no, why?	Tent description	Screened for COVID?	Age 60+?	On DPH list?	On CE

Block Mitigation Plan

#	Recommendation

APPENDIX D: Tenderloin Action Plan

WORKPLAN

No.	Tasks	Who	When
1101	10500	***************************************	Wileii
1			
2			
3			
4			
_			
5			
6			
0	Facilities/Lots/Partnerships	<u> </u>	1
No.	Sites	Who	When
140.	5,603	******	
1			
2			
3			
4			
-			
5			
6			
	Resources Required		
No.	Item	Who	When
1			
2			
3			
A			
4			
5			
<u> </u>			
6			

APPENDIX E: Tenderloin Community Feedback

Category	Subject	Comment	
Policy/Strategy/Planning	Street closure	Add to overall recommendations list: "calm/slow traffic to increase pedestrian safety as people walk in streets to social distance and avoid tents."	
Policy/Strategy/Planning	Tent policy	"We need a coherent neighborhood-wide set of tent policies, i.e., only 7 tents to a block, tents only on one side of a street, 3 foot clearance by business and residence doorways, parking removed where there is less than 4 feet clearance between tents and the curb, toilet, water & hand washing within a blocks of 5 or more tents. Tent residents participate in maintaining these policies in order to prevent conflicts between housed residents (families, seniors, SRO residents, etc.), business owners, and people living in tents."	
Policy/Strategy/Planning	CBO partnership	Add to list of next steps: "build a team with current providers who have connections with tent/street residents (GLIDE, Harm Reduction Therapy Center, Coalition on Homelessness) to leverage existing relationships."	
Policy/Strategy/Planning	Tent policy	"Resolution isn't an option during the Shelter in Place order, there are not shelters and hotels are not available (according to the guidelines) to most of the people in these encampments."	
Policy/Strategy/Planning	K-rails/barricades	"Prioritizing of eliminating parking and K-Rails as the next phase of actions to continue help with density issues"	
Policy/Strategy/Planning	CBO partnership	"We need a TL specific email and point person who residents or community partners can email to express concerns over garbage not being picked near tents, no soap or sanitation issues, water issues, potter potties not working."	
Policy/Strategy/Planning	CBO partnership	 "Ensure better connection between neighborhood frontline medical providers and EOC and DPH-DOC: We visited the Tom Waddell Clinic and discussed their needs with their medical director. They mentioned how they were worried about their newly unsheltered patients due to shelter thinning, and about most vulnerable, senior patients with chronic health issues. They would like to refer these patients directly to hotel rooms or shelters; they were not clear on this process and how it works. They are doing COVID-19 testing for walk-ins and patients with symptoms; they currently do not have the capacity for large-scale testing surge. HOT Team member Mark said he would follow-up and connect them to Street Medicine. Curry Senior Center at 333 Turk was open and practicing appropriate social distancing for their primary health clinic appointments" 	
Resources	CBO-partnership	City needs to reach out again to existing Tenderloin community-based partners to get support and assistance for specific block by block interventions and potential space or resource needs: City Impact Threads for Therapy - 199 Eddy (potential resource for emergency clothing) Gubbio Project @ St. Boniface Church - 133 Golden Gate Tenderloin Afterschool Program - TASP - 225 Eddy Currently providing meals from SFUSD 1 day/week 826 Valencia Tenderloin Center - 180 Golden Gate Vietnamese Youth Development Center - 166 Eddy Street Counterpulse Theater - 80 Turk Street Fraternite Notre Dame Mary of Nazareth - 54 Turk Street Faithful Fools - 234 Hyde Street Hospitality House Lyric Hotel TNDC	
Resources	Vacant sites	"In our assessment, we identified multiple empty, renovated storefronts and temporarily-closed restaurants that can be used to meet neighborhood 1) food	

		insecurity needs, 2) distribution of essential items and resources or 3) sites for safe social distancing and/or daytime resting places, 4) access to bathrooms and handwashing. Given potential limited access or the expense of pop-up porta-potties and hand washing stations, we should use existing infrastructure in the neighborhood. These storefronts can operate with limited hours if needed and be used in concert with local organizations for staffing. We also heard that CBOs were struggling with UNITED as a consistent and reliable provider for porta potties and handwashing stations. In our zone we identified key spots that would be prime for re-opening, such as: 25 Mason Street - vacant restaurant space, old Farmerbrown space 57 Taylor - renovated empty storefront, empty for 6 years 210 Jones - empty Manor House restaurant 1 Taylor Street - Golden Gate Theater 1 Jones Street - Hibernia Bank, empty event space 345 Eddy - Empty commercial storefront 233 Eddy - Empty commercial storefront 48 Turk Street - Central City SRO Collaborative old offices 118 Taylor Street - Hotel Warfield - budget tourist hotel 220 Golden Gate Ave - Kelly Cullen Affordable Housing community room 186 Eddy - empty ground floor space (site of future Daldas Grocery) Palace of Spices - 173 Eddy Street potential food partner Emo's Place/ A1 Phillies Cafe and Grill - 201 Turk Street - potential food partner Emo's Place/ Emoly Street - City Academy''		
Resources	Vacant sites	"180 Jones Street and perhaps the stretch on Golden Gate Avenue from Jones to Market, are perfect locations for resources (handwashing/fresh water/bathrooms/outreach access points/testing)"		
Operations	Garbage pick up	About Garbage pick-up on tent sites there must be clear signage and education and information to the unhoused residents in the tents when the garbage gets picked up		
Policy/Strategy/Planning	Street closure	"we oppose the closure of the 300 Ellis block without having a thorough vetting process that includes all of the block's stakeholders to consider the overall impact. In an earlier planning process (300 Ellis Block Safety Group) we had explored the idea of a block closure to create more egress for services but decided against it because of the possible implications. Instead, we asked for what we could realistically manage which was the closure of the two parking lanes."		
Operations	Water stations	"We were thrilled to see a water station operational this morning on the 100 block of Golden Gate. Thank you! Thank you! Our feedback, the driver who dropped off the water station stated the hours were somewhere between 8am-8pm. We were hoping to get the drop off and pick up hours clarified. And to request signage on how to properly and safely utilize the fresh water access. Also, the faucets do not seem to have attachments to properly and safely distribute the water. Currently, we have the ability to support water supervision from 6am-6pm although we have not had that conversation with DPW and cannot support beyond that time frame for now. We realize that every block is different but understanding when and where fresh water will be available and if City support can be provided to run the sites, would be very helpful for the community."		
Policy/Strategy/Planning	Drug use	"Programs are closed to new participants and support meetings are not happening and there is an increase in relapse due to stress and the collapse of support systems. We [St. Anthony's] are seeing more overdoses, unstable drug supplies and people getting increasingly sick. This chronic illness needs to be addressed as the health crisis that it is and not seen as a law enforcement problem."		

Resources	Safe greenspace	"We need safe passage for children and families who would like to leave their
		 homes and access parks, or to get access to essential businesses and meals. Boeddeker Park - 295 Eddy Street – being used for daytime resting/sitting
		 Instruct buildings with courtyard to allow for social distancing outdoor time for residents"
Resources	Safe sleeping sites	"There are a number of empty private and city-owned parking lots in the Tenderloin that can be used for safe sleeping sites. In our Zone, we saw several instances of tent encampments either nearby or lined up against fenced up empty lots. There was a paid security guard watching over the empty lot at Turk and Jones. The empty lots that are the best candidates for immediate opening are: Parking lot at 200 Turk Street (at Hyde) - potentially city-owned Parking lot at corner of Turk and Jones - potentially city-owned Parking lot at 51 Mason street - managed by SF City Parking LLC
		Parking lot at 155 Eddy Street - Major Parking/managed by Hotel Management Corp"
Policy/Strategy/Planning	Neighborhood concerns	"The community of people in tents on Hyde St. is 40% people who have lived on this street for 1 year or more. The increase in the number of tents on this block is overwhelming. We could use help moving some to the vacant areas on the 400 block of Turk or someplace else where there is less density."
Policy/Strategy/Planning	Neighborhood concerns	"The density of tents on Hyde requires a high priority for sanitation. There are no toilets within sight of this encampment, no hand washing station, or potable water."
Block-level recommendation	Neighborhood concerns	"The 200 block Golden gate between Leavenworth and Hyde is where the tents are and not on 300 block of Golden gate which is red area per your document. Unite Here union hall is in this area of 200 Block where there is tent encampment and has a working office (doors are often blocked for staff to go in) and electricity is being used form the union office illegally which could be a fire hazard"
Resources	Vacant sites	"Dolmen Property Group (member of TL CBD) open to discussions with City about potential spaces to support resource distribution. Properties include 135 Hyde (which is an empty garage with pull-up doors and a backyard space) and Hibernia Bank at 1 Jones"
Policy/Strategy/Planning	Community Outreach	"Laundromats are still operating and were being used by residents. These can be key areas for outreach to housed residents and access to water infrastructure. • 255 Turk Street - Clean X-press • 365 Eddy - First Coin Laundry"
Policy/Strategy/Planning	Neighborhood Concerns	 "People will be receiving their SSI distribution this week/stimulus checks are rolling through - expected increased activity on Thursday, Friday and the weekend." "Loan sharks and drug dealers also prey on the unsheltered population and use a host of methods (threats, drugs, money owed) to keep people from going into hotel rooms or shelter. The longer people stay outside, the more access that loan sharks and dealers have access to people's limited income and checks."
Policy/Strategy/Planning	Community Outreach	"Unsheltered folks often have connections to friends, family, community connections nearby in the neighborhood, which informs tent placement and ensures survival and access to basic needs like food, bathrooms and protection. • For instance, 4 tents in front of the Hotel Windsor (238 Eddy) may be guests or family of people that live in that building and are not allowed to stay or be inside. • Tents may also be where people have been recently evicted. • Connections, routine, and lack of permanency for hotel rooms may influence decisions to stay out on the street."

Policy/Strategy/Planning	Neighborhood Concerns	"We witnessed a lot of young people, teens and young adults on the street. Flag for having TAY outreach services"	
Policy/Strategy/Planning	Neighborhood Concerns	"We stopped a business from price gouging on masks (selling received free masks for \$2)"	
Policy/Strategy/Planning	Neighborhood Concerns	"Blocks that are lively or have chronic issues, carry these same issues at nighttime, which creates big nuisance and safety issues for housed residents. • Partying on 300 block of Turk • Dealing and major issues with congregating at Hyde and Golden Gate • Partying and congregating on Turk and Leavenworth • Reports of nighttime car racing at Hyde and Turk"	

BOARD of SUPERVISORS



City Hall
1 Dr. Carlton B. Goodlett Place, Room 244
San Francisco 94102-4689
Tel. No. 554-5184
Fax No. 554-5163
TDD/TTY No. 554-5227

MEMORANDUM

TO: Mary Ellen Carroll, Executive Director, Department of Emergency Management

Dr. Grant Colfax, Director, Department of Public Health

Abigail Stewart-Khan, Interim Director, Department of Homelessness and

Supportive Housing

Alaric Degrafinried, Interim Director, Public Works

Jeff Kositsky, Director, Healthy Streets Operations Center

Jeff Tumlin, Executive Director, Municipal Transportation Agency

FROM: John Carroll, Assistant Clerk,

Public Safety and Neighborhood Services Committee

DATE: May 27, 2020

SUBJECT: HEARING MATTER INTRODUCED

The San Francisco Board of Supervisors' Public Safety and Neighborhood Services Committee has received the following hearing request, introduced by Supervisor Haney on May 19, 2020:

File No. 200536

Hearing on the City's plan to address the needs of the Tenderloin as it relates to the COVID-19 public health crisis; presenting on the eight main goals identified by the plan, how they were identified, timeline for implementation, and roles and responsibilities of specific departments and staff working on the project; and requesting the Emergency Operations Center, Department of Public Health, Department of Homelessness an Supportive Housing, Public Works, Healthy Streets Operations Center, and Municipal Transportation Agency to report.

If you have any comments or reports to be included with the file, please forward them to me at the Board of Supervisors, City Hall, Room 244, 1 Dr. Carlton B. Goodlett Place, San Francisco, CA 94102.

C:

Victor Lim, Department of Emergency Management
John Scarpulla, Emergency Operations Center
Greg Wagner, Department of Public Health
Dr. Naveena Bobba, Department of Public Health
Sneha Patil, Department of Public Health
Dylan Schneider, Department of Homelessness and Supportive Housing
Emily Cohen, Department of Homelessness and Supportive Housing
David Steinberg, Public Works
Jeremy Spitz, Public Works
Jennifer Blot, Public Works
Kate Breen, Municipal Transportation Agency
Janet Martinsen, Municipal Transportation Agency
Joel Ramos, Municipal Transportation Agency

Introduction Form

By a Member of the Board of Supervisors or Mayor

Time stamp or meeting date I hereby submit the following item for introduction (select only one): 1. For reference to Committee. (An Ordinance, Resolution, Motion or Charter Amendment). 2. Request for next printed agenda Without Reference to Committee. ✓ 3. Request for hearing on a subject matter at Committee. 4. Request for letter beginning: "Supervisor inquiries" 5. City Attorney Request. 6. Call File No. from Committee. 7. Budget Analyst request (attached written motion). 8. Substitute Legislation File No. 9. Reactivate File No. 10. Topic submitted for Mayoral Appearance before the BOS on Please check the appropriate boxes. The proposed legislation should be forwarded to the following: Small Business Commission ☐ Youth Commission Ethics Commission Building Inspection Commission Planning Commission Note: For the Imperative Agenda (a resolution not on the printed agenda), use the Imperative Form. Sponsor(s): Haney Subject: A Hearing on the Tenderloin COVID-19 Plan The text is listed: A hearing on the city's plan to address the needs of the Tenderloin as it relates to the COVID-19 public health crisis; presenting on the eight main goals identified by the plan, how they were identified, timeline for implementation, and roles and responsibilities of specific departments and staff working on the project. Calling on the Emergency Operations Center, Department of Public Health, Department of Homelessness an Supportive Housing, Public Works, Healthy Streets Operations Center, and SFMTA to report. Signature of Sponsoring Supervisor: MATT HANEY

For Clerk's Use Only