

TABLE OF CONTENTS

1.	ENGINE	EER'S STATEMENT	1
2.	INTRO	DUCTION	
	2.1	District History	2
	2.2	Proposed Duration	2
	2.3	Location	2
	2.4	Legislative Context	2
	2.5	Court Rulings	3
3.	IMPRO'	VEMENTS	5
	3.1	Cleaning Services	5
	3.2	Landscaping	5
	3.3	Marketing	5
	3.4	Administration and Contingency	6
4.	ASSESS	MENTS	7
	4.1	Initial Maximum Assessment Rates	7
	4.2	Annual Assessment Rate Increases	8
	4.3	Rate Development	8
	4.4	Data for Annual Assessment Calculations	8
	4.5	Appeals	9
	4.6	Method of Collection	10
5.	SPECIA	L BENEFITS	11
	5.1	Improved Aesthetics	11
	5.2	Increased Economic Activity	11
6.	SPECIA	L BENEFIT DISTRIBUTION	12
	6.1	Parcel Characteristics	12
	6.2	Land Use Types	13
	6.3	Zones of Benefit	16
	6.4	Total Special Benefit Points	17
7.	SEPARA	ATION AND QUANTIFICATION OF GENERAL BENEFITS	18
	7.1	Summary	18
	7.2	Detailed Analysis	18
8.	BUDGE	Т	21
	8.1	Balance to Be Assessed	21
9	ASSESS	MENT RATE DEVELOPMENT	22

22
22
24
25
26
27

1. ENGINEER'S STATEMENT

The assessments described in this Report have been prepared pursuant to Article XIII D of the California Constitution and the Property and Business Improvement District Law of 1994 as augmented and modified by Article 15 of the San Francisco Business and Tax Regulations Code (collectively, the "Assessment Law"). In preparing these assessments:

- I have identified all parcels that will have a special benefit conferred upon them by the Improvements described in Section 3 of this Report (the "Specially Benefited Parcels").
 - a. For particulars as to the identification of these parcels, reference is made to the Assessment Diagram, a copy of which is included in Section 10 of this Report.
- 2. I have assessed the estimated costs and expenses of the Improvements upon the Specially Benefited Parcels. In making such assessment:
 - a. The proportionate special benefit derived from the Improvements by each Specially Benefited Parcel was determined in relationship to the total special benefits derived by all Specially Benefited Parcels;
 - No assessment has been imposed on any Specially Benefited Parcel which exceeds the reasonable cost of the proportional special benefit conferred on such parcel by the Improvements; and
 - c. The general benefits have been separated from the special benefits and only special benefits have been assessed.

I, the undersigned, respectfully submit this Engineer's Report and, to the best of my knowledge, information and belief, this Report, the assessments, and the Assessment Diagram herein have been prepared and computed in accordance with the Assessment Law.

Rv.

John G. Fgan

Assessment Engineer

R.C.E. 14853



2. INTRODUCTION

2.1 District History

The Board of Directors for the Castro Community Benefit District ("CBD") desires that the City and County of San Francisco (the "City") levy an assessment to fund certain services and activities (the "Improvements") as described in Section 3 of this Report. The proposed assessment is subject to the substantive and procedural requirements described in Section 4, Article XIII D of the California Constitution ("Article XIII D").

The City is authorized to levy an assessment pursuant to the Property and Business Improvement District Law of 1994, as augmented and modified by Article 15 of the San Francisco Business and Tax Regulations Code (collectively, the "PBID Law").

The proposed assessment district will be known as the "Castro Property and Business Improvement District" (the "District"). The City formed an assessment district in the Castro area in FY 2006/07 with a 15-year term. The City desires to renew the assessment district and expand the boundary through the proposed formation of this District. The City's Board of Supervisors will be required to approve the formation of the District. The CBD is the non-profit owners' association that will manage the District and will represent the interests of the property owners. The CBD will make recommendations to the City regarding the budget, services to be provided, and assessment rates.

2.2 Proposed Duration

Assessments for the proposed District will be levied upon renewal of the District, to fund District Improvements over the next 15 years. The first levy of assessments for improvements will be Fiscal Year 2020/21 and the final levy will be Fiscal Year 2034/35.

2.3 Location

The District will be located in the Castro & Upper Market area of the City. The District will generally be comprised of those properties along Market Street from Collingwood Street in the southwest to Octavia Street/McCoppin Street in the northeast; Collingwood Street from 18th Street in the north to 19th Street in the south; Castro Street from Market Street in the north to 19th Street in the south; 18th Street from Diamond Street in the west to Noe Street in the east; 17th Street from Castro Street in the west to Prosper Street in the east; 16th Street from Noe Street in the west to Sanchez Street in the east; 15th Street from Sanchez Street in the west to Church Street in the east; 14th Street from Belcher Street in the west to Dolores Street in the east; Duboce Street from Buchannan Street in the west to Guerrero Street in the east; Noe Street from Beaver Street in the north to 17th Street in the south; Church Street from Duboce Street in the north to 15^h Street in the south; and, a handful of other properties. A boundary map is provided in Section 10 of this report, which shows the specific properties to be included in the District.

2.4 Legislative Context

This Engineer's Report is intended to comply with the requirements of Article XIII D and the PBID Law. The following is a description of the legislative context within which this report is written.



In 1996, California Voters adopted Proposition 218, the "Right to Vote on Taxes Act" which added Articles XIII C and XIII D to the California Constitution. Article XIII D imposes certain substantive and procedural requirements on any agency that wishes to levy special assessments on real property.

The substantive requirements are twofold: (1) assessments can only be imposed for a "special benefit" conferred on an assessed parcel, and (2) assessments must be no greater than the reasonable cost of the proportionate special benefit conferred on an assessed parcel.

The special benefit and proportionality requirements are described in Section 4, Subdivision (a) of Article XIII D: "An agency which proposes to levy an assessment shall identify all parcels which will have a special benefit conferred upon them and upon which an assessment will be imposed. The proportionate special benefit derived by each identified parcel shall be determined in relationship to the entirety of the capital cost of a public improvement, the maintenance and operation expenses of a public improvement, or the cost of the property related service being provided. No assessment shall be imposed on any parcel which exceeds the reasonable cost of the proportional special benefit conferred on that parcel. Only special benefits are assessable, and an agency shall separate the general benefits from the special benefits conferred on a parcel. ..."

In addition to its substantive requirements, Article XIII D imposes certain procedural requirements, which include preparing an engineer's report, providing written notice to property owners, providing assessment protest ballots to property owners, holding a public hearing, and tabulating the assessment protest ballots.

2.5 Court Rulings

Since the passage of Proposition 218, several court rulings have helped provide context and direction on the practical implementation procedures and requirements for levying assessments. Several of the key concepts from these rulings are summarized below.

2.5.1 GENERAL BENEFIT

Article XIII D requires an agency to separate the general benefits from the special benefits conferred because only special benefits are assessable.

The Court of Appeal in Golden Hills Neighborhood Assn., Inc. v. City of San Diego (2011) (Golden Hills) clarified this concept by stating, "Separation and quantification of general and special benefits must be accomplished by apportioning the cost of a service or improvement between the two and assessing property owners only for the portion of the cost representing special benefits."

The Court of Appeal in *Beutz v. County of Riverside* (2010) (*Beutz*) quoted from the Legislative Analyst's Office pamphlet titled "Understanding Proposition 218" which states an agency must "*estimate the amount of special benefit landowners would receive from the project or service, as well as the amount of 'general benefit.' This step is needed because Proposition 218 allows local government to recoup from assessments only the proportionate share of cost to provide the special benefit."*

The Court in Beutz further stated, "Separating the general from the special benefits of a public improvement project and estimating the quantity of each in relation to the other is essential if an assessment is to be limited to the special benefits."



2.5.2 BENEFIT-BASED NOT COST-BASED

In Bonander v. Town of Tiburon (2009) (Tiburon), the Court of Appeal clarified the idea that assessments must be apportioned based upon benefit rather than cost. The Court stated, "Proportionate special benefit is the basis upon which a project's total assessable costs are apportioned among parcels within an assessment district."

The assessment on a particular property cannot be based on the relative cost of the improvements, but rather the special benefit conferred on such property. The Court in *Tiburon* also stated, "an assessment represents the entirety of the cost of the improvement or property-related service, less any amount attributable to general benefits (which may not be assessed), allocated to individual properties in proportion to the relative special benefit conferred on the property."

2.5.3 PUBLIC PROPERTY

Section 4, Subdivision (a) of Article XIII D states, in part, "Parcels within a district that are owned or used by any agency, the State of California or the United States shall not be exempt from assessment unless the agency can demonstrate by clear and convincing evidence that those publicly owned parcels in fact receive no special benefit." Historically, there were differing opinions about the application of this requirement. The language in Article XIII D seemed clear that publicly owned property could not be exempted, but it was unclear whether the language required publicly owned property to be assessed.

The Court of Appeal in Manteca Unified School District v. Reclamation District No. 17 et al (2017) (Manteca) clarified this issue by stating, "section 4, subdivision (a) of article XIII D of the California Constitution unambiguously conditions any continuing benefit assessment exemption on a showing by clear and convincing evidence of no special benefit."

2.5.4 IMPRECISION

The Court in *Tiburon* acknowledged the difficulty of trying to precisely assign and measure special benefit, stating, "Any attempt to classify special benefits conferred on particular properties and to assign relative weights to those benefits will necessarily involve some degree of imprecision."

The Court in *Tiburon* went on to say that a formula assigning equal weight to different special benefits "may be a legally justifiable approach to measuring and apportioning special benefits, [but] it is not necessarily the only valid approach. Whichever approach is taken to measuring and apportioning special benefits, however, it must be both defensible and consistently applied."

3. IMPROVEMENTS

The proposed District will fund the following services and activities (the "Improvements"):

- N Cleaning Services
- N Landscaping
- Marketing
- Administration and Contingency

The Improvements to be funded are those currently desired by District stakeholders and believed to be of benefit to District properties. Every effort will be made to provide the services and activities according to the estimates provided. Below is a description of the anticipated Improvements for the first year of the District.

3.1 Cleaning Services

Cleaning services, including sidewalk sweeping and power washing, will be provided along the frontages of property within the District.

Zone 1 will receive a minimum of sweeping the sidewalks twice a day and power washing sidewalks twice a month, graffiti removal, access to the cleaning dispatch number.

Zone 2 will receive a minimum of sweeping the sidewalks once a day and power washing once a month, graffiti removal, access to the cleaning dispatch number.

Zone 3 will a receive minimum of sweeping once per day and power washing once every two months, graffiti removal, access to the cleaning dispatch number.

Other cleaning services that may be provided include:

- Enhanced trash emptying in the public right-of-way
- Special events cleaning and maintenance services.

3.2 Landscaping

The District will fund the maintenance of landscaping within public plazas which will be done as needed and as approved by the Board of Directors. As funding allows, new plantings, and sidewalk planters might be considered.

3.3 Marketing

The District will provide marketing and communications services to improve the District's image and visibility, communicate with District stakeholders, and promote activities taking place within the District. Work may include, but is not limited to, the following:

- N Data Collection
- N District Stakeholder and Neighborhood Outreach
- N Website & Social Media
- N Service Presentations
- General Benefit Fundraising



- N Branding
- N Media Relations
- N Destination Marketing

3.4 Administration and Contingency

Administration includes daily oversight and operation of the Castro CBD, adherence to the Management District Plan, and compliance with audit/reporting requirements. Administration also includes fundraising, building and managing relationships with the neighborhood association/groups, city agencies/departments and elected officials. The Castro CBD, representing the owners, and working closely with the merchants, routinely advocates for the interests of the community regarding city services and funding. Because of these relationships and advocacy work, the Castro/Upper Market has often been chosen to host city funded pilot projects, which benefit the neighborhood. This type of work will continue in the new, renewed Castro CBD.

The assessments will also fund a contingency reserve that may be used to cover possible unforeseen future expenses and help to smooth out cash flows, which are affected by the timing of property owner payments.

4. ASSESSMENTS

4.1 Initial Maximum Assessment Rates

The rates below represent the maximum assessment rates for Fiscal Year 2020/21:

	Zone 1		
Land Use Type ¹	Rate per Front ft	Rate per Bldg sq ft	Rate per Lot sq ft
Non-Residential Property	\$30.23588	\$0.09060	\$0.15079
Residential Property (5+ Units)	\$20.15725	\$0.06040	\$0.10053
Residential Property (1-4 Units)	\$15.11794	\$0.04530	\$0.07540
Non-Profit Property	\$10.07863	\$0.03020	\$0.05026

	Zone 2		
Land Use Type ¹	Rate per Front ft	Rate per Bldg sq ft	Rate per Lot sq ft
Non-Residential Property	\$20.15725	\$0.06040	\$0.10053
Residential Property (5+ Units)	\$13.43817	\$0.04027	\$0.06702
Residential Property (1-4 Units)	\$10.07863	\$0.03020	\$0.05026
Non-Profit Property	\$6.71908	\$0.02013	\$0.03351

	Zone 3		
Land Use Type ¹	Rate per Front ft	Rate per Bldg sq ft	Rate per Lot sq ft
Non-Residential Property	\$13.43817	\$0.04027	\$0.06702
Residential Property (5+ Units)	\$8.95878	\$0.02685	\$0.04468
Residential Property (1-4 Units)	\$6.71908	\$0.02013	\$0.03351
Non-Profit Property	\$4.47939	\$0.01342	\$0.02234

⁽¹⁾ Land use types are defined in Section 6.2

Depending on the Zone of Benefit and Land Use Type, a parcel's assessment is:

(Parcel's Frontage Feet x Rate per Frontage Foot) + (Parcel's Building Square Feet x Rate per Building Square Foot) + (Parcel's Lot Square Feet x Rate per Lot Square Foot)

Based on the most recent parcel characteristics, these rates are expected to generate approximately \$819,403.41 in revenue during the first year of levy (2020/21). This assessment revenue will be supplemented by non-assessment funds of \$46,871.56, to meet the total estimated 2020/21 budget of \$866,274.97. Non-assessment funds represent 5.41% of the total budget, which corresponds to the general benefit percentage identified in the Separation and Quantification of General Benefits section of this report.

Future changes to parcel characteristics (lot, building, frontage, and land use) may cause changes in the total assessment revenue. The assessment revenue for any given year will be the product of the District's



parcel characteristics and the budget in effect for such fiscal year. Development within the District that increases the overall building square footage, for example, will lead to increased assessment revenue, even if assessment rates are not increased.

4.2 Annual Assessment Rate Increases

Each year, beginning with FY 2021/22, the CBD may increase maximum assessment rates by up to 5% per year or by the change in the Consumer Price Index for All Urban Consumers (CPI-U) for the San Francisco-Oakland-Hayward area for February, whichever is less. If, in the future, the Bureau of Labor Statistics discontinues or alters the CPI-U, the City (OEWD) shall select a comparable index as a replacement. In no event shall the maximum assessment rates decrease. The assessment shall be levied at rates necessary to generate sufficient revenue to meet the estimated costs to fund the Improvements, as long as the actual assessment rates do not exceed the maximum assessment rates for that fiscal year.

4.3 Rate Development

The rates in Section 4.1 are the product of a detailed analysis presented in Sections 6 through 9 of this report.

4.4 Data for Annual Assessment Calculations

Each year, as part of the assessment calculation procedures, the CBD shall determine the land use type for each parcel based on the County Assessor's use code or other appropriate supplementary information. The parcel characteristics of lot square footage and building square footage shall similarly be based on the County Assessor's secured rolled data for the applicable year and may be supplemented with other reliable data sources. The frontage of each parcel shall be determined by reference to County Assessor's parcel maps or, if necessary, to GIS data.

Assessment amounts may change over time in accordance with changes to parcel characteristics including land use type and building square footage.

4.4.1 MIXED USE

Parcels in the District may have multiple land uses and could be categorized as having more than one of the identified land use types. If the CBD is made aware of a parcel with more than one land use type, the following shall apply:

If there are multiple land use types on one parcel, but those land use types all have the same assessment rate, the CBD shall select the most appropriate land use type designation and levy the applicable assessment rate.

If there are multiple land use types on one parcel, and those land use types have different assessment rates, the CBD shall attempt to separate out the land use types by actual building square footage. CBD shall then pro-rate the total underlying lot square footage and frontage feet in proportion to the building square footage assigned to each land use type. After each land use type is assigned lot square feet, building square feet, and frontage feet, the CBD shall calculate the applicable assessment rates upon the respective land use type.



For example, if a parcel has both Non-Residential and Residential uses, the Non-Residential land use represents 40% of the total building square footage, and the Residential land use represents 60% of the total building square footage, the underlying lot's frontage and lot square footage shall be assigned 40% to the Non-Residential land use and 60% to the Residential land use. Those characteristics assigned to the Non-Residential land use shall be used to calculate an assessment at the Non-Residential rate, and those characteristics assigned to the Residential land use shall be used to calculate the remaining portion of the assessment at the Residential rate.

If there are multiple land use types on one parcel, and those land use types have different assessment rates, but data sufficient to delineate the building square footages is not available, the CBD shall choose the most appropriate land use type and the assessment shall be calculated according to those rates.

4.5 Appeals

If a property owner believes the data used to calculate their assessment is inaccurate or that the identified land use type is incorrect, the property owner may submit, in writing, a request for review to the CBD. The property owner shall provide documentation needed to support the request for review. The CBD shall review the request and provide a response to the property owner. The property owner must be current in the payment of all assessments when filing the request for review and must remain current during the review process. The property owner should continue to pay all amounts owed according to the County's due dates.

If the review results in changes to any parcel characteristics used to compute the assessment, the CBD shall recalculate the assessment. When recalculating the assessments, the assessment rates actually applied in such fiscal year shall be used. Only the assessment for the parcel or parcels subject to review shall be recalculated.

If the recalculated assessment is less than the amount submitted to the County on the secured property tax roll, the difference shall be credited back to the property owner. This credit shall be limited to the current fiscal year and the prior fiscal year, if applicable. The "fiscal year" shall follow the County's fiscal year for property taxes, from July 1 to June 30. The applicable fiscal year shall be determined by the date the request for review is submitted to the CBD.

For example, if a request for review is submitted to the CBD during Fiscal Year 2021/22, the Fiscal Year 2021/22 and 2020/21 assessments will be reviewed. The property owner credit shall be limited to any difference calculated for Fiscal Year 2021/22 (the current fiscal year) and Fiscal Year 2020/21 (the prior fiscal year).

The credit may be provided in the form of a check to the property owner, an adjustment to the current year's property tax roll (if possible), or a credit to the succeeding year's assessment thereby reducing the amount placed on the secured property tax roll for such year.

If the recalculated assessment is greater than the amount submitted to the County on the secured property tax roll, the CBD shall apply the recalculated assessment to the succeeding year's property tax roll and no adjustments shall be made to the prior or current fiscal years' assessments.



If a property owner is dissatisfied with the CBD's decision on their appeal, the property owner may appeal the matter further to the City (OEWD), who shall make a conclusive determination and whose decision shall be final.

4.6 Method of Collection

The assessments will be collected annually on the County Treasurer & Tax Collector's (the "Treasurer") secured property tax roll. The assessments will be subject to the Treasurer's assigned due dates and late penalties. However, the City may choose to collect the assessments in an alternative manner (including directly billing the property owner) as may be deemed appropriate or necessary by the City.

5. SPECIAL BENEFITS

The Improvements will confer special benefits upon certain parcels within the proposed District. This section provides a description of those special benefits.

5.1 Improved Aesthetics

Several of the proposed services and activities will confer aesthetic benefits. The cleaning and landscaping services are designed to improve the visual appearance of immediately surrounding properties within the District. It is believed a cleaner environment is more aesthetically pleasing to residents, customers, tenants, patrons, and visitors. Therefore, the improvements will confer aesthetic benefit.

5.2 Increased Economic Activity

The cleaning and landscaping services will also confer economic benefits upon parcels within the proposed District. Research shows that when areas where consumers conduct business are more aesthetically pleasing, they are also more desirable (Vilnai-Yavetz, 2010).

Certain land use types are interested in attracting customers, tenants, patrons, or visitors, or a combination thereof. The marketing activities will promote the area, thereby helping to attract these groups. These groups, whether customers, tenants, patrons, or visitors, are interested in utilizing each property for its intended design. Although these groups vary according to their intended use of the property, the commonality can be found in each land use type's advantage gained by attracting their specific group. Therefore, the Improvements will confer economic benefits.

6. SPECIAL BENEFIT DISTRIBUTION

As described in the Introduction, once special benefits are identified, those special benefits must then be assigned based on the estimated proportionate special benefit derived by each parcel. This section describes the assignment of special benefit to each parcel.

6.1 Parcel Characteristics

The following parcel characteristics are used to determine each parcel's proportionate special benefit:

- N Lot square footage
- N Building square footage
- N Linear frontage

Parcels of the same land use type will experience different degrees of special benefit in relation to differences in their lot size, building size, and linear frontage. For example, a parcel with a large building will generally experience greater special benefit than a parcel with a small building. Therefore, these parcel characteristics are appropriate factors for determining proportional special benefit.

In order to relate differing parcel characteristics to one another, a relative factor is determined for each.

6.1.1 LOT FACTOR

The average lot size in the proposed District is approximately 2,900 square feet. Each parcel's actual lot size was divided by the District's average lot size to determine a Lot Factor.

6.1.2 BUILDING FACTOR

The average building size in the proposed District is approximately 4,826 square feet. Each parcel's actual building size was divided by the District's average building size to determine a Building Factor.

6.1.3 FRONTAGE FACTOR

The average linear frontage in the proposed District is approximately 43 feet. Each parcel's actual linear frontage was divided by the District's average linear frontage to determine a Frontage Factor.



6.1.4 PARCEL CHARACTERISTIC FACTOR WEIGHTING

Most of the improvements will be provided in a largely linear fashion. For example, the cleaning services will be performed along a property's frontage. In addition, all pedestrian and vehicular traffic must travel along the frontage of a property (often the entire frontage), but may only experience a small portion of the building and lot square footage. Accordingly, a greater weight is allocated to the frontage factor. Since cleaning services along the frontages of parcels within the District comprise over 60% of the assessment budget, and based on the different service levels that the District will provide, the weighting of factors is adjusted to reflect a 60%/40% split between the Frontage Factor and Lot/Building Factors. Lot and Building Factors are assigned equal weight of the 40% allocation. Therefore, the weighting is applied as follows:

Factor	Weight
Lot	20%
Building	20%
Frontage	60%

In order to reflect this weighted apportionment in the Special Benefit Point calculations, the Frontage Factor will simply be multiplied by 3. This increases the weight of the Frontage Factor to achieve the weights noted above.

6.2 Land Use Types

In addition to lot size, building size, and linear frontage, a parcel's land use type will also affect the special benefits received. Following the calculation of each parcel characteristic factor, Land Use Factors were assigned. These factors correspond to the special benefits described in Section 5.

Each parcel within the proposed District is assigned a land use type for purposes of determining the special benefits received. Below is a description of the land use types within the proposed District.

Non-Residential Property land use types include parcels used for commercial purposes including, but not limited to, retail, restaurants, parking lots, parking garages, hotels/motels, and hospitals; parcels used as administrative workplaces, such as office buildings; government-owned properties¹; and undeveloped property. This category also includes mixed-use parcels that have any type of purpose described above, such as single parcels with ground floor retail and upper floor residential units.

Residential Property (5+ Units) land use types include parcels with stand-alone, for-rent multi-dwelling unit buildings, such as apartments, with five-or-more units.

The library, health clinic, parks, and recreation facility are all heavily used by the public. Their purpose is to serve the public and to attract as many visitors as possible. These facilities typically draw in more daily visitors than a typical bank or retail store in the District. The entryways to the parking lots are in the middle of the two heaviest commercial blocks in the District and get a lot of foot traffic. These are public serving and public facing facilities, all with the purpose of serving the community and inviting the community in.



¹ Government-owned properties in the District include: a public library, a public health clinic, public parks and a recreation facility, entryways to two City-owned parking lots, and a fire station.

Residential Property (1-4 Units) land use types include parcels with stand-alone residential dwellings including condominiums and multi-dwelling unit buildings up to four units, such as duplexes, triplexes, and fourplexes.

Non-Profit Property land use types include parcels used for humanitarian assistance, faith-based meetings, or benevolent social organization meetings, and are operated by non-profit entities. If a parcel has a building with at least 80% of the building square footage leased to a non-profit entity, the owner of such property may petition the CBD to be classified in the Non-Profit Property category.

As described below, some special benefits are conferred upon all land use types, and others are conferred only upon certain land use types.

6.2.1 APPORTIONING AESTHETIC BENEFITS

The aesthetic benefits conferred by the Improvements will be enjoyed by all assessable land use types. The benefit of visual appeal is not restricted to any particular land use. A more attractive public environment can be enjoyed by all parcels irrespective of land use type. Accordingly, each assessable land use type will be assigned one Aesthetic Benefit Point.

6.2.2 APPORTIONING ECONOMIC BENEFITS

The Improvements are designed to engage customers, patrons, tenants, and visitors by attracting them to the area, encouraging them to stay longer, and creating an enjoyable experience such that they wish to return and convey a positive message about the area through referral.

Those land use types interested in attracting customers benefit from increased revenues. The proposed services will create a more aesthetically pleasing environment, which has been shown to "increase consumer's intentions to spend money" (Vilnai-Yavetz 2010). In addition, the City's Office of Economic and Workforce Development ("OEWD"), in its 2012 report "Impact Analysis of San Francisco's Property & Business Improvement Districts (CBDs/BIDs)" ("CBD Analysis") found that during the recession of 2007 to 2009, CBDs "saw less significant reductions in sales tax revenues" than other areas of the City.

Those land use types interested in attracting tenants benefit from improved economics and lower vacancy rates. The OEWD, in its CBD Analysis, found that CBDs "maintained lower commercial vacancy rates than what was experienced across San Francisco" during the recession of 2007 to 2009.

Those land use types interested in attracting patrons and visitors benefit from the District being marketed and promoted as a cultural and entertainment destination. This marketing and promotion is designed to increase awareness of the area and highlight events and performances with the ultimate goal of bringing more potential patrons and visitors to the area.

Therefore, all land use types engaged in activities that are concerned with the experience of customers, tenants, patrons, and visitors will receive economic benefit from the cleaning services, landscaping services, and the marketing activities. Appropriately, parcels designated as Non-Residential Property will be assigned two Economic Benefit Points.

Residential Property (5+Units) typically operate more like commercial businesses than residential properties with less than five units, and rely more-heavily on attracting and keeping tenants. As a result, Residential Property (5+Units) receive economic benefits from the cleaning and landscaping services;



however, this property type does not receive economic benefits from the marketing activities, which are directed toward non-residential, commercial uses such as retail. Thus, Residential Property (5+Units) will receive only one Economic Benefit Point.

Based on CBD-staff's knowledge of the Castro & Upper Market area, residential properties with less than five units, including condominium units, in the District are typically less concerned with attracting customers and tenants. These types of properties are generally owner-occupied as primary residences or as second residences. However, the CBD estimates that these types of property still receive some ancillary economic benefit from the cleaning services. Therefore, Residential Property (1-4 Units) will be assigned 0.50 Economic Benefit Points.

Non-Profit Property are typically not concerned with attracting customers and tenants, and, as such, no Economic Benefit Points will be assigned to this land use type.

6.2.3 LAND USE FACTORS

The table below summarizes the Land Use Factors for each Land Use Type:

Land Use Type	Aesthetic Benefit Points	Economic Benefit Points	Total Land Use Factor
Non-Residential Property	1.00	2.00	3.00
Residential Property (5+ Units)	1.00	1.00	2.00
Residential Property (1-4 Units)	1.00	0.50	1.50
Non-Profit Property	1.00	0.00	1.00

6.3 Zones of Benefit

In addition to parcel characteristics and land use types, location also plays a role in determining special benefit. The CBD will provide three different levels of service across three distinct areas within the proposed boundary of the District. Therefore, it is important to distinguish the differing improvement levels between the three zones to assign an appropriate Zone Benefit Factor to the parcels within each Zone.

Service/Activity	Zone 1 Factor	Zone 2 Factor	Zone 3 Factor
Cleaning ¹	2.00	1.00	1.00
Power Washing ²	4.00	2.00	1.00
Marketing ³	1.00	1.00	1.00
Landscaping ⁴	1.00	1.00	0.00
Administration ⁴	1.00	1.00	1.00
Factor Totals	9.00	6.00	4.00

5 F I	2.25	4.50	1.00
Zone Factors	2.25	1.50	1.00

- (1) Planned for two times per day in Zone 1, and one time per day in Zones 2 and 3.
- (2) Planned for two times per month in Zone 1, one time per month in Zone 2, and once every two months in Zone 3.
- (3) Same throughout the District.
- (4) Only provided in public plazas adjacent to or within Zones 1 and 2.

Based on this analysis, a Zone Benefit Factor of 2.25 is assigned to parcels in Zone 1, a Zone Benefit Factor of 1.50 is assigned to parcels in Zone 2, and a Zone Benefit Factor of 1.00 is assigned to parcels in Zone 3.

6.3.1 PARCELS WITH FRONTAGE IN TWO ZONES OF BENEFIT

A few parcels in the District have linear frontage along two Zones of Benefit. In order to account for this, adjusted Zone Factors must be calculated.

For example, suppose a parcel has 100 frontage feet in Zone 1, and 50 frontage feet in Zone 2, i.e., 2/3 of the frontage is in Zone 1, and 1/3 of the frontage is in Zone 2. The adjusted Zone Factor for this parcel is the weighted average of the two Zone Factors, calculated as follows:

Adjusted Zone Factor:
$$(\frac{2}{3} \times 2.25) + (\frac{1}{3} \times 1.50) = 2.00$$

The following table shows the adjusted Zone Factors for parcels with frontage in two Zones of Benefit.

APN	Zone 1 Frontage	Zone 2 Frontage	Zone 3 Frontage	Adjusted Zone Factor
3536 -001	0.00	898.67	366.52	1.36
3536 -010	0.00	152.81	50.00	1.38
3536 -012	0.00	127.19	119.05	1.26
3563 -022	21.27	27.96	0.00	1.82
3563 -023	109.67	144.29	0.00	1.82
3563 -036	25.00	65.75	0.00	1.71
3563 -044	75.00	65.75	0.00	1.90

6.4 Total Special Benefit Points

The calculation of Special Benefit Points for each parcel takes into account each component analyzed and described above, Parcel Characteristics, Land Use, and Zone. The formula for determining each parcel's Special Benefit Points is as follows:

The Special Benefit Points were computed for each parcel in the proposed District and summed. Based on the most current data available at the time of writing this report, the sum of Special Benefit Points for the entire District is 12,649.67. This total was used to determine the 2020/21 Assessment per Special Benefit Point shown in Section 9.

7. SEPARATION AND QUANTIFICATION OF GENERAL BENEFITS

As described in the Introduction, only special benefits are assessable and in order to assess only special benefits, the general benefits resulting from the Improvements must be separated and quantified. This section describes the process used to separate and quantify the general benefits. We rely on a "multi-perspective average approach" (MPAA), which entails analyzing the general benefits in totality by taking an average across multiple perspectives, to account for the overlap across services and to ensure that any single approach does not dominate the District's general benefit percentage.

7.1 Summary

As detailed below, it is estimated the Improvements will confer 5.41% general benefit.

7.2 Detailed Analysis

The subsections below provide the detailed analysis of two approaches to quantifying general benefits.

7.2.1 PERIPHERAL PARCEL APPROACH

One approach is to define general benefit as the benefit that accrues to properties on the periphery of the District. Parcels with frontage adjacent to or across from District parcels are referred to as peripheral parcels. The Improvements will be provided solely within the District, but for purposes of this analysis, we assume a certain level of benefit will be conferred on peripheral parcels.

Peripheral parcels may receive some ancillary benefit from the adjacent, cleaner streets. Likewise, the marketing activities could draw consumers to the District who might also explore the broader area and patronize businesses on the periphery of the District.

To calculate the benefit accruing to peripheral parcels as a result of the Improvements, the total Benefit Points were recalculated by including peripheral parcels. The following figures represent the adjusted parcel characteristic averages resulting from the inclusion of the peripheral parcels:

N Average lot square footage: 2,633

N Average building square footage: 4,062

N Average linear frontage: 37

The methodology described in Section 6 was applied to all parcels, including the peripheral parcels. This preliminary figure would be an appropriate measure of the benefit conferred to peripheral parcels if they received the full benefit of the Improvements. However, the peripheral parcels do not directly receive any cleaning services, and the promotional efforts are not focused on these parcels. Therefore, it is necessary to reduce the initial figure in order to reflect the reduced benefit.



Because the general benefits are conferred by multiple benefit types, it was necessary to calculate a blended reduction factor in order to estimate the reduced benefit conferred upon peripheral parcels. The table below shows the reduction factors for each benefit type:

	Reduction
Benefit Type	Factor
Improved Aesthetics ¹	0.50
Increased Promotional Activity ¹	0.50
Average Reduction	0.50

⁽¹⁾ Reduction estimated to be half.

Accordingly, the benefit points calculated on the peripheral parcels were reduced by a factor of 0.50.

This resulted in a total of 1,132.81 benefit points for those parcels outside the District and a total of 15,902.40 benefit points for all parcels. This equates to approximately 7.12% of the total benefit points assigned to peripheral parcels.

7.2.2 PEDESTRIAN TRAFFIC APPROACH

Given the observed volume of pedestrian traffic within the District, it was appropriate to also estimate the overall general benefit by analyzing benefits to the general public through a pedestrian traffic analysis.

Benefits to pedestrians who live within the District, work within the District, and to tourists, consumers, and patrons visiting the District are all related to the special benefits conferred by the Improvements and are all related to properties receiving special benefits. This general benefits analysis therefore only focuses on pedestrians passing through the District.

Because the pedestrian traffic generated by and for specially benefiting parcels represents the special benefit itself, the general benefits enjoyed by pass-through pedestrian traffic must be averaged along with the peripheral property approach, which also analyzed overall general benefits.

Both approaches attempt to analyze the overall general benefit, and as such taking two separate approaches to quantifying the same overall general benefit should prevent either approach from skewing the estimate too far one way.

The first step was to estimate pedestrian traffic generated by parcels within the District. To do this, Average Daily Trips (ADT) were computed for each parcel based on the trip generation rates from the Institute for Transportation Engineers (ITE) Trip Generation Manual (9th Edition). The ADT used in this analysis are shown below:

Land Use Type	ADT (1)	ADT per
Non-Residential	63.00	1,000 sq ft of building
Residential	5.21	dwelling unit
Philanthropic/Religious/Charitable	9.88	1,000 sq ft of building

(1) ADT values are detailed in Appendix A

The ADT was computed for each parcel. However, this figure represents vehicle trips, and the goal in this analysis was to estimate pedestrian traffic. In order to estimate the equivalent pedestrian traffic, an average of 1.54 persons per vehicle (Davis 2019) was multiplied by the total ADT and resulted in a figure of



approximately 133,477 for the entire district. For purposes of this analysis, this figure represents the total estimated pedestrian traffic generated by specially benefiting parcels.

The next step was to estimate the total pedestrian traffic in the district, including traffic generated by parcels as well as pedestrian traffic simply passing through the district. To do this, the observed pedestrian traffic on Castro Street between Market Street and 18th Street, and Market Street between Castro Street and Noe Street from a study commissioned by the Planning Department of the City and County of San Francisco was used (Stockman 2008). This study showed an average of 18,564 daily pedestrian trips Castro Street (between Market Street and 18th Street [approximately 640 feet]), and an average of 9,576 daily pedestrian trips on Market Street (between Castro Street and Noe Street [approximately 830 feet]). The total daily pedestrian count for these two streets was 28,140 over approximately 1,470 feet of street length, or 19.14 pedestrians for every foot of street length. Data was not available for all streets within the District and therefore, the averages were applied throughout the three major streets within District: Market Street from Collingwood Street in the southwest to Octavia Street/McCoppin Street in the northeast; Castro Street from Market Street in the north to 19th Street in the south; and, 18th Street from Diamond Street in the west to Noe Street in the east. It is believed that pedestrian/vehicle traffic from the minor streets within the District will flow into these three major streets.

Those three major streets have a total length of 7,240.40 feet. Multiplying the average daily pedestrians per foot (19.14) by the length of the three major streets within the District (7,240.40) yields an initial estimate of 138,602 total pedestrians.

Therefore, of the total estimated pedestrian trips (138,602), approximately 96.30% (133,477) were estimated to be related to District parcels. This leaves an estimated 5,125 pass-through pedestrian trips, which equates to approximately 3.70%. This figure represents the overall general benefits as measured by the pedestrian traffic approach.

7.2.3 OVERALL GENERAL BENEFIT

As noted earlier, the analyses above represent two approaches to quantifying the overall general benefit within the District. The pedestrians generated by properties within the District are directly linked to the property-related benefits described in this report. Therefore, because these two approaches seek to quantify the same District general benefit, but from two different perspectives, the figures were averaged to determine a single, overall general benefit percentage. The table below presents the overall general benefit calculation:

General Benefit Quantification Approach	General Benefit Percentage
Peripheral Parcels	7.12%
Pedestrian Traffic	3.70%
Average, Overall General Benefit	5.41%

Therefore, a minimum of 5.41% of the estimated total budget must be funded from sources other than assessments.



8. BUDGET

The following table is a summary of the estimated annual costs to fund the Improvements for Fiscal Year 2020/21:

Budget Items	FY 2020/21 Estimated Budget
Cleaning Services	\$582,425.60
Landscaping	2,500.00
Marketing	9,000.00
Administration and Contingency	272,349.37
Total Estimated Costs (2020/21)	\$866,274.97

8.1 Balance to Be Assessed

The total amount to be assessed upon the specially benefitting parcels is the total cost of the Improvements, as detailed above, less the portion attributable to General Benefit as detailed in the Separation and Quantification of General Benefits section.

The calculation of the balance to be assessed is shown below:

Description	Amount
Total Estimated Costs (2020/21)	\$866,274.97
Less General Benefit Portion (5.41%)	(46,871.56)
Balance to Be Assessed	\$819,403.41

Each year as property is developed or with annual increases due to inflation, the estimated budget may change, which will cause a corresponding change in the dollar amount of general benefit. However, the general benefit percentage will remain at 5.41% in future years. At no time does this imply that additional fundraising, above the general benefit level of 5.41% is prohibited. In fact, additional fundraising is encouraged.

9. ASSESSMENT RATE DEVELOPMENT

9.1 Assessment per Special Benefit Point

The Assessment per Special Benefit Point was determined by dividing the Balance to Be Assessed (from Section 8.1) by the 2020/21 Total District Special Benefit Points (from Section 6.4).

The calculation of the 2020/21 Assessment per Special Benefit Point is shown below:

Description	Amount
Balance to Be Assessed	\$819,403.41
Total District Special Benefit Points	12,649.67
Assessment per Special Benefit Point (2020/21)	\$64.78

The Assessment per Special Benefit Point computed above was used to determine the 2020/21 assessment rates per parcel characteristic shown in Section 4.1 as well as in Section 9.2. Future changes to a parcel's characteristics (lot, building, frontage, and land use) will cause changes in the assessment amount. The assessment amounts for any given year will be the product of each parcel's characteristics and the District budget in effect for such fiscal year.

Development within the District that increases the overall building square footage, for example, will lead to a greater total levy, even if assessment rates are not increased.

9.2 Assessment per Parcel Characteristic

To assist property owners understand how they would be assessed, we calculate the amount that would be assessed on each parcel, broken down by each of the parcel characteristics discussed in this report. To start, the 2020/21 levy for each parcel characteristic (lot, building, and frontage) can be broken down as follows:

Lot Factor	X	Land Use Benefit Points	X	Zone Factor	Х	Assessment per Special Benefit Point	=	Lot Levy
Building Factor	x	Land Use Benefit Points	X	Zone Factor	x	Assessment per Special Benefit Point	=	Building Levy
Frontage Factor	X	Land Use Benefit Points	X	Zone Factor	x	Assessment per Special Benefit Point	=	Frontage Levy

The determination of the 2020/21 value for each component of the assessment is the component's levy divided by the component value.

For example, the total estimated Lot Levy for Non-Residential parcels in Zone 1 is \$63,533.33, and the total Lot Square Footage for those same Non-Residential parcels in Zone 1 is 421,333.88 square feet. Therefore, the equivalent 2020/21 rate per lot square foot for Non-Residential parcels in Zone 1 is \$0.15079.

Lot Levy of Non-Non-Non-Parcels in Parcels in Zone 1

Lot Sq Ft of Assessment Rate per Lot Sq Ft of Non-Residential Parcels in Parcels in Zone 1

Assessment Rate per Lot Sq Ft of Parcels in Parcels in Zone 1

This same process was used for each component of the assessment and each unique combination of land use and zone. The final, summarized results of these calculations are shown below as well as in Section 4.1. The rates below represent the maximum assessment rates for Fiscal Year 2020/21. These rates are subject to annual increase, as described in Section 4.2.

		Zone 1	
Land Use Type	Rate per Front ft	Rate per Bldg sq ft	Rate per Lot sq ft
Non-Residential Property	\$30.23588	\$0.09060	\$0.15079
Residential Property (5+ Units)	\$20.15725	\$0.06040	\$0.10053
Residential Property (1-4 Units)	\$15.11794	\$0.04530	\$0.07540
Non-Profit Property	\$10.07863	\$0.03020	\$0.05026

		Zone 2	
Land Use Type	Rate per Front ft	Rate per Bldg sq ft	Rate per Lot sq ft
Non-Residential Property	\$20.15725	\$0.06040	\$0.10053
Residential Property (5+ Units)	\$13.43817	\$0.04027	\$0.06702
Residential Property (1-4 Units)	\$10.07863	\$0.03020	\$0.05026
Non-Profit Property	\$6.71908	\$0.02013	\$0.03351

		Zone 3	
Land Use Type	Rate per Front ft	Rate per Bldg sq ft	Rate per Lot sq ft
Non-Residential Property	\$13.43817	\$0.04027	\$0.06702
Residential Property (5+ Units)	\$8.95878	\$0.02685	\$0.04468
Residential Property (1-4 Units)	\$6.71908	\$0.02013	\$0.03351
Non-Profit Property	\$4.47939	\$0.01342	\$0.02234

Depending on the Zone of Benefit and Land Use Type, a parcel's assessment is:

(Parcel's Frontage Feet x Rate per Frontage Foot) + (Parcel's Building Square Feet x Rate per Building Square Foot) + (Parcel's Lot Square Feet x Rate per Lot Square Foot)



Based on the most recent parcel characteristics, these rates are expected to generate approximately \$819,403.41 in revenue during the first year of levy (2020/21). This assessment revenue will be supplemented by non-assessment funds of \$46,871.56, to meet the total estimated 2020/21 budget of \$866,274.97. Non-assessment funds represent 5.41% of the total budget, which corresponds to the general benefit percentage identified in the Separation and Quantification of General Benefits section of this report.

Future changes to parcel characteristics (lot, building, frontage, and land use) may cause changes in the total assessment revenue. The assessment revenue for any given year will be the product of the Castro CBD's parcel characteristics and the budget in effect for such fiscal year. Development within the Castro CBD that increases the overall building square footage, for example, will lead to increased assessment revenue, even if assessment rates are not increased.

9.3 Assessor's Parcel Listing

Section 11 of this Engineer's Report provides a listing of all of the Assessor's Parcels within the Castro CBD, including Site Address, Zone Assignment, Land Use Classification, Street Front Footage, Building Square Footage, Lot Square Footage, Special Benefit Points, and Fiscal Year 2020/21 Assessments.

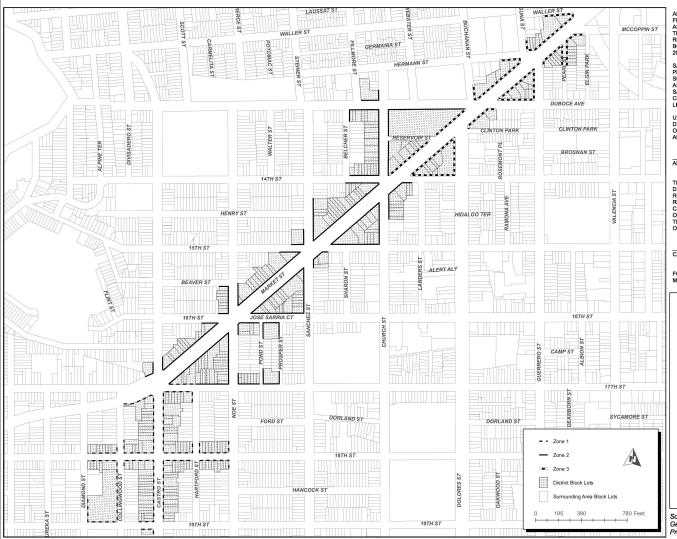
10. BOUNDARY MAP

The following pages contain the boundary map for the District.



ASSESSMENT DIAGRAM FOR THE ASSESSMENT DISTRICT KNOWN AS THE CASTRO PROPERTY AND BUSINESS IMPROVEMENT DISTRICT

A PROPERTY AND BUSINESS IMPROVEMENT DISTRICT ESTABLISHED IN THE CITY AND COUNTY OF SAN FRANCISCO, STATE OF CALIFORNIA, UNDER PART 7 OF THE CALIFORNIA STREETS AND HIGHWAYS CODE (PROPERTY AND BUSINESS IMPROVEMENT DISTRICT LAW OF 1994, §§36600 ET SEQ.) AND ARTICLE 15 OF THE SAN FRANCISCO BUSINESS AND TAX REGULATIONS CODE



SAID RESOLUTION NO.

, TOGETHER WITH THE STATUTORILY REQUIRED MANAGEMENT DISTRICT PLAN AND CERTIFIED ENGINEER'S REPORT FOR THIS DISTRICT AS ALSO APPROVED BY THE BOARD OF SUPERVISORS ARE ON FILE WITH THE BOARD OF SUPERVISORS AND ARE SUBMITTED WITH THE ASSESSMENT DIAGRAM TO THE OFFICE OF THE ASSESSOR-RECORDER FOR THE CITY AND COUNTY OF SAN FRANCISCO FOR RECORDING. REFERENCE IS MADE TO THE MANAGEMENT DISTRICT PLAN, CERTIFIED ENGINEER'S REPORT AND ASSESSMENT DIAGRAM. FOR THE AMOUNT OF EACH ASSESSMENT LEVIED A GAINST EACH PARCEL OF LAND SHOWN ON THIS ASSESSMENT DIAGRAM.

UPON RECORDATION BY THE COUNTY ASSESSOR-RECORDER, A CONFORMED COPY OF THE ASSESSMENT DIAGRAM WILL BE FILED WITH THE CLERK OF THE BOARD OF SUPERVISORS FOR THE CITY AND COUNTY OF SAN FRANCISCO, AND A NOTICE OF ASSESSMENT WILL BE ISSUED PURSUANT TO CALIFORNIA STREETS AND HIGHWAYS CODE §§3114 AND 36627.

ANGELA CALVILLO, CLERK OF THE BOARD OF SUPERVISORS, CITY AND COUNTY OF SAN FRANCISCO

THE ASSESSMENT DIAGRAM AND RESOLUTION NO.

TOGETHER WITH THE MANAGEMENT DISTRICT PLAN AND ENGINEER'S REPORT FOR THIS ASSESSMENT DISTRICT, THAT WERE SUBMITTED FOR RECORDING BY THE CLERK OF THE BOARD OF SUPERVISORS (SEE PARAGRAPH 1, ABOVE), WERE RECORDED BY THE ASSESSOR-RECORDER FOR THE CITY AND COUNTY OF SAN FRANCISCO, STATE OF CALIFORNIA ON THE DAY OF THE DAY OF THE ASSESSMENT AND COMMUNITY FACILITIES DISTRICTS AT PAGE(S) IN THE OFFICE OF THE ASSESSOR-RECORDER, CITY AND COUNTY OF SAN FRANCISCO, STATE OF CALIFORNIA, AT THE HOUR OF O'CLOCK M, ON THIS SAME DATE.

CARMEN CHU, ASSESSOR-RECORDER, CITY AND COUNTY OF SAN FRANCISCO

FOR PARTICULARS OF THE LINES AND DIMENSIONS OF ASSESSOR PARCELS, REFERENCE IS MADE TO THE MAPS OF THE ASSESSOR OF THE CITY AND COUNTY OF SAN FRANCISCO.



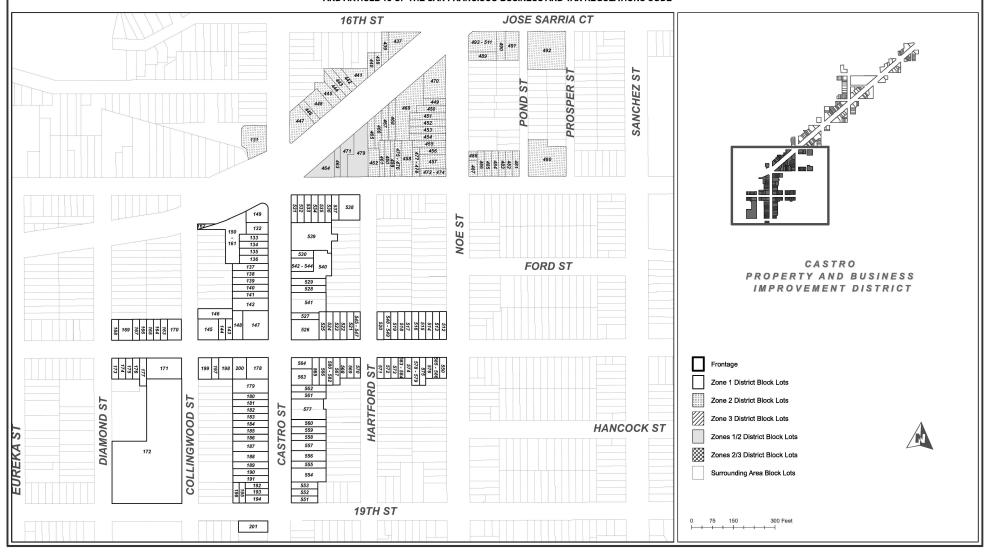
Source: DataSF.org Geographic Coordinate Reference: GCS North American 1983 Projection: NAD 1983 StatePlane California III FIPS 0403 Feet



Sheet 2 of 5

ASSESSMENT DIAGRAM FOR THE ASSESSMENT DISTRICT KNOWN AS THE CASTRO PROPERTY AND BUSINESS IMPROVEMENT DISTRICT

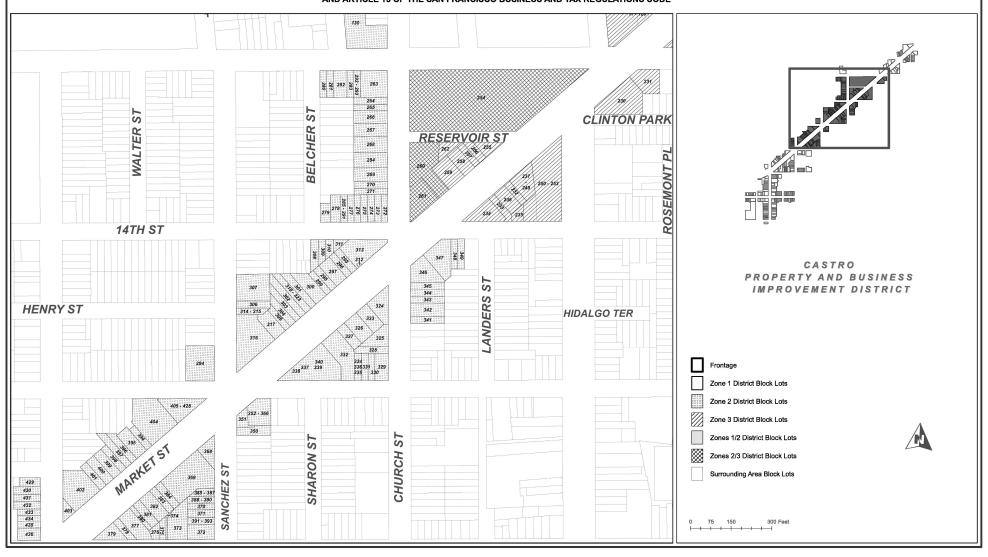
A PROPERTY AND BUSINESS IMPROVEMENT DISTRICT ESTABLISHED IN THE CITY AND COUNTY OF SAN FRANCISCO, STATE OF CALIFORNIA, UNDER PART 7 OF THE CALIFORNIA STREETS AND HIGHWAYS CODE (PROPERTY AND BUSINESS IMPROVEMENT DISTRICT LAW OF 1994, §§36600 ET SEQ.) AND ARTICLE 15 OF THE SAN FRANCISCO BUSINESS AND TAX REGULATIONS CODE



Sheet 3 of 5

ASSESSMENT DIAGRAM FOR THE ASSESSMENT DISTRICT KNOWN AS THE CASTRO PROPERTY AND BUSINESS IMPROVEMENT DISTRICT

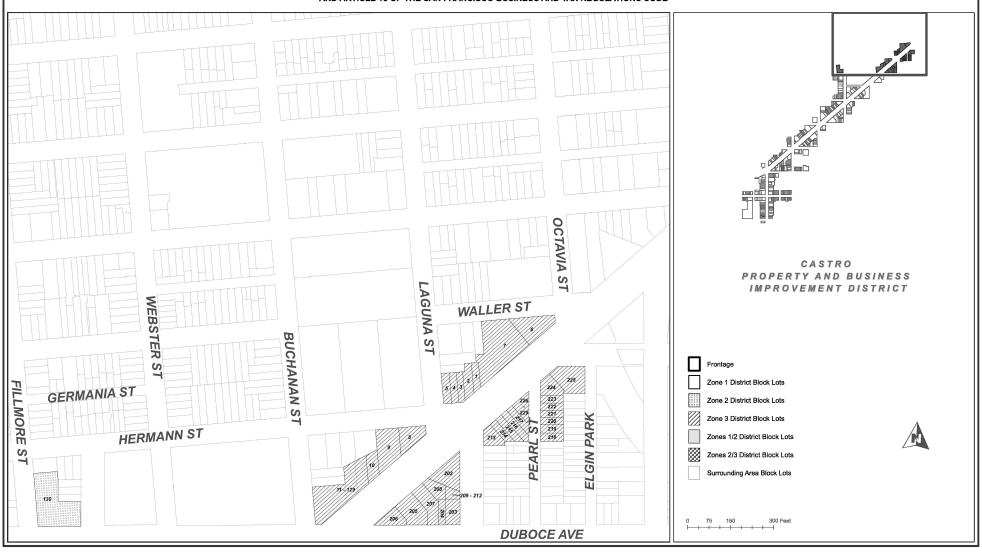
A PROPERTY AND BUSINESS IMPROVEMENT DISTRICT
ESTABLISHED IN THE CITY AND COUNTY OF SAN FRANCISCO, STATE OF CALIFORNIA,
UNDER PART 7 OF THE CALIFORNIA STREETS AND HIGHWAYS CODE
(PROPERTY AND BUSINESS IMPROVEMENT DISTRICT LAW OF 1994, §§36600 ET SEQ.)
AND ARTICLE 15 OF THE SAN FRANCISCO BUSINESS AND TAX REGULATIONS CODE



Sheet 4 of 5

ASSESSMENT DIAGRAM FOR THE ASSESSMENT DISTRICT KNOWN AS THE CASTRO PROPERTY AND BUSINESS IMPROVEMENT DISTRICT

A PROPERTY AND BUSINESS IMPROVEMENT DISTRICT
ESTABLISHED IN THE CITY AND COUNTY OF SAN FRANCISCO, STATE OF CALIFORNIA,
UNDER PART 7 OF THE CALIFORNIA STREETS AND HIGHWAYS CODE
(PROPERTY AND BUSINESS IMPROVEMENT DISTRICT LAW OF 1994, §§36600 ET SEQ.)
AND ARTICLE 15 OF THE SAN FRANCISCO BUSINESS AND TAX REGULATIONS CODE



Sheat 5 of 5

ASSESSMENT DIAGRAM FOR THE ASSESSMENT DISTRICT KNOWN AS THE CASTRO PROPERTY AND BUSINESS IMPROVEMENT DISTRICT

A PROPERTY AND BUSINESS IMPROVEMENT DISTRICT
ESTABLISHED IN THE CITY AND COUNTY OF SAN FRANCISCO, STATE OF CALIFORNIA,
UNDER PART 7 OF THE CALIFORNIA STREETS AND HIGHWAYS CODE
(PROPERTY AND BUSINESS IMPROVEMENT DISTRICT LAW OF 1994, §\$36600 ET SEQ.)
AND ARTICLE 15 OF THE SAN FRANCISCO BUSINESS AND TAX REGULATIONS CODE

1	Accessment II	D Block Lot Zone	Assessment ID	Block Lot	Zone	Assessment ID	Block Lot Zone	Assessment II	D Block Lot Zone	Assessment ID		Zone	Assessment ID	Block Lot Zone	Assessment ID	Block Lot Ze	не Аввезит	ent ID	Block Lot Zo	one	Assessment ID	Block Lot Zone
3	1				- 20		2847 -003 1															
4 677 677 5 77 677 67 3 1 13 13 13 14 15 15 15 15 15 15 15 15 15 15 15 15 15	2				- 5																	
8 971 907 90	3																					
6 977 41 9 77 977 68 3 18 267 697	4																					
7	8																					
8	ž				- 22																	
\$ \$\frac{1}{11} \text{ \$\frac{1}{11}	ė				3																	
1 1 1 1 1 1 1 1 1 1	9	0872 -002 3	75	0872 -089	3	141	2647 -011 1	207	3501 -008 3	273	3537 -017	2	339	3543 -027 2	405	3560 -053	2 47		3563 -036 1	1/2		3582 -077 1
1	10				3																	
143 007-207 3 76 007-206 3 145 007-206 1 2 147 007-207 1 2 147 007-207 1 1 217 007-207 1 1 217 007-207 1 1 217 007-207 1 1 217 007-207 1 1 217 007-207 1 1 217 007-207 1 1 217 007-207 1 1 217 007-207 1 1 2 1 1 0 1 0 1 1 1 1 1 1 1 1 1 1 1 1																						
14 0972 - 20 3																						
1 5 0072 Cog 3 6 1 0072 Cog 3 1 1 0072 Cog 3 1 0072 Cog 3 1 1 1 0072 Cog 3 1 0072 Co					- 5																	
16 0072 COS 3 16 0072 COS 3 16 2477 COS 4 248 2604 COS 2 247 2604 COS 2 478 2																				77		
17 10072 201																						
16 0072 002 3 6 4 0072 003 5 6 4 0072 003 5 107 2977 1 7 2002 046 5 8 20 20 20 20 20 20 20 20 20 20 20 20 20					3															1/2		
20 987 ON 3 8 89 987 ON 3 18 98 987 ON 3 18 98 987 ON 3 18 18 18 18 18 18 18 18 18 18 18 18 18	16	0872 -032 3	84	0872 -098	3	150	2847 - 036 1	216	3502 -043 3	282	3537 -087	2	348	3544-070 2		3580 -082			3584 -049	2	548	3582 -112 1
21 0077_000 3 0 07 007_100 3 193 267_000 1 210 3 193 267_000 1 210 3922_000 3 200 300_177_2 2 418 3060_000 2 448 3060_000 7 2 468 3060_000 7 2			85		3							2								2		
22 0872, Column 3 88 0872, Column 3 184 2047 - Out 1 220 3862, Column 4 2 3862 3867 - Column 5 2 418 3860 - Column 5 2 468 3864 - Column 5																						
28 1977-047 3 69 0077-101 3 196 2047-041 1 221 3002-069 3 2097-101 2 383 3889-130 2 419 3880-070 2 449 3884-070 2 409 3884-070 1 3 3 3 3 3 3 3 3 3																						
Part					- 55																	
98 987 208 3 91 987 208 3 197 287 248 3 198 287 248 3 288			(1) 7-3-0		~																	
289 6872-040 3 82 6972-040 3 189 2647-044 1 224 3802-089 3 2897 3 2897 3 2 488 3604-060 2 488 3604-060 2 489					15																	
27 0872-041 3 8 84 0872-107 3 1510 2874-046 1 225 3502-170 3 281 537 3508-140 2 2 483 3504-130 2 2 550 3508-140 1 2 2 500 3508-140 2 2 550 3508-140 2 2 550 3508-140 2 2 550 3508-140 2 3 500 100 100 100 100 100 100 100 100 100					- 5							(1000)								- T		
29 0 0872 044 3 9 66 0872 -100 3 161 0247 -087 1 227 3802 -116 3 280 9507 -30 2 350 508 -146 2 467 8500 -703 2 441 3504 -083 2 557 8583 -083 1 3 10972 045 3 1 10972 041 3 1 108 2444 -166 1 228 3802 -116 3 280 -108 2 470 8500 -108 2 480 85		0872 -041 3	93	0872 -107	3	159	2647 -045 1	225	3502 -070 3	291		2	357		423		2 48			2		3583 -061 1
90 (977 - 044 3 98 (977 - 174 3 196 (977				0872 -108	3		2647 -046 1					2				3560 -072			3564 -092	2		3583 -062 1
\$1 0872 -046 \$ 9 077 -077 -077 -077 -077 -077 -077 -07					-																	
\$ 0977 -046 \$ 9 90 0972 -118 \$ 1 94 0972 -118 \$ 1 14 204 0975 -118 \$ 206 0975 -118 \$ 3 144 224-097 \$ 1 200 2934-057 \$ 2 986 3554-060 \$ 2 886 3661-076 \$ 2 446 3661-076 \$ 2 460 3																						
\$\frac{5}{3}\$ \text{077} \text{077} \text{077} \qquad \qq \q					122																	
94 077-049 3 100 077-145 3 169 2946-079 1 222 3955-065 3 296 3942-070 2 345 3956-140 2 450 3951-070 2 446 3956-140 2 562 3963-070 1 360 077-040 3 107 077-147 3 169 2946-070 1 224 3955-912 3 595-912 3 395-913 3 390 396-140 2 440 3954-140 2 460 395					-																	
95 0972-094 3 101 0972-015 3 102 0972-116 3 198 2984-029 1 234 3884-016 2 389 3884-016 2 487 3884-016 2 487 3884-016 2 483 3884-017 2 1 3 3 0972-017 3 198 2984-028 1 234 3884-017 2 3 368 3884-017 2 2 486 3884-017 2 2 486 3884-017 2 2 486 3884-017 2 1 3 3 0972-017 3 1 1 3 1 1 1 1 1 1 1 1 1 1 1 1 1 1 1					100																	
96 6872 c907 3 102 6872 -116 3 168 2644 -024 2 258 3935 -073 3 300 3942 -206 2 396 3955 -151 2 496 3954 -167 2 496 3954 -167 2 596 3955 -073 1 385 6972 2 430 3951 -074 2 496 3954 -167 2 596 3955 -073 1 385 6972 2 430 3951 -074 2 496 3954 -167 2 596 3955 -074 1 385 6972 2 430 3951 -074 2 496 3954 -167 2 596 3955 -074 1 385 6972 2 430 3951 -074 2 496 3954 -176 2 596 3955 -074 1 4 4 4 4 4 4 4 4					3																	
\$8 \ \ \ \ \ \ \ \ \ \ \ \ \ \ \ \ \ \ \	36	0872 -050 3	102	0672 -116	3	168		234		300	3542 -009	2	366		432	3581 -011	2 49	1	3584 -187	2	584	3563 -072 1
99 0077_063 3 1 108 0077_119 3 171 2094-001 1 227 3395-016 3 303 394016 2 389 398-005 2 458 3981-016 2 502 3984-170 2 597 3988-077 1 4 1 0972_065 3 1 107 0077_121 3 173 2094-005 1 239 3555-017 3 304 3542016 2 371 3569006 2 457 3582011 2 503 3584172 2 598 3883077 1 4 1 0972_065 3 1 107 0077_121 3 176 2094-035 1 249 3555016 3 306 3542016 2 371 3569006 2 457 3582001 2 503 3584173 2 507 3888079 1 4 1 0 0072016 3 1 10 0072123 3 176 2094038 1 241 3565016 3 306 364016 2 371 3569006 2 458 3882001 2 504 3584173 2 507 3888000 1 4 4 1 0 0072016 3 1 10 0072123 3 176 2094038 1 241 3655012 3 308 364016 2 373 3569010 2 458 3882001 2 508 3684174 2 571 3888000 1 4 4 1 0 0072016 3 1 11 0 0072126 3 1 176 2094038 1 242 3655012 3 308 364016 2 371 3569010 2 458 3882001 2 508 364174 2 571 3888000 1 4 4 1 0 0072016 3 1 11 0 0072126 3 1 176 2094038 1 248 3655012 3 308 364016 2 371 3569011 4 4 1 3682007 2 508 364176 2 572 3688000 1 4 4 1 0 0072016 3 1 11 0 0072126 3 1 176 2094038 1 248 3655012 3 308 364018 2 4 1 3 3 1 3 3 4 2 4 3 3 3 4 3 3 4 3 3 4 3 3 4 3 3 4 4 3 3 4 4 2 3 4 4 3 3 4 4 4 3 3 4 4 4 3 3 4 4 4 3 3 4 4 4 3 3 4 4 4 3 4 4 4 3 4 4 4 3 4 4 4 3 4 4 4 3 4 4 4 3 4 4 4 4 3 4 4 4 3 4					3																	
40 0972-064 53 108 0972-172 3 173 2984-108 1 238 3595-016 3 306 3862-016 2 371 3869-006 2 438 3869-007 2 503 3864-172 2 568 3868-076 1 42 0972-067 3 108 0972-172 3 174 2984-098 1 240 3855-016 3 306 3862-006 2 371 3869-006 2 438 3862-003 2 506 3864-172 2 570 3868-090 1 44 0972-068 3 110 0972-1724 3 176 2984-098 1 242 3856-021 3 306 3862-026 2 373 3869-009 2 438 3862-003 2 506 3864-176 2 571 3868-090 1 44 0972-068 3 1110 0972-1724 3 176 2984-038 1 242 3856-021 3 306 3862-036 2 373 3869-009 2 438 3862-006 2 506 3864-176 2 572 3868-090 1 45 0972-076 3 1110 0972-1726 3 176 2984-038 1 242 3856-021 3 309 3862-036 2 376 3869-010 2 443 3862-001 2 507 3888-090 1 48 0972-069 3 1112 0972-1728 3 176 2984-038 1 244 3855-023 3 309 3862-036 2 376 3869-010 2 443 3862-001 2 507 3888-090 1 47 0972-072 3 179 2986-002 1 246 3855-025 3 312 3862-036 2 376 3869-010 2 508 3864-176 2 572 3888-090 1 47 0972-072 3 179 2986-002 1 246 3855-025 3 312 3862-036 2 376 3869-010 2 508 3864-176 2 573 3888-090 1 47 0972-072 3 179 2986-002 1 246 3855-025 3 312 3862-036 2 376 3869-010 2 508 3864-176 2 576 3888-090 1 49 0972-025 3 116 0972-1728 3 118 2865-001 1 246 3855-025 3 312 3862-036 2 377 3869-010 2 508 3864-176 2 577 3888-090 1 49 0972-025 3 118 0972-1728 3 118 2865-001 1 246 3855-025 3 313 3862-036 2 378 3869-010 2 508 3869-010 2 508 3869-010 2 577 3888-090 1 246 3855-025 3 313 3862-036 2 378 3869-010 2 508 3869-010 2 577 3888-090 1 510 3862-036 2 388 3889-070 1 2 509 388-070 1																						
41 0972-056 3 109 0972-721 3 179 2994-035 1 29 3935-016 3 306 3942-016 2 371 3955-000 2 439 3952-001 2 503 3964-172 2 569 3953-070 1 42 0972-057 3 109 0972-723 3 176 2994-037 1 241 3955-020 3 307 3642-026 2 373 3655-009 2 439 3952-004 2 606 3664-174 2 671 3683-090 1 44 0972-056 3 110 0972-723 3 176 2994-037 1 241 3955-020 3 307 3642-026 2 373 3655-009 2 439 3952-004 2 606 3664-174 2 671 3683-090 1 44 0972-056 3 110 0972-125 3 177 2994-039 1 243 3955-020 3 309 3642-026 2 373 3655-012 2 441 3652-007 2 607 3664-176 2 673 3683-090 1 45 0972-050 3 111 0972-125 3 177 2994-039 1 243 3955-022 3 309 3642-086 2 376 3655-012 2 441 3652-007 2 607 3664-176 2 673 3683-082 1 45 0972-050 3 111 0972-125 3 179 2995-002 1 245 3955-020 3 310 3642-038 2 376 3655-012 2 441 3652-007 2 607 3664-176 2 673 3683-082 1 47 0972-051 3 113 0972-127 3 179 2995-002 1 245 3955-020 3 311 3642-038 2 376 3659-012 2 443 3659-020 2 509 3664-176 2 673 3683-082 1 485 0972-051 3 113 0972-127 3 179 2995-002 1 245 3955-025 3 312 3642-038 2 377 3659-012 2 443 3659-020 2 509 3664-176 2 675 3683-082 1 485 0972-052 3 114 0972-123 3 100 2995-003 1 246 3955-025 3 312 3642-040 2 378 3659-013 2 443 3659-012 2 510 3664-170 2 575 3683-086 1 1 4 1 1 1 1 1 1 1 1 1 1 1 1 1 1 1 1														Section of the sectio								
42 0872 069 3 108 0872 -125 3 174 2284 -038 1 240 3358 -079 1 240 3358 -079 3 308 3642 -020 2 438 3652 -000 2 508 3684 -173 2 570 3588 -079 1 440 0872 -058 3 110 0872 -125 3 176 2284 -038 1 242 3358 -022 3 309 3642 -036 2 374 3689 -010 2 440 3652 -000 2 508 3684 -176 2 57 3688 -081 1 46 0872 -050 3 111 0872 -125 3 177 2844 -091 1 243 3638 -022 3 309 3642 -036 2 376 3689 -011 2 440 3652 -000 2 508 3684 -176 2 57 3688 -081 1 47 0872 -051 3 113 0872 -125 3 177 2844 -091 1 244 3638 -023 3 308 -024 2 3 308 3642 -036 2 376 3689 -011 2 441 3652 -000 2 508 3684 -176 2 57 3688 -081 1 47 0872 -051 3 113 0872 -125 3 189 2865 -001 1 244 3638 -023 3 31 3642 -038 2 377 3689 -101 2 442 3652 -000 2 508 3684 -177 2 584 -030 6 1 48					- 5																	
43 0872 - 058 3 109 0872 - 128 3 176 2894 - 0872 - 128 3 176 2894 - 0872 - 128 3 635 - 020 1 3634 - 128 2 635 - 021 3 636 3 642 - 037 2 683 3 110 0872 - 128 3 117 2894 - 038 1 244 3835 - 022 3 3 38 362 - 020 2 3 366 - 012 2 441 3632 - 012 2 57 3 563 - 014 2 6 6 6 872 - 020 3 112 0872 - 128 3 1 17 2894 - 038 1 244 3835 - 022 3 3 10 364 - 020 2 2 376 3696 - 012 2 441 3632 - 012 2 57 3 563 - 014 2 6 7 3 563					- 33																	
44 0872-068 3 110 0672-124 3 176 2884-038 1 242 3635-027 3 308 3642-036 2 375 3669-012 2 441 3682-066 2 508 3641-76 2 572 3683-081 1 46 0872-060 3 111 0672-128 3 176 2885-001 1 244 3555-023 3 310 3642-038 2 375 3659-012 2 442 3552-038 2 508 3641-77 2 574 2883-084 1 47 0872-081 3 113 0872-128 3 178 2885-001 1 244 3555-023 3 310 3642-038 2 377 3559-013 2 442 3552-038 2 508 3641-77 2 574 2883-084 1 47 0872-081 3 113 0872-128 3 180 2885-003 1 246 3535-025 3 311 3642-038 2 377 3559-013 2 444 3862-010 2 510 3664-179 2 577 3683-087 1 49 0872-083 3 115 0872-129 3 181 2885-004 1 247 3335-025 3 313 3642-040 2 377 3559-013 2 444 3862-010 2 511 3664-179 2 577 3683-087 1 1 510 0872-083 3 115 0872-129 3 181 2885-005 1 248 3335-025 3 313 3642-040 2 377 3559-013 2 444 3862-010 2 511 3664-179 2 577 3683-087 1 1 510 0872-083 3 115 0872-129 3 181 2885-005 1 248 3335-025 3 313 3642-040 2 377 3559-013 2 444 3862-010 2 511 3664-179 2 577 3683-087 1 1 510 0872-085 3 116 0872-085 3 117 0872-132 3 183 2885-005 1 248 3335-025 3 313 3642-040 2 378 3669-012 2 445 3862-010 2 511 3664-179 2 577 3683-087 1 1 510 0872-085 3 117 0872-132 3 183 2885-005 1 248 3335-025 3 315 3642-040 2 381 3659-016 2 445 3862-011 2 511 3664-180 2 577 3863-041 1 510 0872-085 3 117 0872-132 3 183 2885-005 1 248 3355-026 3 315 3659-016 2 447 3562-015 1 579 3863-104 1 510 0872-085 3 117 0872-132 3 183 2885-005 1 248 3355-026 3 315 3659-016 2 447 3562-015 1 579 3863-104 1 510 0872-085 3 117 0872-132 3 183 2885-007 1 250 3355-042 3 316 362-081 2 382 3659-016 2 448 3563-016 2 514 3562-016 1 579 3683-104 1 514 3622-016 1 579 3683-104 1 514 3622-016 1 579 3683-104 1 514 3622-016 1 579 3683-104 1 514 3622-016 1 579 3683-104 1 514 3622-016 1 579 3683-104 1 514 3622-016 1 579 3683-104 1 514 3622-016 1 579 3683-104 1 514 3622-016 1 579 3683-104 1 514 3622-016 1 579 3683-104 1 514 3622-016 1 579 3683-104 1 514 3622-016 1 579 3683-104 1 514 3622-016 1 583 3683-016 1 248 3555-024 3 316 3622-016 1 583 3683-016 1 248 3563-016 1 248 3563-016 1 248 3563-016 1 248 3563-016 1 248 356					-																	
46 9672 -060 3 112 0572 -126 3 178 2695 -001 1 244 3535 -022 3 310 3642 -088 2 376 3659 -0124 2 442 3682 -008 2 508 3664 -177 2 574 3683 -094 1 48 0872 -082 3 114 0572 -128 3 190 2695 -003 1 246 3535 -024 3 311 3642 -0884 2 377 3559 -013 2 443 3682 -010 2 510 3664 -178 2 575 3683 -096 1 49 0872 -082 3 116 0572 -128 3 190 2695 -003 1 247 3535 -025 3 312 3642 -041 2 378 3559 -013 4 2 444 3682 -010 2 510 3664 -178 2 576 3683 -096 1 247 3535 -025 3 314 3542 -041 2 379 3559 -013 4 2 445 3682 -011 2 510 3664 -178 2 576 3683 -098 1 10 0872 -050 3 116 0872 -130 3 182 2695 -005 1 248 3635 -024 3 314 3542 -041 2 379 3559 -014 2 445 3682 -011 2 510 3664 -178 2 577 3683 -081 1 10 0872 -130 3 182 2695 -005 1 248 3635 -024 3 315 3642 -041 2 379 3659 -015 2 446 3682 -011 2 510 3682 -016 1 579 3683 -104 1 1 1 1 1 1 1 1 1 1 1 1 1 1 1 1 1 1					3																	
47 0872 - 081 3 113 0872 - 128 3 114 0872 - 128 3 179 2895 - 002 1 245 3535 - 024 3 311 3542 - 040 2 378 3559 - 013A 2 444 3582 - 010 2 509 3594 - 178 2 575 3583 - 081 1 48 0872 - 129 3 181 0872 - 129 3 181 0872 - 129 3 181 0872 - 129 3 181 0872 - 129 3 181 0872 - 129 3 182 2895 - 004 1 247 3535 - 028 3 313 3542 - 041 2 379 3559 - 013A 2 444 3582 - 010 2 571 3594 - 180 2 577 3583 - 081 1 1 1 1 1 1 1 1 1 1 1 1 1 1 1 1 1 1					3							2										
48 0872-062 3 114 0972-128 3 180 2896-003 1 246 3856-025 3 312 3542-041 2 379 3559-013A 2 444 3852-010 2 510 3564-178 2 578 5883-087 1 1 49 0872-089 3 115 0872-129 3 181 2695-004 1 247 3535-027 3 314 3542-049 2 380 3559-015 2 448 3582-014 2 517 3583-087 1 1 510 0872-132 3 184 2895-005 1 248 3535-027 3 315 3542-049 2 380 3559-015 2 448 3582-014 2 512 3582-015 1 578 3583-104 1 1 1 1 1 1 1 1 1 1 1 1 1 1 1 1 1 1					- 6																	
49 0872-083 3 115 0872-128 3 181 2895-004 1 247 3285-026 3 313 3542-041 2 379 3559-014 2 445 3552-014 2 511 3564-180 2 577 3583-093 1 50 0872-085 3 116 0872-085 3 117 0872-131 3 183 2895-005 1 248 3535-027 3 314 3542-050 2 381 3559-015 2 448 3552-014 2 513 3562-016 1 579 3583-104 1 51 0872-085 3 117 0872-131 3 183 2895-005 1 249 3535-028 3 315 3542-050 2 381 3559-016 2 448 3562-014 2 513 3562-016 1 579 3583-104 1 55 0872-086 3 118 0872-132 3 184 2895-007 1 250 3585-028 3 316 3542-050 2 381 3559-016 2 448 3563-016 2 513 3562-016 1 579 3583-104 1 55 0872-096 3 118 0872-133 3 185 2895-000 1 251 3585-042 3 316 3542-050 2 381 3559-017 2 448 3563-003 2 514 3562-016 1 599 3583-118 1 54 0872-018 3 186 2895-000 1 251 3585-043 3 317 3542-050 2 383 3559-018 2 449 3563-003 2 515 3562-016 1 580 3563-118 1 55 0872-096 3 120 0872-135 3 186 2895-000 1 251 3585-043 3 317 3542-062 2 383 3559-018 2 449 3563-003 2 515 3562-016 1 580 3563-118 1 55 0872-096 3 121 0872-135 3 187 2895-010 1 253 3585-044 3 318 3542-086 2 384 3559-019 2 450 3563-005 2 516 3562-016 1 582 3583-104 1 55 0872-096 3 121 0872-135 3 187 2895-010 1 253 3583-045 3 318 3542-085 2 384 3559-019 2 450 3563-005 2 516 3562-016 1 582 3583-104 1 582 3583-104 1 582 3583-004 2 388 3583-005 2 516 3562-016 1 582 3583-104 1 582 3583-004 2 388 3583-005 2 516 3562-016 1 583 3583-104 1 584 3563-007 3 3 122 0872-138 3 188 2895-011 1 255 3583-003 3 321 3542-085 2 388 3569-02 2 453 3563-006 2 518 3562-021 1 584 3563-126 1 599 0872-073 3 126 0872-139 3 190 2895-013 1 256 3583-003 3 322 3542-085 2 389 3569-024 2 453 3563-006 2 521 3562-051 1 585 3563-024 1 585 3563-024 2 455 3563-006 2 521 3562-051 1 585 3563-126 1 585 3563-024 2 455 3563-006 2 457 3562-051 1 585 3563-024 2 457 3563-006 2 521 3562-051 1 585 3563-024 2 457 3563-006 2 521 3562-051 1 585 3563-024 2 457 3563-006 2 521 3562-051 1 585 3563-024 2 457 3563-006 2 458 3563-006 2 458 3562-051 1 585 3563-024 2 458 3563-006 2 458 3563-006 2 458 3562-051 1 585 3563-024 2 458 3563-006 2 458 3563-006 2 458 3562-051 1 585 3563-006 2					- 5																	
50 0872-086 3 116 0872-132 3 182 2895-006 1 248 3255-027 3 314 3542-081 2 381 3559-016 2 446 3652-016 2 512 3862-016 1 578 3583-104 1 51 51 0872-086 3 117 0872-131 3 183 2895-006 1 249 3255-028 3 315 3542-081 2 382 3559-017 2 448 3582-016 2 513 3822-016 1 579 3583-104 1 52 0872-089 3 118 0872-132 3 184 2895-007 1 250 3585-042 3 316 3542-081 2 382 3559-017 2 448 3582-035 2 514 3582-017 1 590 3583-118 1 590 35					15																	
51 0872 -086 3 117 0872 -131 3 183 2895 -008 1 249 3585 -002 8 3 315 3542 -081 2 383 3559 -017 2 448 3582 -015 1 570 3583 -105 1 83 0872 -087 3 118 0872 -132 3 184 2895 -008 1 251 3585 -043 3 316 3542 -081 2 383 3593 -017 2 448 3582 -015 2 513 3582 -016 1 570 3583 -105 1 83 0872 -087 3 119 0872 -133 3 185 2895 -008 1 251 3585 -043 3 317 342 -082 2 383 3593 -017 2 448 3682 -003 2 515 3682 -016 1 581 3683 -118 1 584 0872 -080 3 120 0872 -134 3 180 2895 -009 1 252 3583 -044 3 318 3542 -082 2 383 3593 -018 2 450 3683 -003 2 515 3682 -018 1 581 3683 -118 1 582 3683 -120 1 583 3683 -120 1 582 3683 -120 1 582 3683 -120 1 583 3683 -120 1					- D															1		
52 0872 -086 3 118 0972 -132 3 184 2895 -007 1 250 3935 -042 3 316 3542 -081 2 383 -087 3 488 3852 -018 1 591 592 3853 -148 1 19 0872 -133 3 185 2895 -008 1 251 3855 -048 3 317 3542 -082 2 383 3559 -1018 2 448 3853 -003 2 515 3852 -018 1 591 3852 -118 1 591 3852 -018 1					3															1		
54 0872 -008 3 120 0872 -138 3 180 2895 -010 1 282 3838 -044 3 318 3842 -083 2 384 3859 -010 1 2 450 3853 -004 2 518 3862 -010 1 582 3833 -120 1 585 0872 -093 3 121 0872 -138 3 187 2885 -010 1 283 3838 -045 3 318 3842 -084 2 385 3858 -020 2 451 3863 -006 2 518 3862 -021 1 584 3833 -123 1 586 0872 -077 3 122 0872 -138 3 188 2885 -011 1 224 3838 -001 27 3 321 3842 -085 2 388 3858 -020 2 451 3863 -006 2 518 3862 -021 1 584 3863 -124 1 586 0872 -077 3 123 0872 -137 3 188 2885 -012 1 255 3838 -003 3 321 3842 -085 2 388 3858 -022 2 453 3863 -006 2 518 3862 -021 1 584 3863 -124 1 586 0872 -077 3 1 24 0872 -138 3 190 2885 -013 1 255 3838 -003 3 322 3842 -087 2 388 3858 -022 2 453 3863 -006 2 518 3862 -021 1 585 3863 -125 1 586 0872 -077 3 3 125 0872 -138 3 191 2885 -013 1 257 3838 -005 3 323 3842 -087 2 388 3858 -022 2 453 3863 -002 2 518 3862 -021 1 585 3863 -125 1 586 0872 -077 3 3 125 0872 -138 3 191 2885 -013 1 257 3838 -005 3 323 3842 -087 2 388 3858 -022 2 453 3863 -002 2 520 3862 -024 1 586 3863 -126 1 586 0872 -077 3 3 125 0872 -138 3 191 2885 -013 1 257 3838 -005 3 323 3842 -087 2 388 3858 -025 2 457 3863 -001 2 521 3862 -025 1 586 3863 -126 1 586 3863 -001 2 528 3863 -001 2 528 3863 -001 2 528 3863 -001 2 528 3863 -001 2 528 3863 -001 2 528 3863 -001 2 528 3862 -005 1 5863 -001 2 528 386	52	0872 - 086 3	118	0872 -132	3	184	2695 -007 1	250	3535 -042 3	316		2	382		448		2 514		3582 -017	1	580	3583 -118 1
55 (872-098 3 121 (9672-135 3 187 2868-010 1 253 3858-045 3 319 342-086 2 365 3659-020 2 451 3863-005 2 517 3822-020 1 583 3833-124 1 557 (872-071 3 122 (9672-137 3 188 2868-011 1 254 3858-002 3 321 3842-086 2 367 3689-022 2 453 3863-007 2 518 3862-021 1 585 3863-124 1 586 (972-177 3 1 188 2868-013 1 256 3858-002 3 321 3842-086 2 367 3689-022 2 453 3863-007 2 518 3862-022 1 555 3863-124 1 5863	53	0872 -067 3		0872 -133	3		2695 -008 1		3535 -043 3		3542 -062	2		3559 -018 2		3563 -003	2 51	i	3582 -018	1		3583 -119 1
98 0872 -070 3 122 0872 -138 3 188 2885 -011 1 284 3398 -001 273 320 3342 -086 2 389 3598 -021 2 452 3853 -006 2 518 3862 -021 1 584 3863 -124 1 586 3863 -124 1 586 3863 -125 1 586 0872 -077 3 123 0872 -138 3 180 2885 -013 1 285 3838 -003 3 321 3842 -086 2 387 3858 -022 2 483 3863 -006 2 510 3862 -022 1 585 3853 -125 1 586 0872 -077 3 125 0872 -139 3 190 2885 -013 1 285 3838 -003 3 322 3842 -087 2 388 3898 -022 2 483 3863 -008 2 520 3862 -024 1 588 3863 -126					- 2															1		
57 0872 -071 3 123 0872 -137 3 188 2895 -012 1 255 3538 -002 3 321 3542 -086 2 367 3559 -022 2 453 3563 -007 2 518 3582 -022 1 585 3563 -125 1 586 0872 -072 3 124 0872 -138 3 180 2895 -0134 1 255 3538 -003 3 322 3542 -086 2 368 -023 2 453 3563 -003 2 520 3562 -024 1 586 3563 -126 1 599 0872 -077 3 125 0872 -138 3 181 2895 -0134 1 257 3538 -004 3 323 3542 -086 2 388 3569 -026 2 455 3563 -009 2 521 3562 -025 1 5862 -026 1 586 3563 -126 1 586 35	7.7											0.00								1		
56 0872 -077 3 124 0872 -138 3 190 2885 -013 1 256 3538 -003 3 322 3542 -087 2 388 3559 -023 2 454 3583 -008 2 520 3582 -024 1 598 3583 -126 1 598 0872 -173 3 125 0872 -138 3 191 2895 -0134 1 258 3588 -005 3 324 3543 -001 2 380 3559 -025 2 458 3583 -001 2 521 3582 -024 1 598 3583 -126 1 598 3583 -007 2 380 3599 -025 2 458 3583 -010 2 522 3582 -035 1 598 -025 1																				1		
99 0872 -073 3 125 0872 -138 3 191 2895 -013A 1 257 3589 -004 3 323 3542 -088 2 388 3569 -024 2 455 3563 -009 2 521 3562 -052 1 80 0872 -074 3 126 0872 -074 3 128 0872 -141 3 193 2895 -016 1 259 3588 -007 3 325 3543 -003 2 391 3569 -025 2 458 3563 -010 2 52 3562 -054 1 80 0872 -074 3 127 0872 -141 3 193 2895 -016 1 259 3588 -007 3 325 3543 -003 2 391 3569 -026 2 468 3563 -011 2 523 3562 -054 1 80 0872 -074 3 128 0872 -074 3 129 0872 -142 3 194 2895 -016 1 250 3568 -010 27 325 3543 -003 2 392 3569 -027 2 468 3563 -011 2 523 3562 -056 1 83 0872 -077 3 129 0872 -143 3 196 2895 -017 1 281 3563 -012 27 3573 3583 -003 2 389 3569 -027 2 468 3563 -016 2 52 3562 -056 1 84 0872 -077 3 129 0872 -143 3 196 2895 -017 1 281 3563 -012 27 3573 3583 -003 2 389 3569 -027 2 469 3563 -016A 2 526 3562 -056 1 84 0872 -077 3 130 0874 -003 2 196 2895 -016 1 282 3563 -013 3 328 3563 -003 2 384 3560 -006 2 460 3563 -016B 2 526 3562 -057 1 862 -057 1 862 -057 1 863 -057					- 2															1		
60 0872 -074 3 126 0872 -140 3 182 2895 -014 1 258 3536 -007 3 324 3543 -001 2 390 3569 -025 2 458 3563 -010 2 522 3562 -053 1 81 0872 -075 3 127 0872 -141 3 193 2895 -015 1 299 3536 -010 23 325 3543 -003 2 391 3569 -026 2 457 3863 -011 2 523 3862 -053 1 82 0872 -077 3 128 0872 -142 3 194 2895 -016 1 280 3563 -010 23 325 3563 -003 2 391 3569 -026 2 457 3863 -014 2 523 3862 -056 1 83 0872 -077 3 129 0872 -143 3 195 2895 -017 1 281 3538 -010 23 327 3543 -003 2 392 3569 -026 2 468 3663 -0164 2 526 3562 -056 1 84 0872 -077 3 130 0874 -003 2 196 2895 -016 1 282 3569 -017 1 281 3538 -014 2 328 3563 -004 2 394 3569 -026 2 469 3563 -0164 2 526 3562 -056 1 84 0872 -077 3 130 0874 -003 2 196 2895 -016 1 282 3569 -017 1 281 3538 -004 2 394 3560 -005 2 460 3563 -0164 2 526 3562 -056 1 84 0872 -077 3 131 2823 -006 2 197 2895 -036 1 283 3567 -001 2 329 3643 -005 2 396 3560 -006 2 461 3563 -0164 2 527 3562 -056 1					- 5							2002								i	. 300	
61 0872 -075 3 127 0872 -141 3 193 2986 -016 1 259 3588 -007 3 325 3543 -003 2 391 3569 -026 2 467 3683 -011 2 523 3562 -054 1 62 0872 -077 3 128 0872 -142 3 194 2985 -016 1 290 3538 -010 273 328 3543 -003 2 392 3569 -027 2 468 3583 -014 2 524 3562 -056 1 63 0872 -077 3 129 0872 -143 3 195 2985 -017 1 281 3538 -012 273 327 3543 -003 2 393 3569 -028 2 469 3663 -0164 2 525 3562 -056 1 64 0872 -078 3 130 0874 -003 2 196 2985 -016 1 262 3636 -013 3 328 3643 -003 2 394 3560 -005 2 460 3663 -0164 2 526 3562 -056 1 65 0872 -079 3 131 2823 -006 2 197 2895 -0365 1 263 3567 -001 2 329 3613 -005 2 396 3560 -006 2 461 3563 -0164 2 567 3562 -056 1	7.7				700															1		
62 0872 -076 3 128 0872 -142 3 194 2995 -016 1 280 3638 -010 2/3 328 3643 -003A 2 392 3669 -027 2 468 3683 -014 2 624 3682 -055 1 63 0872 -077 3 129 0872 -143 3 195 2895 -017 1 281 3638 -012 2/3 327 3643 -003B 2 393 3669 -028 2 469 3663 -016A 2 626 3682 -056 1 64 0872 -077 3 130 0874 -003 2 196 2695 -018 1 282 3638 -010 2 393 3643 -004 2 394 3660 -006 2 480 3663 -016B 2 565 3682 -056 1 665 0872 -079 3 131 2823 -006 2 197 2695 -036 1 283 3637 -001 2 329 3643 -005 2 396 3660 -006 2 481 3663 -016 2 567 3682 -058 1	25				- 5												2 52	1		1		
84 0872-078 3 130 0874-003 2 196 2895-018 1 282 3638-013 3 328 3643-004 2 394 3680-005 2 480 3663-0168 2 526 3682-057 1 65 0872-079 3 131 2623-006 2 197 2695-025 1 263 3637-001 2 329 3643-005 2 396 3660-006 2 461 3663-016 2 527 3682-058 1	62		128		3	194		260	3538 -010 2/3					3669 - 027 2	468		2 62		3682 -055	1		
65 0872-079 3 131 2623-006 2 197 2695-036 1 263 3637-001 2 329 3643-005 2 396 3660-006 2 461 3663-016 2 527 3682-058 1																				1		
					750							9000								1		
עט אסור בייסטר פי ומג באיירן יישנבר ו ו ו מאס בייסטר בייסט																				1		
	•	SU12 -UOU 3	1 az	2041 TULED	-1	130	2050 TOOU	2011	0.01 W Z	900	WHO TOUG	_	990	~~~~ Z	*****	W00-011	_ 52	•	WO - 1001			

11. ASSESSMENT ROLL

The following pages contain the proposed 2020/21 assessment roll for the District.



400			Frontage	Lot	Building	Lot	Building	Frontage	Land Use	Zone		Assessment
APN 0871 -004	Zone 3	Land Use Type Non-Residential Property	Feet 30.98	Area	Area 650	Factor 0.85	Factor 0.13	Factor 2.14	Factor 3.00	Factor 1.00	Special Benefit Points 9.39	2020/21 \$608.22
0871 -004	3	Non-Residential Property	36.12	2,474 3,293	12,600	1.14	2.61	2.14	3.00	1.00	18.73	1.213.41
0871 -006	3	Non-Residential Property	26.90	2,587	3,150	0.89	0.65	1.86	3.00	1.00	10.22	661.71
0871 -007	3	Non-Residential Property	25.00	2,650	6,685	0.91	1.39	1.73	3.00	1.00	12.08	782.75
0871 -008	3	Residential Property (5+ Units)	133.73	2,905	8,000	1.00	1.66	9.25	2.00	1.00	23.81	1,542.64
0871 -014	3	Non-Profit Property	338.18	10,868	37,758	3.75	7.82	23.39	1.00	1.00	34.96	2,264.46
0871 -016	3	Non-Residential Property	292.64	23,078	140,380	7.96	29.09	20.24	3.00	1.00	171.85	11,132.07
0872 -001	3	Non-Residential Property	242.25	6,155	43,415	2.12	9.00	16.75	3.00	1.00	83.61	5,416.16
0872 -002	3	Non-Residential Property	181.15	10,415	14,030	3.59	2.91	12.53	3.00	1.00	57.08	3,697.24
0872 -004	3	Non-Residential Property	50.00	3,807	2,364	1.31	0.49	3.46	3.00	1.00	15.78	1,022.24
0872 -025	3	Non-Residential Property	7.02	398 284	1,874	0.14	0.39	0.49	3.00	1.00	3.03	196.50 140.09
0872 -026 0872 -027	3	Non-Residential Property Non-Residential Property	5.00 8.04	456	1,336 2,147	0.10 0.16	0.28 0.44	0.35 0.56	3.00	1.00	2.16 3.48	225.13
0872 -027	3	Non-Residential Property	1.46	83	389	0.16	0.44	0.10	3.00	1.00	0.63	40.79
0872 -028	3	Residential Property (1-4 Units)	3.31	188	884	0.03	0.08	0.23	1.50	1.00	0.72	46.35
0872 -030	3	Residential Property (1-4 Units)	4.59	260	1,225	0.09	0.25	0.32	1.50	1.00	0.99	64.22
0872 -031	3	Residential Property (1-4 Units)	2.91	165	778	0.06	0.16	0.20	1.50	1.00	0.63	40.79
0872 -032	3	Residential Property (1-4 Units)	3.31	188	884	0.06	0.18	0.23	1.50	1.00	0.72	46.35
0872 -033	3	Residential Property (1-4 Units)	2.44	139	652	0.05	0.14	0.17	1.50	1.00	0.53	34.18
0872 -034	3	Residential Property (1-4 Units)	2.40	136	640	0.05	0.13	0.17	1.50	1.00	0.52	33.55
0872 -035	3	Residential Property (1-4 Units)	2.41	137	643	0.05	0.13	0.17	1.50	1.00	0.52	33.71
0872 -036	3	Residential Property (1-4 Units)	2.46	140	657	0.05	0.14	0.17	1.50	1.00	0.53	34.45
0872 -037	3	Residential Property (1-4 Units)	2.72	154	725	0.05	0.15	0.19	1.50	1.00	0.59	38.01
0872 -038	3	Residential Property (1-4 Units)	2.70	153	721	0.05	0.15	0.19	1.50	1.00	0.58	37.80
0872 -039	3	Residential Property (1-4 Units)	2.39	136	639	0.05	0.13	0.17	1.50	1.00	0.52	33.50
0872 -040 0872 -041	3	Residential Property (1-4 Units)	3.13 3.28	178 186	836 876	0.06 0.06	0.17 0.18	0.22	1.50 1.50	1.00	0.68 0.71	43.83 45.93
0872 -041	3	Residential Property (1-4 Units) Residential Property (1-4 Units)	2.40	136	642	0.05	0.18	0.23	1.50	1.00	0.71	33.66
0872 -042	3	Residential Property (1-4 Units)	1.70	96	453	0.03	0.13	0.12	1.50	1.00	0.32	23.75
0872 -044	3	Residential Property (1-4 Units)	4.11	233	1,098	0.03	0.23	0.28	1.50	1.00	0.89	57.57
0872 -045	3	Residential Property (1-4 Units)	3.31	188	884	0.06	0.18	0.23	1.50	1.00	0.72	46.35
0872 -046	3	Residential Property (1-4 Units)	4.58	260	1,223	0.09	0.25	0.32	1.50	1.00	0.99	64.12
0872 -047	3	Residential Property (1-4 Units)	2.62	149	700	0.05	0.15	0.18	1.50	1.00	0.57	36.70
0872 -048	3	Residential Property (1-4 Units)	2.37	135	633	0.05	0.13	0.16	1.50	1.00	0.51	33.19
0872 -049	3	Residential Property (1-4 Units)	2.44	139	652	0.05	0.14	0.17	1.50	1.00	0.53	34.18
0872 -050	3	Residential Property (1-4 Units)	2.40	136	640	0.05	0.13	0.17	1.50	1.00	0.52	33.55
0872 -051	3	Residential Property (1-4 Units)	2.41	137	643	0.05	0.13	0.17	1.50	1.00	0.52	33.71
0872 -052	3	Residential Property (1-4 Units)	2.46	140	657	0.05	0.14	0.17	1.50	1.00	0.53	34.45
0872 -053 0872 -054	3	Residential Property (1-4 Units) Residential Property (1-4 Units)	2.72	154 153	725 721	0.05	0.15 0.15	0.19 0.19	1.50 1.50	1.00	0.59 0.58	38.01 37.80
0872 -054	3	Residential Property (1-4 Units)	2.70	136	639	0.05	0.13	0.19	1.50	1.00	0.52	33.50
0872 -056	3	Residential Property (1-4 Units)	3.13	178	836	0.05	0.13	0.22	1.50	1.00	0.68	43.83
0872 -057	3	Residential Property (1-4 Units)	3.28	186	876	0.06	0.18	0.23	1.50	1.00	0.71	45.93
0872 -058	3	Residential Property (1-4 Units)	2.40	136	642	0.05	0.13	0.17	1.50	1.00	0.52	33.66
0872 -059	3	Residential Property (1-4 Units)	1.70	96	453	0.03	0.09	0.12	1.50	1.00	0.37	23.75
0872 -060	3	Residential Property (1-4 Units)	3.30	187	881	0.06	0.18	0.23	1.50	1.00	0.71	46.19
0872 -061	3	Residential Property (1-4 Units)	2.96	168	789	0.06	0.16	0.20	1.50	1.00	0.64	41.37
0872 -062	3	Residential Property (1-4 Units)	2.27	129	605	0.04	0.13	0.16	1.50	1.00	0.49	31.72
0872 -063	3	Residential Property (1-4 Units)	2.25	128	600	0.04	0.12	0.16	1.50	1.00	0.49	31.46
0872 -064	3	Residential Property (1-4 Units)	3.31	188	884	0.06	0.18	0.23	1.50	1.00	0.72	46.35
0872 -065	3	Residential Property (1-4 Units)	3.82	217	1,019	0.07	0.21	0.26	1.50	1.00	0.82	53.42
0872 -066 0872 -067	3	Residential Property (1-4 Units)	2.91 2.37	165 135	778 634	0.06 0.05	0.16 0.13	0.20	1.50 1.50	1.00	0.63 0.51	40.79 33.24
0872 -067	3	Residential Property (1-4 Units) Residential Property (1-4 Units)	2.37	135	652	0.05	0.13	0.16 0.17	1.50	1.00	0.51	33.24 34.18
0872 -069	3	Residential Property (1-4 Units)	2.44	136	640	0.05	0.14	0.17	1.50	1.00	0.52	33.55
0872 -003	3	Residential Property (1-4 Units)	2.40	136	641	0.05	0.13	0.17	1.50	1.00	0.52	33.61
0872 -071	3	Residential Property (1-4 Units)	2.46	140	657	0.05	0.14	0.17	1.50	1.00	0.53	34.45
0872 -072	3	Residential Property (1-4 Units)	2.87	163	766	0.06	0.16	0.20	1.50	1.00	0.62	40.16
0872 -073	3	Residential Property (1-4 Units)	3.45	196	920	0.07	0.19	0.24	1.50	1.00	0.74	48.23
0872 -074	3	Residential Property (1-4 Units)	4.13	234	1,102	0.08	0.23	0.29	1.50	1.00	0.89	57.78
0872 -075	3	Residential Property (1-4 Units)	3.61	205	963	0.07	0.20	0.25	1.50	1.00	0.78	50.49
0872 -076	3	Residential Property (1-4 Units)	2.31	131	616	0.05	0.13	0.16	1.50	1.00	0.50	32.30
0872 -077	3	Residential Property (1-4 Units)	3.30	187	881	0.06	0.18	0.23	1.50	1.00	0.71	46.19

400	•	1-40-5-c	Frontage	Lot	Building	Lot	Building	Frontage	Land Use	Zone	Constitution of the Polish	Assessment
APN 0872 -078	Zone 3	Land Use Type Residential Property (1-4 Units)	Feet 2.94	Area 167	Area 786	Factor 0.06	Factor 0.16	Factor 0.20	Factor 1.50	Factor 1.00	Special Benefit Points 0.64	2020/21 41.21
0872 -078		Residential Property (1-4 Units)	2.27	129	605	0.04	0.18	0.20	1.50	1.00	0.49	31.72
0872 -080		Residential Property (1-4 Units)	2.25	128	600	0.04	0.12	0.16	1.50	1.00	0.49	31.46
0872 -081	3	Residential Property (1-4 Units)	2.04	116	544	0.04	0.11	0.14	1.50	1.00	0.44	28.52
0872 -082	3	Residential Property (1-4 Units)	3.84	218	1,025	0.08	0.21	0.27	1.50	1.00	0.83	53.74
0872 -083	3	Residential Property (1-4 Units)	2.95	168	788	0.06	0.16	0.20	1.50	1.00	0.64	41.31
0872 -084	3	Residential Property (1-4 Units)	2.38	135	636	0.05	0.13	0.16	1.50	1.00	0.51	33.34
0872 -085	3	Residential Property (1-4 Units)	2.44	139	652	0.05	0.14	0.17	1.50	1.00	0.53	34.18
0872 -086	3	Residential Property (1-4 Units)	3.31	188	884	0.06	0.18	0.23	1.50	1.00	0.72	46.35
0872 -087		Residential Property (1-4 Units)	2.41	137	643	0.05	0.13	0.17	1.50	1.00	0.52	33.71
0872 -088 0872 -089	3	Residential Property (1-4 Units) Residential Property (1-4 Units)	2.46 2.88	140 163	658 768	0.05 0.06	0.14 0.16	0.17 0.20	1.50 1.50	1.00	0.53 0.62	34.50 40.26
0872 -089	3	Residential Property (1-4 Units)	3.46	196	924	0.00	0.10	0.24	1.50	1.00	0.62	48.44
0872 -090	3	Residential Property (1-4 Units)	4.14	235	1,105	0.07	0.19	0.24	1.50	1.00	0.73	57.93
0872 -092	3	Residential Property (1-4 Units)	3.61	205	963	0.07	0.20	0.25	1.50	1.00	0.78	50.49
0872 -093		Residential Property (1-4 Units)	2.31	131	616	0.05	0.13	0.16	1.50	1.00	0.50	32.30
0872 -094	3	Residential Property (1-4 Units)	3.30	187	881	0.06	0.18	0.23	1.50	1.00	0.71	46.19
0872 -095	3	Residential Property (1-4 Units)	2.95	167	787	0.06	0.16	0.20	1.50	1.00	0.64	41.26
0872 -096	3	Residential Property (1-4 Units)	2.27	129	606	0.04	0.13	0.16	1.50	1.00	0.49	31.77
0872 -097	3	Residential Property (1-4 Units)	2.25	128	600	0.04	0.12	0.16	1.50	1.00	0.49	31.46
0872 -098	3	Residential Property (1-4 Units)	2.04	116	544	0.04	0.11	0.14	1.50	1.00	0.44	28.52
0872 -099	3	Residential Property (1-4 Units)	4.31	244	1,150	0.08	0.24	0.30	1.50	1.00	0.93	60.29
0872 -100		Residential Property (1-4 Units)	2.66	151	710	0.05	0.15	0.18	1.50	1.00	0.57	37.22
0872 -101	3	Residential Property (1-4 Units)	3.59	204	958	0.07	0.20	0.25	1.50	1.00	0.78	50.23
0872 -102	3	Residential Property (1-4 Units)	3.63	206	969	0.07	0.20	0.25	1.50	1.00	0.78	50.80
0872 -103 0872 -104	3	Residential Property (1-4 Units)	3.71 3.87	210 220	990 1,034	0.07	0.21 0.21	0.26 0.27	1.50 1.50	1.00	0.80 0.84	51.90 54.21
0872 -104	3	Residential Property (1-4 Units) Residential Property (1-4 Units)	3.87	209	982	0.08	0.21	0.27	1.50	1.00	0.84	54.21
0872 -103		Residential Property (1-4 Units)	4.15	235	1,107	0.07	0.20	0.29	1.50	1.00	0.79	58.04
0872 -107		Residential Property (1-4 Units)	3.61	205	963	0.07	0.20	0.25	1.50	1.00	0.78	50.49
0872 -108	3	Residential Property (1-4 Units)	2.31	131	616	0.05	0.13	0.16	1.50	1.00	0.50	32.30
0872 -109	3	Residential Property (1-4 Units)	3.30	187	881	0.06	0.18	0.23	1.50	1.00	0.71	46.19
0872 -110	3	Residential Property (1-4 Units)	3.31	188	884	0.06	0.18	0.23	1.50	1.00	0.72	46.35
0872 -111	3	Residential Property (1-4 Units)	2.27	129	606	0.04	0.13	0.16	1.50	1.00	0.49	31.77
0872 -112	3	Residential Property (1-4 Units)	2.25	128	600	0.04	0.12	0.16	1.50	1.00	0.49	31.46
0872 -113		Residential Property (1-4 Units)	3.31	188	884	0.06	0.18	0.23	1.50	1.00	0.72	46.35
0872 -114		Residential Property (1-4 Units)	4.32	245	1,152	0.08	0.24	0.30	1.50	1.00	0.93	60.40
0872 -115		Residential Property (1-4 Units)	2.97	169	793	0.06	0.16	0.21	1.50	1.00	0.64	41.58
0872 -116		Residential Property (1-4 Units)	3.60	205 188	962 884	0.07	0.20	0.25 0.23	1.50 1.50	1.00	0.78	50.44 46.35
0872 -117 0872 -118	3	Residential Property (1-4 Units) Residential Property (1-4 Units)	3.31 3.31	188	884 884	0.06	0.18 0.18	0.23	1.50	1.00	0.72 0.72	46.35
0872 -118	3	Residential Property (1-4 Units)	3.31	188	884	0.06	0.18	0.23	1.50	1.00	0.72	46.35
0872 -119	3	Residential Property (1-4 Units)	3.68	209	982	0.07	0.18	0.25	1.50	1.00	0.72	51.48
0872 -121	3	Residential Property (1-4 Units)	4.15	235	1,107	0.08	0.23	0.29	1.50	1.00	0.90	58.04
0872 -122	3	Residential Property (1-4 Units)	3.61	205	963	0.07	0.20	0.25	1.50	1.00	0.78	50.49
0872 -123	3	Residential Property (1-4 Units)	3.31	188	884	0.06	0.18	0.23	1.50	1.00	0.72	46.35
0872 -124	3	Residential Property (1-4 Units)	3.31	188	884	0.06	0.18	0.23	1.50	1.00	0.72	46.35
0872 -125	3	Residential Property (1-4 Units)	3.31	188	884	0.06	0.18	0.23	1.50	1.00	0.72	46.35
0872 -126	3	Residential Property (1-4 Units)	3.31	188	884	0.06	0.18	0.23	1.50	1.00	0.72	46.35
0872 -127		Residential Property (1-4 Units)	3.31	188	884	0.06	0.18	0.23	1.50	1.00	0.72	46.35
0872 -128		Residential Property (1-4 Units)	3.31	188	884	0.06	0.18	0.23	1.50	1.00	0.72	46.35
0872 -129		Residential Property (1-4 Units)	3.31	188	884	0.06	0.18	0.23	1.50	1.00	0.72	46.35
0872 -130	3	Residential Property (1-4 Units)	3.31	188	884 884	0.06	0.18	0.23	1.50	1.00	0.72	46.35
0872 -131 0872 -132	3	Residential Property (1-4 Units) Residential Property (1-4 Units)	3.31 3.31	188 188	884 884	0.06	0.18 0.18	0.23 0.23	1.50 1.50	1.00	0.72 0.72	46.35 46.35
0872 -132	3	Residential Property (1-4 Units)	3.31	188	884 884	0.06	0.18	0.23	1.50	1.00	0.72	46.35
0872 -133		Residential Property (1-4 Units)	3.31	188	884	0.06	0.18	0.23	1.50	1.00	0.72	46.35
0872 -134	3	Residential Property (1-4 Units)	3.31	188	884	0.06	0.18	0.23	1.50	1.00	0.72	46.35
0872 -136	3	Residential Property (1-4 Units)	3.31	188	884	0.06	0.18	0.23	1.50	1.00	0.72	46.35
0872 -137	3	Residential Property (1-4 Units)	3.31	188	884	0.06	0.18	0.23	1.50	1.00	0.72	46.35
0872 -138	3	Residential Property (1-4 Units)	3.31	188	884	0.06	0.18	0.23	1.50	1.00	0.72	46.35
0872 -139	3	Residential Property (1-4 Units)	3.31	188	884	0.06	0.18	0.23	1.50	1.00	0.72	46.35
0872 -140	3	Residential Property (1-4 Units)	3.66	208	977	0.07	0.20	0.25	1.50	1.00	0.79	51.22

APN	Zone	Lead the Toron	Frontage Feet	Lot Area	Building Area	Lot Factor	Building Factor	Frontage Factor	Land Use Factor	Zone Factor	Special Benefit Points	Assessment 2020/21
0872 -141	Zone 3	Land Use Type Residential Property (1-4 Units)	3.31	Area 188	Area 884	0.06	0.18	0.23	1.50	1.00	0.72	46.35
0872 -141	3	Residential Property (1-4 Units)	3.31	188	884	0.06	0.18	0.23	1.50	1.00	0.72	46.35
0872 -143	3	Residential Property (1-4 Units)	3.80	216	1,015	0.07	0.21	0.26	1.50	1.00	0.82	53.21
0874 -003	2	Residential Property (5+ Units)	235.56	21,296	61,414	7.34	12.73	16.29	2.00	1.50	109.08	7,065.82
2623 -006	2	Non-Residential Property	164.28	9,748	1,920	3.36	0.40	11.36	3.00	1.50	68.04	4,407.35
2647 -002B	1	Non-Residential Property	42.00	3,149.00	2,940	1.09	0.61	2.90	3.00	2.25	31.05	2,011.13
2647 -003	1	Non-Residential Property	25.00	2,495.00	7,000	0.86	1.45	1.73	3.00	2.25	27.27	1,766.35
2647 -004 2647 -005	1	Non-Residential Property	25.00 25.00	2,495.00 2,495.00	3,500 5,264	0.86 0.86	0.73 1.09	1.73 1.73	3.00	2.25 2.25	22.37 24.84	1,449.24 1,609.06
2647 -005	1	Non-Residential Property Non-Residential Property	30.00	3,000.00	6,000	1.03	1.09	2.07	3.00	2.25	24.84	1,609.06
2647 -000	1	Non-Residential Property	25.00	3,123.00	5,750	1.03	1.19	1.73	3.00	2.25	26.98	1,747.79
2647 -008	1	Non-Residential Property	25.00	3,123.00	5,450	1.08	1.13	1.73	3.00	2.25	26.56	1,720.61
2647 -009	1	Non-Residential Property	24.49	3,057.00	4,776	1.05	0.99	1.69	3.00	2.25	25.23	1,634.17
2647 -010	1	Non-Residential Property	24.84	3,101.00	5,441	1.07	1.13	1.72	3.00	2.25	26.43	1,711.76
2647 -011	1	Non-Residential Property	24.67	3,079.00	5,826	1.06	1.21	1.71	3.00	2.25	26.83	1,737.98
2647 -012	1	Non-Residential Property	45.00	5,623.00	11,506	1.94	2.38	3.11	3.00	2.25	50.19	3,251.01
2647 -014	1	Non-Residential Property	25.00	1,873.00	3,064	0.65	0.63	1.73	3.00	2.25	20.32	1,315.94
2647 -015	1	Non-Residential Property	25.00	1,875.00	4,050	0.65	0.84	1.73	3.00	2.25	21.70	1,405.58
2647 -016	1	Non-Residential Property	150.00	5,623.00	7,500	1.94	1.55	10.37	3.00	2.25	93.60	6,062.81
2647 -017	1	Non-Residential Property	37.00	4,621.00	-	1.59	-	2.56	3.00	2.25	28.03	1,815.53
2647 -033 2647 -034	1	Non-Residential Property	192.00 37.00	9,152.00 3,846.00	17,423	3.16 1.33	3.61	13.28	3.00	2.25 2.25	135.29 26.22	8,763.93 1,698.67
2647 -034	1	Non-Residential Property Non-Residential Property	139.78	4,206.00	4,782	1.33	0.99	2.56 9.67	3.00	2.25	81.73	5,293.93
2647 -035	1	Residential Property (1-4 Units)	12.86	1,303	1,288	0.45	0.33	0.89	1.50	2.25	5.42	350.94
2647 -037	1	Residential Property (1-4 Units)	12.52	1,268	1,254	0.44	0.26	0.87	1.50	2.25	5.27	341.68
2647 -038	1	Residential Property (1-4 Units)	12.02	1,218	1,204	0.42	0.25	0.83	1.50	2.25	5.06	328.06
2647 -039	1	Residential Property (1-4 Units)	6.79	688	680	0.24	0.14	0.47	1.50	2.25	2.86	185.28
2647 -040	1	Residential Property (1-4 Units)	6.79	688	680	0.24	0.14	0.47	1.50	2.25	2.86	185.28
2647 -041	1	Residential Property (1-4 Units)	8.56	867	857	0.30	0.18	0.59	1.50	2.25	3.60	233.51
2647 -042	1	Residential Property (1-4 Units)	8.76	888	878	0.31	0.18	0.61	1.50	2.25	3.69	239.23
2647 -043	1	Residential Property (1-4 Units)	8.76	888	878	0.31	0.18	0.61	1.50	2.25	3.69	239.23
2647 -044	1	Residential Property (1-4 Units)	11.05	1,120	1,107	0.39	0.23	0.76	1.50	2.25	4.66	301.63
2647 -045	1	Residential Property (1-4 Units)	11.05	1,120	1,107	0.39	0.23	0.76	1.50	2.25	4.66	301.63
2647 -046	1	Residential Property (1-4 Units)	7.97	807	798	0.28	0.17	0.55	1.50	2.25	3.36	217.43
2647 -047 2647 -048	1	Residential Property (1-4 Units) Non-Residential Property	7.76 81.75	786 617.00	777	0.27 0.21	0.16	0.54 5.65	1.50 3.00	2.25 2.25	3.27 39.59	211.71 2,564.82
2648 -016	1	Residential Property (1-4 Units)	25.00	1,873	2,650	0.21	0.55	1.73	1.50	2.25	9.87	639.22
2648 -017	1	Residential Property (1-4 Units)	25.00	1,873	5,219	0.65	1.08	1.73	1.50	2.25	11.66	755.60
2648 -018	1	Residential Property (1-4 Units)	25.00	1,875	2,650	0.65	0.55	1.73	1.50	2.25	9.87	639.37
2648 -019	1	Non-Residential Property	25.00	1,875.00	2,460	0.65	0.51	1.73	3.00	2.25	19.47	1,261.52
2648 -020	1	Non-Residential Property	25.00	1,873.00	1,394	0.65	0.29	1.73	3.00	2.25	17.98	1,164.63
2648 -022A	1	Non-Residential Property	25.00	1,873.00	4,550	0.65	0.94	1.73	3.00	2.25	22.39	1,450.58
2648 -043	1	Non-Residential Property	50.00	3,750.00	3,574	1.29	0.74	3.46	3.00	2.25	37.07	2,401.08
2648 -052	1	Non-Residential Property	125.00	3,750.00	8,035	1.29	1.67	8.64	3.00	2.25	78.31	5,072.96
2694 -001	1	Non-Residential Property	200.00	9,374.00	2,764	3.23	0.57	13.83	3.00	2.25	119.04	7,711.12
2694 -002	1	Non-Residential Property	918.00	83,500.00	20,050	28.80	4.15	63.48	3.00	2.25	650.92 22.03	42,164.21
2694 -035 2694 -036	1	Non-Residential Property Non-Residential Property	25.00 25.00	1,875.00 1,873.00	4,284 1,957	0.65 0.65	0.89 0.41	1.73 1.73	3.00	2.25 2.25	18.77	1,426.78 1,215.64
2694 -037	1	Non-Residential Property	25.00	1,875.00	2,450	0.65	0.41	1.73	3.00	2.25	19.46	1,213.64
2694 -038	1	Residential Property (1-4 Units)	25.00	1,875	1,770	0.65	0.37	1.73	1.50	2.25	9.25	599.50
2694 -039	1	Non-Residential Property	25.00	2,500.00	2,130	0.86	0.44	1.73	3.00	2.25	20.47	1,325.86
2695 -001	1	Non-Residential Property	150.00	5,623.00	10,576	1.94	2.19	10.37	3.00	2.25	97.90	6,341.52
2695 -002	1	Non-Residential Property	50.00	6,250.00	10,423	2.16	2.16	3.46	3.00	2.25	52.47	3,398.61
2695 -003	1	Non-Residential Property	24.00	3,001.00	3,594	1.03	0.74	1.66	3.00	2.25	23.22	1,503.82
2695 -004	1	Non-Residential Property	24.67	3,084.00	2,972	1.06	0.62	1.71	3.00	2.25	22.85	1,480.14
2695 -005	1	Non-Residential Property	24.67	3,084.00	4,588	1.06	0.95	1.71	3.00	2.25	25.11	1,626.56
2695 -006	1	Non-Residential Property	24.67	3,084.00	8,011	1.06	1.66	1.71	3.00	2.25	29.90	1,936.70
2695 -007	1	Non-Residential Property	25.00	3,125.00	4,484	1.08	0.93	1.73	3.00	2.25	25.22	1,633.39
2695 -008 2695 -009	1	Non-Residential Property	24.33 24.67	3,040.00 3,084.00	5,628 2,466	1.05 1.06	1.17 0.51	1.68 1.71	3.00	2.25	26.31 22.14	1,704.06 1,434.30
2695 -010	1	Non-Residential Property Non-Residential Property	37.00	4,626.00	9,198	1.60	1.91	2.56	3.00	2.25	40.90	2,649.67
2695 -011	1	Non-Residential Property	37.00	4,626.00	2,145	1.60	0.44	2.56	3.00	2.25	31.04	2,010.63
2695 -012	1	Non-Residential Property	25.00	3,123.00	2,800	1.08	0.58	1.73	3.00	2.25	22.86	1,480.51
2000 012			25.00	3,123.00	2,000	1.00	0.36	1.73	3.00	2.23	22.30	1,700.31

			Frontage	Lot	Building	Lot	Building	Frontage	Land Use	Zone		Assessment
APN	Zone	Land Use Type	Feet	Area	Area	Factor	Factor	Factor	Factor	Factor	Special Benefit Points	2020/21
2695 -013	1	Non-Residential Property	24.50	3,062.00	3,834	1.06	0.79	1.69	3.00	2.25	23.93	1,549.88
2695 -013A 2695 -014	1	Non-Residential Property	24.50 22.46	3,062.00 1,812.00	3,834 2,484	1.06	0.79	1.69 1.55	3.00 3.00	2.25	23.93 18.18	1,549.88 1,177.33
2695 -014	1	Non-Residential Property Residential Property (1-4 Units)	22.46	1,812.00	1,920	0.62	0.51	1.55	1.50	2.25	18.18 8.69	563.12
2695 -016	1	Non-Residential Property	110.58	2,421.00	6,540	0.83	1.36	7.65	3.00	2.25	66.40	4,301.19
2695 -017	1	Residential Property (1-4 Units)	22.25	1,668	1,848	0.58	0.38	1.54	1.50	2.25	8.43	545.85
2695 -018	1	Residential Property (1-4 Units)	22.25	1,668	1,892	0.58	0.39	1.54	1.50	2.25	8.46	547.85
2695 -035	1	Non-Residential Property	25.00	1,873.00	2,750	0.65	0.57	1.73	3.00	2.25	19.88	1,287.49
2695 -036	1	Non-Residential Property	50.00	3,750.00	6,732	1.29	1.39	3.46	3.00	2.25	41.48	2,687.21
2695 -041	1	Non-Residential Property	125.00	3,750.00	9,750	1.29	2.02	8.64	3.00	2.25	80.71	5,228.35
2695 -042	1	Non-Residential Property	50.00	3,750.00	3,750	1.29	0.78	3.46	3.00	2.25	37.31	2,417.03
2696 -001	1	Non-Residential Property	147.00	4,277.00	8,554	1.48	1.77	10.17	3.00	2.25	90.54	5,864.64
3501 -001	3	Non-Residential Property	289.33	8,960	19,567	3.09	4.05	20.01	3.00	1.00	81.46	5,276.53
3501 -003	3	Non-Residential Property	140.00	4,499	1,200	1.55	0.25	9.68	3.00	1.00	34.44	2,231.18
3501 -004	3	Non-Residential Property	25.00	2,247	3,632	0.77	0.75	1.73	3.00	1.00	9.77	632.80
3501 -006	3	Non-Profit Property	150.00	7,957	11,802	2.74	2.45	10.37	1.00	1.00	15.56	1,008.08
3501 -007	3	Non-Profit Property	212.60	3,904	-	1.35	-	14.70	1.00	1.00	16.05	1,039.55
3501 -008	3	Non-Residential Property	88.00	6,743	4,427	2.33	0.92	6.09	3.00	1.00	27.98	1,812.73
3501 -009	3	Non-Residential Property	25.00	3,652	- 4 264	1.26	- 0.20	1.73	3.00	1.00	8.96	580.70
3501 -011 3501 -012	3	Non-Residential Property	8.90	619 388	1,364 854	0.21 0.13	0.28 0.18	0.62	3.00 1.50	1.00	3.33 1.04	215.97 67.61
3501 -012	3	Residential Property (1-4 Units) Residential Property (1-4 Units)	5.57 5.77	401	884	0.13	0.18	0.39	1.50	1.00	1.04	69.99
3501 -013	3	Residential Property (1-4 Units)	5.77	401	884	0.14	0.18	0.40	1.50	1.00	1.08	69.99
3502 -040	3	Non-Residential Property	86.79	3,920	7,450	1.35	1.54	6.00	3.00	1.00	26.69	1,729.04
3502 -041	3	Non-Residential Property	25.00	2,225	1,644	0.77	0.34	1.73	3.00	1.00	8.51	551.27
3502 -042	3	Non-Residential Property	25.00	2,757	3,411	0.95	0.71	1.73	3.00	1.00	10.16	658.08
3502 -043	3	Non-Residential Property	42.88	3,145	6,503	1.08	1.35	2.96	3.00	1.00	16.19	1,048.80
3502 -044	3	Non-Residential Property	76.67	2,744	8,100	0.95	1.68	5.30	3.00	1.00	23.78	1,540.34
3502 -062	3	Residential Property (1-4 Units)	29.00	2,320	2,780	0.80	0.58	2.01	1.50	1.00	5.07	328.57
3502 -063	3	Residential Property (5+ Units)	29.00	2,317	5,541	0.80	1.15	2.01	2.00	1.00	7.91	512.08
3502 -064	3	Non-Residential Property	25.00	1,999	2,600	0.69	0.54	1.73	3.00	1.00	8.87	574.62
3502 -065	3	Residential Property (1-4 Units)	25.00	1,999	2,700	0.69	0.56	1.73	1.50	1.00	4.47	289.32
3502 -066	3	Residential Property (5+ Units)	25.00	2,000	5,755	0.69	1.19	1.73	2.00	1.00	7.22	467.82
3502 -067	3	Non-Residential Property	27.00	1,999	4,786	0.69	0.99	1.87	3.00	1.00	10.64	689.53
3502 -068	3	Non-Residential Property	92.25	4,408	3,840	1.52	0.80	6.38	3.00	1.00	26.09	1,689.72
3502 -070	3	Non-Residential Property	131.46	8,698	14,283	3.00	2.96	9.09	3.00	1.00	45.15	2,924.64
3502 -114	3	Non-Residential Property	125.59	2,385	5,780	0.82	1.20	8.68	3.00	1.00	32.12	2,080.33
3502 -115	3	Residential Property (1-4 Units)	18.84	358	867	0.12	0.18	1.30	1.50	1.00	2.41	156.02
3502 -116	3	Residential Property (1-4 Units)	19.12	363	880 780	0.13	0.18	1.32	1.50 1.50	1.00	2.44	158.36 140.37
3502 -117 3534 -057	3	Residential Property (1-4 Units) Non-Residential Property	16.95 199.00	322 15,934	10,500	0.11 5.50	0.16 2.18	1.17 13.76	3.00	1.00	64.30	4,164.89
3534 -057	3	Non-Residential Property	120.03	9,865	15,406	3.40	3.19	8.30	3.00	1.00	44.68	2,894.51
3535 -008	3	Non-Residential Property	25.00	2,495	2,550	0.86	0.53	1.73	3.00	1.00	9.35	605.85
3535 -012	3	Non-Residential Property	54.29	2,870	3,850	0.99	0.80	3.75	3.00	1.00	16.63	1,076.96
3535 -013	3	Residential Property (5+ Units)	285.28	7,252	23,260	2.50	4.82	19.73	2.00	1.00	54.10	3,504.21
3535 -014	3	Residential Property (1-4 Units)	44.66	2,232	2,394	0.77	0.50	3.09	1.50	1.00	6.53	423.04
3535 -015	3	Non-Residential Property	50.00	5,000	7,040	1.72	1.46	3.46	3.00	1.00	19.92	1,290.49
3535 -016	3	Non-Residential Property	30.71	2,116	5,000	0.73	1.04	2.12	3.00	1.00	11.67	755.87
3535 -017	3	Residential Property (1-4 Units)	6.13	422	998	0.15	0.21	0.42	1.50	1.00	1.16	75.44
3535 -018	3	Residential Property (1-4 Units)	7.28	502	1,185	0.17	0.25	0.50	1.50	1.00	1.38	89.57
3535 -019	3	Residential Property (1-4 Units)	6.15	424	1,001	0.15	0.21	0.43	1.50	1.00	1.17	75.66
3535 -020	3	Residential Property (1-4 Units)	6.97	480	1,134	0.17	0.23	0.48	1.50	1.00	1.32	85.72
3535 -021	3	Residential Property (1-4 Units)	6.41	441	1,043	0.15	0.22	0.44	1.50	1.00	1.22	78.84
3535 -022	3	Residential Property (1-4 Units)	7.39	509	1,203	0.18	0.25	0.51	1.50	1.00	1.40	90.93
3535 -023	3	Residential Property (1-4 Units)	6.41	441	1,043	0.15	0.22	0.44	1.50	1.00	1.22	78.84
3535 -024	3	Residential Property (1-4 Units)	7.39	509	1,203	0.18	0.25	0.51	1.50	1.00	1.40	90.93
3535 -025	3	Residential Property (1-4 Units)	6.22	429	1,013	0.15	0.21	0.43	1.50	1.00	1.18	76.57
3535 -026	3	Residential Property (1-4 Units)	7.36	507	1,199	0.18	0.25	0.51	1.50	1.00	1.40	90.63
3535 -027	3	Residential Property (1-4 Units)	5.16 5.44	356	840	0.12	0.17	0.36	1.50	1.00	0.98	63.49 66.97
3535 -028 3535 -042	3	Residential Property (1-4 Units)	288.37	375 14,925	75,989	0.13 5.15	0.18 15.75	0.38 19.94	1.50 2.00	1.00	1.03 81.67	5,290.29
3535 -042	3	Residential Property (5+ Units) Non-Residential Property	132.49	6,857	75,989 34,912	2.36	7.23	9.16	3.00	1.00	56.28	3,645.81
3535 -043	3	Non-Residential Property	90.13	4,665	23,751	1.61	4.92	6.23	3.00	1.00	38.29	2,480.29
JJJJ -044	э	Non-nesidential Froperty	30.13	4,005	25,751	1.01	4.32	0.23	5.00	1.00	30.29	2,400.29

APN	Zone	Land Use Ture	Frontage Feet	Lot Area	Building Area	Lot Factor	Building Factor	Frontage Factor	Land Use Factor	Zone Factor	Special Benefit Points	Assessment 2020/21
3535 -045	Zone 3	Land Use Type Residential Property (5+ Units)	93.48	4,838	24,632	1.67	5.10	6.46	2.00	1.00	26.47	1,714.86
3536 -001	2/3	Non-Residential Property	1,265.19	124,577	69,452	42.96	14.39	87.49	3.00	1.36	588.86	38,144.10
3536 -002	3	Non-Residential Property	87.00	3,232	-	1.11	-	6.02	3.00	1.00	21.39	1,385.72
3536 -003	3	Non-Residential Property	30.00	2,687	-	0.93	-	2.07	3.00	1.00	9.00	583.22
3536 -004	3	Non-Residential Property	25.00	2,495	-	0.86	-	1.73	3.00	1.00	7.77	503.16
3536 -005	3	Non-Residential Property	50.00	4,996	-	1.72	-	3.46	3.00	1.00	15.54	1,006.73
3536 -007	3	Non-Residential Property	75.00	7,500	-	2.59	-	5.19	3.00	1.00	23.32	1,510.50
3536 -010	2/3	Non-Residential Property	202.81	15,292	-	5.27	-	14.02	3.00	1.38	79.71	5,163.13
3536 -012	2/3	Non-Residential Property	246.24	7,762	-	2.68	-	17.03	3.00	1.26	74.38	4,818.14
3536 -013	3	Non-Residential Property	-	3,368	-	1.16	-	-	3.00	1.00	3.48	225.72
3537 -001	2	Non-Residential Property	200.00	9,997	20,000	3.45	4.14	13.83	3.00	1.50	96.40	6,244.49
3537 -005	2	Residential Property (5+ Units)	25.00	3,123	4,530	1.08	0.94	1.73	2.00	1.50	11.23	727.67
3537 -006	2	Residential Property (1-4 Units)	24.00	2,996	2,900	1.03	0.60	1.66	1.50	1.50	7.41 30.58	480.06
3537 -007 3537 -009	2	Non-Residential Property	48.00 48.00	5,998 5,998	6,792 9,345	2.07 2.07	1.41 1.94	3.32 3.32	3.00	1.50 1.50	30.58	1,980.77 2,134.98
3537 -009	2	Non-Residential Property Non-Profit Property	60.00	7,496	3,784	2.07	0.78	4.15	1.00	1.50	11.28	730.52
3537 -010	2	Non-Residential Property	50.00	6,246	4,265	2.15	0.78	3.46	3.00	1.50	29.23	1,893.38
3537 -014	2	Non-Residential Property	25.00	3,123	2,685	1.08	0.56	1.73	3.00	1.50	15.13	980.06
3537 -015	2	Non-Residential Property	25.00	3,125	5,502	1.08	1.14	1.73	3.00	1.50	17.76	1,150.42
3537 -016	2	Non-Residential Property	125.00	2,495	1,557	0.86	0.32	8.64	3.00	1.50	44.22	2,864.52
3537 -017	2	Non-Residential Property	25.00	2,500	4,092	0.86	0.85	1.73	3.00	1.50	15.48	1,002.42
3537 -018	2	Non-Residential Property	25.00	2,495	5,910	0.86	1.22	1.73	3.00	1.50	17.16	1,111.73
3537 -019	2	Non-Residential Property	25.00	2,500	5,560	0.86	1.15	1.73	3.00	1.50	16.84	1,091.09
3537 -020	2	Non-Residential Property	25.00	2,500	7,326	0.86	1.52	1.73	3.00	1.50	18.49	1,197.76
3537 -021	2	Residential Property (5+ Units)	25.00	2,500	7,168	0.86	1.49	1.73	2.00	1.50	12.23	792.15
3537 -023	2	Non-Residential Property	37.00	3,698	7,195	1.28	1.49	2.56	3.00	1.50	23.96	1,552.17
3537 -024	2	Non-Residential Property	38.00	2,648	7,944	0.91	1.65	2.63	3.00	1.50	23.34	1,512.01
3537 -085	2	Residential Property (1-4 Units)	125.00	2,500	3,475	0.86	0.72	8.64	1.50	1.50	23.01	1,490.44
3537 -086	2	Non-Residential Property	25.00	2,500	3,448	0.86	0.71	1.73	3.00	1.50	14.87	963.52
3537 -087	2	Non-Residential Property	50.00	4,996	7,695	1.72	1.59	3.46	3.00	1.50	30.49	1,974.90
3537 -088	2	Residential Property (1-4 Units)	25.00	2,500	3,960	0.86	0.82	1.73	1.50	1.50	7.68	497.22
3537 -091	2	Non-Residential Property	55.00	6,875	4,265	2.37	0.88	3.80	3.00	1.50	31.76	2,057.39
3537 -101 3537 -102	2	Non-Residential Property	6.69 3.13	669 313	1,589 742	0.23 0.11	0.33 0.15	0.46 0.22	3.00 1.50	1.50 1.50	4.60 1.07	298.15 69.61
3537 -102	2	Residential Property (1-4 Units) Residential Property (1-4 Units)	2.98	298	707	0.11	0.15	0.22	1.50	1.50	1.07	66.33
3537 -103	2	Residential Property (1-4 Units)	3.13	313	742	0.10	0.15	0.22	1.50	1.50	1.07	69.61
3537 -105	2	Residential Property (1-4 Units)	2.98	298	707	0.10	0.15	0.21	1.50	1.50	1.02	66.33
3537 -106	2	Residential Property (1-4 Units)	3.13	313	742	0.11	0.15	0.22	1.50	1.50	1.07	69.61
3537 -107	2	Residential Property (1-4 Units)	2.98	298	707	0.10	0.15	0.21	1.50	1.50	1.02	66.33
3537 -129	2	Residential Property (1-4 Units)	11.84	1,184	1,192	0.41	0.25	0.82	1.50	1.50	3.32	214.84
3537 -130	2	Residential Property (1-4 Units)	13.16	1,316	1,325	0.45	0.27	0.91	1.50	1.50	3.69	238.81
3541 -010	2	Non-Residential Property	235.00	13,650	5,508	4.71	1.14	16.25	3.00	1.50	99.45	6,441.85
3542 -004	2	Non-Residential Property	25.00	2,500	7,500	0.86	1.55	1.73	3.00	1.50	18.65	1,208.27
3542 -005	2	Non-Residential Property	25.00	2,500	4,956	0.86	1.03	1.73	3.00	1.50	16.28	1,054.61
3542 -006	2	Non-Residential Property	50.00	5,000	12,490	1.72	2.59	3.46	3.00	1.50	34.97	2,264.93
3542 -007	2	Non-Residential Property	25.00	2,500	4,725	0.86	0.98	1.73	3.00	1.50	16.07	1,040.65
3542 -008	2	Non-Residential Property	25.00	2,500	2,375	0.86	0.49	1.73	3.00	1.50	13.87	898.71
3542 -009	2	Non-Residential Property	50.00	6,303	- 4 750	2.17	-	3.46	3.00	1.50	25.34	1,641.49
3542 -011	2	Non-Residential Property	25.00 25.00	4,000	4,750	1.38	0.98	1.73	3.00	1.50	18.42	1,192.96
3542 -013 3542 -014	2	Residential Property (5+ Units)	25.00	4,265 3,994	6,719 15,976	1.47	1.39 3.31	1.73 1.73	2.00 3.00	1.50 1.50	13.78 28.88	892.35 1,870.44
3542 -014	2	Non-Residential Property	25.00	3,994	10,868	1.38	2.25	1.73	3.00	1.50	22.98	1,488.82
3542 -015	2	Non-Residential Property Non-Residential Property	25.00	2,609	2,400	0.90	0.50	1.73	3.00	1.50	14.07	911.17
3542 -010	2	Residential Property (1-4 Units)	25.00	3,123	3,400	1.08	0.70	1.73	1.50	1.50	7.90	511.62
3542 -025	2	Non-Residential Property	100.00	12,497	12,336	4.31	2.56	6.92	3.00	1.50	62.02	4,017.15
3542 -036	2	Non-Residential Property	28.77	3,179	-	1.10	-	1.99	3.00	1.50	13.89	899.52
3542 -037	2	Residential Property (5+ Units)	26.00	2,265	5,190	0.78	1.08	1.80	2.00	1.50	10.96	710.18
3542 -038	2	Residential Property (5+ Units)	30.06	1,894	4,140	0.65	0.86	2.08	2.00	1.50	10.77	697.64
3542 -038A	2	Non-Residential Property	58.83	1,472	1,366	0.51	0.28	4.07	3.00	1.50	21.87	1,416.40
3542 -040	2	Non-Residential Property	12.00	144	-	0.05	-	0.83	3.00	1.50	3.96	256.36
3542 -041	2	Non-Residential Property	288.05	10,417	61,678	3.59	12.78	19.92	3.00	1.50	163.32	10,579.08
3542 -049	2	Residential Property (1-4 Units)	11.88	1,291	1,115	0.45	0.23	0.82	1.50	1.50	3.37	218.26
3542 -050	2	Residential Property (1-4 Units)	13.12	1,426	1,232	0.49	0.26	0.91	1.50	1.50	3.72	241.16

			Frontage	Lot	Building	Lot	Building	Frontage	Land Use	Zone		Assessment
APN	Zone	Land Use Type	Feet	Area	Area	Factor	Factor	Factor	Factor	Factor	Special Benefit Points	2020/21
3542 -061	2	Non-Residential Property	403.27	18,477	107,409	6.37	22.26	27.89	3.00	1.50	254.32	16,474.12
3542 -062	2	Non-Residential Property	50.00	5,153	18,000	1.78	3.73	3.46	3.00	1.50	40.34	2,613.14
3542 -063		Residential Property (1-4 Units)	4.98	888	1,232	0.31	0.26	0.34	1.50	1.50	2.04	131.99
3542 -064	2	Residential Property (1-4 Units)	5.64	1,006	1,396	0.35	0.29	0.39	1.50	1.50	2.31	149.56
3542 -065	2	Residential Property (1-4 Units)	5.75	1,026	1,424	0.35	0.30	0.40	1.50	1.50	2.36	152.56
3542 -066		Residential Property (1-4 Units)	4.43	790	1,097	0.27	0.23	0.31	1.50	1.50	1.81	117.53
3542 -067		Residential Property (1-4 Units)	2.36	420	583	0.14	0.12	0.16	1.50	1.50	0.96	62.46
3542 -068 3543 -001		Residential Property (1-4 Units)	1.84 249.30	328 6,394	455 17,241	0.11 2.21	0.09 3.57	0.13 17.24	1.50 3.00	1.50 1.50		48.75 6,709.43
3543 -001		Non-Residential Property Non-Residential Property	82.00	5,144	3,470	1.77	0.72	5.67	3.00	1.50		2,379.61
3543 -003A		Non-Residential Property Non-Residential Property	58.00	5,144	9,600	2.00	1.99	4.01	3.00	1.50	36.00	2,379.61
3543 -003A		Non-Residential Property	37.00	3,700	7,400	1.28	1.53	2.56	3.00	1.50	24.16	1,564.75
3543 -004		Non-Residential Property	25.00	3,040	6,178	1.05	1.28	1.73	3.00	1.50	18.26	1.182.71
3543 -005		Non-Residential Property	150.00	5,000	11,135	1.72	2.31	10.37	3.00	1.50	64.82	4,198.81
3543 -006		Residential Property (1-4 Units)	25.00	2,495	2,140	0.86	0.44	1.73	1.50	1.50	6.82	442.00
3543 -007		Residential Property (5+ Units)	25.00	2,500	5,865	0.86	1.22	1.73	2.00	1.50	11.42	739.68
3543 -010	2	Non-Residential Property	125.00	12,120	24,240	4.18	5.02	8.64	3.00	1.50	80.31	5,202.22
3543 -012	2	Non-Residential Property	50.00	4,996	8,635	1.72	1.79	3.46	3.00	1.50	31.36	2,031.68
3543 -013	2	Residential Property (1-4 Units)	9.45	945	1,670	0.33	0.35	0.65	1.50	1.50	2.98	193.11
3543 -014	2	Residential Property (1-4 Units)	9.56	956	1,690	0.33	0.35	0.66	1.50	1.50	3.02	195.43
3543 -015		Residential Property (1-4 Units)	6.00	600	1,060	0.21	0.22	0.41	1.50	1.50	1.89	122.58
3543 -025		Non-Residential Property	364.98	14,979	50,461	5.17	10.46	25.24	3.00	1.50	183.88	11,910.92
3543 -026		Non-Residential Property	58.97	2,420	8,153	0.83	1.69	4.08	3.00	1.50	29.71	1,924.45
3543 -027		Non-Residential Property	22.73	933	3,142	0.32	0.65	1.57	3.00	1.50	11.45	741.64
3543 -028		Non-Residential Property	4.69	193	649	0.07	0.13	0.32	3.00	1.50	2.36	153.19
3544 -059	2	Non-Residential Property	25.00	3,123	1,901	1.08	0.39	1.73	3.00	1.50	14.40	932.70
3544 -060		Non-Residential Property	50.00	6,250	10,812	2.16	2.24	3.46	3.00	1.50		2,289.24
3544 -062 3544 -063		Non-Residential Property Non-Residential Property	25.00 25.00	3,125 3,125	2,780 4,816	1.08	0.58 1.00	1.73 1.73	3.00 3.00	1.50 1.50	15.22 17.12	986.00 1,108.98
3544 -064		Non-Residential Property Non-Residential Property	25.00	3,123	5,285	1.08	1.10	1.73	3.00	1.50	17.12	1,137.11
3544 -065		Non-Residential Property	122.96	8,432	23,184	2.91	4.80	8.50	3.00	1.50	72.97	4,726.53
3544 -067		Non-Residential Property	125.02	9,816	29,448	3.39	6.10	8.65	3.00	1.50	81.60	5,285.61
3544 -070		Non-Residential Property	25.00	2,750	4,680	0.95	0.97	1.73	3.00	1.50	16.41	1,063.07
3544 -071		Non-Residential Property	25.00	2,748	2,815	0.95	0.58	1.73	3.00	1.50	14.67	950.22
3558 -035A	2	Non-Residential Property	25.00	3,680	4,137	1.27	0.86	1.73	3.00	1.50	17.35	1,123.76
3558 -036	2	Non-Residential Property	91.55	2,512	6,495	0.87	1.35	6.33	3.00	1.50	38.44	2,490.14
3558 -137	2	Non-Residential Property	28.53	2,309	8,155	0.80	1.69	1.97	3.00	1.50	20.07	1,299.93
3558 -138	2	Residential Property (1-4 Units)	3.57	289	1,019	0.10	0.21	0.25	1.50	1.50	1.25	81.22
3558 -139	2	Residential Property (1-4 Units)	3.73	302	1,067	0.10	0.22	0.26	1.50	1.50	1.31	85.04
3558 -140	2	Residential Property (1-4 Units)	3.78	306	1,080	0.11	0.22	0.26	1.50	1.50		86.08
3558 -141		Residential Property (1-4 Units)	3.46	280	988	0.10	0.20	0.24	1.50	1.50	1.22	78.75
3558 -142		Residential Property (1-4 Units)	3.44	278	983	0.10	0.20	0.24	1.50	1.50	1.21	78.35
3558 -143		Residential Property (1-4 Units)	2.72	220	778	0.08	0.16	0.19	1.50	1.50	0.96	62.01
3558 -144	2	Residential Property (1-4 Units)	2.69	218	770	0.08	0.16	0.19	1.50	1.50	0.95	61.37
3558 -145	2	Residential Property (1-4 Units)	3.46	280	990	0.10	0.21	0.24	1.50	1.50		78.90
3558 -146		Residential Property (1-4 Units)	3.75	304	1,073	0.10	0.22	0.26 0.49	1.50 3.00	1.50	1.32	85.52
3558 -147	2	Non-Residential Property	7.09	574 466	2,027	0.20	0.42	0.49	3.00	1.50	4.99 4.05	323.11 262.06
3558 -148 3558 -149		Non-Residential Property Non-Residential Property	5.75 6.73	545	1,644 1,924	0.16 0.19	0.34	0.40	3.00	1.50		306.69
3558 -150		Non-Residential Property	7.94	642	2,268	0.13	0.40	0.55	3.00	1.50	5.58	361.53
3558 -151		Non-Residential Property	6.25	505	1,785	0.17	0.47	0.43	3.00	1.50	4.39	284.53
3558 -152		Non-Residential Property	6.44	521	1,840	0.18	0.38	0.45	3.00	1.50	4.53	293.30
3559 -001		Non-Residential Property	211.58	4,082	3,788	1.41	0.38	14.63	3.00	1.50		4,904.09
3559 -002		Non-Residential Property	248.42	21,296	54,945	7.34	11.39	17.18	3.00	1.50		10,467.09
3559 -005		Residential Property (1-4 Units)	25.00	2,495	5,325	0.86	1.10	1.73	1.50	1.50		538.20
3559 -006		Residential Property (5+ Units)	27.50	2,748	4,866	0.95	1.01	1.90	2.00	1.50	11.57	749.66
3559 -008		Non-Residential Property	155.00	5,492	7,094	1.89	1.47	10.72	3.00	1.50		4,104.97
3559 -009	2	Non-Residential Property	75.00	9,130	9,130	3.15	1.89	5.19	3.00	1.50	46.02	2,981.09
3559 -011A		Non-Residential Property	5.00	574	-	0.20	-	0.35	3.00	1.50	2.45	158.49
3559 -012	2	Non-Residential Property	25.00	1,903	1,810	0.66	0.38	1.73	3.00	1.50	12.42	804.56
3559 -012A	2	Residential Property (5+ Units)	25.25	1,698	3,240	0.59	0.67	1.75	2.00	1.50		583.58
3559 -013	2	Non-Residential Property	111.00	7,046	21,138	2.43	4.38	7.68	3.00	1.50		4,222.57
3559 -013A	2	Non-Residential Property	59.42	2,474	4,948	0.85	1.03	4.11	3.00	1.50	26.94	1,745.26

400			Frontage	Lot	Building	Lot	Building	Frontage	Land Use	Zone	Consideration of the constant	Assessment
APN 2550 014	Zone	Land Use Type	Feet	Area	Area	Factor	Factor	Factor	Factor	Factor	Special Benefit Points	2020/21
3559 -014 3559 -015	2	Non-Residential Property Non-Residential Property	231.54 15.90	4,268 1.749	8,536 2,400	1.47 0.60	1.77 0.50	16.01 1.10	3.00	1.50 1.50	86.63 9.90	5,611.90 641.21
3559 -015	2	Non-Residential Property	31.79	3,496	5,967	1.21	1.24	2.20	3.00	1.50	20.88	1,352.71
3559 -017	2	Non-Residential Property	50.00	5,497	13,326	1.90	2.76	3.46	3.00	1.50	36.52	2,365.39
3559 -018	2	Non-Residential Property	25.00	2,748	4,566	0.95	0.95	1.73	3.00	1.50	16.30	1,055.98
3559 -019	2	Non-Residential Property	27.67	3,040	4,399	1.05	0.91	1.91	3.00	1.50	17.43	1,129.01
3559 -020	2	Residential Property (1-4 Units)	9.40	740	1,450	0.26	0.30	0.65	1.50	1.50	2.71	175.77
3559 -021	2	Residential Property (1-4 Units)	10.19	803	1,572	0.28	0.33	0.70	1.50	1.50	2.94	190.56
3559 -022	2	Residential Property (1-4 Units)	9.40	740	1,450	0.26	0.30	0.65	1.50	1.50	2.71	175.77
3559 -023	2	Residential Property (1-4 Units)	8.33	827	1,542	0.29	0.32	0.58	1.50	1.50	2.66	172.12
3559 -024	2	Residential Property (1-4 Units)	8.28	822	1,533	0.28	0.32	0.57	1.50	1.50	2.64	171.11
3559 -025	2	Residential Property (1-4 Units)	8.39	833	1,552	0.29	0.32	0.58	1.50	1.50	2.67	173.23
3559 -026	2	Residential Property (1-4 Units)	9.89	989	1,755	0.34	0.36	0.68	1.50	1.50	3.12	202.39
3559 -027	2	Residential Property (1-4 Units)	9.26	926	1,643	0.32	0.34	0.64	1.50	1.50	2.93	189.47
3559 -028	2	Residential Property (1-4 Units)	8.35	835	1,482	0.29	0.31	0.58	1.50	1.50	2.64	170.91
3560 -005	2	Non-Residential Property	25.00	2,495	-	0.86	-	1.73	3.00	1.50	11.65	754.75
3560 -006	2	Non-Residential Property	50.00	5,749	-	1.98	-	3.46	3.00	1.50	24.48	1,585.79
3560 -007	2	Non-Residential Property	25.00	3,515	7,030	1.21	1.46	1.73	3.00	1.50	19.79	1,281.92
3560 -008	2	Non-Residential Property	25.00	4,055	8,110	1.40	1.68	1.73	3.00	1.50	21.63	1,401.44
3560 -009	2	Non-Residential Property	25.00	2,874	6,167	0.99	1.28	1.73	3.00	1.50	17.99	1,165.35
3560 -010	2	Non-Residential Property	36.00	4,138	7,932	1.43	1.64	2.49	3.00	1.50	25.02	1,620.76
3560 -011	2	Non-Residential Property	36.00	4,140	9,768	1.43	2.02	2.49	3.00	1.50	26.74	1,731.86
3560 -012	2	Non-Residential Property	28.00	3,220	5,256	1.11	1.09	1.94	3.00	1.50	18.61	1,205.58
3560 -013	2	Non-Residential Property	225.02	14,640	25,213	5.05	5.22	15.56	3.00	1.50	116.25	7,530.47
3560 -015	2	Non-Residential Property	152.33	1,873	954	0.65	0.20	10.53	3.00	1.50	51.20	3,316.53
3560 -031	2	Non-Residential Property	125.00	18,457	20,456	6.37	4.24	8.64	3.00 3.00	1.50	86.62	5,610.70
3560 -053	2	Non-Residential Property	35.52	953	2,925	0.33	0.61	2.46		1.50	15.26	988.45
3560 -054 3560 -055	2	Non-Residential Property Residential Property (1-4 Units)	24.26 14.34	651 385	1,998 1,181	0.22	0.41	1.68 0.99	3.00 1.50	1.50 1.50	10.42 3.08	675.19 199.55
3560 -056	2	Residential Property (1-4 Units)	10.29	276	847	0.10	0.24	0.71	1.50	1.50	2.21	143.11
3560 -057	2	Residential Property (1-4 Units)	12.86	345	1,059	0.10	0.18	0.89	1.50	1.50	2.76	178.94
3560 -058	2	Residential Property (1-4 Units)	10.31	277	849	0.12	0.18	0.71	1.50	1.50	2.70	143.45
3560 -059	2	Residential Property (1-4 Units)	13.60	365	1,120	0.13	0.18	0.94	1.50	1.50	2.92	189.24
3560 -060	2	Residential Property (1-4 Units)	10.60	284	873	0.10	0.18	0.73	1.50	1.50	2.28	147.51
3560 -061	2	Residential Property (1-4 Units)	14.34	385	1,181	0.13	0.24	0.99	1.50	1.50	3.08	199.55
3560 -062	2	Residential Property (1-4 Units)	10.29	276	847	0.10	0.18	0.71	1.50	1.50	2.21	143.11
3560 -063	2	Residential Property (1-4 Units)	12.86	345	1,059	0.12	0.22	0.89	1.50	1.50	2.76	178.94
3560 -064	2	Residential Property (1-4 Units)	10.31	277	849	0.10	0.18	0.71	1.50	1.50	2.21	143.45
3560 -065	2	Residential Property (1-4 Units)	13.60	365	1,120	0.13	0.23	0.94	1.50	1.50	2.92	189.24
3560 -066	2	Residential Property (1-4 Units)	10.60	284	873	0.10	0.18	0.73	1.50	1.50	2.28	147.51
3560 -067	2	Residential Property (1-4 Units)	14.05	377	1,157	0.13	0.24	0.97	1.50	1.50	3.02	195.49
3560 -068	2	Residential Property (1-4 Units)	9.99	268	823	0.09	0.17	0.69	1.50	1.50	2.15	139.06
3560 -069	2	Residential Property (1-4 Units)	12.86	345	1,059	0.12	0.22	0.89	1.50	1.50	2.76	178.94
3560 -070	2	Residential Property (1-4 Units)	10.02	269	825	0.09	0.17	0.69	1.50	1.50	2.15	139.40
3560 -071	2	Residential Property (1-4 Units)	13.25	356	1,091	0.12	0.23	0.92	1.50	1.50	2.85	184.34
3560 -072	2	Residential Property (1-4 Units)	10.37	278	854	0.10	0.18	0.72	1.50	1.50	2.23	144.30
3560 -073	2	Residential Property (1-4 Units)	13.59	365	1,119	0.13	0.23	0.94	1.50	1.50	2.92	189.07
3560 -074	2	Residential Property (1-4 Units)	9.54	256	786	0.09	0.16	0.66	1.50	1.50	2.05	132.81
3560 -075	2	Residential Property (1-4 Units)	9.58	257	789	0.09	0.16	0.66	1.50	1.50	2.06	133.31
3560 -076	2	Residential Property (1-4 Units)	9.93	267	818	0.09	0.17	0.69	1.50	1.50	2.13	138.21
3561 -008	2	Non-Residential Property	111.50	2,565		0.88	- 0.00	7.71	3.00	1.50	38.68	2,505.39
3561 -009	2	Non-Residential Property	27.50	2,748	2,917	0.95	0.60	1.90	3.00	1.50	15.54	1,006.77
3561 -010	2	Non-Residential Property	27.50	2,748 2,748	4,909	0.95	1.02	1.90	3.00	1.50	17.40	1,127.09
3561 -011	2	Non-Residential Property	27.50		2,748	0.95	0.57	1.90	3.00	1.50	15.38	996.56
3561 -012 3561 -013	2	Non-Residential Property	23.00 23.00	1,955 1,955	2,152 2,760	0.67 0.67	0.45 0.57	1.59 1.59	3.00 3.00	1.50 1.50	12.20 12.76	790.14 826.86
3561 -013	2	Non-Residential Property	23.00	1,955	3,220	0.67	0.57	1.59	3.00	1.50	12.76	826.86 854.24
3561 -014	2	Non-Residential Property	131.00	3,907	6,032	1.35	1.25	9.06	3.00	1.50	52.45	3,397.71
3562 -001	2	Non-Residential Property Non-Residential Property	273.71	5,825	23,300	2.01	4.83	18.93	3.00	1.50	115.94	7,510.19
3562 -001	2	Non-Residential Property Non-Residential Property	32.89	1,489	3,455	0.51	0.72	2.27	3.00	1.50	115.94	1,021.33
3562 -003	2	Non-Residential Property	57.88	2,761	7,586	0.95	1.57	4.00	3.00	1.50	29.37	1,902.38
3562 -004	2	Non-Residential Property	32.88	2,051	3,809	0.33	0.79	2.27	3.00	1.50	16.96	1,098.93
3562 -007	2	Non-Residential Property	50.00	3,833	2,925	1.32	0.61	3.46	3.00	1.50	24.24	1,569.86
3302 007		Production of the Control of the Con	30.00	3,033	2,323	1.52	0.01	3.40	5.00	1.50	27.24	1,303.00

APN	Zone	land lies Turo	Frontage Feet	Lot Area	Building Area	Lot Factor	Building Factor	Frontage Factor	Land Use Factor	Zone Factor	Special Benefit Points	Assessment 2020/21
3562 -008	20ne 2	Land Use Type Non-Residential Property	25.00	2,474	3,247	0.85	0.67	1.73	3.00	1.50	14.65	948.76
3562 -009	2	Non-Residential Property	25.00	3,009	10,312	1.04	2.14	1.73	3.00	1.50	22.06	1,429.30
3562 -010	2	Non-Residential Property	25.00	2,739	4,625	0.94	0.96	1.73	3.00	1.50	16.34	1,058.64
3562 -011	2	Non-Residential Property	37.50	3,855	3,375	1.33	0.70	2.59	3.00	1.50	20.80	1,347.29
3562 -014	2	Non-Residential Property	25.00	2,247	6,741	0.77	1.40	1.73	3.00	1.50	17.55	1,136.99
3562 -015	2	Non-Residential Property	226.88	7,087	13,000	2.44	2.69	15.69	3.00	1.50	93.72	6,070.85
3562 -035	2	Non-Residential Property	62.50	5,625	3,826	1.94	0.79	4.32	3.00	1.50	31.75	2,056.40
3563 -003	2	Residential Property (5+ Units)	25.00	2,000	4,665	0.69	0.97	1.73	2.00	1.50	10.16	657.84
3563 -004	2	Residential Property (1-4 Units)	25.00	2,625	2,292	0.91	0.47	1.73	1.50	1.50	7.00	453.13
3563 -005	2	Residential Property (1-4 Units)	25.00	3,249	2,562	1.12	0.53	1.73	1.50	1.50	7.61	492.65
3563 -006	2	Residential Property (5+ Units)	25.00	3,249	7,200	1.12	1.49	1.73	2.00	1.50	13.02	843.63
3563 -007	2	Residential Property (1-4 Units)	25.00	3,249	3,068	1.12	0.64	1.73	1.50	1.50	7.84	507.93
3563 -008	2	Residential Property (5+ Units)	25.00	3,249	4,200	1.12	0.87	1.73	2.00	1.50	11.16	722.83
3563 -009 3563 -010	2	Residential Property (1-4 Units) Residential Property (1-4 Units)	25.00 25.00	2,996 2,374	2,320 3,674	1.03 0.82	0.48 0.76	1.73 1.73	1.50 1.50	1.50 1.50	7.30 7.44	472.62 482.25
3563 -010	2	Residential Property (1-4 Units)	55.00	4,896	5,916	1.69	1.23	3.80	2.00	1.50	20.15	1,305.45
3563 -014	2	Residential Property (3-4 Units)	40.00	5,196	2,863	1.79	0.59	2.77	1.50	1.50	11.59	750.78
3563 -015A	2	Residential Property (1-4 Units)	14.90	1,920	1,680	0.66	0.35	1.03	1.50	1.50	4.59	297.37
3563 -015B	2	Residential Property (1-4 Units)	20.06	2,617	1,819	0.90	0.38	1.39	1.50	1.50	6.00	388.67
3563 -016	2	Residential Property (1-4 Units)	20.00	2,596	2,116	0.90	0.44	1.38	1.50	1.50	6.11	395.96
3563 -017	2	Residential Property (5+ Units)	40.00	4,000	6,996	1.38	1.45	2.77	2.00	1.50	16.79	1,087.32
3563 -022	1/2	Non-Residential Property	49.23	2,195	1,623	0.76	0.34	3.40	3.00	1.82	24.61	1,594.25
3563 -023	1/2	Non-Residential Property	253.96	5,140	-	1.77		17.56	3.00	1.82	105.79	6,852.68
3563 -026	2	Non-Residential Property	32.88	2,805	2,800	0.97	0.58	2.27	3.00	1.50	17.19	1,113.78
3563 -027	2	Non-Residential Property	32.88	3,036	5,755	1.05	1.19	2.27	3.00	1.50	20.31	1,315.49
3563 -028	2	Non-Residential Property	32.88	3,018	9,054	1.04	1.88	2.27	3.00	1.50	23.36	1,512.95
3563 -029	2	Non-Residential Property	32.88	3,554	8,280	1.23	1.72	2.27	3.00	1.50	23.47	1,520.08
3563 -030	2	Non-Residential Property	131.50	13,934	13,847	4.81	2.87	9.09	3.00	1.50	75.46	4,887.83
3563 -034	2	Non-Residential Property	262.00	9,801	17,902	3.38	3.71	18.12	3.00	1.50	113.43	7,347.81
3563 -036	1/2	Non-Residential Property	90.75	4,691	7,765	1.62	1.61	6.28	3.00	1.71	48.65	3,151.40
3563 -037	2	Residential Property (1-4 Units)	48.12	1,083	1,850	0.37	0.38	3.33	1.50	1.50	9.19	595.33
3563 -038	2	Non-Residential Property	39.85	897	1,532	0.31	0.32	2.76	3.00	1.50	15.22	986.00
3563 -039	2	Residential Property (1-4 Units)	32.02 13.08	721 1,700	1,231 1,350	0.25 0.59	0.26	2.21 0.90	1.50 1.50	1.50 1.50	6.12 3.98	396.14 258.04
3563 -040 3563 -041	2	Residential Property (1-4 Units) Residential Property (1-4 Units)	11.96	1,700	1,330	0.59	0.28	0.83	1.50	1.50	3.98	236.06
3563 -042	2	Residential Property (1-4 Units)	12.50	1,313	1,348	0.45	0.28	0.86	1.50	1.50	3.59	232.67
3563 -043	2	Residential Property (1-4 Units)	12.50	1,313	1,348	0.45	0.28	0.86	1.50	1.50	3.59	232.67
3563 -044	1/2	Non-Residential Property	140.75	10,800	10,800	3.72	2.24	9.73	3.00	1.90	89.45	5,794.15
3564 -049	2	Non-Residential Property	377.50	16,496	15,258	5.69	3.16	26.10	3.00	1.50	157.30	10,189.29
3564 -074	2	Non-Residential Property	25.00	2,286	4,122	0.79	0.85	1.73	3.00	1.50	15.17	982.72
3564 -075	2	Residential Property (1-4 Units)	25.00	2,287	2,375	0.79	0.49	1.73	1.50	1.50	6.77	438.65
3564 -076	2	Residential Property (1-4 Units)	25.00	2,286	1,340	0.79	0.28	1.73	1.50	1.50	6.29	407.34
3564 -077	2	Residential Property (1-4 Units)	25.00	2,286	3,152	0.79	0.65	1.73	1.50	1.50	7.13	462.06
3564 -078	2	Non-Residential Property	25.00	2,286	3,149	0.79	0.65	1.73	3.00	1.50	14.26	923.95
3564 -079	2	Residential Property (1-4 Units)	25.00	2,286	2,896	0.79	0.60	1.73	1.50	1.50	7.01	454.33
3564 -080	2	Residential Property (5+ Units)	87.54	1,746	5,073	0.60	1.05	6.05	2.00	1.50	23.12	1,497.70
3564 -080A	2	Residential Property (1-4 Units)	33.96	997	2,919	0.34	0.60	2.35	1.50	1.50	7.42	480.52
3564 -090	2	Non-Residential Property	30.00	2,996	5,346	1.03	1.11	2.07	3.00	1.50	18.97	1,228.81
3564 -092	2	Non-Residential Property	30.00 50.00	3,101	2,103	1.07	0.44 1.69	2.07	3.00	1.50	16.11	1,043.48
3564 -093 3564 -095	2	Residential Property (5+ Units)	412.50	5,174 18,905	8,146 8,413	1.78 6.52	1.69	3.46 28.52	2.00 3.00	1.50 1.50	20.79 165.55	1,346.69 10,723.51
3564 -162	2	Non-Residential Property Non-Residential Property	39.40	1,739	5,056	0.60	1.74	28.52	3.00	1.50	19.67	1,274.45
3564 -162	2	Residential Property (1-4 Units)	5.36	237	688	0.08	0.14	0.37	1.50	1.50	1.34	86.71
3564 -164	2	Residential Property (1-4 Units)	5.25	232	674	0.08	0.14	0.36	1.50	1.50	1.31	84.95
3564 -165	2	Residential Property (1-4 Units)	6.48	286	831	0.10	0.17	0.45	1.50	1.50	1.62	104.73
3564 -166	2	Residential Property (1-4 Units)	6.07	268	779	0.09	0.16	0.42	1.50	1.50	1.52	98.18
3564 -167	2	Residential Property (1-4 Units)	6.47	285	830	0.10	0.17	0.45	1.50	1.50	1.61	104.61
3564 -168	2	Residential Property (1-4 Units)	5.37	237	689	0.08	0.14	0.37	1.50	1.50	1.34	86.84
3564 -169	2	Residential Property (1-4 Units)	5.54	245	711	0.08	0.15	0.38	1.50	1.50	1.38	89.61
3564 -170	2	Residential Property (1-4 Units)	7.46	329	957	0.11	0.20	0.52	1.50	1.50	1.86	120.61
3564 -171	2	Residential Property (1-4 Units)	6.25	276	802	0.10	0.17	0.43	1.50	1.50	1.56	101.08
3564 -172	2	Residential Property (1-4 Units)	7.64	337	980	0.12	0.20	0.53	1.50	1.50	1.91	123.51
3564 -173	2	Residential Property (1-4 Units)	5.39	238	692	0.08	0.14	0.37	1.50	1.50	1.35	87.21

			Frontage	Lot	Building	Lot	Building	Frontage	Land Use	Zone		Assessment
APN	Zone	Land Use Type	Feet	Area	Area	Factor	Factor	Factor	Factor	Factor	Special Benefit Points	2020/21
3564 -174 3564 -175	2	Residential Property (1-4 Units) Residential Property (1-4 Units)	7.58 7.61	335 336	973 977	0.12 0.12	0.20	0.52 0.53	1.50 1.50	1.50 1.50	1.89	122.63 123.13
3564 -176	2	Residential Property (1-4 Units)	10.75	474	1,379	0.12	0.20	0.74	1.50	1.50	2.68	173.80
3564 -177	2	Residential Property (1-4 Units)	5.39	238	691	0.08	0.14	0.37	1.50	1.50	1.34	87.09
3564 -178	2	Residential Property (1-4 Units)	7.45	329	956	0.11	0.20	0.52	1.50	1.50	1.86	120.49
3564 -179	2	Residential Property (1-4 Units)	12.56	554	1,612	0.19	0.33	0.87	1.50	1.50	3.14	203.17
3564 -180	2	Residential Property (1-4 Units)	7.41	327	951	0.11	0.20	0.51	1.50	1.50	1.85	119.86
3582 -015	1	Residential Property (1-4 Units)	125.00	2,500	5,166	0.86	1.07	8.64	1.50	2.25	35.70	2,312.26
3582 -016	1	Residential Property (1-4 Units)	25.00	2,500	3,224	0.86	0.67	1.73	1.50	2.25	11.00	712.49
3582 -017	1	Residential Property (1-4 Units)	25.00	2,495	2,303	0.86	0.48	1.73	1.50	2.25	10.35	670.39
3582 -018 3582 -019	1	Residential Property (1-4 Units)	25.00 25.00	2,500 2,495	2,184 1,266	0.86 0.86	0.45 0.26	1.73 1.73	1.50 1.50	2.25	10.27 9.62	665.38 623.41
3582 -019	1	Residential Property (1-4 Units) Residential Property (1-4 Units)	25.00	2,493	2.148	0.86	0.26	1.73	1.50	2.25	10.25	663.75
3582 -020	1	Residential Property (1-4 Units)	25.00	2,500	1,513	0.86	0.43	1.73	1.50	2.25	9.80	634.98
3582 -022	1	Residential Property (1-4 Units)	25.00	2,495	1,757	0.86	0.36	1.73	1.50	2.25	9.97	645.66
3582 -024	1	Residential Property (1-4 Units)	125.00	2,495	4,950	0.86	1.03	8.64	1.50	2.25	35.54	2,302.10
3582 -052	1	Non-Residential Property	25.00	2,495.00	3,388	0.86	0.70	1.73	3.00	2.25	22.22	1,439.09
3582 -053	1	Non-Residential Property	25.00	2,495.00	4,840	0.86	1.00	1.73	3.00	2.25	24.25	1,570.65
3582 -054	1	Non-Residential Property	25.00	2,500.00	2,765	0.86	0.57	1.73	3.00	2.25	21.36	1,383.40
3582 -055	1	Non-Residential Property	25.00	2,495.00	4,682	0.86	0.97	1.73	3.00	2.25	24.03	1,556.33
3582 -056	1	Non-Residential Property	25.00	2,495.00	3,975	0.86	0.82	1.73	3.00	2.25	23.04	1,492.27
3582 -057	1	Non-Residential Property	172.50	7,248.00	21,744	2.50	4.51	11.93	3.00	2.25	127.80	8,278.73
3582 -058 3582 -061	1	Non-Residential Property Non-Residential Property	24.00 25.00	2,395.00 3,125.00	3,196 3,584	0.83 1.08	0.66 0.74	1.66 1.73	3.00	2.25	21.25 23.96	1,376.38 1,551.85
3582 -061	1	Non-Residential Property	25.00	3,125.00	5,556	1.08	1.15	1.73	3.00	2.25	26.72	1,730.52
3582 -062	1	Non-Residential Property	27.25	2,180.00	2,160	0.75	0.45	1.88	3.00	2.25	20.82	1,348.36
3582 -071	1	Non-Residential Property	125.00	2,495.00	4,964	0.86	1.03	8.64	3.00	2.25	71.10	4,605.47
3582 -072	1	Non-Residential Property	25.00	2,495.00	4,683	0.86	0.97	1.73	3.00	2.25	24.03	1,556.42
3582 -073	1	Non-Residential Property	25.00	2,495.00	4,000	0.86	0.83	1.73	3.00	2.25	23.07	1,494.54
3582 -074	1	Non-Residential Property	25.00	2,495.00	5,776	0.86	1.20	1.73	3.00	2.25	25.56	1,655.45
3582 -075	1	Non-Residential Property	25.00	2,495.00	3,020	0.86	0.63	1.73	3.00	2.25	21.70	1,405.75
3582 -076	1	Non-Residential Property	23.00	2,300.00	1,824	0.79	0.38	1.59	3.00	2.25	18.64	1,207.51
3582 -077	1	Residential Property (5+ Units)	27.00	2,461	5,400	0.85	1.12	1.87	2.00	2.25	17.26	1,117.82
3582 -077A	1	Residential Property (5+ Units)	166.25	6,843	19,080	2.36	3.95	11.50	2.00	2.25	80.15	5,191.54
3582 -085 3582 -087	1	Non-Residential Property Non-Residential Property	99.75 25.00	15,489.00 8,433.00	22,243	5.34 2.91	4.61	6.90 1.73	3.00	2.25	113.73 31.30	7,366.95 2,027.52
3582 -087	1	Non-Residential Property	73.50	9,100.00	13,325	3.14	2.76	5.08	3.00	2.25	74.13	4,801.84
3582 -104	1	Non-Residential Property	22.08	1,766.67	1,590	0.61	0.33	1.53	3.00	2.25	16.64	1,078.17
3582 -105	1	Non-Residential Property	11.39	911.11	820	0.31	0.17	0.79	3.00	2.25	8.58	556.04
3582 -106	1	Non-Residential Property	14.53	1,162.22	1,046	0.40	0.22	1.00	3.00	2.25	10.95	709.29
3582 -111	1	Non-Residential Property	36.16	723.14	1,319	0.25	0.27	2.50	3.00	2.25	20.41	1,321.78
3582 -112	1	Residential Property (1-4 Units)	43.37	867	1,582	0.30	0.33	3.00	1.50	2.25	12.24	792.67
3582 -113	1	Residential Property (1-4 Units)	45.48	910	1,659	0.31	0.34	3.14	1.50	2.25	12.83	831.25
3582 -114	1	Residential Property (1-4 Units)	12.92	1,292	1,750	0.45	0.36	0.89	1.50	2.25	5.74	372.12
3582 -115	1	Residential Property (1-4 Units)	12.08	1,208	1,635	0.42	0.34	0.84	1.50	2.25	5.37	347.67
3583 -001 3583 -056	1	Non-Residential Property	100.00 25.00	1,873.00 2,374.00	3,184 4,375	0.65 0.82	0.66 0.91	6.92 1.73	3.00	2.25	55.49 23.32	3,594.50 1,510.27
3583 -050	1	Non-Residential Property Non-Residential Property	25.00	2,374.00	6,160	0.82	1.28	1.73	3.00	2.25	25.81	1,672.00
3583 -058	1	Non-Residential Property	25.00	2,375.00	2,855	0.82	0.59	1.73	3.00	2.25	21.19	1,372.70
3583 -059	1	Non-Residential Property	49.00	6,124.00	14,985	2.11	3.11	3.39	3.00	2.25	58.09	3,762.71
3583 -061	1	Non-Residential Property	25.00	3,123.00	2,750	1.08	0.57	1.73	3.00	2.25	22.79	1,475.98
3583 -062	1	Non-Residential Property	37.00	4,621.00	2,975	1.59	0.62	2.56	3.00	2.25	32.19	2,085.08
3583 -063	1	Non-Residential Property	37.00	4,625.00	5,920	1.60	1.23	2.56	3.00	2.25	36.32	2,352.52
3583 -064	1	Non-Residential Property	24.00	2,988.00	3,736	1.03	0.77	1.66	3.00	2.25	23.38	1,514.72
3583 -065	1	Non-Residential Property	25.00	3,123.00	3,658	1.08	0.76	1.73	3.00	2.25	24.06	1,558.25
3583 -066	1	Non-Residential Property	25.00	3,123.00	4,530	1.08	0.94	1.73	3.00	2.25	25.28	1,637.26
3583 -069 3583 -070	1	Non-Residential Property	25.00 24.00	3,125.00 2,996.00	4,370 5,340	1.08	0.91 1.11	1.73 1.66	3.00	2.25	25.06 25.65	1,623.06 1,661.26
3583 -070	1	Non-Residential Property Non-Residential Property	60.00	4,500.00	5,340 4,788	1.03	0.99	4.15	3.00	2.25	45.18	2,926.53
3583 -071	1	Non-Residential Property	115.00	3,000.00	5,350	1.03	1.11	7.95	3.00	2.25	68.15	4,414.23
3583 -073	1	Non-Residential Property	25.00	2,500.00	657	0.86	0.14	1.73	3.00	2.25	18.41	1,192.40
3583 -074	1	Non-Residential Property	25.00	2,495.00	3,735	0.86	0.77	1.73	3.00	2.25	22.70	1,470.53
3363 -074	1		25.00									

APN	Zone	Land Use Type	Frontage Feet	Lot Area	Building Area	Lot Factor	Building Factor	Frontage Factor	Land Use Factor	Zone Factor	Special Benefit Points	Assessment 2020/21
3583 -077	1	Non-Residential Property	25.00	1,875.00	1,932	0.65	0.40	1.73	3.00	2.25	18.74	1,213.68
3583 -078	1	Non-Residential Property	25.00	1,873.00	3,458	0.65	0.72	1.73	3.00	2.25	20.87	1,351.64
3583 -079	1	Non-Residential Property	25.00	1,875.00	3,750	0.65	0.78	1.73	3.00	2.25	21.28	1,378.40
3583 -080	1	Non-Residential Property	25.00	1,873.00	4,276	0.65	0.89	1.73	3.00	2.25	22.01	1,425.75
3583 -081	1	Non-Residential Property	25.00	1,873.00	3,845	0.65	0.80	1.73	3.00	2.25	21.41	1,386.70
3583 -082	1	Non-Residential Property	25.50	1,886.00	4,286	0.65	0.89	1.76	3.00	2.25	22.29	1,443.74
3583 -084	1	Non-Residential Property	25.00	1,875.00	2,100	0.65	0.44	1.73	3.00	2.25	18.97	1,228.90
3583 -086	1	Residential Property (1-4 Units)	22.00	2,200	2,420	0.76	0.50	1.52	1.50	2.25	9.39	608.10
3583 -087	1	Non-Residential Property	25.00	1,873.00	3,750	0.65	0.78	1.73	3.00	2.25	21.27	1,378.10
3583 -093	1	Non-Residential Property	74.00	8,898.00	14,692	3.07	3.04	5.12	3.00	2.25	75.80	4,910.36
3583 -104	1	Residential Property (1-4 Units)	12.00	1,200	1,909	0.41	0.40	0.83	1.50	2.25	5.53	358.39
3583 -105	1	Non-Residential Property	16.00	1,599.91	2,545	0.55	0.53	1.11	3.00	2.25	14.75	955.59
3583 -118	1	Non-Residential Property	9.15	911.83	1,997	0.31	0.41	0.63	3.00	2.25	9.19	595.06
3583 -119	1	Residential Property (1-4 Units)	7.93	790	1,730	0.27	0.36	0.55	1.50	2.25	3.98	257.75
3583 -120	1	Residential Property (1-4 Units)	7.93	790	1,730	0.27	0.36	0.55	1.50	2.25	3.98	257.75
3583 -123	1	Residential Property (1-4 Units)	12.69	965	1,216	0.33	0.25	0.88	1.50	2.25	4.93	319.63
3583 -124	1	Residential Property (1-4 Units)	11.81	898	1,132	0.31	0.23	0.82	1.50	2.25	4.59	297.55
3583 -125	1	Residential Property (1-4 Units)	11.93	895	874	0.31	0.18	0.82	1.50	2.25	4.44	287.35
3583 -126	1	Residential Property (1-4 Units)	13.07	980	958	0.34	0.20	0.90	1.50	2.25	4.86	314.96
Totals			25,422.52	1,699,201	2,827,932	586.00	586.00	1,758.00			12,649.67	\$819,403.41

12. REFERENCES

- Beutz v. County of Riverside, 109 Cal. Rptr. 3d 851 (Cal. Ct. App. 2010)
- Bonander v. Town of Tiburon, 147 Cal. App. 4th 1116 (Cal. Ct. App. 2007)
- Davis, Stacy C. and Robert G. Boundy. "Transportation Energy Data Book: Edition 37." Prepared by the Oak Ridge National Laboratory for the Vehicle Technologies Office, Office of Energy Efficiency and Renewable Energy, U.S. Department of Energy, 2019.
- Ellicott, Stanley and Lisa Pagan. "Impact Analysis of San Francisco's Property & Business Improvement Districts (CBDs/BIDs)." San Francisco Office of Economic and Workforce Development, Fall 2012.
- Golden Hill Neighborhood Assn. v. City of San Diego CA4/1, D062203 (Cal. Ct. App. 2013)
- Manteca Unified School District v. Reclamation District No. 17 et al, C077906 (Cal. Ct. App. 2017)
- Stockman, Melinda. "A Walk in San Francisco: A Pedestrian Study of 9th and Irving and Upper Market/Castro." Planning Department of the City and County of San Francisco, Summer 2008.
- "Trip Generation Manual, 9th Edition." Volume 2: Data, Volume 3: Data. Washington, D.C.: Institute of Transportation Engineers, 2012.
- Vilnai-Yavetz, Iris and Shaked Gilboa. "The Effect of Servicescape Cleanliness on Customer Reactions." Services Marketing Quarterly, 31:2, 213-234, 2010.



13. APPENDIX

The following page contains the appendix referenced in this report.



APPENDIX A

The following shows the details of the ADT figures used in Section 7.2.2.

Description / ITE Code	ADT per 1,000 sq ft of Building
Movie Theater without matinee 443	78.06
General Office 710	11.01
Single Tenant Office Bldg 715	11.57
Medical Dental Office 720	36.13
Health Club 492	32.93
Government Office Building 730	68.93
Free-Standing Discount Superstore 813	53.13
Free-Standing Discount Store 815	57.24
Shopping Center 820	42.94
Quality Restaurant 931	89.95
High Turnover/Sit Down Rest 932	127.15
Supermarket 850	102.24
Discount Club 857	41.80
Electronics Superstore 863	45.04
Apparel Store 876	66.40
Drugstore without Drive-Thru 880	90.06
Recreational Com. Center 495	22.88
Walk-in Bank 911	156.48
Average Non-Residential	63.00

Description / ITE Code	ADT per 1,000 sq ft of Building
Church 560	9.11
Synagogue 561	10.64
Average Philanthropic/Religious/Charitable	9.88

Description / ITE Code	ADT per Dwelling Unit
Apartment 220	6.65
High Rise Apartment 222	4.20
Residential Condo/Townhouse 230	5.81
High Rise Residential Condo 232	4.18
Average Residential	5.21