File No. 201355

Committee Item No. _____ Board Item No. ____59___

COMMITTEE/BOARD OF SUPERVISORS

AGENDA PACKET CONTENTS LIST

Committee: _____ Board of Supervisors Meeting Date:

Date: December 15, 2020

Cmte Board

	\square	Motion
		Resolution
		Ordinance
		Legislative Digest
		Budget and Legislative Analyst Report
		Youth Commission Report
		Introduction Form
	\boxtimes	Department/Agency Cover Letter and/or Report
		MOU
		Grant Information Form
		Grant Budget
		Subcontract Budget
		Contract/Agreement
		Form 126 – Ethics Commission
		Award Letter
П		Application
H	H	Public Correspondence

OTHER

\square	Public Works Order No. 203777
\square	Tentative Map Decision - 11/3/16
\boxtimes	Tax Certificate - 12/4/20
\boxtimes	Final Map

Prepared by:	Lisa Lew	Date:	December 11, 2020
Prepared by:		Date:	

FILE NO. 201355

[Final Map No. 9115 - 75 Howard Street]

1

2

MOTION NO.

3 Motion approving Final Map No. 9115, a 120 residential unit and one commercial unit, mixed-use condominium project, located at 75 Howard Street, being a subdivision of 4 5 Assessor's Parcel Block No. 3741, Lot No. 045; and adopting findings pursuant to the General Plan, and the eight priority policies of Planning Code, Section 101.1. 6 7 8 MOVED, That the certain map entitled "Final Map No. 9115", a 120 residential unit and 9 one commercial unit, mixed-use condominium project, located at 75 Howard Street, being a 10 subdivision of Assessor's Parcel Block No. 3741, Lot No. 045, comprising three sheets, approved October 26, 2020, by Department of Public Works Order No. 203777 is hereby 11 12 approved and said map is adopted as an Official Final Map No. 9115; and, be it 13 FURTHER MOVED, That the San Francisco Board of Supervisors adopts as its own 14 and incorporates by reference herein as though fully set forth the findings made by the 15 Planning Department, by its letter dated November 3, 2016, that the proposed subdivision is consistent with the General Plan, and the eight priority policies of Planning Code, Section 16 101.1; and, be it 17 18 FURTHER MOVED, That the San Francisco Board of Supervisors hereby authorizes the Director of the Department of Public Works to enter all necessary recording information on 19 20 the Final Map and authorizes the Clerk of the Board of Supervisors to execute the Clerk's 21 Statement as set forth herein; and, be it FURTHER MOVED, That approval of this map is also conditioned upon compliance by 22 23 the subdivider with all applicable provisions of the San Francisco Subdivision Code and 24 amendments thereto.

DESCRIPTION APPROVED Bruce R. Storrs, PLS City and County Surveyor

RECOMMENDED:

Alaric Degrafinried Acting Director of Public Works

Public Works BOARD OF SUPERVISORS



San Francisco Public Works General – Director's Office City Hall, Room 348 1 Dr. Carlton B. Goodlett Place, S.F., CA 94102 (415) 554-6920 www.SFPublicWorks.org

Public Works Order No: 203777

CITY AND COUNTY OF SAN FRANCISCO SAN FRANCISCO PUBLIC WORKS

APPROVING FINAL MAP NO. 9115, 75 HOWARD STREET, A 120 UNIT RESIDENTIAL AND 1 UNIT COMMERCIAL MIXED-USE CONDOMINIUM PROJECT, BEING A SUBDIVISION OF LOT 045 IN ASSESSORS BLOCK NO. 3741 (OR ASSESSORS PARCEL NUMBER 3741-045). [SEE MAP]

A 121 UNIT MIXED-USE CONDOMINIUM PROJECT

The City Planning Department in its letter dated NOVEMBER 3, 2016 stated that the subdivision is consistent with the General Plan and the Priority Policies of City Planning Code Section 101.1.

The Director of Public Works, the Advisory Agency, acting in concurrence with other City agencies, has determined that said Final Map complies with all subdivision requirements related thereto. Pursuant to the California Subdivision Map Act and the San Francisco Subdivision Code, the Director recommends that the Board of Supervisors approve the aforementioned Final Map.

Transmitted herewith are the following:

- 1. One (1) paper copy of the Motion approving said map one (1) copy in electronic format.
- 2. One (1) mylar signature sheet and one (1) paper set of the "Final Map No. 9115", comprising 3 sheets.
- 3. One (1) copy of the Tax Certificate from the Office of the Treasurer and Tax Collector certifying that there are no liens against the property for taxes or special assessments collected as taxes.
- 4. One (1) copy of the letter dated NOVEMBER 3, 2016, from the City Planning Department stating the subdivision is consistent with the General Plan and the Priority Policies set forth in City Planning Code Section 101.1.

It is recommended that the Board of Supervisors adopt this legislation.

RECOMMENDED:

APPROVED:



Storrs, Bruce^{97ABC41507B0494..} City & County Surveyor

Х

DocuSigned by: Olaric Dogg 1

Degrafinried, Al&M2336C84404A5... Acting Director



1155 Market Street, 3rd Floor · San Francisco, CA 94103 sfpublicworks.org · tel 415-554-5810 · fax 415-554-6161



TENTATIVE MAP DECISION

Date: October 17, 2016

Department of City Planning 1650 Mission Street, Suite 400 San Francisco, CA 94103

Attention: Mr. Scott F. Sanchez

Project	: ID: 9115		1000		
Project Type: 120 Residential and 1 Commercial Units New					
	Construction Mixed	Use Condomin	nium project		
	(Vesting Tentative	Map) (Lot 045 F	ormerly 031 and		
	035)	173			
Address#	StreetName	Block	Lot		
75	HOWARD ST	3741	031		
2	FOLSOM ST	3741	035		
Tentative Map	Referral				

Please review and respond to this referral within 30 days in accordance with the Subdivision Map Act.

Sincerely, James Ryan 2016.10.17 12:53:37 -08'00'

for, Bruce R. Storrs, P.L.S. City and County Surveyor

The subject Tentative Map has been reviewed by the Planning Department and does comply with applicable provisions of the Planning Code. On balance, the Tentative Map is consistent with the General Plan and the Priority Policies of Planning Code Section 101.1 based on the attached findings. The subject referral is exempt from California Environmental Quality Act (CEQA) environmental review as categorically exempt Class_____, CEQA Determination Date______, based on the attached checklist.

 \checkmark The subject Tentative Map has been reviewed by the Planning Department and does comply with applicable provisions of the Planning Code subject to the attached conditions.

The subject Tentative Map has been reviewed by the Planning Department and does not comply with applicable provisions of the Planning Code due to the following reason(s):

PLANNING DEPARTMENT					
Signed Carly Grob Didney speed by Carly Order, Our Carly Planning, our-CityPlanning,	Date 11/3/16				
Planner's Name Carly Grob for, Scott F. Sanchez, Zoning Administrator					



SAN FRANCISCO PLANNING DEPARTMENT

Subject to: (Select only if applicable)

- Inclusionary Housing
- Childcare Requirement
- Jobs Housing Linkage Program
- Downtown Park Fee
- Public Art

- Public Open Space
- □ First Source Hiring (Admin. Code)
- Transit Impact Development Fee
- Other

Planning Commission Motion 19449 CEQA Findings

HEARING DATE: SEPTEMBER 3, 2015

Date:	August 24, 2015
Case No.:	2014.1122 <u>E</u> XVCUA
Project Address:	75 Howard Street
Zoning:	C-3-O (SD) (Downtown Office, Special Development)
	200-S Height and Bulk District
Block/Lot:	3741/31; 3741/35 (Parcel 3)
Project Sponsor:	Marce L. Sanchez – (212) 237-3129
	RDF 75 Howard LP
	1633 Broadway, Suite 1801
	New York, NY 10019
	msanchez@paramount-group.com
Staff Contact:	Tina Chang – (415) 575-9197
	Tina.Chang@sfgov.org

ADOPTING FINDINGS PURSUANT TO THE CALIFORNIA ENVIRONMENTAL QUALITY ACT TO CONSTRUCT A 20-STORY-OVER-BASEMENT, APPROXIMATELY 220-FOOT TALL BUILDING WITH UP TO 133 DWELLING UNITS, APPROXIMATELY 5,824 SQ. FT. OF GROUND FLOOR RETAIL SPACE AND 100 OFF-STREET PARKING SPACES (HEREINAFTER, THE "PROJECT"), AT 75 HOWARD STREET (HEREINAFTER, THE "PROJECT SITE") WITHIN THE C-3-O(SD) (DOWNTOWN OFFICE, SPECIAL DEVELOPMENT) DISTRICT AND THE 200-S HEIGHT AND BULK DISTRICT.

PREAMBLE

In determining to approve the proposed Project located at 75 Howard Street, Assessor's Block 3741, Lots 31 and 35, as described in Section II below, the San Francisco Planning Commission (hereinafter "Commission") makes and adopts the following findings of fact and decisions regarding the proposed Project, project alternatives, and mitigation measures and adopts the statement of overriding considerations, based on substantial evidence in the whole record of this proceeding before the Commission and under the California Environmental Quality Act, California Public Resources Code Section 21000 et seq., (hereinafter "CEQA"), particularly Section 21081 and 21081.5, the Guidelines for

Implementation of CEQA, 14 California Code of Regulations Section 15000 et seq., ("CEQA Guidelines"), particularly Section 15091 through 15093, and Chapter 31 of the San Francisco Administrative Code.

The Mitigation Monitoring and Reporting Program (hereinafter "MMRP") for the mitigation measures that have been proposed for adoption is attached with these findings as Exhibit 1. The MMRP is required by CEQA Section 21081.6 and CEQA Guidelines Section 15091. Exhibit 1 provides a table setting forth each mitigation measure identified in the Final Environmental Impact Report for the Project ("Final EIR" or "FEIR") that is required to reduce or avoid a significant adverse impact. Exhibit 1 also specifies the entity responsible for implementation of each measure and establishes monitoring actions and a monitoring schedule. The full text of the mitigation measures is set forth in Exhibit 1.

These findings are based upon substantial evidence in the entire record before the Commission. The references set forth in these findings to certain pages or sections of the Draft Environmental Impact Report (hereinafter "Draft EIR" or "DEIR") or the Response to Comments Document (hereinafter "RTC") in the FEIR are for ease of reference and are not intended to provide an exhaustive list of the evidence relied upon for these findings. The FEIR is comprised of the Draft EIR and the RTC and all of their supporting documentation.

I. INTRODUCTION

The Commission hereby adopts the following findings for the Project approval of 75 Howard Street pursuant to the CEQA, California Public Resources Code, Sections 21000 et seq., the Guidelines for Implementation of CEQA, Title 15 California Code of Regulations Sections 15000 et. seq. (hereinafter "Guidelines"), and Chapter 31 of the San Francisco Administrative Code (hereinafter "Chapter 31"), entitled Environmental Quality:

II. PROJECT DESCRIPTION

The Project Site consists of a lot developed and used as an above grade parking garage (the "parking garage lot") and a small triangular portion of an adjacent lot which is currently unimproved other than landscaping and a fence (the "unimproved triangle"). The Project Sponsor intends to merge the unimproved triangle into the parking garage lot through a lot line adjustment. The unimproved triangle is within the Rincon Beach South Point Redevelopment Plan (the "Redevelopment Plan") Area and is the subject of a Delegation Agreement by the Office of Community Investment and Infrastructure and the San Francisco Planning Department (the "Department"). The Delegation Agreement authorizes the Department to review and approve that portion of the proposed 75 Howard Project that is located on the unimproved triangle for consistency with the Redevelopment Plan and the related Design for Development.. The subject property is located at the intersection of Howard and Steuart Streets, on a block bounded by Folsom and Spear Streets in the Financial District. The subject property is located within the C-3-O(SD) (Downtown Office, Special Development) District and 200-S Height and Bulk District. The subject property is located within the boundaries of the Transit Center District and is located at the eastern edge of the district. The current development of this location, with the above-grade parking garage, represents an under-utilized site within the downtown core. The Property is 20,931 sq. ft. in size with approximately 156 feet of frontage on Howard Street and 134 feet of frontage on Steuart Street. The Property is currently used as an above grade parking garage with approximately 550 parking spaces. The Project Sponsor proposes to demolish the existing above grade parking garage, merge the two lots, and construct a new 20-story-over-garage, 284,300 gsf, 133-unit residential building with 5,824

sq. ft. of ground floor retail space, 100 off-street parking spaces, and 123 bicycle parking spaces (108 Class 1; 15 Class 2). The residential units would consist of 36 one bedroom units (27%), 71 two bedroom units (53%), 23 three bedroom units (17%), and 3 four bedroom units (2%). Retail space would be located on both the Howard and Steuart Street frontages.

A. <u>Project History.</u> On January 13, 2012, Project Sponsor filed an application with the Department for Environmental Review, to allow the demolition of an existing above-grade parking lot and the construction of a new, approximately 31-story-over-basement, approximately 350-foot tall, 432,253 gsf building containing approximately 5,685 gsf of ground floor retail space, and 186 dwelling-units (the "Original Project") at the Project Site. Applications for the development of the Original Project were subsequently filed with the Department on December 6, 2013.

On August 13, 2014, the Project Sponsor subsequently filed amended entitlement applications to allow the demolition of an above-grade parking lot and the construction of a new, approximately 26-story-over-basement, approximately 292-foot tall building containing approximately 409,150 gsf, with approximately 4,250 gsf of ground floor commercial space and 159 dwelling-units (the "Reduced Height Project") at the Project Site.

On April 30, 2015, the Project Sponsor once again filed amended entitlement applications to allow for the construction of the revised 220 foot tall, 133 unit Project as discussed in this Motion.

At the time of publication of the DEIR, the Project Sponsor's proposed project was the Original Project. As such, the DEIR analyzes the Original Project as the "proposed project". However, as discussed above, since publication of the Draft EIR in July 2013, the Project Sponsor indicated that the Original Project is no longer the Project Sponsor's "preferred project" for the purposes of the FEIR, and on April 30, 2015, submitted a revised entitlement application to the Department for the development of the revised Project for consideration for approval. The Department concluded that the Project, as revised, is generally consistent with the design of the Code Compliant Alternative analyzed in the DEIR, as revised in the RTC document in Chapter 2, Revisions to DEIR Analysis Approach and Modifications to Project Alternatives, pp. 2.20-2.42. As discussed in the RTC document, the design changes to the Code Compliant Alternative required to reflect to the revised Project do not present any significant new information, nor do they alter any of the conclusions or present the need for any new mitigation measures regarding the analysis of the Code Compliant Alternative presented in the DEIR. Therefore, it was determined by the Planning Department that recirculation of the DEIR, pursuant to CEQA Guidelines Section 150885, was not required. Instead, as noted above, the Planning Department determined that the Project would be analyzed and presented in the FEIR as the "Code Compliant Alternative", as revised by the RTC document. City decision-makers can adopt any of the alternatives analyzed in the DEIR instead of approving a proposed project if it is found that an alternative would substantially reduce or eliminate significant environmental impacts identified for the proposed project, an alternative is determined feasible, and if an alternative would achieve most of the project sponsor objectives. The determination of feasibility would be made by City decision-makers based on substantial evidence in the record, which shall include, but not be limited to, information presented in the DEIR and the RTC document.

B. <u>Project Sponsor Objectives.</u> The FEIR discusses several project objectives identified by the Project Sponsor. The objectives are as follows:

- To improve the architectural and urban design character of the City's waterfront by replacing the existing above-grade parking garage with a high-quality residential project with ground floor retail uses and sufficient parking.
- To increase the City's supply of housing.
- To construct streetscape improvements and open space that serve neighborhood residents, and workers, and enliven pedestrian activity on the waterfront during evening and nighttime hours.
- To construct a high-quality project that includes a sufficient number of residential units to make economically feasible the demolition and replacement of the existing above-grade parking garage, produce a reasonable return on investment for the project sponsor and its investors, attract investment capital and construction financing, and generate sufficient revenue to finance the open space amenities proposed as part of the project.

As noted above, since the publication of the above listed project objectives in the DEIR, the Project Sponsor's preferred project has changed from the Original Project to the Code Compliant Alternative. The Code Compliant Alternative would achieve most of the basic objectives of the Project Sponsor. This alternative would improve the architectural and urban design character of the City's downtown core by replacing the existing above-grade parking garage with a highquality residential project with ground floor retail uses and sufficient parking and would also increase the City's supply of housing. It would also partially meet, though not to the full extent as under the Original Project, the Project Sponsor's objectives to construct a high-quality project that includes a sufficient number of residential units to make economically feasible the demolition and replacement of the existing above-grade parking garage, produce a reasonable return on investment for the Project Sponsor and its investors, and attract investment capital and construction financing. The Code Compliant Alternative, however, would not meet the Project Sponsor's objective to construct open space that serves the neighborhood residents and workers, and enlivens pedestrian activity on the waterfront during evening and nighttime hours.

C. <u>Planning And Environmental Review Process.</u> The Department determined that an Environmental Impact Report ("EIR") was required and provided public notice of the preparation of such on December 12, 2012. The Department published the Draft EIR on July 31, 2013. The public comment period for the Draft EIR was August 1, 2013, to September 16, 2013. The Commission held a public hearing to solicit testimony on the Draft EIR on September 12, 2013. The Department published the RTC document on July 8, 2015, which document provides written response to each comment received on the Draft EIR that raised environmental issues. The Draft EIR, together with the RTC document and all of the supporting documentation constitute the FEIR.

The Commission certified the FEIR on September 3, 2015, by adoption of its Motion No 19447. The FEIR fully analyzed the Project proposed for approval herein.

- D. <u>APPROVAL ACTIONS</u>: The Project would require a Planning Code Section 309 Downtown Project Approval. The Project would also require a Conditional Use authorization for parking in excess of principally permitted amounts, Variances for dwelling unit exposure for 39 units and for the width of the loading and parking access on Howard Street, and review and consideration by the Planning Commission of a Section 309 Determination of Compliance and Request for Exceptions for rear yard requirements, reduction of ground level wind currents requirements and bulk requirements._Pursuant to the Delegation Agreement, the Planning Department or Commission will also approve those portions of the 75 Howard Project located on the unimproved triangle for consistency with the Redevelopment Plan and Design for Development.
- E. <u>LOCATION AND CUSTODIAN OF RECORDS.</u> The public hearing transcript, a copy of all letters regarding the FEIR received during the public review period, the record of proceedings including those items described in CEQA Section 21167.6(e), and other background documentation for the FEIR are located at the Planning Department, 1650 Mission Street, San Francisco. The Planning Commission Secretary, Jonas Ionin, is the custodian of records for the Planning Department and the Planning Commission.

III. SIGNIFICANT IMPACTS AND MITIGATION MEASURES

This Section sets forth the Commission's findings about the FEIR's determinations regarding significant environmental impacts and the mitigation measures proposed to address them. These findings provide the written analysis and conclusions of the Commission regarding the environmental impacts of the Project and the mitigation measures included in the FEIR and adopted by the Commission as part of the Project's approval. To avoid duplication and redundancy, and because the Commission agrees with, and hereby adopts, the conclusions in the FEIR, these findings will not repeat the analysis and conclusions in the FEIR, but instead incorporates them by reference herein and relies on them as substantial evidence supporting these findings.

In making these findings, the Commission has considered the opinions of staff and experts, other agencies and members of the public. The Commission finds that the determination of significance thresholds is a judgment decision within the discretion of the City and County of San Francisco; the significance thresholds used in the EIR are supported by substantial evidence in the record, including the expert opinion of the EIR preparers and City staff; and the significance thresholds used in the EIR provide reasonable and appropriate means of assessing the significance of the adverse environmental effects of the Project.

These findings do not attempt to describe the full analysis of each environmental impact contained in the FEIR. Instead, a full explanation of these environmental findings and conclusions can be found in the FEIR and these findings hereby incorporate by reference the discussion and analysis in the FEIR supporting the determination regarding the Project impacts and mitigation measures designed to address those impacts. In making these findings, the Commission ratifies, adopts and incorporates in these findings the determinations and conclusions of the FEIR relating to environmental impacts and mitigation measures, except to the extent any such determinations and conclusions are specifically and expressly modified by these findings.

As set forth below, the Commission adopts and incorporates all of the mitigation measures set forth in the FEIR and the attached Mitigation Monitoring and Reporting Program ("MMRP") to substantially

lessen or avoid the significant impacts of the Project. The Commission intends to adopt each of the applicable mitigation measures identified in the FEIR. Accordingly, in the event a mitigation measure recommended in the FEIR has inadvertently been omitted in these findings or the MMRP, such mitigation measure is hereby adopted and incorporated in the findings below by reference. In addition, in the event the language describing a mitigation measure set forth in these findings or the MMRP fails to accurately reflect the mitigation measures in the FEIR due to a clerical error, the language of the policies and implementation measures as set forth in the FEIR shall control. The impact numbers and mitigation measure numbers used in these findings reflect the information contained in the FEIR.

The MMRP is attached to the subject CEQA Findings motion as Exhibit 1 for case 2011.1122E. Implementation of all the mitigation measures contained in the FEIR will be included as a condition of approval for the Project. All applicable mitigation measures proposed in the FEIR are adopted and the full text of the mitigation measures is set forth in the MMRP attached as Exhibit 1 to this Motion.

A. <u>Impacts Found to be Less than Significant and Thus Requiring No Mitigation</u>. Under CEQA, no mitigation measures are required for impacts that are less than significant. (Pub. Resources Code, Section 21002; CEQA Guidelines, Section 15126.4, subd. (a)(3), 15091.) Based on substantial evidence in the whole record of this proceeding, the Commission finds that implementation of the Project will not result in any significant impacts in the following areas and that these impact areas, therefore, do not require mitigation.

The Initial Study, attached to the Draft EIR as Appendix A, found that the following potential individual and cumulative environmental effects of the Project, as fully analyzed in the IS, would be less than significant and thus require no mitigation: Population and Housing; Cultural and Paleontological Resources (Historic Architectural and Paleontological Resources only); Greenhouse Gas Emissions; Wind and Shadow (Wind only); Recreation; Public Services; Geology and Soils; Hazards and Hazardous Materials; Mineral and Energy Resources; and Agricultural and Forest Resources.

Implementation of the Project will not result in any significant impacts in the following areas as identified in the FEIR: LU-1; LU-2; C-LU-1; TR-1; TR-2; TR-3; TR-4; TR-5; TR-6; TR-7; TR-8; C-TR-2; C-TR-3; NO-4; NO-5; AQ-1; AQ-3; AQ-5; UT-1; C-UT-1; BI-2; HY-1; HY-2; C-HY-1; HWS-1; and C-WS-1. Notwithstanding the foregoing, the Commission finds that the implementation of the Improvement Measures identified in the MMRP would further reduce the less-than-significant effects of the Project in the applicable impact areas.

- B. <u>Significant Impacts That Can Be Avoided Or Reduced To A Less-Than-Significant Level Through Mitigation</u>. The FEIR identified the significant impacts listed in this Section III.B and identified mitigation measures which, if implemented, would avoid or reduce the impacts to a less-than significant level. Based on the analysis contained in the FEIR, other considerations in the record and the standards of significance, the Commission finds that implementation of all of the proposed mitigation measures discussed in this Section III.B will reduce these potentially significant impacts to a less-then-significant level:
 - Impact CP-1 and 2: Soils disturbance may impact subsurface archeological resources. Mitigation Measure M-CP-1a, M-CP-1b and M-CP-1c for archeological testing, monitoring,

data recovery and reporting, interpretation and accidental discovery would reduce this impact to less than significant

- Impact CP-3: Construction could affect unique geologic features or unique paleontological resources, if present within the Project Site. Mitigation Measure M-CP-3: Paleontological Resources Monitoring and Mitigation Program, would reduce this impact to less than significant.
- Impact C-CP-1: Disturbance of archaeological resources, if encountered during construction of the Project, in combination with other past, present, and reasonably foreseeable future projects, could make a cumulatively considerable contribution to a significant cumulative impact on archaeological resources. Mitigation Measure M-C-CP-1: Cumulative Archaeological Resources, would reduce this impact to less than significant.
- Impact NO-1 and 2: Noise and vibration from construction would be substantially greater than existing noise levels in the project vicinity and could significantly impact nearby sensitive receptors. Mitigation Measures M-NO-1a: Noise Control Measures During Pile Driving, and M-NO-1b: General Construction Noise Control Measures would reduce this impact to less than significant.
- Impact NO-3: Operation would introduce additional noise sources to the area, such as new mechanical equipment for building utilities, including ventilation equipment (HVAC equipment) and other building mechanical systems. Mitigation Measure M-NO-3: Interior Mechanical Equipment, would reduce this impact to less than significant.
- Impact C-NO-1: Construction would temporarily cause a cumulatively considerable contribution to significant noise impacts that would occur with other projects in the vicinity, including construction occurring as development is approved pursuant to implementation of the TCDP. Mitigation Measure M-C-NO-1a: Cumulative Construction Noise Control Measures, would reduce this impact to less than significant.
- Impact AQ-2: Toxic air contaminants (TACs) emitted during construction would expose sensitive receptors to substantial pollutant concentrations. Mitigation Measure M-AQ-2 would reduce this impact to less than significant.
- Impact AQ-4: Operation of the Project once constructed would lead to operational emissions. Mitigation Measures M-AQ-4a and M-AQ-4b, would reduce this impact to less than significant.
- Impact C-AQ-1: Construction and operation of the Project, in combination with past, present, and reasonably foreseeable future development in the project area, would contribute to cumulative air quality impacts. Mitigation Measures M-AQ-2, M-AQ- 4a and M-AQ-4b, would reduce this impact to less than significant.
- Impact BI-1: Construction would adversely impact birdlife, bird movement, and migration. Mitigation Measures M-BI-1a: Design Standards to Render Building Less Hazardous to Birds

and M-BI-1b: Night Lighting Minimization, and Improvement Measure I-BI-A: Tenant Education, would reduce this impact to less than significant.

- Impact C-BI-1: The Project, in combination with reasonably foreseeable future development, would result in a considerable contribution to significant cumulative impacts related to avian wildlife. Mitigation Measures M-BI-1a: Design Standards to Render Building Less Hazardous to Birds and M-BI-1b: Night Lighting Minimization, would reduce this impact to less than significant.
- Impact HZ-1: The Project would create a significant hazard to the public or the environment through either: a) the routine transport, use, or disposal of hazardous materials, or b) through reasonably foreseeable upset or accident conditions involving the release of hazardous materials into the environment. Mitigation Measures M-HZ-1a: Hazardous Building Materials Abatement, would reduce this impact to less than significant.
- C. <u>Significant And Unavoidable Environmental Impacts</u>. The Project, as approved, would have Projectspecific unavoidable significant environmental impacts as outlined herein. Where feasible, mitigation measures have been included in the FEIR and MMRP to address these impacts; however, these impacts would remain significant and unavoidable even with mitigation.
 - Impact C-TR-1: Increased traffic volumes due to the proposed Project would contribute considerably to reasonably foreseeable future cumulative traffic increases that would cause levels of service to deteriorate to unacceptable levels at the intersection of Spear and Howard Streets. Mitigation Measure M-C-TR-1 has been imposed on the Project as a result of this impact. However, as noted in the FEIR, the *TCDP Transportation Impact Study* established the feasibility of this mitigation measure as uncertain and considered mitigation to less-than-significant conditions infeasible. For this reason the *TCDP Transportation Impact Study* identified the future cumulative impacts of the Public Realm Plan at the intersection of Spear and Howard streets as significant and unavoidable.
 - Impact WS-1: The proposed Project would create new shadow in a manner that substantially affects outdoor recreation facilities or other public areas. There is no feasible mitigation measure available for this impact; although choosing the environmentally preferred alternative reduces shadow impacts.
 - Impact C-WS-1: The proposed Project, in combination with past, present, and reasonably foreseeable future projects in the project vicinity, would create new shadow in a manner that substantially affects outdoor recreation facilities or other public areas, resulting in a significant cumulative shadow impact. The Project would make a cumulatively considerable contribution to this significant cumulative shadow impact. There is no feasible mitigation measure available for this impact.

IV. Evaluation of Project Alternatives

A. <u>Alternatives Analyzed in the FEIR.</u> The FEIR analyzed three alternatives to the Original Project: the No Project Alternative, the Code Compliant Alternative and the Reduced Height Alternative.

Under the No Project Alternative, the existing legally non-conforming 550-space, 91-foot-tall, eight-level commercial parking garage on the Project Site would be retained in its current condition. The proposed new residential high rise tower would not be constructed. Assuming that the existing physical conditions of the Project area were to continue for the foreseeable future, conditions described in detail for each environmental topic in the Initial Study and in Chapter IV, Environmental Setting, Impacts, and Mitigation of the FEIR, would remain and none of the impacts associated with the Original Project would occur.

The Reduced Height Alternative would include construction of a shorter building (approximately 281 feet tall). Specifically, the Reduced Height Alternative would include about 280,430 gsf of retail uses; 5,900 gsf of retail uses; about 25,700 gsf of parking (not including loading or driveways and maneuvering spaces); and about 95,820 gsf of building services (common areas, mechanical, and storage spaces). The building developed under the Reduced Height Alternative would be about 25 stories and 281 feet tall, excluding the mechanical penthouse, and would require amendment of the City's Zoning Map to increase height limits. The Reduced Height Alternative would contain 172 market rate units (14 fewer units than under the Original Project). This alternative would also include approximately 5,900 gsf of retail use, including space for restaurant and café uses (slightly more than under the Original Project). Under the Reduced Height Alternative, a total of 159 parking spaces (16 fewer spaces than under the proposed project) would be constructed in a 25,700-gsf parking garage located on two belowgrade levels accessed from Howard Street. One parking space would be reserved for car-share vehicles and 158 parking spaces would be assigned to building residents and commercial uses. Similar to the Original Project, none of the parking spaces would be independently accessible; all vehicles would be mechanically parked by valet in stacked spaces. Similar to the Original Project, this alternative would include two loading spaces located on Basement Level 1. This alternative would also include 56-bicycle storage spaces (8 fewer than under the proposed project) located on Basement Level 1. The Reduced Height Alternative would include landscaping and paving improvements, resulting in a new 4,780 sq. ft. landscaped, publicly accessible open space at Block 3742/Lot 12 and the portion of the Steuart Street right of way south of Howard Street. As under the Original Project, on-street parking along the segment of Steuart Street south of Howard Street would be eliminated.

As under the Original Project, but to a somewhat lesser degree, the Reduced Height Alternative would still result in the following significant and unavoidable impacts: significant and unavoidable project-level land use and land use planning impacts since this alternative would not comply with the existing height limit for the Project Site, and would result in net new shadow on Rincon Park (land use and land use planning); significant and unavoidable cumulative impacts on intersection operations at Spear Street/Howard Street under 2035 cumulative conditions (transportation and circulation); and significant and unavoidable project-level and cumulative shadow impacts on Rincon Park (shadow). Similar to the Original Project, the Reduced Height Alternative would have significant, but slightly reduced, project-level shadow impacts on outdoor recreation facilities and other public areas.

The Code Compliant Alternative analyzed in the FEIR is the Project Sponsor's "preferred project" and the Project as discussed in this Motion. Under this alternative, the Project Site would remain within the 200-S Height and Bulk District as shown on Zoning Map Sheet HT01, the 220-foot

height limit specified on Map 5 (Proposed Height and Bulk Districts) in the Downtown Area Plan of the General Plan (with the 20 foot tower extension permitted pursuant to Section 263.9 of the Planning Code). This alternative would be both 13 stories and 128 feet shorter than the tower proposed under the Original Project. The Code Compliant Alternative would contain 133 market rate units (53 fewer units than under the Original Project) and approximately 5,824 gsf of retail use (slightly more than under the Original Project), including space for restaurant and café uses. The Code Compliant Alternative does not include any landscaping and paving improvements on Assessor's Block 3742/Lot 12, and that open space site would remain vacant and paved with asphalt, and would continue to be available through the City and County of San Francisco for temporary uses such as construction staging or for future development by the City. However, as under Original Project, in furtherance of the requirements of Planning Code Section 138.1, streetscape improvements would be proposed for the Steuart Street right-of-way, south of Howard Street. Under this alternative, unlike under the Original Project, Steuart Street would not be narrowed, and the turnaround bulb at the southern terminus of Steuart Street would not be eliminated. However, the sidewalks adjacent to the building would be improved pursuant to the requirements of Planning Code Section 138.1.

The Code Compliant Alternative would avoid significant and unavoidable land use impacts and would reduce shadow impacts, but not to a less-than-significant level. This alternative would result in similar transportation- related impacts compared to the Original Project. As with the Original Project, the Code Compliant Alternative would make a significant contribution to a significant and unavoidable cumulative traffic impact at the Spear Street/Howard Street intersection.

The Original Project, the No Project Alternative and the Reduced Height Alternative (including any variants), are rejected, for the reasons explained below, in favor of the preferred Project (the Code Compliant Alternative) analyzed in the FEIR.

B. ALTERNATIVES REJECTED AND REASONS FOR REJECTION

- (1) <u>No Project Alternative</u>. The No Project Alternative would not be desirable and would not meet any of the Project Sponsor's objectives. The No Project Alternative would amount to a continuation of the existing conditions at the Project Site, which is underutilized and which is currently an above-grade parking garage. The No Project Alternative is rejected in favor of the Project and is found infeasible for the following economic and social reasons:
- (a) The No Project Alternative would not meet any of the Project Sponsor's objectives.
- (b) The No Project Alternative would not provide opportunities for new sources of jobs, housing (including affordable housing through payment of the in-lieu fee), commercial uses, fees, taxes and revenues.
- (c) The Project site would remain underutilized.
- (2) <u>Original Project</u>. The Original Project is no longer the Project Sponsor's preferred project and as such would not be desirable. The Original Project is rejected in favor of the Project and is found infeasible because the Original Project would involve significant and

unavoidable project specific impacts related to land use and land use planning. This alternative would not be consistent with some of the objectives and policies of the General Plan's Urban Design Element, Downtown Area Plan, and TCDP, and it would not comply with the existing height limit for the Project Site.

- (3) <u>Reduced Height Alternative</u>. The Reduced Height Alternative would not be desirable and is not the Project Sponsor's preferred project. The Reduced Height Alternative is rejected in favor of the Project and is found infeasible because the Reduced Height Alternative would still involve significant and unavoidable project specific impacts related to land use and land use planning. At a height of 281 feet, this alternative would not be consistent with some of the objectives and policies of the General Plan's Urban Design Element, Downtown Area Plan, and TCDP, and it would not comply with the existing height limit for the Project Site.
- (4) <u>Alternatives Considered but Rejected</u>. The FEIR also identified two alternatives that were considered but rejected from further consideration, namely, the PPA design alternative and an off-site alternative. As described in the FEIR, the Planning Department did not support the design approach of the PPA design, and it was therefore excluded from further consideration. The off-site alternative was rejected from further consideration because the only other nearby site the Project Sponsor controlled was already fully developed and the Project Sponsor had no plans to acquire additional sites of a similar size in the vicinity.

V. STATEMENT OF OVERRIDING CONSIDERATIONS

Notwithstanding the significant unavoidable impacts noted above, pursuant to CEQA Section 21081and CEQA Guidelines section 15093, the Commission hereby finds, after considering the FEIR and the evidence in the record, that each of the specific overriding economic, legal, social and other benefits of the Project, as set forth below, independently and collectively outweighs the identified significant and unavoidable impacts of the Project and is an overriding consideration warranting approval of the Project. Any one of the reasons for approval cited below is sufficient to justify approval of the Project. Thus, even if a court were to conclude that not every reason is supported by substantial evidence, the Commission will stand by its determination that each individual reason is sufficient. The substantial evidence supporting the various benefits can be found in the preceding findings, which are incorporated by reference into this Section, and in the documents found in the record of these proceedings. In addition, the Commission finds that the rejected Project Alternatives are also rejected for the following specific economic, social or other considerations, in addition to the specific reasons discussed in Section III above.

The Commission further finds that, as part of the process of obtaining Project approval, all significant effects on the environment from implementation of the Project have been eliminated or substantially lessened where feasible. All applicable mitigation measures proposed in the Final EIR for the proposed Project are adopted as part of this approval action. The alternative project chosen is the environmentally preferred alternative. Furthermore, the Commission has determined that any remaining significant effects on the environment found to be unavoidable are acceptable due to the following specific overriding economic, technical, legal, social and other considerations.

The Project will have the following benefits:

- 1. The Project would add up to 133 dwelling units, of which 36 are one-bedroom units, 71 are two-bedroom units, 23 are three-bedroom units, and three are four-bedroom units, to the City's housing stock. As such, the Project promotes the objectives and policies of the General Plan by providing a range of unit types to serve a variety of needs. The Project would bring additional housing into a neighborhood that is well served by public transit on the edge of Downtown. The Project would not displace any housing because the existing structure at 75 Howard Street is an above-grade parking garage.
- 2. The Project would help secure funding for permanently affordable housing by paying a 20% in-lieu fee in accordance with the City's Affordable Inclusionary Housing Ordinance, thereby enhancing the City's affordable housing.
- 3. The Project would promote the objectives and policies of the General Plan by replacing the existing above-grade parking garage with a residential high-rise tower that is more consistent and compatible with the surrounding high-rise residential and commercial architecture. This new development will greatly enhance the character of the existing neighborhood. In addition, the removal of the above-grade parking garage and the replacement with active street frontages will improve pedestrian and neighborhood safety. By including a ground floor retail use, the Project would promote pedestrian traffic in the vicinity and provide "eyes on the street". The Project would landscape the sidewalk area surrounding the Project Site, include bike racks, and could provide limited sidewalk seating. These changes will enhance the attractiveness of the site for pedestrians and make bring this site into conformity with principles of good urban design.
- 4. By developing and maintaining space dedicated to retail use and restaurant use within the building, the Project will continue the pattern of active ground floor retail along the Steuart and Howard Street frontages and will provide services to the immediate neighborhood. The Project would also contribute to the development of the Transit Center transportation and street improvements and open space through participation in the Transit Center District Community Facilities District and payment of the Transit Center District Open Space Impact Fee and the Transit Center District Transportation and Street Improvement Fee.
- 5. The Project would construct a development that is in keeping with the scale, massing and density of other structures in the immediate vicinity.
- 6. The Project design is intended to meet, and the Project Sponsor intends to seek, a LEED Platinum certification from the U.S. Green Building Council.
- 7. The Project's innovative design furthers Housing Element Policy 11.1, which provides that "The City should continue to improve design review to ensure that the review process results in good design that complements existing character."
- 8. The Project will create temporary construction jobs and permanent jobs in the retail sector. These jobs will provide employment opportunities for San Francisco residents, promote the City's role as a commercial center, and provide additional payroll tax revenue to the City.

- 9. The Project will revitalize the Project Site and the surrounding neighborhood. The replacement of 550 above-grade parking spaces with 100 below-grade spaces will bring the site into greater conformity with current Planning Code and urban design principles.
- 10. The Project will substantially increase the assessed value of the Project Site, resulting in corresponding increases in tax revenue to the City.

DECISION

That based upon the Record, the submissions by the Applicant, the staff of the Department and other interested parties, the oral testimony presented to this Commission at the public hearings, and all other written materials submitted by all parties, the Commission hereby adopts the foregoing CEQA Findings and the Mitigation Monitoring and Reporting Program attached hereto as Exhibit 1.

I hereby certify that the foregoing Motion was ADOPTED by the Planning Commission on Thursday, September 3, 2015.

Jonas Ionin Commission Secret AYES:	tary Antonini, Fong, Hillis, Richard, Johnson
NAYS:	WU
ABSENT:	Moore (recused)
ADOPTED:	September 3, 2015

Г

MITIGATION MONITORING AND REPORTING PROGRAM FOR THE 75 HOWARD STREET PROJECT (Includes Text for Adopted Mitigation Measures and Improvement Measures)					
MEASURES ADOPTED AS CONDITIONS OF APPROVAL	Responsibility for Implementation	Schedule	Monitoring/Report ing Actions and Responsibility	Status/Date Completed	
MITIGATION MEASURES FOR THE 75 HOWARD STREET PROJECT					
Cultural Resources (Archaeological Resources) Mitigation Measures					
M-CP-1a: Archaeological Testing, Monitoring, Data Recovery and Reporting					
Based on a reasonable presumption that archaeological resources may be present within the project site, the following measures shall be undertaken to avoid any potentially significant adverse effect from the proposed project on buried or submerged historical resources. The project sponsor shall retain the services of an archaeological consultant from the pool of qualified archaeological consultants maintained by the Planning Department archaeologist. The archaeological consultant shall undertake an archaeological testing program as specified herein. In addition, the consultant shall be available to conduct an archaeological monitoring and/or data recovery program if required pursuant to this measure. The archaeological consultant's work shall be conducted in accordance with this measure at the direction of the Environmental Review Officer (ERO). All plans and reports prepared by the consultant as specified herein shall be submitted first and directly to the ERO for review and comment, and shall be considered draft reports subject to revision until final approval by the ERO. Archaeological monitoring and/or data recovery programs required by this measure could suspend construction of the project for up to a maximum of four weeks. At the direction of the ERO, the suspension of construction can be extended beyond four weeks only if such a suspension is the only feasible means to reduce to a less than significant level potential effects on a significant archaeological resource as defined in CEQA Guidelines Sect. 15064.5 (a) and (c).	Project sponsor to retain qualified professional archaeologist from the pool of archaeological consultants maintained by the Planning Department.	Prior to commencement of soil-disturbing activities, submittal of all plans and reports for approval by the ERO.	The archaeological consultant shall undertake an archaeological testing program as specified herein. (See below regarding archaeological consultant's reports).	Considered complete when project sponsor retains a qualified professional archaeological consultant.	
Consultation with Descendant Communities On discovery of an archaeological site associated with descendant Native Americans or the Overseas Chinese an appropriate representative of the descendant group and the ERO shall be contacted. The representative of the descendant group shall be given the opportunity to monitor archaeological field investigations of the site and to consult with ERO regarding appropriate archaeological treatment of the site, of recovered data from the site, and, if applicable, any interpretative treatment of the associated archaeological site. A copy of the Final Archaeological Resources Report shall be provided to the representative of the descendant group.	Project sponsor/archaeological consultant	For the duration of soil- disturbing activities.	Project sponsor/archaeological consultant shall contact the ERO and descendant group representative upon discovery of an archaeological site associated with descendant Native Americans or the Overseas Chinese. The representative of the descendant group shall be given the opportunity to monitor archaeological field investigations on the	Considered complete upon submittal of Final Archaeological Resources Report.	

MITIGATION MONITORING AND REPORTING PROGRAM FOR THE 75 HOWARD STREET PROJECT (Includes Text for Adopted Mitigation Measures and Improvement Measures)					
MEASURES ADOPTED AS CONDITIONS OF APPROVAL	Responsibility for Implementation	Schedule	Monitoring/Report ing Actions and Responsibility	Status/Date Completed	
Archaeological Testing Program The archaeological consultant shall prepare and submit to the ERO for review and approval an archaeological testing plan (ATP). The archaeological testing program shall be conducted in accordance with the approved ATP. The ATP shall identify the property types of the expected archaeological resource(s) that potentially could be adversely affected by the proposed project, the testing method to be used, and the locations recommended for testing. The purpose of the archaeological testing program will be to determine to the extent possible the presence or absence of archaeological resources and to identify and to evaluate whether any archaeological resource encountered on the site constitutes an historical resource under CEQA. At the completion of the archaeological testing program, the archaeological testing program the archaeological consultant finds that significant archaeological resources may be present, the ERO in consultation with the archaeological consultant	Project sponsor/Archaeological consultant at the direction of the ERO. Project sponsor/Archaeological consultant in consultation with the ERO.	Prior to any excavation, site preparation or construction and prior to testing, an ATP is to be submitted to and approved by the ERO. At the completion of the archaeological testing program.	site and consult with the ERO regarding appropriate archaeological treatment of the site, of recovered data from the site, and, if applicable, any interpretative treatment of the associated archaeological site. Archaeological Consultant shall prepare a Final Archaeological Resources Report in consultation with the ERO (per below). A copy of this report shall be provided to the ERO and the representative of the descendant group. Archaeological consultant to undertake ATP in consultation with ERO. Archaeological consultant to submit results of testing, and if significant archaeological resources may be present, in consultation with ERO, determine whether	Considered complete with approval of ATP by ERO and on finding by ERO that ATP is implemented. Considered complete on submittal to ERO of report on ATP	

	MITIGATION MONITORING AND REPORTING PROGRAM FOR THE 75 HOWARD STREET PROJECT (Includes Text for Adopted Mitigation Measures and Improvement Measures)					
	MEASURES ADOPTED AS CONDITIONS OF APPROVAL	Responsibility for Implementation	Schedule	Monitoring/Report ing Actions and Responsibility	Status/Date Completed	
undert an arc archae propos A) B) <u>Archae</u> If the l archae	 letermine if additional measures are warranted. Additional measures that may be taken include additional archaeological testing, archaeological monitoring, and/or haeological data recovery program. If the ERO determines that a significant sological resource is present and that the resource could be adversely affected by the sed project, at the discretion of the project sponsor either: The proposed project shall be re-designed so as to avoid any adverse effect on the significant archaeological resource; or A data recovery program shall be implemented, unless the ERO determines that the archaeological resource is of greater interpretive than research significance and that interpretive use of the resource is feasible. 	Project sponsor, and project archaeological consultant, in consultation with the ERO.	The archaeological consultant, project sponsor, and ERO shall meet prior to commencement of soils- disturbing activities. If ERO determines that archaeological monitoring is necessary, monitor throughout all soils-disturbing activities.	additional measures are warranted. If significant archaeological resources are present and may be adversely affected, project sponsor, at its discretion, may elect to redesign the project, or implement data recovery program, unless ERO determines the archaeological resource is of greater interpretive than research significance and that interpretive use is feasible. If required, Archaeological Consultant to prepare AMP in consultation with the ERO. Project sponsor, project archaeological monitor, and project sponsor's contractors shall implement the AMP, if required by the ERO.	findings. Considered complete on approval of AMP by ERO; submittal of report regarding findings of AMP; and finding by ERO that AMP is implemented.	

MITIGATION MONITORING AND REPORTING PROGRAM FOR THE 75 HOWARD STREET PROJECT (Includes Text for Adopted Mitigation Measures and Improvement Measures)						
MEASURES ADOPTED AS CONDITIONS OF APPROVAL	Responsibility for Implementation	Schedule	Monitoring/Report ing Actions and Responsibility	Status/Date Completed		
alert for evidence of the presence of the expected resource(s), of how to identify the evidence of the expected resource(s), and of the appropriate protocol in the event of apparent discovery of an archaeological resource;						
• The archaeological monitor(s) shall be present on the project site according to a schedule agreed upon by the archaeological consultant and the ERO until the ERO has, in consultation with project archaeological consultant, determined that project construction activities could have no effects on significant archaeological deposits;						
• The archaeological monitor shall record and be authorized to collect soil samples and artifactual/ecofactual material as warranted for analysis;						
• If an intact archaeological deposit is encountered, all soils-disturbing activities in the vicinity of the deposit shall cease. The archaeological monitor shall be empowered to temporarily redirect demolition/excavation/pile driving/construction activities_and equipment until the deposit is evaluated. If in the case of pile driving activity (foundation, shoring, etc.), the archaeological monitor has cause to believe that the pile driving activity may affect an archaeological resource, the pile driving activity shall be terminated until an appropriate evaluation of the resource has been made in consultation with the ERO. The archaeological deposit. The archaeological consultant shall immediately notify the ERO of the encountered archaeological deposit, and present the findings of this assessment to the ERO.	Project sponsor and project archaeological consultant, in consultation with ERO.	Upon determination by the ERO that an ADRP is required.	If required, Archaeological consultant to prepare an ADRP in consultation with			
Whether or not significant archaeological resources are encountered, the archaeological consultant shall submit a written report of the findings of the monitoring program to the ERO.			the ERO.			
Archaeological Data Recovery Program						
If the ERO, in consultation with the archaeological consultant, determines that archaeological data recovery programs shall be implemented, the archaeological data recovery program shall be conducted in accord with an archaeological data recovery plan (ADRP). The archaeological consultant, project sponsor, and ERO shall meet and consult on the scope of the ADRP prior to preparation of a draft ADRP. The archaeological consultant shall submit a draft ADRP to the ERO. The ADRP shall identify how the				Considered complete on submittal of ADRP to ERO.		

MITIGATION MONITORI THE 75 HOV (Includes Text for Adopted Miti	VARD STREET PR	OJECT		
MEASURES ADOPTED AS CONDITIONS OF APPROVAL	Responsibility for Implementation	Schedule	Monitoring/Report ing Actions and Responsibility	Status/Date Completed
proposed data recovery program will preserve the significant information the archaeological resource is expected to contain. That is, the ADRP will identify what scientific/historical research questions are applicable to the expected resource, what data classes the resource is expected to possess, and how the expected data classes would address the applicable research questions. Data recovery, in general, should be limited to the portions of the historical property that could be adversely affected by the proposed project. Destructive data recovery methods shall not be applied to portions of the archaeological resources if nondestructive methods are practical.				
The scope of the ADRP shall include the following elements:				
• <i>Field Methods and Procedures.</i> Descriptions of proposed field strategies, procedures, and operations.				
• <i>Cataloguing and Laboratory Analysis.</i> Description of selected cataloguing system and artifact analysis procedures.				
• <i>Discard and Deaccession Policy</i> . Description of and rationale for field and post-field discard and deaccession policies.	Project sponsor and	In the event human remains and/or funerary objects are encountered.		
• <i>Interpretive Program.</i> Consideration of an on-site/off-site public interpretive program during the course of the archaeological data recovery program.	project archaeological consultant, in consultation with the	objects are encountered.		
• <i>Security Measures</i> . Recommended security measures to protect the archaeological resource from vandalism, looting, and non-intentionally damaging activities.	San Francisco Coroner, NAHC and MLD.			
• <i>Final Report</i> . Description of proposed report format and distribution of results.				
• <i>Curation.</i> Description of the procedures and recommendations for the curation of any recovered data having potential research value, identification of appropriate curation facilities, and a summary of the accession policies of the curation facilities.			Archaeological consultant/ Archaeological monitor/project sponsor or contractor to contact San Francisco County Coroner.	
Human Remains and Associated or Unassociated Funerary Objects	Project sponsor and project archaeological consultant, in	If applicable, after completion of archaeological data recovery, inventorying,	Implement regulatory requirements, if applicable, regarding discovery of Native American human remains and	

Г

MITIGATION MONITORING AND REPORTING PROGRAM FOR THE 75 HOWARD STREET PROJECT (Includes Text for Adopted Mitigation Measures and Improvement Measures)						
MEASURES ADOPTED AS CONDITIONS OF APPROVAL	Responsibility for Implementation	Schedule	Monitoring/Report ing Actions and Responsibility	Status/Date Completed		
The treatment of human remains and of associated or unassociated funerary objects discovered during any soils disturbing activity shall comply with applicable State and Federal laws. This shall include immediate notification of the Coroner of the City and County of San Francisco and in the event of the Coroner's determination that the human remains are Native American remains, notification of the California State Native American Heritage Commission (NAHC) who shall appoint a Most Likely Descendant (MLD) (Pub. Res. Code Sec. 5097.98). The archaeological consultant, project sponsor, and MLD shall make all reasonable efforts to develop an agreement for the treatment of, with appropriate dignity, human remains and associated or unassociated funerary objects (CEQA Guidelines. Sec. 15064.5(d)). The agreement should take into consideration the appropriate excavation, removal, recordation, analysis, custodianship, curation, and final disposition of the human remains and associated or unassociated funerary objects.	consultation with ERO Archaeological consultant at the direction of the ERO	analysis and interpretation. If applicable, upon approval of FARR by ERO.	associated/unassociated funerary objects. Contact Archaeological consultant and ERO. If applicable, Archaeological consultant to submit a Draft FARR to ERO. Archaeological Consultant to distribute FARR.	Considered complete on notification of the San Francisco County Coroner and NAHC, if necessary.		
Final Archaeological Resources Report						
The archaeological consultant shall submit a Draft Final Archaeological Resources Report (FARR) to the ERO that evaluates the historical significance of any discovered archaeological resource and describes the archaeological and historical research methods employed in the archaeological testing/monitoring/data recovery program(s) undertaken. Information that may put at risk any archaeological resource shall be provided in a separate removable insert within the final report.				Considered complete on submittal of		
Once approved by the ERO, copies of the FARR shall be distributed as follows: California Archaeological Site Survey Northwest Information Center (NWIC) shall receive one (1) copy and the ERO shall receive a copy of the transmittal of the FARR to the NWIC. The Environmental Planning division of the Planning Department shall receive one bound, one unbound and one unlocked, searchable PDF copy on CD of the FARR along with copies of any formal site recordation forms (CA DPR 523 series) and/or documentation for nomination to the National Register of Historic Places/California Register of Historical Resources. In instances of high public interest in or the high interpretive value of the resource, the ERO may require a different final report content, format, and distribution than that presented above.				FARR and approval by ERO. Considered complete when Archaeological consultant to provide written certification to ERO that required FARR distribution		

MITIGATION MONITORING AND REPORTING PROGRAM FOR THE 75 HOWARD STREET PROJECT (Includes Text for Adopted Mitigation Measures and Improvement Measures)						
MEASURES ADOPTED AS CONDITIONS OF APPROVAL	Responsibility for Implementation	Schedule	Monitoring/Report ing Actions and Responsibility	Status/Date Completed		
				has been completed.		
M-CP-1b: Interpretation	Project sponsor and	Prior to issuance of final	Archaeological consultant	Considered		
Based on a reasonable presumption that archaeological resources may be present within the project site, and to the extent that the potential significance of some such resources is premised on California Register of Historic Resources Criteria 1 (Events), 2 (Persons), and/or 3 (Design/Construction), the following measure shall be undertaken to avoid any potentially significant adverse effect from the proposed project on buried or submerged historical resources.	archaeological consultant, in consultation with ERO.	certificate of occupancy.	shall develop a feasible, resource-specific program for post-recovery interpretation of resources. All plans and recommendations for	complete upon installation of approved interpretation program.		
The project sponsor shall implement an approved program for interpretation of resources. The project sponsor shall retain the services of a qualified archaeological consultant having expertise in California urban historical and marine archaeology. The archaeological consultant shall develop a feasible, resource-specific program for post-recovery interpretation of resources. The particular program for interpretation of artifacts that are encountered within the project site will depend upon the results of the data recovery program and will be the subject of continued discussion between the ERO, consulting archaeologist, and the project sponsor. Such a program may include, but is not limited to, any of the following (as outlined in the ARDTP): surface commemoration of the original location of resources; display of resources and associated artifacts (which may offer an underground view to the public); display of interpretive materials such as graphics, photographs, video, models, and public art; and academic and popular publication of the results of the data recovery.			interpretation by the Archaeological consultant shall be submitted first and directly to the ERO for review and comment, and shall be considered draft reports subject to revision until deemed final by ERO. ERO to approve final interpretation program. Project sponsor to implement an approved for interpretation program.			
The archaeological consultant's work shall be conducted at the direction of the ERO, and in consultation with the project sponsor. All plans and recommendations for interpretation by the consultant shall be submitted first and directly to the ERO for review and comment, and shall be considered draft reports subject to revision until final approval by the ERO.						
M-CP-1c: Accidental Discovery	Drojaat an or t-					
The following mitigation measure is required to avoid any potential adverse effect from the proposed project on accidentally discovered buried or submerged historical resources as defined in CEQA Guidelines Section 15064.5(a)(c). The project sponsor shall distribute the Planning Department archaeological resource "ALERT" sheet to the project prime contractor; to any project subcontractor (including demolition, excavation, grading,	Project sponsor to prepare "ALERT" sheet and provide signed affidavit from project contractor, subcontractor(s) and	Prior to any soil- disturbing activities.	Project sponsor to provide signed affidavit from project contractor, subcontractor(s) and utilities firm(s) to the ERO	Considered complete upon submission of affidavit regarding distribution of		

MITIGATION MONITORING AND REPORTING PROGRAM FOR THE 75 HOWARD STREET PROJECT (Includes Text for Adopted Mitigation Measures and Improvement Measures)						
MEASURES ADOPTED AS CONDITIONS OF APPROVAL	Responsibility for Implementation	Schedule	Monitoring/Report ing Actions and Responsibility	Status/Date Completed		
foundation, pile driving, etc. firms); or utilities firm involved in soils disturbing activities within the project site. Prior to any soils disturbing activities being undertaken, each contractor is responsible for ensuring that the "ALERT" sheet is circulated to all field personnel including, machine operators, field crew, pile drivers, supervisory personnel, etc. The project sponsor shall provide the ERO with a signed affidavit from the responsible parties (prime contractor, subcontractor(s), and utility firm(s)) to the ERO confirming that all field personnel have received copies of the Alert Sheet.	utilities firm(s) stating that all field personnel have received copies of the "ALERT" sheet		stating that all field personnel have received copies of the "ALERT" sheet.	Alert sheet.		
Should any indication of an archaeological resource be encountered during any soils disturbing activity of the project, the project Head Foreman and/or project sponsor shall immediately notify the ERO and shall immediately suspend any soils disturbing activities in the vicinity of the discovery until the ERO has determined what additional measures should be undertaken.	Project sponsor and project contractor's Head Foreman	During soil-disturbing activities.	Upon potential resource discovery, the project Head Foreman and/or project sponsor shall immediately notify the ERO and shall immediately suspend any soils disturbing activities in the vicinity of the	Upon resource discovery, suspension of work and contact of ERO.		
If the ERO determines that an archaeological resource may be present within the project site, the project sponsor shall retain the services of an archaeological consultant from the pool of qualified archaeological consultants maintained by the Planning Department archaeologist. The archaeological consultant shall advise the ERO as to whether the discovery is an archaeological resource, retains sufficient integrity, and is of potential scientific/historical/cultural significance. If an archaeological resource is present, the archaeological consultant shall identify and evaluate the archaeological resource. The archaeological consultant shall make a recommendation as to what action, if any, is warranted. Based on this information, the ERO may require, if warranted, specific additional measures to be implemented by the project sponsor.	Project sponsor and archaeological consultant	When determined necessary by the ERO.	discovery. ERO to determine if additional measures are necessary to implement.	Considered complete upon retention by the project sponsor of an archaeological consultant from the pool of qualified archaeological consultants maintained by the Planning		
Measures might include: preservation in situ of the archaeological resource; an archaeological monitoring program; or an archaeological testing program. If an archaeological monitoring program or archaeological testing program is required, it shall be consistent with the Planning Department division guidelines for such programs. The ERO may also require that the project sponsor immediately implement a site security program if the archaeological resource is at risk from vandalism, looting, or other damaging actions.		When determined necessary by the ERO.		Department archaeologist.		

MITIGATION MONITORING AND REPORTING PROGRAM FOR THE 75 HOWARD STREET PROJECT (Includes Text for Adopted Mitigation Measures and Improvement Measures)							
MEASURES ADOPTED AS CONDITIONS OF APPROVAL	Responsibility for Implementation	Schedule	Monitoring/Report ing Actions and Responsibility	Status/Date Completed			
The project archaeological consultant shall submit a FARR to the ERO that evaluates the historical significance of any discovered archaeological resource and describing the archaeological and historical research methods employed in the archaeological monitoring/data recovery program(s) undertaken. Information that may put at risk any archaeological resource shall be provided in a separate removable insert within the final report. Copies of the Draft FARR shall be sent to the ERO for review and approval. Once approved by the ERO, copies of the FARR shall be distributed as follows: California Archaeological Site Survey Northwest Information Center (NWIC) shall receive one (1) copy and the ERO shall receive a copy of the transmittal of the FARR to the NWIC. The Environmental Planning division of the Planning Department shall receive one bound copy, one unbound copy and one unlocked, searchable PDF copy on CD three copies of the FARR along with copies of any formal site recordation forms (CA DPR 523 series) and/or documentation for nomination to the National Register of Historic Places/California Register of Historical Resources. In instances of high public interest or interpretive value, the ERO may require a different final report content, format, and distribution than that presented above.	Project sponsor and archaeological consultant Project sponsor and archaeological consultant	When determined necessary by the ERO.	Archaeological consultant to prepare draft and FARR, and to submit FARR to ERO for review final FARR. Once FARR approved by ERO, project sponsor /archaeological consultant to ensure distribution of FARR.	Considered complete upon ERO approval of FARR. Considered complete upon ERO approval of FARR.			
M-CP-3: Paleontological Resources Monitoring and Mitigation Program. The project sponsor shall retain the services of a qualified paleontological consultant having expertise in California paleontology to design and implement a Paleontological Resources Monitoring and Mitigation Program (PRMMP). The PRMMP shall include a description of when and where construction monitoring would be required; emergency discovery procedures; sampling and data recovery procedures; procedure for the preparation, identification, analysis, and curation of fossil specimens and data recovered; preconstruction coordination procedures; and procedures for reporting the results of the monitoring program. The PRMMP shall be consistent with the Society for Vertebrate Paleontology Standard Guidelines for the mitigation of construction-related adverse impacts to paleontological resources and the requirements of the designated repository for any fossils collected. During construction, earth-moving activities shall be monitored by a qualified paleontological consultant having expertise in California paleontology in the areas where these activities have the potential to disturb previously undisturbed native sediment or sedimentary rocks. Monitoring need not be conducted in areas where the ground has been	Project sponsor to retain appropriately qualified paleontological consultant to prepare PRMMP, carry out monitoring, and reporting, if required.	Prior to and during construction.	ERO to approve final PRMMP.	Considered complete upon approval of final PRMMP.			

MITIGATION MONITORI THE 75 HOV (Includes Text for Adopted Miti	VARD STREET PR	OJECT		
MEASURES ADOPTED AS CONDITIONS OF APPROVAL	Responsibility for Implementation	Schedule	Monitoring/Report ing Actions and Responsibility	Status/Date Completed
 previously disturbed, in areas of artificial fill, in areas underlain by nonsedimentary rocks, or in areas where exposed sediment would be buried, but otherwise undisturbed. The consultant's work shall be conducted in accordance with this measure and at the direction of the City's ERO. Plans and reports prepared by the consultant shall be submitted first and directly to the ERO for review and comment, and shall be considered draft reports subject to revision until final approval by the ERO. Paleontological monitoring and/or data recovery programs required by this measure could suspend construction of the proposed project for as short a duration as reasonably possible and in no event for more than a maximum of four weeks. At the direction of the ERO, the suspension of construction can be extended beyond four weeks only if such a suspension is the only feasible means to reduce potential effects on a significant paleontological resource as previously defined to a less-than-significant level. M-C-CP-1: Cumulative Archaeological Resources With implementation of Mitigation Measure M-CP-1a: Archaeological Testing, Monitoring, Data Recovery and Reporting; Mitigation Measure M-CP-1b: Interpretation; and Mitigation Measure M-CP-1c: Accidental Discovery, the proposed project's contribution to cumulative impacts would not be cumulatively considerable. 	The project paleontological consultant to consult with the ERO as indicated. Project sponsor and archaeological consultant	Prior to and during construction, if required. When determined necessary by the ERO.	Consultant shall provide brief monthly reports to ERO during monitoring or as identified in the PRMMP, and notify the ERO immediately if work should stop for data recovery during monitoring. The ERO to review and approve the final documentation as established in the PRMMP. Archaeological consultant to prepare drafts to ERO for review final.	Considered complete on approval of final documentation by ERO.
Transportation and Circulation Mitigation Measures				
M-C-TR-1: Modifications to the Intersection of Spear and Howard Streets				
If changes to the current configuration of Spear Street were to be implemented as part of the TCDP Public Realm Plan, configuration of the northbound and southbound approaches along Spear Street shall be modified to incorporate left-turn-only lanes and minor adjustments to the traffic signal timings at the intersection of Spear and Howard streets.	Project sponsor in consultation with Department of Public Works (DPW), San Francisco Municipal Transit Agency (SFMTA), and the Planning Department.	Prior to project finalization, if required.	Project sponsor to consult with and request Planning Department, DPW, and SFMTA, to consider reconfiguration of Steuart Street as part of the TCDP Public Realm Plan.	Considered complete upon requests made by project sponsor for reconfiguration of Steuart Street as part of the TCDP Public Realm Plan.

MITIGATION MONITORING AND REPORTING PROGRAM FOR THE 75 HOWARD STREET PROJECT (Includes Text for Adopted Mitigation Measures and Improvement Measures)						
MEASURES ADOPTED AS CONDITIONS OF APPROVAL Responsibility for Implementation Schedule Responsibility Schedule Responsibility						

MITIGATION MONITORING AND REPORTING PROGRAM FOR THE 75 HOWARD STREET PROJECT (Includes Text for Adopted Mitigation Measures and Improvement Measures)						
MEASURES ADOPTED AS CONDITIONS OF APPROVAL	Responsibility for Implementation	Schedule	Monitoring/Report ing Actions and Responsibility	Status/Date Completed		
Noise Mitigation Measures						
 M-NO-1a: Noise Control Measures During Pile Driving [TCDP EIR M-NO-2a] A set of site-specific noise attenuation measures shall be completed under the supervision of a qualified acoustical consultant. These attenuation measures shall include as many of the following control strategies, and any other effective strategies, as feasible: The project sponsor shall require the construction contractor to erect temporary plywood noise barriers along the boundaries of the project site to shield potential sensitive receptors and reduce noise levels; The project sponsor shall require the construction contractor to implement "quiet" pile-driving technology (such as predrilling of piles, sonic pile drivers, and the use of more than one pile driver to shorten the total pile driving duration), where feasible, in consideration of geotechnical and structural requirements and conditions; The project sponsor shall require the construction contractor to monitor the effectiveness of noise attenuation measures by taking noise measurement; and The project sponsor shall require that the construction contractor limit pile driving activity to result in the least disturbance to neighboring uses. 	Project sponsor, construction contractor(s), and qualified acoustical consultant.	Prior to receiving building permit, incorporate feasible practices identified in M- NO-1a, under the supervision of a qualified acoustical consultant, into the construction contract agreement documents. Control practices should be implemented throughout the pile driving duration.	Project sponsor to submit to Planning Department and Department of Building Inspection (DBI) documentation of compliance of implemented control practices that show construction contractor agreement with specified practices.	Considered complete upon submittal of documentation incorporating identified practices.		
 M-NO-1b: General Construction Noise Control Measures [TCDP EIR M-NO-2b] To ensure that project noise from construction activities is minimized to the maximum extent feasible, the project sponsor shall undertake the following: The project sponsor shall require the general contractor to ensure that equipment and trucks used for project construction utilize the best available noise control techniques (e.g., improved mufflers, equipment redesign, use of intake silencers, ducts, engine enclosures and acoustically-attenuating shields or shrouds, wherever feasible). The project sponsor shall require the general contractor to locate stationary noise sources (such as compressors) as far from adjacent or nearby sensitive receptors as possible, to muffle such noise sources, and to construct barriers around such sources and/or the construction site, which could reduce construction noise by as much as five dBA. To further reduce noise, the contractor shall locate stationary equipment in pit areas or excavated areas, if feasible. The project sponsor shall require the general contractor to use impact tools (e.g., 	Project sponsor and construction contractor(s)	Prior to the issuance of the building permit, along with the submission of construction documents, the project sponsor shall submit to the Planning Department and DBI a list of measures to respond to and track complaints pertaining to construction noise.	Project sponsor to submit to Planning Department and DBI construction a list of measures to respond to and track complaints pertaining to noise. Project sponsor to provide copies of contract documents to Planning Department that show construction contractor agreement with specified practices.	Considered complete upon submittal of contract documents incorporating identified practices.		

MITIGATION MONITORING AND REPORTING PROGRAM FOR THE 75 HOWARD STREET PROJECT (Includes Text for Adopted Mitigation Measures and Improvement Measures)						
MEASURES ADOPTED AS CONDITIONS OF APPROVAL	Responsibility for Implementation	Schedule	Monitoring/Report ing Actions and Responsibility	Status/Date Completed		
 jack hammers, pavement breakers, and rock drills) that are hydraulically or electrically powered wherever possible to avoid noise associated with compressed air exhaust from pneumatically powered tools. Where use of pneumatic tools is unavoidable, an exhaust muffler on the compressed air exhaust shall be used, along with external noise jackets on the tools, which could reduce noise levels by as much as 10 dBA. The project sponsor shall include noise control requirements in specifications provided to construction contractors. Such requirements could include, but not be limited to, performing all work in a manner that minimizes noise to the extent feasible; use of equipment with effective mufflers; undertaking the most noisy activities during times of least disturbance to surrounding residents and occupants, as feasible; and selecting haul routes that avoid residential buildings inasmuch as such routes are otherwise feasible. Prior to the issuance of the building permit, along with the submission of construction noise. These measures shall include (1) a procedure and phone numbers for notifying DBI, the Department of Public Health, and the Police Department (during regular construction hours and off-hours); (2) a sign posted on-site describing noise complaint procedures and a complaint hotline number that shall be answered at all times during construction; (3) designation of an on-site construction complaint and enforcement manager for the project; and (4) notification of meighboring residents and non-residential building managers within 300 feet of the project construction area at least 30 days in advance of extreme noise generating activities (defined as activities generating noise levels of 90 dBA or greater) about the estimated duration of the activity. 						

MITIGATION MONITORING AND REPORTING PROGRAM FOR THE 75 HOWARD STREET PROJECT (Includes Text for Adopted Mitigation Measures and Improvement Measures)						
MEASURES ADOPTED AS CONDITIONS OF APPROVAL	Responsibility for Implementation	Schedule	Monitoring/Report ing Actions and Responsibility	Status/Date Completed		
• M-NO-3: Interior Mechanical Equipment [from TCDP EIR M-NO-1e] The project sponsor shall require that effects of mechanical equipment noise on adjacent and nearby noise-sensitive uses be evaluated by a qualified acoustical consultant and that control of mechanical noise, as specified by the acoustical consultant, be incorporated into the final project design of new buildings to achieve the maximum feasible reduction of building equipment noise, consistent with <i>Building Code</i> and Noise Ordinance requirements and CEQA thresholds, such as through the use of fully noise-insulated enclosures around rooftop equipment and/or incorporation of mechanical equipment into intermediate building floor(s).	Project sponsor and qualified acoustical consultant	Prior to building permit issuance, a qualified acoustical consultant shall confirm that the final project design achieves the maximum feasible reduction of building equipment noise to minimize effects of the proposed project's mechanical equipment noise on adjacent and nearby noise-sensitive uses.	Project sponsor shall submit verification to the Planning Department and DBI from a qualified acoustical consultant that recommend measures to reduce noise effects from mechanical equipment noise have been implemented into the final project design.	Considered complete upon submittal of confirmation from acoustical consultant that measures have been incorporated into the final project design.		
M-C-NO-1a: Cumulative Construction Noise Control Measures [TCDP EIR M-C-NO] The project sponsor shall cooperate with and participate in any City-sponsored construction noise control program for the Transit Center District Plan area or other City-sponsored areawide program developed to reduce potential effects of construction noise in the project vicinity. Elements of such a program could include a community liaison program to inform residents and building occupants of upcoming construction activities, staggering of construction schedules so that particularly noisy phases of work do not overlap at nearby project sites, and, potentially, noise and/or vibration monitoring during construction activities that are anticipated to be particularly disruptive.	Project sponsor and project construction contractor(s)	Prior to and during project construction activities of the proposed project, and ongoing during building occupancy for the duration of construction activities within the Transit Center District Plan Area.	Project sponsor shall participate in any City- sponsored construction noise control program, if necessary, and implement applicable elements as a result of such program.	Considered complete upon submittal of contract documents to the Planning Department and submittal of documentation designating compliance with City-sponsored construction control program.		
Air Quality Mitigation Measures						
M-AQ-2 – Construction Emissions Minimization [TCDP EIR M- AQ-5] A. Construction Emissions Minimization Plan. Prior to issuance of a	Project sponsor and construction contractor(s) shall	Prior to the commencement of construction activities,	Project sponsor/contractor to submit a Construction Emissions Minimization	Considered complete upon ERO/Planning		

MITIGATION MONITORING AND REPORTING PROGRAM FOR THE 75 HOWARD STREET PROJECT (Includes Text for Adopted Mitigation Measures and Improvement Measures)						
MEASURES ADOPTED AS CONDITIONS OF APPROVAL	Responsibility for Implementation	Schedule	Monitoring/Report ing Actions and Responsibility	Status/Date Completed		
 construction permit, the project sponsor shall submit a Construction Emissions Minimization Plan (Plan) to the Environmental Review Officer (ERO) for review and approval by an Environmental Planning Air Quality Specialist. The Plan shall detail project compliance with the following requirements: 1. All off-road equipment greater than 25 horsepower (hp) and operating for more than 20 total hours over the entire duration of construction activities shall meet the following requirements: a) Where access to alternative sources of power are available, portable diesel engines shall be prohibited; b) All off-road equipment shall have: i. Engines that meet or exceed either U.S. Environmental Protection Agency (USEPA) or California Air Resources Board (ARB) Tier 2 off-road emission standards, and ii. Engines that are retrofitted with an ARB Level 3 Verified Diesel Emissions Control Strategy (VDECS). c) Exceptions: i. Exceptions to A(1)(a) may be granted if the project sponsor has submitted information providing evidence to the satisfaction of the ERO that an alternative source of power is limited or infeasible at the project sirc with A(1)(b) for onsite power generation. ii. Exceptions to A(1)(b) for onsite power generation. <lii< td=""><td>prepare and implement Construction Emissions Minimization Plan.</td><td>the project sponsor must certify (1) compliance with the Plan, and (2) all applicable requirements of the Plan have been incorporated into contract specifications. The Plan shall be kept on site and available for review. A sign shall be posted at the perimeter of the construction site indicating the basic requirements of the Plan and where copies of the Plan are available to the public for review.</td><td>Plan. Monthly reports shall be submitted to the ERO indicating the construction phase and off-road equipment information used during each phase. For off-road equipment using alternative fuels, reporting shall include the actual amount of alternative fuel used. Within six months of the completion of construction activities, the project sponsor shall submit to the ERO a final report summarizing construction activities. The final report shall indicate the start and end dates and duration of each construction phase. In addition, for off-road equipment using alternative fuels, reporting shall include the actual amount of alternative fuel used.</td><td>Department review and approval of Construction Emissions Minimization Plan or alternative measures that achieve the same emissions reduction.</td></lii<>	prepare and implement Construction Emissions Minimization Plan.	the project sponsor must certify (1) compliance with the Plan, and (2) all applicable requirements of the Plan have been incorporated into contract specifications. The Plan shall be kept on site and available for review. A sign shall be posted at the perimeter of the construction site indicating the basic requirements of the Plan and where copies of the Plan are available to the public for review.	Plan. Monthly reports shall be submitted to the ERO indicating the construction phase and off-road equipment information used during each phase. For off-road equipment using alternative fuels, reporting shall include the actual amount of alternative fuel used. Within six months of the completion of construction activities, the project sponsor shall submit to the ERO a final report summarizing construction activities. The final report shall indicate the start and end dates and duration of each construction phase. In addition, for off-road equipment using alternative fuels, reporting shall include the actual amount of alternative fuel used.	Department review and approval of Construction Emissions Minimization Plan or alternative measures that achieve the same emissions reduction.		

			THE 75 HOV	NG AND REPORTE VARD STREET PRO gation Measures and)JECT		
MEAS		ED AS CONDITIC	-	Responsibility for Implementation	Schedule	Monitoring/Report ing Actions and Responsibility	Status/Date Completed
the	requirements of this e	has submitted documenta xception provision apply. he project sponsor must c ii).	If granted an				
sha		pursuant to A(1)(c)(ii), th anest piece of off-road eq es in Table 4.G.6.					
	Table 4.G.6 – Off- Schedule	Road Equipment Comp	liance Step-down				
	Compliance Alternative	Engine Emission Standard	Emissions Control				
	1	Tier 2	ARB Level 2 VDECS				
	2	Tier 2	ARB Level 1 VDECS				
	3	Tier 2	Alternative Fuel*				
equipment exceptions	cannot be meet Comp sponsor no meeting Cd Alternative project spo equipment Compliand * Alternati t sponsor shall require be limited to no more to the applicable State	table: If the requirement met, then the project spor pliance Alternative 1. Shot be able to supply off-ro ompliance Alternative 1, e 2 would need to be met. onsor not be able to suppl meeting Compliance Alt ce Alternative 3 would ne we fuels are not a VDEC: the idling time for off-ro than <i>two</i> minutes, except e regulations regarding id visible signs shall be pos	asor would need to ould the project ad equipment then Compliance Should the y off-road ernative 2, then ed to be met. S. ad and on-road as provided in ling for off-road and				

MITIGATION MONITORING AND REPORTING PROGRAM FOR THE 75 HOWARD STREET PROJECT (Includes Text for Adopted Mitigation Measures and Improvement Measures)				
MEASURES ADOPTED AS CONDITIONS OF APPROVAL	Responsibility for Implementation	Schedule	Monitoring/Report ing Actions and Responsibility	Status/Date Completed
languages (English, Spanish, Chinese) in designated queuing areas and at the construction site to remind operators of the two minute idling limit.				
3. The project sponsor shall require that construction operators properly maintain and tune equipment in accordance with manufacturer specifications.				
4. The Plan shall include estimates of the construction timeline by phase with a description of each piece of off-road equipment required for every construction phase. Off-road equipment descriptions and information may include, but is not limited to: equipment type, equipment manufacturer, equipment identification number, engine model year, engine certification (Tier rating), horsepower, engine serial number, and expected fuel usage and hours of operation. For VDECS installed: technology type, serial number, make, model, manufacturer, ARB verification number level, and installation date and hour meter reading on installation date. For off-road equipment using alternative fuels, reporting shall indicate the type of alternative fuel being used.				
5. The Plan shall be kept on-site and available for review by any persons requesting it and a legible sign shall be posted at the perimeter of the construction site indicating to the public the basic requirements of the Plan and a way to request a copy of the Plan. The project sponsor shall provide copies of Plan to members of the public as requested.				
B. <i>Reporting.</i> Monthly reports shall be submitted to the ERO indicating the construction phase and off-road equipment information used during each phase including the information required in A(4). In addition, for off-road equipment using alternative fuels, reporting shall include the actual amount of alternative fuel used. Within six months of the completion of construction activities, the project sponsor shall submit to the ERO a final report summarizing construction activities. The final report shall indicate the start and end dates and duration of each construction phase. For each phase, the report shall include detailed information required in A(4). In addition, for off-road equipment using alternative fuels, reporting shall include the actual amount of alternative fuels.				
C. <i>Certification Statement and On-site Requirements.</i> Prior to the commencement of construction activities, the project sponsor must certify (1) compliance with the Plan, and (2) all applicable requirements of the Plan have been incorporated into contract specifications.				

Г

MITIGATION MONITORI THE 75 HOV (Includes Text for Adopted Miti	VARD STREET PR	OJECT		
MEASURES ADOPTED AS CONDITIONS OF APPROVAL	Responsibility for Implementation	Schedule	Monitoring/Report ing Actions and Responsibility	Status/Date Completed
M-AQ-4a: Best Available Control Technology for Diesel Generators [TCDP EIR M-AQ-3] All diesel generators shall have engines that (1) meet Tier 4 Final or Tier 4 Interim emission standards, or (2) meet Tier 2 emission standards and are equipped with a California ARB Level 3 Verified Diesel Emissions Control Strategy (VDECS).	Project sponsor	Prior to building permit issuance.	Project sponsor shall submit documentation to the Planning Department verifying best available control technology for all installed diesel generators on the project site.	Considered complete upon submittal of documentation to the Planning Department.
 M-AQ-4b: Air Filtration Measures [TCDP EIR M-AQ-2] Air Filtration and Ventilation Requirements for Sensitive Land Uses. Prior to receipt of any building permit, the project sponsor shall submit a ventilation plan for the proposed building(s). The ventilation plan shall show that the building ventilation system removes at least 80 percent of the outdoor PM_{2.5} concentrations from habitable areas and be designed by an engineer certified by ASHRAE [the American Society of Heating, Refrigeration and Air Conditioning Engineers], who shall provide a written report documenting that the system meets the 80 percent performance standard identified in this measure and offers the best available technology to minimize outdoor to indoor transmission of air pollution. Maintenance Plan. Prior to receipt of any building permit, the project sponsor shall present a plan that ensures ongoing maintenance for the ventilation and filtration systems. 	Project sponsor	Prior to receiving building permit.	Project sponsor shall submit an air-filtration and ventilation plan, and maintenance plan to the Planning Department.	Considered complete upon Planning Department review and approval by the air-filtration and ventilation plan, and maintenance plan.
 Disclosure to buyers and renters. The project sponsor shall also ensure the disclosure to buyers (and renters) that the building is located in an area with existing sources of air pollution and as such, the building includes an air filtration and ventilation system designed to remove 80 percent of outdoor particulate matter and shall inform occupants of the proper use of the installed air filtration system. 	Project sponsor or building management representative	Prior to move in activities of potential buyers or renters.	Project sponsor or building management representative shall provide disclosures to buyers (and renters) that the building is located in an area with existing sources of air pollution, and that the building includes an air filtration and ventilation system designed to remove 80 percent of outdoor particulate matter.	Disclosure documents shall be provided to buyers and renters for the duration of building occupancy.

MITIGATION MONITORING AND REPORTING PROGRAM FOR THE 75 HOWARD STREET PROJECT (Includes Text for Adopted Mitigation Measures and Improvement Measures)				
MEASURES ADOPTED AS CONDITIONS OF APPROVAL	Responsibility for Implementation	Schedule	Monitoring/Report ing Actions and Responsibility	Status/Date Completed
Biological Resources Mitigation Measures				
M-BI-1a: Design Standards to Render Building Less Hazardous to Birds				
The proposed project and project variants shall conform with the locational standards of Planning Code Section 139, <i>Standards for Bird-Safe Buildings</i> , specific only to the provisions applicable to locational hazards as described in Planning Code Section 139. Therefore:	Project sponsor and architect shall conform to applicable requirements.	Prior to building permit issuance.	Project sponsor shall provide building plans to Planning Department and DBI for review.	Considered complete upon approval and issuance of building permit.
• Glazing as a percentage of the façade: Bird-Safe Glazing Treatment is required such that the Bird Collision Zone [the building façade from grade and extending upwards for 60 feet, and glass façades directly adjacent to landscaped roofs 2 acres or larger and extending upwards 60 feet from the level of the subject roof] facing the San Francisco Bay consists of no more than 10 percent untreated glazing. Building owners would concentrate permitted transparent glazing on the ground floor and lobby entrances to enhance visual interest for pedestrians.				ounding pormit.
• Bird Safe Glazing Treatments: these include fritting, permanent stencils, frosted glass, exterior screens, physical grids placed on the exterior of glazing or UV patterns visible to birds. Vertical elements of the pattern shall be at least ¼-inch wide with a maximum spacing of 4 inches, and horizontal elements shall be at least 1/8-inch wide with a maximum spacing of 2 inches. Equivalent treatments recommended by a qualified biologist may be used if approved by the Zoning Administrator. No glazing shall have a "Reflectivity Out" coefficient greater than 30 percent.				
• Minimal lighting (limited to pedestrian safety needs) shall be used. Lighting shall be shielded. No uplighting should be used. No event searchlights should be permitted.				
No horizontal axis windmills or vertical axis wind generators that do not appear solid shall be used.				
M-BI-1b: Night Lighting Minimization [TCDP EIR I-BI-2]				1
In compliance with the voluntary San Francisco Lights Out Program, the proposed project and variants would implement bird-safe building operations to prevent and minimize birdstrike impacts, including but not limited to the following measures: • Reduce building lighting from exterior sources by:	Project sponsor and architect.	During project design and environmental review.	Project sponsor to submit building plans to the Planning Department for review.	Considered complete upon approval and issuance of building permit.

	VARD STREET PR	OJECT		
(Includes Text for Adopted Miti MEASURES ADOPTED AS CONDITIONS OF APPROVAL	gation Measures an Responsibility for Implementation	d Improvement Mea Schedule	asures) Monitoring/Report ing Actions and Responsibility	Status/Date Completed
 Minimizing amount and visual impact of perimeter lighting and façade uplighting and avoid up-lighting of rooftop antennae and other tall equipment, as well as of any decorative features; 				
o Installing motion-sensor lighting;				
o Utilizing minimum wattage fixtures to achieve required lighting levels.				
• Reduce building lighting from interior sources by:				
• Dimming lights in lobbies, perimeter circulation areas, and atria;				
 Turning off all unnecessary lighting by 11:00 p.m. through sunrise, especially during peak migration periods (mid-March to early June and late August through late October); 				
 Utilizing automatic controls (motion sensors, photo-sensors, etc.) to shut off lights in the evening when no one is present; Encouraging the use of localized task lighting to reduce the need for more extensive overhead lighting; 				
• Scheduling nightly maintenance to conclude by 11:00 p.m.; and,				
 Educating building residents and other users about the dangers of night lighting to birds. 				
Hazards and Hazardous Materials Mitigation Measures				I
M-HZ-1a: Hazardous Building Materials Abatement				
The project sponsor of any development project in the TCDP area shall ensure that any building planned for demolition or renovation is surveyed for hazardous building materials including PCB-containing electrical equipment, fluorescent light ballasts containing PCBs or DEHP, and fluorescent light tubes containing mercury vapors. These materials shall be removed and properly disposed of prior to the start of demolition or renovation. Old light ballasts that are proposed to be removed during renovation shall be evaluated for the presence of PCBs and in the case where the presence of PCBs in the light ballast cannot be verified, they shall be assumed to contain PCBs, and handled and disposed of as such, according to applicable laws and regulations. Any other hazardous building materials identified either before or during demolition or renovation shall be abated according to Federal, State, and local laws and	Project sponsor	Prior to any demolition or construction activities.	If necessary, the project sponsor to provide hazardous materials survey and abatement results to the Planning Department and SFDPH.	Considered complete upon submittal of abatement results.

MITIGATION MONITORI THE 75 HOV (Includes Text for Adopted Miti	VARD STREET PF	ROJECT		
MEASURES ADOPTED AS CONDITIONS OF APPROVAL	Responsibility for Implementation	Schedule	Monitoring/Report ing Actions and Responsibility	Status/Date Completed
regulations.				
IMPROVEMENT MEASURES FOR THE 75 HOWARD STREET PROJECT				
I-TR-A: Transit Information for Residents				
To encourage the use of transit to/from the project site, the project sponsor should provide a transportation insert in the new resident's move-in packet that would provide information on available transit service (nearby lines, schedules and fares), information on where Clipper Cards could be purchased, and information on the 511 Regional Rideshare Program.	Project sponsor or building management	Prior to building occupancy.	Project sponsor to provide move-in packet to Planning Department.	Transit information shall be provided to buyers and renters for the duration of building occupancy.
I-TR-C: Driveway Operations Plan				
The owner/operator of the proposed project shall implement and adhere to all aspects of the <i>Driveway Operations Plan</i> , presented in the 75 Howard Street Project Transportation Study. The <i>Driveway Operations Plan</i> shall be a living document for the life of the project driveway, recorded with the Planning Department as part of the project case file. All updates to the <i>Driveway Operations Plan</i> shall be reviewed and approved by the Director of Planning, or his or her designee.	Project sponsor or building management	Ongoing during building occupancy.	Project sponsor to adhere to Driveway Operations Plan and provide evidence of compliance to the Planning Department, if requested.	Considered complete upon submittal of driveway operations plan.
Upon the request of the Director of Planning, or his or her designee, the owner/operator shall submit to the Department evidence of compliance with the <i>Driveway Operations Plan</i> , including but not limited to, records of loading dock activity and security camera footage.				
If the Planning Director, or his or her designee, suspects that the facility owner/operator is not adhering to the <i>Driveway Operations Plan</i> , the Planning Department shall notify the property owner in writing. If after 90 days since written notification, the Department determines that the owner/operator is still not adhering to the <i>Driveway Operations Plan</i> , the driveway shall be considered in violation of the Condition of Approval.				
I-TR-D: Vehicle Queues and Pedestrian Conflicts	Project Sponsor or	On-going during	Project sponsor to ensure	If necessary.

MITIGATION MONITORI THE 75 HOV (Includes Text for Adopted Miti	VARD STREET PF	ROJECT		
MEASURES ADOPTED AS CONDITIONS OF APPROVAL	Responsibility for Implementation	Schedule	Monitoring/Report ing Actions and Responsibility	Status/Date Completed
It shall be the responsibility of the owner/operator of the proposed project to ensure that vehicle queues do not block any portion of any travel lanes or bike lanes. The owner/operator shall also ensure that no substantial pedestrian conflict as defined below is created at the project driveway. A vehicle queue is defined as one or more stopped vehicles destined to the project garage blocking any portion of the Howard Street sidewalk or roadway for a consecutive period of three minutes or longer on a daily or weekly basis, or for more than five percent of any 60-minute period. Queues could be caused by unconstrained parking demand exceeding parking space or valet/mechanical parking system capacity; vehicles waiting for safe gaps in high volumes of pedestrian traffic; car or truck congestion within the parking garage or loading area; or a combination of these or other factors. A substantial pedestrian conflict is defined as a condition where drivers of inbound and/or outbound vehicles, frustrated by the lack of safe gaps in pedestrians are present and force pedestrians to stop or change direction to avoid contact with the vehicle, and / or contact between pedestrians and the vehicle would occur. If vehicle queues or substantial conflicts occur, the owner/operator of the facility shall employ abatement methods as needed to abate the queue and / or conflict. Appropriate abatement methods would vary depending on the characteristics and causes of the queue and conflict. Suggested abatement methods include but are not limited to the following: redesign of facility to improve vehicle circulation and / or on-site queue capacity; employment of additional valet attendants or improved mechanical parking system; use of	Implementation building management	building occupancy.	Responsibilitythat recurring vehicle queues do not occur on Howard Street adjacent to the proposed project site.If the Planning Director, or his or her designee, suspects that a recurring queue is present, the Planning Department shall notify the project sponsor in writing. Upon request, the owner/operator shall hire a qualified transportation consultant to evaluate the conditions at the site for no less than 7 days. If the Planning Department determines that a recurring queue does exist, the facility owner/operator shall have 90 days from the date of the written determination to abate the queue.	considered complete upon submittal of evaluation of vehicle queues and implementation of any necessary abatement issues.
off-site parking facilities or shared parking with nearby uses; travel demand management strategies such as additional bicycle parking or resident/visitor shuttles; parking demand management strategies such as time-of-day parking surcharges; and / or limiting hours of access to the project driveway during periods of peak pedestrian traffic.				

MITIGATION MONITORI THE 75 HOV (Includes Text for Adopted Miti	VARD STREET PR	ROJECT		
MEASURES ADOPTED AS CONDITIONS OF APPROVAL	Responsibility for Implementation	Schedule	Monitoring/Report ing Actions and Responsibility	Status/Date Completed
If the Planning Director, or his or her designee, suspects that vehicle queues or a substantial conflict are present, the Planning Department shall notify the property owner in writing. The owner/operator shall hire a qualified transportation consultant to evaluate the conditions at the site for no less than seven days. The consultant shall submit a report to the Department documenting conditions. Upon review of the report, the Department shall determine whether or not queues and / or a substantial conflict exists, and shall notify the garage owner/operator of the determination in writing.				
If the Department determines that queues or a substantial conflict do exist, upon notification, the facility owner/operator shall have 90 days from the date of the written determination to carry out abatement measures. If after 90 days the Department determines that vehicle queues and / or a substantial conflict are still present or that the owner/operator has been unsuccessful at abating the identified vehicle queues or substantial conflicts, the hours of inbound and / or outbound access of the project driveway shall be limited during peak hours. The hours and directionality of the access limitations shall be determined by the Planning Department, communicated to the owner/operator in writing, and recorded in an updated <i>Driveway Operations Plan.</i> The owner/operator shall be responsible for limiting the hours of project driveway access as specified by the Planning Department.				
I-TR-E: Installation of Pedestrian Alerting Devices As an improvement measure to minimize conflicts between pedestrians and vehicles in front of the proposed project, a mirror and an audible and visual device would be installed at the garage entrance to automatically alert pedestrians when a vehicle is exiting the facility.	Project sponsor and project construction contractor(s) to install pedestrian alert device	Prior to building occupancy.	Project sponsor to notify Planning Department and DBI upon installation of the alert device.	Considered complete upon installation of alert device.
I-TR-F: Installation of Bicycle Racks on the Steuart Street Plaza As an improvement measure to accommodate hotel and restaurant/retail visitors arriving by bicycle, the project sponsor would coordinate the installation of bicycle racks on the Steuart Street plaza with the SFMTA. The project sponsor would work with SFMTA to establish the appropriate number and best location of the bicycle racks.	Project sponsor	Prior to completion of construction.	Project sponsor to coordinate with SFMTA to establish the location and number of bicycle racks.	Considered complete upon installation of bicycle racks.

MITIGATION MONITORING AND REPORTING PROGRAM FOR THE 75 HOWARD STREET PROJECT (Includes Text for Adopted Mitigation Measures and Improvement Measures)				
MEASURES ADOPTED AS CONDITIONS OF APPROVAL	Responsibility for Implementation	Schedule	Monitoring/Report ing Actions and Responsibility	Status/Date Completed
I-TR-G: Provision of Bicycle Signage and Information As an improvement measure to facilitate bicycle travel the project sponsor will add appropriate signage and information in/near bicycle parking areas describing access to local bicycle routes and entries/exits to and from the bicycle parking area.	Project sponsor	Prior to completion of construction.	Project sponsor to coordinate with SFMTA on appropriate signage.	Considered complete upon installation of bicycle signage.
 I-TR-I: Sidewalk Widening To improve pedestrian conditions in the area and to facilitate pedestrian movement in front of the project site, the project sponsor would work with Planning Department, SFMTA, and DPW to consider the potential construction of a wider sidewalk on the south side of Howard Street. The south sidewalk would be widened by approximately 7 feet, from the an existing width of about 13.5 feet to approximately 21.5 feet, starting at the west edge of the project site and extending east through the proposed Steuart Street Plaza, and onto The Embarcadero. The project sponsor would be required to fund the design and construction of this improvement. To facilitate passenger drop offs and pick ups, the existing 16-foot-wide sidewalk would be widened for an approximate length of 35 feet at the proposed curbside white zone in front of the restaurant entrance near Steuart Street. Thus, the sidewalk widening would extend for a total distance of approximately 273 feet, 115 ft. from the west edge to Steuart Street Plaza, and 82 feet to The Embarcadero. This improvement measure would require that the proposed 24-foot wide curb cut that provides access into the Basement Level 1 parking garage and loading docks be widened to about 26 feet, in order to facilitate truck turning movements in and out of the building. This improvement measure would also require the additional elimination of four automobile and two motorcycle metered spaces on the south side of Howard Street (two automobile spaces west of Steuart Street), resulting in the elimination of a total of 15 automobile and two motorcycle metered spaces by the proposed project and the two variants. The increase in parking utilization created by the elimination of these onstreet spaces would do to the expected parking deficits in the area during the midday period, but would be expected to be accommodated by other existing on-street spaces in the materneous project and two motorcycle metered spaces by the roposed ro	Project sponsor and project construction contractor(s)	Throughout the construction duration.	Project sponsor and project construction contractor(s) to consider coordinating with DPW, SFMTA, the Fire Department, the Planning Department and other applicable City agencies. If required, contractor to prepare a Traffic Control Plan (TCP) for project construction activities.	Considered complete upon construction of sidewalk improvements.

MITIGATION MONITORI THE 75 HOV (Includes Text for Adopted Miti	VARD STREET PR	ROJECT		
MEASURES ADOPTED AS CONDITIONS OF APPROVAL	Responsibility for Implementation	Schedule	Monitoring/Report ing Actions and Responsibility	Status/Date Completed
proposed project and Variants would not create a significant parking impact.				
I-TR-J: Reservation of Curb Parking for Residential Move-In and Move-Out The project sponsor shall ensure that parking spaces on Howard Street, adjacent to the project site, are reserved as needed through the SFMTA by calling the San Francisco Customer Service Center (311) prior to move-in and move-out activities. This would reduce the potential for double parking on Howard Street during move-in and move- out activities. The project sponsor could also require tenants to schedule and coordinate move-in and move-out activities with building management to space out loading activities.	Project sponsor or building management	On-going during building occupancy.	Project sponsor or building management to recommend that tenants schedule and coordinate move-in and move-out activities with SFMTA.	Ongoing for duration of building occupancy.
I-TR-K: Installation of Turntable Operation Device As an improvement measure to minimize conflicts between incoming vehicles and loading operations at the Basement Level 1, a device will be installed at the bottom of the garage ramp to automatically alert motorists when the loading turntable is in use. The warning device will provide visual and audible messages to drivers to stop and wait for the turntable to complete its rotation.	Project sponsor and project construction contractor(s)	On-going during building occupancy.	Project sponsor to coordinate with Planning Department on appropriate signage.	Considered complete upon installation of signage.

MITIGATION MONITORI THE 75 HOV (Includes Text for Adopted Mit	WARD STREET PF	ROJECT		
MEASURES ADOPTED AS CONDITIONS OF APPROVAL	Responsibility for Implementation	Schedule	Monitoring/Report ing Actions and Responsibility	Status/Date Completed
 I-TR-L: Expanded Traffic Control Plan for Construction To reduce potential conflicts between construction activities and pedestrians, transit and vehicles at the project site, the project sponsor and project contractor would be required to prepare a Traffic Control Plan (TCP) for the project construction period. In addition to the standard elements of the TCP such as coordination with the SFMTA, DPW, San Francisco Fire Department, etc., and the mandatory compliance with the <i>San Francisco Regulations for Working in San Francisco Streets</i> (the "Blue Book"), the expanded TCP could include: Implementation of any necessary lane closures during times that avoid the a.m. and p.m. peak commute periods, Stationing of uniformed off-duty San Francisco Police officers at various locations to facilitate the movement of pedestrians, bicyclists and transit vehicles Scheduling of construction truck trips during hours of the day other than the peak morning and evening commute periods, and Development of a construction activities plan so that certain activities such as pile driving do not disturb the Muni Metro tunnel located west of the project site. 	Project sponsor and project construction contractor(s)	During project construction.	Project sponsor and construction contractor to consider TCP expansion measures while meeting with Department of Public Works, SFMTA, the Fire Department, Muni Operations, and other City agencies on feasible measure to reduce traffic congestion during construction.	Considered complete upon approval of Traffic Control Plan.
I-TR-M: Carpool and Transit Access for Construction Workers As an improvement measure to minimize parking demand and vehicle trips associated with construction workers, the construction contractor would include methods to encourage carpooling and transit access to the project site by construction workers as part of a Construction Management Plan.	Project sponsor and construction contractor(s)	Implement measure throughout all phases of construction. Considered complete upon completion of construction.	Project sponsor could request the construction contractor to encourage carpooling and transit access to the site by construction workers.	Considered complete upon completion of construction.
I-TR-N: Project Construction Updates for Adjacent Businesses and Residents As an improvement measure to minimize construction impacts on access to nearby locations, the project sponsor would provide nearby residences and adjacent businesses with regularly-updated information regarding project construction, including construction activities, peak construction vehicle activities (e.g., concrete pours), travel lane closures, parking lane and sidewalk closures. A web site could be created by project sponsor that would provide current construction information of interest to neighbors, as well as contact information for specific construction inquiries	Project sponsor or construction contractor(s)	Implement measure throughout all phases of construction. Considered complete upon completion of construction.	Project sponsor to provide nearby residences and adjacent businesses with regularly-updated information regarding project construction and appropriate contact information. An e-mail notice could be circulated	Considered complete upon completion of construction.

MITIGATION MONITORING AND REPORTING PROGRAM FOR THE 75 HOWARD STREET PROJECT (Includes Text for Adopted Mitigation Measures and Improvement Measures)				
MEASURES ADOPTED AS CONDITIONS OF APPROVAL	Responsibility for Implementation	Schedule	Monitoring/Report ing Actions and Responsibility	Status/Date Completed
or concerns.			by the project sponsor that would provide current construction information of interest to neighbors.	
I-WS-A: As an improvement measure to reduce wind speeds in areas of usable open space on the roof of the tower, the project sponsor shall strive to install, or cause to be installed, wind reduction measures that could include windscreens along the exposed perimeter of the roof. Additional windscreens and/or landscaping should be considered on the west and northwest sides of any seating areas.	Project sponsor and architect.	Prior to building permit issuance.	Project sponsor shall provide building plans to Planning Department and DBI for review.	Ongoing for duration of building occupancy.
I-BI-A: Tenant Education The project sponsor would provide their tenants with a copy of the City's Standards for Bird-Safe Buildings. This is required to educate the building's occupants about the risks to birds of nighttime lighting.	Project sponsor and building management	On-going during building occupancy.	Project sponsor and building management to consider providing educational information prior to tenant move-in and during annual informational meetings.	Ongoing for duration of building occupancy.
I-HY-A: Emergency Plan The project sponsor, in conjunction with the building manager, shall prepare an initial Emergency Plan that shall include at a minimum: monitoring by the building manager of agency forecasts of tsunamis and floods, methods for notifying residents and businesses of such risks, and evacuation plans. The plan shall be prepared prior to occupancy of any part of the proposed project. The building manager shall maintain and update the Emergency Plan annually. The building manager shall provide educational meetings for residents and businesses at least three times per year and conduct drills regarding the Emergency Plan at least once per year.	Project sponsor and building management	Plan shall be prepared prior to building occupancy and shall be updated annually. Educational meetings shall be held at least three times per year for duration of building occupancy.	Project sponsor and building management to prepare plan and provide educational meetings.	Ongoing for duration of building occupancy

DECISION

That based upon the Record, the submissions by the Applicant, the staff of the Department and other interested parties, the oral testimony presented to this Commission at the public hearings, and all other written materials submitted by all parties, the Commission hereby **APPROVES Downtown Project Authorization Application No. 2011.1122XVCUA** subject to the following conditions attached hereto as "EXHIBIT A" in general conformance with plans on file, dated July 13, 2015. and stamped "EXHIBIT B", which is incorporated herein by reference as though fully set forth and includes that portion of the Project described on the plans attached hereto as Exhibit B that is located within the Rincon Point South Beach Redevelopment Plan Area.

The Planning Commission has reviewed and considered the FEIR and the record as a whole and finds that there is no substantial evidence that the Project would have a significant effect on the environment with the adoption of the mitigation measures contained in the MMRP to avoid potentially significant environmental effects associated with the Project, and hereby adopts the FEIR.

The Planning Commission hereby adopts the FEIR and the MMRP, attached to the CEQA Findings Motion No. 19449 as Exhibit 1. All required improvement and mitigation measures identified in the FEIR and contained in the MMRP are included as conditions of approval.

APPEAL AND EFFECTIVE DATE OF MOTION: Any aggrieved person may appeal this Section 309 Determination of Compliance and Request for Exceptions to the Board of Appeals within fifteen (15) days after the date of this Motion. The effective date of this Motion shall be the date of this Motion if not appealed OR the date of the decision of the Board of Appeals if appealed to the Board of Appeals. For further information, please contact the Board of Appeals in person at 1650 Mission Street, Room 304, San Francisco, CA 94103, or call (415) 575-6880.

Protest of Fee or Exaction: You may protest any fee or exaction subject to Government Code Section 66000 that is imposed as a condition of approval by following the procedures set forth in Government Code Section 66020. The protest must satisfy the requirements of Government Code Section 66020(a) and must be filed within 90 days of the date of the first approval or conditional approval of the development referencing the challenged fee or exaction. For purposes of Government Code Section 66020, the date of imposition of the fee shall be the date of the earliest discretionary approval by the City of the subject development.

If the City has not previously given Notice of an earlier discretionary approval of the project, the Planning Commission's adoption of this Motion constitutes conditional approval of the development and the City hereby gives **NOTICE** that the 90-day protest period under Government Code Section 66020 has begun. If the City has already given Notice that the 90-day approval period has begun for the subject development, then this document does not re-commence the 90-day approval period.

I hereby certify that the Planning Commission ADOPTED the foregoing Motion on September 3, 2015.

Jonas P. Ionin

Commission Secretary

- AYES: Antonini, Fong, Hillis, Johnson, Richards
- NAYS: Wu
- ABSENT: Moore (recused)
- ADOPTED: September 3, 2015

EXHIBIT A

AUTHORIZATION

This authorization is for a Downtown Project Authorization and Request for Exceptions relating to a Project that would demolish an existing above grade parking garage and construct a new, 20-story-overbasement, approximately 220-foot tall, 284,300 gsf building containing approximately 5,824 gsf of ground floor commercial space, and 133 dwelling-units located at 75 Howard Street, Assessor's Block 3741, Lot 31 and a portion of Block 3741, Lot 35, pursuant to **Planning Code Sections 309, 134, 148, 263.9, 270 and 272** within the C-3-O(SD) Zoning District and a 200-S Height and Bulk District; in general conformance with plans, dated July 13, 2015, and stamped "EXHIBIT B" included in the docket for Case No. **2011.1122XVCUA** and subject to conditions of approval reviewed and approved by the Commission on **September 3, 2015** under Motion No. 19451. This authorization and the conditions contained herein run with the property and not with a particular Project Sponsor, business, or operator.

RECORDATION OF CONDITIONS OF APPROVAL

Prior to the issuance of the building permit or commencement of use for the Project the Zoning Administrator shall approve and order the recordation of a Notice in the Official Records of the Recorder of the City and County of San Francisco for the subject property. This Notice shall state that the project is subject to the conditions of approval contained herein and reviewed and approved by the Planning Commission on **September 3, 2015** under Motion No. 19450.

PRINTING OF CONDITIONS OF APPROVAL ON PLANS

The conditions of approval under the 'Exhibit A' of this Planning Commission Motion No. 19450 shall be reproduced on the Index Sheet of construction plans submitted with the Site or Building permit application for the Project. The Index Sheet of the construction plans shall reference to the Downtown Project Authorization and any subsequent amendments or modifications.

SEVERABILITY

The Project shall comply with all applicable City codes and requirements. If any clause, sentence, section or any part of these conditions of approval is for any reason held to be invalid, such invalidity shall not affect or impair other remaining clauses, sentences, or sections of these conditions. This decision conveys no right to construct, or to receive a building permit. "Project Sponsor" shall include any subsequent responsible party.

CHANGES AND MODIFICATIONS

Changes to the approved plans may be approved administratively by the Zoning Administrator. Significant changes and modifications of conditions shall require Planning Commission approval of a new Downtown Project Authorization.

Conditions of Approval, Compliance, Monitoring, and Reporting

PERFORMANCE

1. **Validity.** The authorization and right vested by virtue of this action is valid for three (3) years from the effective date of the Motion. The Department of Building Inspection shall have issued a Building Permit or Site Permit to construct the Project and/or commence the approved use within this three-year period.

For information about compliance, contact Code Enforcement, Planning Department at 415-575-6863, <u>www.sf-planning.org</u>

2. Expiration and Renewal. Should a Building or Site Permit be sought after the three (3) year period has lapsed, the Project Sponsor must seek a renewal of this Authorization by filing an application for an amendment to the original Authorization or a new application for Authorization. Should the Project Sponsor decline to so file, and decline to withdraw the permit application, the Commission shall conduct a public hearing in order to consider the revocation of the Authorization. Should the Commission not revoke the Authorization following the closure of the public hearing, the Commission shall determine the extension of time for the continued validity of the Authorization.

For information about compliance, contact Code Enforcement, Planning Department at 415-575-6863, <u>www.sf-planning.org</u>

3. Diligent pursuit. Once a Site or Building Permit has been issued, construction must commence within the timeframe required by the Department of Building Inspection and be continued diligently to completion. Failure to do so shall be grounds for the Commission to consider revoking the approval if more than three (3) years have passed since this Authorization was approved.

For information about compliance, contact Code Enforcement, Planning Department at 415-575-6863, <u>www.sf-planning.org</u>

4. **Extension.** All time limits in the preceding three paragraphs shall, at the Project Sponsor's request, be extended by the Zoning Administrator where implementation of the Project is delayed by a public agency, an appeal or a legal challenge and only by the length of time for which such public agency, appeal or challenge has caused delay. *For information about compliance, contact Code Enforcement, Planning Department at* 415-575-6863,

For information about compliance, contact Code Enforcement, Planning Department at 415-575-6863, <u>www.sf-planning.org</u>

5. **Conformity with Current Law.** No application for Building Permit, Site Permit, or other entitlement shall be approved unless it complies with all applicable provisions of City Codes in effect at the time of such approval.

For information about compliance, contact Code Enforcement, Planning Department at 415-575-6863, <u>www.sf-planning.org</u>

6. Additional Project Authorization. The Project Sponsor must obtain a Variance from Section 140, as 39 of the 133 dwelling-units do not meet the Planning Code requirements for exposure, and

Section 145.1, as the proposed driveway does not meet the Code requirements for width of parking and loading access, and must satisfy all the conditions thereof. The Project Sponsor must also obtain a Conditional Use Authorization, pursuant to Planning Code Sections 155.1 and 303, to allow accessory off-parking in excess of principally permitted amounts. The conditions set forth below are additional conditions required in connection with the Project. If these conditions overlap with any other requirement imposed on the Project, the more restrictive or protective condition or requirement, as determined by the Zoning Administrator, shall apply.

For information about compliance, contact Code Enforcement, Planning Department at 415-575-6863, www.sf-planning.org.

7. **Transferable Development Rights.** Pursuant to Section 128, the Project Sponsor shall purchase the required number of units of Transferrable Development Rights (TDR) and secure a Notice of Use of TDR prior to the issuance of an architectural addendum for all development which exceeds the base FAR of 6.0 to 1, up to a maximum FAR of 9.0 to 1. The net addition of gross floor area subject to the requirement shall be determined based on drawings submitted with the Building Permit Application.

For information about compliance, contact the Planning Department at 415-558-6378, <u>www.sf-</u> <u>planning.org</u>

8. **Transit Center District Mello-Roos Community Facility District.** Pursuant to Section 424.8, the Project Sponsor shall participate in the Transit Center District Mello-Roos Community Facility District for the development, as it exceeds an FAR of 9.0 to 1. The fee shall be determined based on drawings submitted with the Building Permit Application.

For information about compliance, contact the Planning Department at 415-558-6378, <u>www.sf-planning.org</u>

9. **Improvement and Mitigation Measures.** Improvement and Mitigation measures described in the MMRP attached as **Exhibit 1** to the CEQA Findings Motion associated with the Subject Project are necessary to avoid potential significant impacts of the Project and have been agreed to by the Project Sponsor. Their implementation is a condition of Project approval.

For information about compliance, contact Code Enforcement, Planning Department at 415-575-6863, www.sf-planning.org.

DESIGN

10. **Final Materials.** The Project Sponsor shall continue to work with Planning Department on the building design. Final materials, glazing, color, texture, landscaping (including roof deck landscaping), and detailing shall be subject to Department staff review and approval. The architectural addenda shall be reviewed and approved by the Planning Department prior to issuance.

For information about compliance, contact the Case Planner, Planning Department at 415-558-6378, <u>www.sf-planning.org</u>

11. **Street Trees.** Pursuant to Planning Code Section 138.1, the Project Sponsor shall submit a site plan to the Planning Department prior to Planning approval of the Site Permit application

indicating that street trees, at a ratio of one street tree of an approved species for every 20 feet of street frontage along public or private streets bounding the Project, with any remaining fraction of 10 feet or more of frontage requiring an extra tree, shall be provided. The street trees shall be evenly spaced along the street frontage except where proposed driveways or other street obstructions do not permit. The exact location, size and species of tree shall be as approved by the Department of Public Works (DPW). In any case in which DPW cannot grant approval for installation of a tree in the public right-of-way, on the basis of inadequate sidewalk width, interference with utilities or other reasons regarding the public welfare, and where installation of such tree on the lot itself is also impractical, the requirements of this Section 428 may be modified or waived by the Zoning Administrator to the extent necessary. The Project currently shows the installation of ten of the fifteen required street trees, with an in-lieu fee requirement applicable for five street trees. The Project shall install the ten (10) street trees and pay the in-lieu fee for the five (5) trees as set forth in Condition Number 23 below, unless the installation of the 10 trees proves infeasible, in which case the Project shall pay an in-lieu fee for any of the 10 trees not so installed.

Also, as required for all street trees within the C-3 Zoning Districts, new street trees shall have a minimum 2 inch caliper, measured at breast height; branch a minimum of 80 inches above sidewalk grade; be planted in a sidewalk opening at least 16 square feet, have a minimum soil depth of 3 feet 6 inches; and include street tree basins edged with decorative treatment, such as pavers or cobbles.

For information about compliance, contact the Case Planner, Planning Department at 415-558-6378, <u>www.sf-planning.org</u>

12. Streetscape Elements. Pursuant to Planning Code Section 138.1, the Project Sponsor shall continue to work with Planning Department staff, in consultation with other City agencies, to refine the design and programming of the required Streetscape features so that it generally meets the standards of the Better Streets and Downtown Plans, as well as all applicable City standards. This includes, but is not limited to the use of the standard downtown paving pattern (dark grey concrete silicate carbonate, 3' scoring), and pedestrian-oriented street lighting. The Project Sponsor shall complete final design of all required street improvements, including procurement of relevant City permits, prior to issuance of the architectural addenda, and shall complete construction of all required street improvements prior to issuance of first temporary certificate of occupancy.

Additionally, should the adjacent parcel to the east, currently under Department of Public Works jurisdiction be developed as a park / open space by the Project Sponsor, the Project Sponsor shall improve and maintain said park / open space.

For information about compliance, contact the Case Planner, Planning Department at 415-558-6378, www.sf-planning.org

13. **Garbage, composting and recycling storage.** Space for the collection and storage of garbage, composting, and recycling shall be provided within enclosed areas on the property and clearly labeled and illustrated on the Site Permit plans. Space for the collection and storage of recyclable

and compostable materials that meets the size, location, accessibility and other standards specified by the San Francisco Recycling Program shall be provided at the ground level of the buildings.

For information about compliance, contact the Case Planner, Planning Department at 415-558-6378, <u>www.sf-planning.org</u>

14. **Rooftop Mechanical Equipment.** Pursuant to Planning Code 141, the Project Sponsor shall submit a roof plan and full building elevations to the Planning Department prior to Planning approval of the architectural addendum to the Site Permit application. Rooftop mechanical equipment, if any is proposed as part of the Project, is required to be screened so as not to be visible from any point at or below the roof level of the subject building.

In C-3 Districts, additional building volume used to enclose or screen from view the features listed under Planning Code Sections 260 (b)(1)(A) and (B) may not exceed 20 feet in height and may not exceed a total volume, including the volume of the features being enclosed, equal to $\frac{3}{4}$ of the horizontal area of all upper tower roof areas of the building measured before the addition of any exempt features times 20.

For information about compliance, contact the Case Planner, Planning Department at 415-558-6378, <u>www.sf-planning.org</u>

15. **Lighting Plan.** The Project Sponsor shall submit an exterior lighting plan to the Planning Department prior to Planning Department approval of the architectural addendum to the site permit application.

For information about compliance, contact the Case Planner, Planning Department at 415-558-6378, <u>www.sf-planning.org</u>

- 16. **Transformer Vault.** The location of individual project PG&E Transformer Vault installations has significant effects to San Francisco streetscapes when improperly located. However, they may not have any impact if they are installed in preferred locations. Therefore, the Planning Department recommends the following preference schedule in locating new transformer vaults, in order of most to least desirable:
 - a. On-site, in a basement area accessed via a garage or other access point without use of separate doors on a ground floor façade facing a public right-of-way;
 - b. On-site, in a driveway, underground;
 - c. On-site, above ground, screened from view, other than a ground floor façade facing a public right-of-way;
 - d. Public right-of-way, underground, under sidewalks with a minimum width of 12 feet, avoiding effects on streetscape elements, such as street trees; and based on Better Streets Plan guidelines;
 - e. Public right-of-way, underground; and based on Better Streets Plan guidelines;
 - f. Public right-of-way, above ground, screened from view; and based on Better Streets Plan guidelines;
 - g. On-site, in a ground floor façade (the least desirable location).

h. Unless otherwise specified by the Planning Department, Department of Public Work's Bureau of Street Use and Mapping (DPW BSM) should use this preference schedule for all new transformer vault installation requests.

For information about compliance, contact Bureau of Street Use and Mapping, Department of Public Works at 415-554-5810, http://sfdpw.org

17. **Overhead Wiring.** The Property owner will allow MUNI to install eyebolts in the building adjacent to its electric streetcar line to support its overhead wire system if requested by MUNI or MTA.

For information about compliance, contact San Francisco Municipal Railway (Muni), San Francisco Municipal Transit Agency (SFMTA), at 415-701-4500, www.sfmta.org

PARKING AND TRAFFIC

18. **Parking Maximum.** Pursuant to Planning Code Section 151.1, the Project shall provide no more than one parking space per two dwelling units as of right. In addition, the Project may provide up to three parking spaces per four dwelling units as a conditional use. With 133 dwelling units proposed, there is a maximum of 67 off-street parking spaces allowed as-of-right, and an additional 33 off-street parking spaces permitted with a Conditional Use authorization. With 100 off-street parking spaces total included, the Project Sponsor must also obtain a Conditional Use Authorization, pursuant to Planning Code Sections 155.1 and 303, to allow accessory off-parking in excess of principally permitted amounts.

For information about compliance, contact Code Enforcement, Planning Department at 415-575-6863, www.sf-planning.org

19. **Off-street Loading.** Pursuant to Planning Code Section 152.1, the Project shall provide two service vehicle off-street loading spaces in-lieu of the standard one required off-street loading space.

For information about compliance, contact Code Enforcement, Planning Department at 415-575-6863, www.sf-planning.org

20. **Car Share.** Pursuant to Planning Code Section 166, no less than one car share space shall be made available, at no cost, to a certified car share organization for the purposes of providing car share services for its service subscribers.

For information about compliance, contact Code Enforcement, Planning Department at 415-575-6863, www.sf-planning.org

21. **Bicycle Parking (Mixed-Use: New Commercial/Major Renovation and Residential).** Pursuant to Planning Code Sections 155.1, 155.4, and 155.5, the Project shall provide no fewer than 123 bicycle parking spaces (108 Class 1 spaces for the residential portion of the Project and 15 Class 2 spaces - seven for residential and eight for commercial).

For information about compliance, contact Code Enforcement, Planning Department at 415-575-6863, www.sf-planning.org

22. **Managing Traffic During Construction.** The Project Sponsor and construction contractor(s) shall coordinate with the Traffic Engineering and Transit Divisions of the San Francisco Municipal Transportation Agency (SFMTA), the Police Department, the Fire Department, the Planning Department, and other construction contractor(s) for any concurrent nearby Projects to manage traffic congestion and pedestrian circulation effects during construction of the Project. *For information about compliance, contact Code Enforcement, Planning Department at* 415-575-6863, *www.sf-planning.org*

PROVISIONS

23. **Street Tree In-Lieu Fee.** Pursuant to Planning Code Section 428, the Project Sponsor shall pay an in-lieu fee for five (5) street trees that are required under Planning Code Section 138.1, but that according to the Department of Public Works, cannot be planted. The in-lieu fee shall be paid prior to the issuance of the first construction document.

For information about compliance, contact the Case Planner, Planning Department at 415-558-6378, <u>www.sf-planning.org</u>

24. **Transit Impact Development Fee.** Pursuant to Planning Code Section 411, the Project Sponsor shall pay the Transit Impact Development Fee (TIDF) for the new retail space based on drawings submitted with the Building Permit Application. The fee shall be paid prior to the issuance of the first construction document.

For information about compliance, contact the Case Planner, Planning Department at 415-558-6378, <u>www.sf-planning.org</u>

25. **Transit Center District Open Space Fee**. Pursuant to Planning Code Section 424.6, the Project Sponsor shall pay the Transit Center District Open Space Fee for the new residential space based on drawings submitted with the Building Permit Application. The fee shall be paid prior to the issuance of the first construction document.

For information about compliance, contact the Case Planner, Planning Department at 415-558-6378, <u>www.sf-planning.org</u>

26. **Transit Center District Transportation and Street Improvement Fee**. Pursuant to Planning Code Section 424.6, the Project Sponsor shall pay the Transit Center District Transportation and Street Improvement Fee for the new residential space based on drawings submitted with the Building Permit Application. The fee shall be paid prior to the issuance of the first construction document.

For information about compliance, contact the Case Planner, Planning Department at 415-558-6378, <u>www.sf-planning.org</u>

27. **Art - Residential Projects.** Pursuant to Planning Code Section 429, the Project Sponsor must provide on-site artwork, pay into the Public Artworks Fund, or fulfill the requirement with any combination of on-site artwork or fee payment as long as it equals one percent of the hard construction costs for the Project as determined by the Director of the Department of Building Inspection. The Project Sponsor shall provide to the Director necessary information to make the determination of construction cost hereunder. Payment into the Public Artworks Fund is due

prior to issuance of the first construction document. If the Project Sponsor elects to provide the artwork on-site, the Conditions set forth in Conditions Numbers 28-30 below shall govern. *For information about compliance, contact the Case Planner, Planning Department at* 415-558-6378, *www.sf-planning.org*

28. **Art Plaques.** Pursuant to Planning Code Section 429(b), the Project Sponsor shall provide a plaque or cornerstone identifying the architect, the artwork creator and the Project completion date in a publicly conspicuous location on the Project Site. The design and content of the plaque shall be approved by Department staff prior to its installation.

For information about compliance, contact the Case Planner, Planning Department at 415-558-6378, www.sf-planning.org

29. Art – Concept Development. Pursuant to Planning Code Section 429, the Project Sponsor and the Project artist shall consult with the Planning Department during design development regarding the height, size, and final type of the art. The final art concept shall be submitted for review for consistency with this Motion by, and shall be satisfactory to, the Director of the Planning Department in consultation with the Commission. The Project Sponsor and the Director shall report to the Commission on the progress of the development and design of the art concept prior to the approval of the first building or site permit application.

For information about compliance, contact the Case Planner, Planning Department at 415-558-6378, www.sf-planning.org

30. Art - Installation. Pursuant to Planning Code Section 429, prior to issuance of any certificate of occupancy, the Project Sponsor shall install the public art generally as described in this Motion and make it available to the public. If the Zoning Administrator concludes that it is not feasible to install the work(s) of art within the time herein specified and the Project Sponsor provides adequate assurances that such works will be installed in a timely manner, the Zoning Administrator may extend the time for installation for a period of not more than twelve (12) months. *For information about compliance, contact the Case Planner, Planning Department at* 415-558-6378, <u>www.sf-planning.org</u>

Affordable Units

- 31. **Requirement.** Pursuant to Planning Code 415.5, the Project Sponsor must pay an Affordable Housing Fee at a rate equivalent to the applicable percentage of the number of units in an off-site project needed to satisfy the Inclusionary Affordable Housing Program Requirement for the principal project. The applicable percentage for this Project is twenty percent (20%). *For information about compliance, contact the Case Planner, Planning Department at* 415-558-6378, *www.sf-planning.org or the Mayor's Office of Housing and Community Development at* 415-701-5500, *www.sf-moh.org.*
- 32. **Other Conditions.** The Project is subject to the requirements of the Inclusionary Affordable Housing Program under Section 415 et seq. of the Planning Code and the terms of the City and County of San Francisco Inclusionary Affordable Housing Program Monitoring and Procedures Manual ("Procedures Manual"). The Procedures Manual, as amended from time to time, is incorporated herein by reference, as published and adopted by the Planning Commission, and as

required by Planning Code Section 415. Terms used in these conditions of approval and not otherwise defined shall have the meanings set forth in the Procedures Manual. A copy of the Procedures Manual can be obtained at the Mayor's Office of Housing and Community Development ("MOHCD") at 1 South Van Ness Avenue or on the Planning Department or Mayor's Office of Housing and Community Development's websites, including on the internet at: http://sf-planning.org/Modules/ShowDocument.aspx?documentid=4451

As provided in the Inclusionary Affordable Housing Program, the applicable Procedures Manual is the manual in effect at the time the subject units are made available for sale or rent. *For information about compliance, contact the Case Planner, Planning Department at* 415-558-6378, *www.sf-planning.org or the Mayor's Office of Housing and Community Development at* 415-701-5500, *www.sf-moh.org.*

- a. The Project Sponsor must pay the Fee in full sum to the Development Fee Collection Unit at the DBI for use by MOHCD prior to the issuance of the first construction document.
- b. Prior to the issuance of the first construction permit by the DBI for the Project, the Project Sponsor shall record a Notice of Special Restriction on the property that records a copy of this approval. The Project Sponsor shall promptly provide a copy of the recorded Notice of Special Restriction to the Department and to MOHCD or its successor.
- c. If the Project Sponsor fails to comply with the Inclusionary Affordable Housing Program requirement, the Director of DBI shall deny any and all site or building permits or certificates of occupancy for the Project until the Planning Department notifies the Director of compliance. A Project Sponsor's failure to comply with the requirements of Planning Code Sections 415 et seq. shall constitute cause for the City to record a lien against the Project and pursue any and all other remedies at law.

MONITORING

33. **Revocation due to Violation of Conditions.** Should implementation of this Project result in complaints from interested property owners, residents, or commercial lessees which are not resolved by the Project Sponsor and found to be in violation of the Planning Code and/or the specific conditions of approval for the Project as set forth in Exhibit A of this Motion, the Zoning Administrator shall refer such complaints to the Commission, after which it may hold a public hearing on the matter to consider revocation of this authorization.

For information about compliance, contact Code Enforcement, Planning Department at 415-575-6863, <u>www.sf-planning.org</u>

34. **Enforcement.** Violation of any of the Planning Department conditions of approval contained in this Motion or of any other provisions of Planning Code applicable to this Project shall be subject to the enforcement procedures and administrative penalties set forth under Planning Code Section 176 or Section 176.1. The Planning Department may also refer the violation complaints to other city departments and agencies for appropriate enforcement action under their jurisdiction.

For information about compliance, contact Code Enforcement, Planning Department at 415-575-6863, <u>www.sf-planning.org</u>

OPERATION

35. **Community Liaison.** Prior to issuance of a building permit to construct the Project and implement the approved use, the Project Sponsor shall appoint a community liaison to deal with the issues of concern to owners and occupants of nearby properties. The Project Sponsor shall provide the Zoning Administrator with written notice of the name, business address, and telephone number of the community liaison. Should the contact information change, the Zoning Administrator shall be made aware of such change. The community liaison shall report to the Zoning Administrator what issues, if any, are of concern to the community and what issues have not been resolved by the Project Sponsor.

For information about compliance, contact Code Enforcement, Planning Department at 415-575-6863, <u>www.sf-planning.org</u>

36. **Sidewalk Maintenance.** The Project Sponsor shall maintain the main entrance to the building and all sidewalks abutting the subject property in a clean and sanitary condition in compliance with the Department of Public Works Streets and Sidewalk Maintenance Standards.

For information about compliance, contact Bureau of Street Use and Mapping, Department of Public Works, 415-695-2017, <u>http://sfdpw.org</u>

Office of the Treasurer & Tax Collector City and County of San Francisco

José Cisneros, Treasurer

Property Tax Section



TAX CERTIFICATE

I, David Augustine, Tax Collector of the City and County of San Francisco, State of California, do hereby certify, pursuant to the provisions of California Government Code Section 66492 et. seq., that according to the records of my office regarding the subdivision identified below:

There are no liens for unpaid City & County property taxes or special assessments collected as taxes, except taxes or assessments not yet payable.

The City and County property taxes and special assessments which are a lien, but not yet due, including estimated taxes, have been paid.

Block: **3741** Lot: **045** Address: **75 HOWARD ST**

24 Dan

David Augustine, Tax Collector

Dated **December 04, 2020** this certificate is valid for the earlier of 60 days from **December 04, 2020** or **December 31, 2020.** If this certificate is no longer valid please contact the Office of Treasurer and Tax Collector at tax.certificate@sfgov.org to obtain another certificate.

City Hall - Room 140 • 1 Dr. Carlton B. Goodlett Place • San Francisco, CA 94102-4638

TAX STATEMENT: OWNER'S STATEMENT: I, ANGELA CALVILLO, CLERK OF THE BOARD OF SUPERVISORS OF THE CITY AND WE HEREBY STATE THAT WE ARE THE ONLY OWNERS OF AND HOLDERS OF RECORD TITLE INTEREST COUNTY OF SAN FRANCISCO, STATE OF CALIFORNIA, DO HEREBY STATE THAT IN THE REAL PROPERTY SUBDIVIDED AND SHOWN UPON THIS MAP, AND DO HEREBY CONSENT TO THE PREPARATION AND RECORDATION OF SAID MAP. IN WITNESS THEREOF, WE, THE UNDERSIGNED, HAVE CAUSED THIS STATEMENT TO BE EXECUTED. OWNER: 75 HOWARD OWNER LP. A DELAWARE LIMITED PARTNERSHIP BY: 75 HOWARD OWNER GP LLC, A DELAWARE LIMITED LIABILITY COMPANY DATED _____ DAY OF _____, 20___. ITS: GENERAL PARTNER BY: 75 HOWARD INVESTOR LP, A DELAWARE LIMITED PARTNERSHIP ITS: SOLE MEMBER CLERK OF THE BOARD OF SUPERVISORS CITY AND COUNTY OF SAN FRANCISCO BY: 75 HOWARD INVESTOR GP LLC, A DELAWARE LIMITED LIABILITY COMPANY STATE OF CALIFORNIA ITS: GENERAL PARTNER NAME: CHRISTOPHER BRANDT TITLE: VICE PRESIDENT CLERK'S STATEMENT: TRUSTEE: FIRST AMERICAN TITLE INSURANCE COMPANY, A NEBRASKA CORPORATION ITS MOTION NO. _____, ADOPTED_____ MAP ENTITLED "FINAL MAP 9115". NAME (athy CUMN DOL THE OFFICE TO BE AFFIXED. , Area Manages CLERK OF THE BOARD OF SUPERVISORS CITY AND COUNTY OF SAN FRANCISCO OWNER'S ACKNOWLEDGMENT: STATE OF CALIFORNIA A NOTARY PUBLIC OR OTHER OFFICER COMPLETING THIS CERTIFICATE VERIFIES ONLY THE IDENTITY OF THE INDIVIDUAL WHO SIGNED THE DOCUMENT TO WHICH THIS CERTIFICATE IS ATTACHED AND NOT THE TRUTHFULNESS, ACCURACY, OR VALIDITY OF THAT DOCUMENT. STATE OF NEW LOFE APPROVALS: COUNTY OF All York THIS MAP IS APPROVED THIS 26th DAY OF October ON October 7th 202° BEFORE ME, Agento Madera, NOTARY PUBLIC BY ORDER NO. 203777 PERSONALLY APPEARED Christopher Brandt AUGUSTO MADERA WHO PROVED TO ME ON THE BASIS OF SATISFACTORY EVIDENCE TO BE THE PERSON(S) WHOSE Ner 12 NAME(S) IS/ARE SUBSCRIBED TO THE WITHIN INSTRUMENT AND ACKNOWLEDGED TO ME THAT BY: HE/SHE/THEY EXECUTED THE SAME IN HIS/HER/THEIR AUTHORIZED CAPACITY(IES), AND THAT BY ALARIC DEGRAFINRIED HIS/HER/THEIR SIGNATURE(S) ON THE INSTRUMENT THE PERSON(S), OR THE ENTITY UPON BEHALF ACTING DIRECTOR OF PUBLIC WORKS OF WHICH THE PERSON(S) ACTED, EXECUTED THE INSTRUMENT. CITY AND COUNTY OF SAN FRANCISCO I CERTIFY UNDER PENALTY OF PERJURY UNDER THE LAWS OF THE STATE OF New Lock THAT THE FOREGOING PARAGRAPH IS TRUE AND CORRECT. STATE OF CALIFORNIA WITNESS MY HAND AND OFFICIAL SEAL. SIGNATURE: APPROVED AS TO FORM: NOTARY PUBLIC, STATE OF _____ COMMISSION NO .: 01114636602 DENNIS J. HERRERA, CITY ATTORNEY MY COMMISSION EXPIRES: 10 30 201 COUNTY OF PRINCIPAL PLACE OF BUSINESS: _NL- York BY: DEPUTY CITY ATTORNEY TRUSTEE'S ACKNOWLEDGMENT: A NOTARY PUBLIC OR OTHER OFFICER COMPLETING THIS CERTIFICATE VERIFIES ONLY THE IDENTITY OF THE INDIVIDUAL WHO SIGNED THE DOCUMENT TO WHICH THIS CERTIFICATE IS ATTACHED AND NOT THE TRUTHFULNESS, ACCURACY, OR VALIDITY OF THAT DOCUMENT. STATE OF LIQLE OCMIN COUNTY OF SMA FORMASLD 2010 BEFORE ME, Michelle Patterson ON 10/02/2020 IOTARY PUBLIC CATHY LYNN Dow MOTION NO. PERSONALLY APPEARED ___ OF THE BOARD OF SUPERVISOR'S IN FILE NO. _____. WHO PROVED TO ME ON THE BASIS OF SATISFACTORY EVIDENCE TO BE THE PERSON(S) WHOSE NAME(S) IS/ARE SUBSCRIBED TO THE WITHIN INSTRUMENT AND ACKNOWLEDGED TO ME THAT HE/SHE/THEY EXECUTED THE SAME IN HIS/HER/THEIR AUTHORIZED CAPACITY(IES), AND THAT BY HIS/HER/THEIR SIGNATURE(S) ON THE INSTRUMENT THE PERSON(S), OR THE ENTITY UPON BEHALF OF WHICH THE PERSON(S) ACTED, EXECUTED THE INSTRUMENT. I CERTIFY UNDER PENALTY OF PERJURY UNDER THE LAWS OF THE STATE OF CM THAT THE FOREGOING PARAGRAPH IS TRUE AND CORRECT. WITNESS MY HAND AND OFFICIAL SEAL. SIGNATURE: _____ NOTARY PUBLIC, STATE OF _____ COMMISSION NO .: 229314 MY COMMISSION EXPIRES: 07/12/2023 COUNTY OF PRINCIPAL PLACE OF BUSINESS: SMA FRANCHCO

S-8183-SFD13_S-9173 FM 20200924.dwg

CITY AND COUNTY OF SAN FRANCISCO

BOARD OF SUPERVISOR'S APPROVAL: ON _____, 20__, THE BOARD OF SUPERVISOR'S OF THE CITY AND COUNTY OF SAN FRANCISCO, STATE OF CALIFORNIA APPROVED AND PASSED

THE SUBDIVIDER HAS FILED A STATEMENT FROM THE TREASURER AND TAX COLLECTOR OF THE CITY AND COUNTY OF SAN FRANCISCO, SHOWING THAT ACCORDING TO THE RECORDS OF HIS OR HER OFFICE THERE ARE NO LIENS AGAINST THIS SUBDIVISION OR ANY PART THEREOF FOR UNPAID STATE, COUNTY, MUNICIPAL OR LOCAL TAXES, OR SPECIAL ASSESSMENTS COLLECTED AS TAXES.

DATE:

I. ANGELA CALVILLO, CLERK OF THE BOARD OF SUPERVISORS OF THE CITY AND COUNTY OF SAN FRANCISCO, STATE OF CALIFORNIA, HEREBY STATE THAT SAID BOARD OF SUPERVISORS BY _. 20__. APPROVED THIS

IN TESTIMONY WHEREOF, I HAVE HEREUNTO SUBSCRIBED MY HAND AND CAUSED THE SEAL OF

. 2020

CITY AND COUNTY SURVEYOR'S STATEMENT:

I HEREBY STATE THAT I HAVE EXAMINED THIS MAP; THAT THE SUBDIVISION AS SHOWN IS SUBSTANTIALLY THE SAME AS IT APPEARED ON THE TENTATIVE MAP, AND ANY APPROVED ALTERATIONS THEREOF; THAT ALL PROVISIONS OF THE CALIFORNIA SUBDIVISION MAP ACT AND ANY LOCAL ORDINANCES APPLICABLE AT THE TIME OF APPROVAL OF THE TENTATIVE MAP HAVE BEEN COMPLIED WITH; AND THAT I AM SATISFIED THIS MAP IS TECHNICALLY CORRECT.

BRUCE R. STORRS, CITY AND COUNTY SURVEYOR

CITY AND COUNTY OF SAN FRANCISCO

DATE: OCTURISA 22 2020

BRUCE R. STORRS L.S. 6914



SURVEYOR'S STATEMENT:

THIS MAP WAS PREPARED BY ME OR UNDER MY DIRECTION AND IS BASED UPON A FIELD SURVEY IN CONFORMANCE WITH THE REQUIREMENTS OF THE SUBDIVISION MAP ACT AND LOCAL ORDINANCE AT THE REQUEST OF 75 HOWARD OWNER LP, A DELAWARE LIMITED PARTNERSHIP ON SEPTEMBER 1, 2017. I HEREBY STATE THAT ALL THE MONUMENTS ARE OF THE CHARACTER AND OCCUPY THE POSITIONS INDICATED OR THAT THEY WILL BE SET IN THOSE POSITIONS BEFORE DECEMBER 31, 2021 AND THAT THE MONUMENTS ARE, OR WILL BE, SUFFICIENT TO ENABLE THE SURVEY TO BE RETRACED. AND THAT THIS FINAL MAP SUBSTANTIALLY CONFORMS TO THE CONDITIONALLY APPROVED TENTATIVE MAP.

__, 20___.

Benjamin B. Ron DATE: 10-13-2020 BENJAMIN B. RON ONAL LAND PLS No. 5015 BENJAMIN B. RON PLS 5015

Jecempsel 4.

RECORDER'S STATEMENT:

SIGNED: _____

FILED THIS _____ DAY OF _____

AT ____ ____ M. IN BOOK _____ OF FINAL MAPS, AT PAGES _____, AT THE REQUEST OF MARTIN M. RON ASSOCIATES.

COUNTY RECORDER CITY AND COUNTY OF SAN FRANCISCO STATE OF CALIFORNIA

____, A COPY OF WHICH IS ON FILE IN THE OFFICE

FINAL MAP 9115

A 120 RESIDENTIAL UNIT AND 1 COMMERCIAL UNIT MIXED-USE CONDOMINIUM PROJECT BEING A SUBDIVISION OF THE LANDS DESCRIBED IN THAT CERTAIN GRANT DEED RECORDED MAY 9, 2017. DOCUMENT NO. 2017-K448648, OFFICIAL RECORDS

BEING A PORTION OF 100 VARA BLOCK 322

CITY AND COUNTY OF SAN FRANCISCO, STATE OF CALIFORNIA

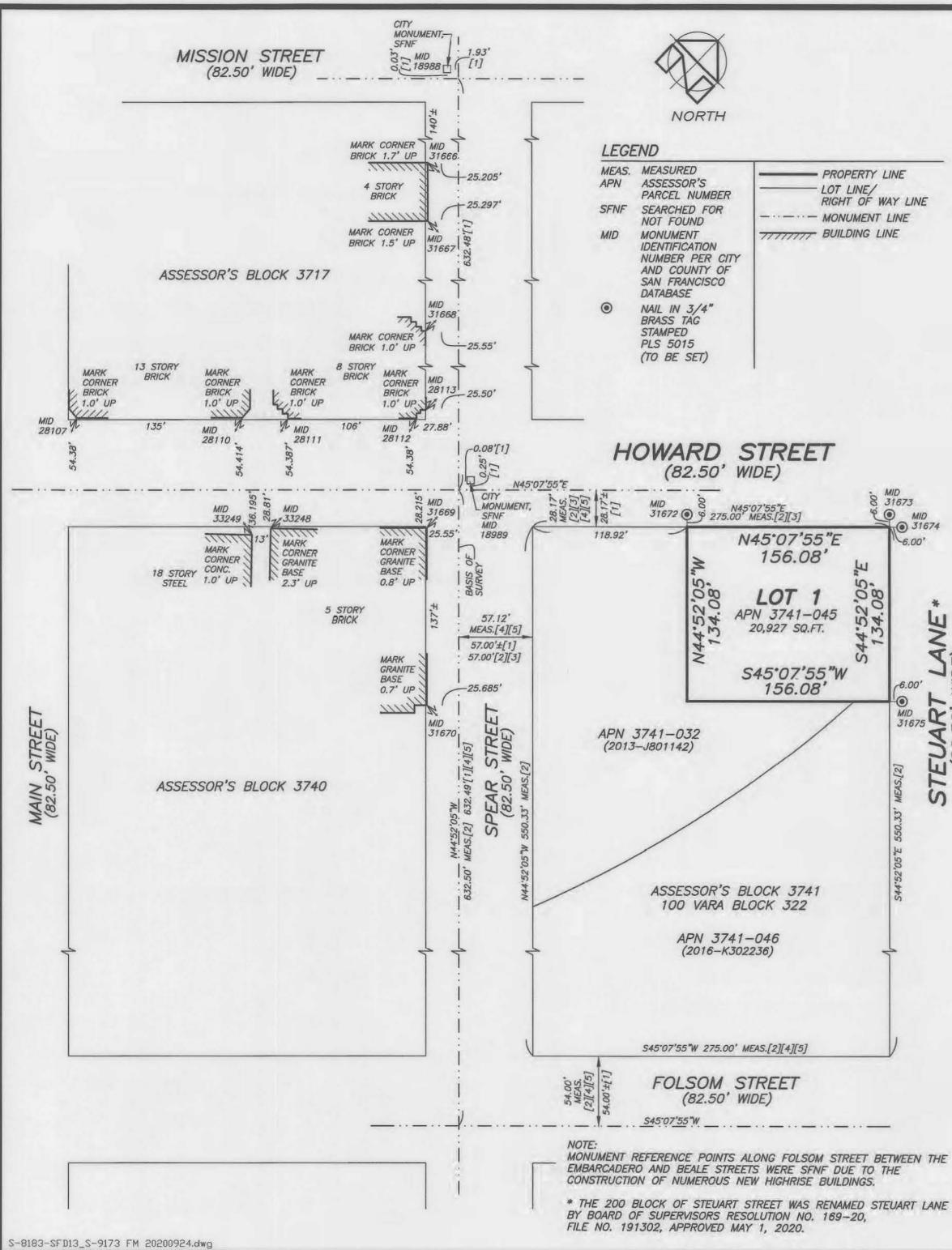
MARTIN M. RON ASSOCIATES, INC. Land Surveyors 859 Harrison Street, Suite 200 San Francisco California

OCTOBER 2020

APN: 3741-045

SHEET 1 OF 3 75 HOWARD STREET





NOTES:

1. ALL DISTANCES SHOWN IN FEET AND DECIMALS THEREOF.

- 2. ALL DISTANCES SHOWN FROM MONUMENT LINES TO MONUMENT REFER POINTS ARE RECORD AND MEASURED UNLESS NOTED OTHERWISE. SEE MAP REFERENCE [1].
- 3. ALL MONUMENT REFERENCE POINTS ALONG SPEAR AND HOWARD STREETS NOT SHOWN HEREON WERE SEARCHED FOR AND NOT FOUND.
- 4. ALL SURVEY POINTS REFERENCING PROPERTY LINES PER MAP REFERENCE ITEMS [3] THROUGH [5] THAT ARE NOT SHOWN HEREON WERE SEARCHED FOR AND NOT FOUND.
- 5. THE SUBDIVISION SHOWN HEREON IS SUBJECT TO THE TERMS AND
- CONDITIONS OF THE FOLLOWING DOCUMENT OR AS DESCRIBED BELOW: a) ABUTTER'S RIGHTS OF INGRESS AND EGRESS TO OR FROM THE FREEWAY HAVE BEEN RELINQUISHED IN THE DOCUMENT RECORDED OCTOBER 14, 1955, IN BOOK 6714, PAGE 524, OFFICIAL RECORDS. NOTE: FREEWAY NO LONGER EXISTS.
- b) A WAIVER OF ANY CLAIMS FOR DAMAGES BY REASON OF THE LOCATION, CONSTRUCTION, LANDSCAPING OR MAINTENANCE OF A CONTIGUOUS FREEWAY, HIGHWAY, ROADWAY OR TRANSIT FACILITY AS CONTAINED IN THE DOCUMENT RECORDED OCTOBER 14, 1955 AS BOOK 6714, PAGE 524 OF OFFICIAL RECORDS. NOTE: FREEWAY NO LONGER EXISTS.
- c) "MEMORANDUM OF DISPOSITION AND DEVELOPMENT AGREEMENT AND GRANT OF OPTION FOR ADDITIONAL SITE" RECORDED JUNE 26, 1997, DOCUMENT NO. 97-G178970, OFFICIAL RECORDS.
- d) MATTERS CONTAINED IN THAT CERTAIN "GRANT DEED" RECORDED SEPTEMBER 3, 1998, DOCUMENT NO. 98-G418536, OFFICIAL RECORDS.
- e) "DECLARATION OF USE LIMITATION" RECORDED AUGUST 18, 2000, DOCUMENT NO. 2000-G815534, OFFICIAL RECORDS.
- f) "NOTICE OF SPECIAL RESTRICTIONS UNDER THE PLANNING CODE" RECORDED MAY 11, 2016, DOCUMENT NO. 2016-K242910, OFFICIAL RECORDS.
- g) "NOTICE OF USE OF TDR" RECORDED JULY 7, 2016, DOCUMENT NO. 2016-K283941, OFFICIAL RECORDS.
- h) "NOTICE OF USE OF TDR" RECORDED JULY 7, 2016, DOCUMENT NO. 2016-K283942, OFFICIAL RECORDS.
- i) "NOTICE OF SPECIAL RESTRICTIONS UNDER THE PLANNING CODE" RECORDED JULY 12, 2016, DOCUMENT NO. 2016-K285543, OFFICIAL RECORDS.
- j) "NOTICE OF SPECIAL RESTRICTIONS UNDER THE PLANNING CODE" RECORDED JULY 12, 2016, DOCUMENT NO. 2016-K285544, OFFICIAL RECORDS.
- k) COVENANTS AS CONTAINED IN THE "QUITCLAIM DEED" RECORDED AUGUST 4. 2016, DOCUMENT NO. 2016-K302237, OFFICIAL RECORDS.
- 1) "MEMORANDUM OF EXCAVATION, SHORING AND UNDERPINNING AGREEMENT AND GRANT OF LICENSE" RECORDED MARCH 15, 2018, DOCUMENT NO. 2018-K589646, OFFICIAL RECORDS.
- m) "MEMORANDUM OF EXCAVATION, SHORING AND UNDERPINNING AGREEMENT AND GRANT OF LICENSE" RECORDED MARCH 15, 2018, DOCUMENT NO. 2018-K589647, OFFICIAL RECORDS.
- n) "DECLARATION OF USE" SPECIAL SIDEWALK PERMIT RECORDED AUGUST 11, 2020, DOCUMENT NO. 2020003434, OFFICIAL RECORDS.
- o) "DECLARATION OF USE" MINOR SIDEWALK ENCROACHMENT PERMIT RECORDED SEPTEMBER 2, 2020, DOCUMENT NO. 2020012207, OFFICIAL RECORDS.
- p) "DECLARATION OF USE" VAULT PERMIT RECORDED SEPTEMBER 24, 2020, DOCUMENT NO. 2020020947, OFFICIAL RECORDS.
- q) THE SUBDIVISION IS SUBJECT TO PERMITS ISSUED UNDER THE SAN FRANCISCO MUNICIPAL CODE INCLUDING, BUT NOT LIMITED TO, A SIDEWALK ENCROACHMENT PERMIT AND A VAULT PERMIT. THE OWNER(S) SHALL BE RESPONSIBLE FOR PAYING ANY AND ALL APPLICABLE ANNUAL PERMIT FEES AND/OR ASSESSMENT FEES. SUCH RESPONSIBILITIES SHALL BE MEMORIALIZED AND BUDGETED FOR IN THE SUBDIVISION OWNERS' FUTURE DECLARATION OF COVENANTS, CONDITIONS, AND RESTRICTIONS, OR EQUIVALENT INSTRUMENT.

FIELD SURVEY COMPLETION:

THE FIELD SURVEY FOR THIS MAP WAS COMPLETED ON 9/1/2019. ALL PHYSICAL DETAILS INCLUDING CITY AND PRIVATE MONUMENTATION SHOWN HEREON EXISTED AS OF THE FIELD SURVEY COMPLETION DATE, UNLESS OTHERWISE NOTED. NAILS AND TAGS STAMPED PLS 5015 THAT REFERENCE THE PROPERTY CORNERS WILL BE SET PRIOR TO 12/31/2021.

	BASIS OF SURVEY:
	THE CITY MONUMENT LINE ON SPEAR STREET AS SHOWN HEREON
RENCE	IS THE BASIS OF SURVEY. SEE MAP REFERENCE [1].

BASIS OF BEARINGS:

THE SOUTHEASTERLY LINE OF HOWARD STREET IS TAKEN TO BE N45'07'55"E AS SHOWN ON THAT CERTAIN PARCEL MAP FILED DECEMBER 22, 1981 IN BOOK 22 OF PARCEL MAPS AT PAGES 61, SAN FRANCISCO COUNTY RECORDS.

MAP REFERENCES:

- [1] CITY OF SAN FRANCISCO MONUMENT MAP NO. 317 ON FILE IN THE OFFICE OF THE CITY AND COUNTY SURVEYOR.
- [2] BLOCK DIAGRAM OF 100 VARA BLOCK 322 DATED MAY 23, 1907 ON FILE IN THE OFFICE OF THE CITY AND COUNTY SURVEYOR.
- [3] THAT CERTAIN PARCEL MAP RECORDED DECEMBER 22, 1981 IN BOOK 22 OF PARCEL MAPS, PAGE 61, OFFICIAL RECORDS OF THE CITY AND COUNTY OF SAN FRANCISCO.
- [4] THAT CERTAIN PARCEL MAP RECORDED APRIL 30, 1996 IN BOOK 42 OF PARCEL MAPS, PAGE 150, OFFICIAL RECORDS OF THE CITY AND COUNTY OF SAN FRANCISCO.
- [5] THAT CERTAIN PARCEL MAP RECORDED JUNE 26, 1997 IN BOOK 43 OF PARCEL MAPS, PAGE 90, OFFICIAL RECORDS OF THE CITY AND COUNTY OF SAN FRANCISCO.

FINAL MAP 9115

A 120 RESIDENTIAL UNIT AND 1 COMMERCIAL UNIT MIXED-USE CONDOMINIUM PROJECT BEING A SUBDIVISION OF THE LANDS DESCRIBED IN THAT CERTAIN GRANT DEED RECORDED MAY 9, 2017, DOCUMENT NO. 2017-K448648, OFFICIAL RECORDS

BEING A PORTION OF 100 VARA BLOCK 322

CITY AND COUNTY OF SAN FRANCISCO, STATE OF CALIFORNIA

1"=60 FEET 30 60 120	MARTIN M. RON ASSOCIATES, INC. Land Surveyors 859 Harrison Street, Suite 200 San Francisco California OCTOBER 2020 SCALE: 1" = 60' SHEET 2 OF 3	
GRAPHIC SCALE	APN: 3741–045 75 HOWARD STRE	ET

6.00'

4

Z

54

20

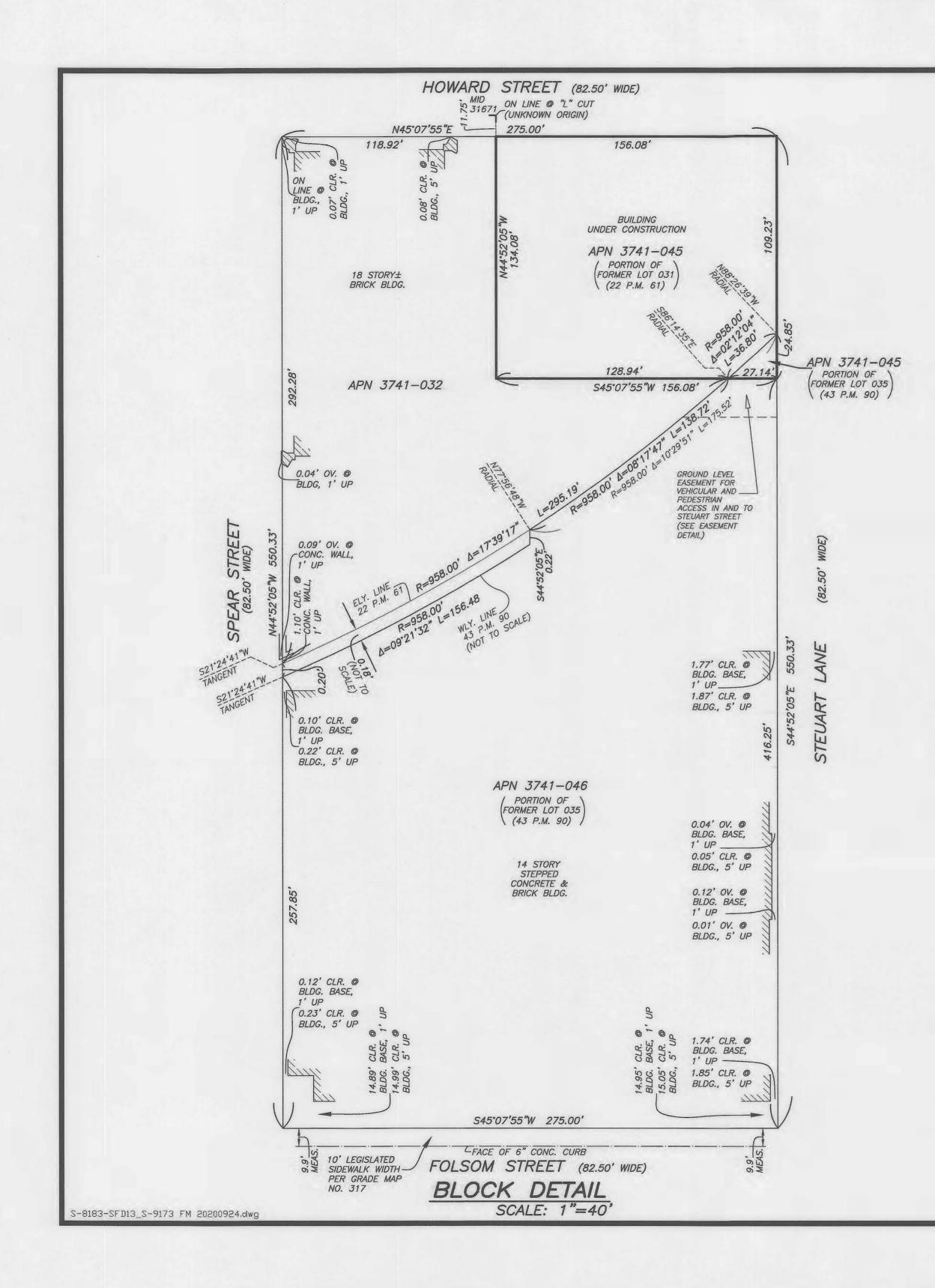
8.05

L

S

IM



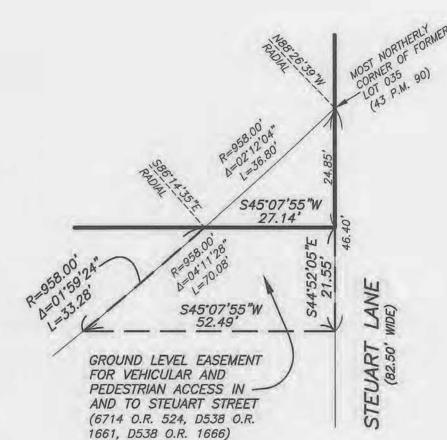




DATABASE

LEGEND

	1. Alteria		
APN	ASSESSOR'S PARCEL NUMBER	٦	FOUND CUT IN CURB (UNKNOWN ORIGIN)
P.M. ELY. WLY CLR.	PARCEL MAPS EASTERLY WESTERLY CLEAR OF PROPERTY LINE		- PROPERTY LINE - LOT LINE/ RIGHT OF WAY LINE - EASEMENT LINE
OV. BLDG. CONC. MEAS.	OVER PROPERTY LINE BUILDING CONCRETE MEASURED		- BUILDING LINE - CURB LINE
MID	MONUMENT IDENTIFICATION NUMBER PER CITY AND COUNTY OF SAN FRANCISCO		



EASEMENT DETAIL SCALE: 1"=20"

GENERAL NOTES:

a) THIS MAP IS THE SURVEY MAP PORTION OF THE CONDOMINIUM PLAN AS DESCRIBED IN CALIFORNIA CIVIL CODE SECTIONS 4120 AND 4285. THIS CONDOMINIUM PROJECT IS LIMITED TO A MAXIMUM NUMBER OF 120 DWELLING UNITS AND 1 COMMERCIAL UNIT.

b) ALL INGRESS(ES), EGRESS(ES), PATH(S) OF TRAVEL, FIRE/EMERGENCY EXIT(S) AND EXITING COMPONENTS, EXIT PATHWAY(S) AND PASSAGEWAY(S), STAIRWAY(S), CORRIDOR(S), ELEVATOR(S), AND COMMON USE ACCESSIBLE FEATURE(S) AND FACILITIES SUCH AS RESTROOMS THAT THE BUILDING CODE REQUIRES FOR COMMON USE SHALL BE HELD IN COMMON UNDIVIDED INTEREST.

c) UNLESS SPECIFIED OTHERWISE IN THE GOVERNING DOCUMENTS OF A CONDOMINIUM HOMEOWNERS' ASSOCIATION, INCLUDING ITS CONDITIONS, COVENANTS AND RESTRICTIONS, THE HOMEOWNERS ASSOCIATION SHALL BE RESPONSIBLE, IN PERPETUITY, FOR THE MAINTENANCE, REPAIR, AND REPLACEMENT OF:

(i) ALL GENERAL USE COMMON AREA IMPROVEMENTS; AND

(ii) ALL FRONTING SIDEWALKS, ALL PERMITTED OR UNPERMITTED PRIVATE ENCROACHMENTS AND PRIVATELY MAINTAINED STREET TREES FRONTING THE PROPERTY, AND ANY OTHER OBLIGATION IMPOSED ON PROPERTY OWNERS FRONTING A PUBLIC RIGHT-OF-WAY PURSUANT TO THE PUBLIC WORKS CODE OR OTHER APPLICABLE MUNICIPAL CODES

d) IN THE EVENT THE AREAS IDENTIFIED IN (c) (ii) ARE NOT PROPERLY MAINTAINED, REPAIRED, AND REPLACED ACCORDING TO THE CITY REQUIREMENTS, EACH HOMEOWNER SHALL BE RESPONSIBLE TO THE EXTENT OF HIS/HER PROPORTIONATE OBLIGATION TO THE HOMEOWNERS' ASSOCIATION FOR THE MAINTENANCE, REPAIR, AND REPLACEMENT OF THOSE AREAS. FAILURE TO UNDERTAKE SUCH MAINTENANCE, REPAIR, AND REPLACEMENT MAY RESULT IN CITY ENFORCEMENT AND ABATEMENT ACTIONS AGAINST THE HOMEOWNERS' ASSOCIATION AND/OR THE INDIVIDUAL HOMEOWNERS, WHICH MAY INCLUDE, BUT NOT BE LIMITED TO IMPOSITION OF A LIEN AGAINST THE HOMEOWNER'S PROPERTY.

e) APPROVAL OF THIS MAP SHALL NOT BE DEEMED APPROVAL OF THE DESIGN, LOCATION, SIZE, DENSITY OR USE OF ANY STRUCTURE(S) OR ANCILLARY AREAS OF THE PROPERTY ASSOCIATED WITH STRUCTURES, NEW OR EXISTING, WHICH HAVE NOT BEEN REVIEWED OR APPROVED BY APPROPRIATE CITY AGENCIES NOR SHALL SUCH APPROVAL CONSTITUTE A WAIVER OF THE SUBDIVIDER'S OBLIGATION TO ABATE ANY OUTSTANDING MUNICIPAL CODE VIOLATIONS. ANY STRUCTURES CONSTRUCTED SUBSEQUENT TO APPROVAL OF THIS FINAL MAP SHALL COMPLY WITH ALL RELEVANT MUNICIPAL CODES, INCLUDING BUT NOT LIMITED TO THE PLANNING, HOUSING AND BUILDING CODES, IN EFFECT AT THE TIME OF ANY APPLICATION FOR REQUIRED PERMITS.

f) BAY WINDOWS, FIRE ESCAPES AND OTHER ENCROACHMENTS (IF ANY SHOWN HEREON, THAT EXIST, OR THAT MAY BE CONSTRUCTED) ONTO OR OVER HOWARD STREET OR STEUART LANE, ARE PERMITTED THROUGH AND ARE SUBJECT TO THE RESTRICTIONS SET FORTH IN THE BUILDING CODE AND PLANNING CODE OF THE CITY AND COUNTY OF SAN FRANCISCO. THIS MAP DOES NOT CONVEY ANY OWNERSHIP INTEREST IN SUCH ENCROACHMENT AREAS TO THE CONDOMINIUM UNIT OWNER(S).

g) SIGNIFICANT ENCROACHMENTS, TO THE EXTENT THEY WERE VISIBLE AND OBSERVED, ARE NOTED HEREON. HOWEVER, IT IS ACKNOWLEDGED THAT OTHER ENCROACHMENTS FROM/ONTO ADJOINING PROPERTIES MAY EXIST OR BE CONSTRUCTED. IT SHALL BE THE RESPONSIBILITY SOLELY OF THE PROPERTY OWNERS INVOLVED TO RESOLVE ANY ISSUES THAT MAY ARISE FROM ANY ENCROACHMENTS WHETHER DEPICTED HEREON OR NOT. THIS MAP DOES NOT PURPORT TO CONVEY ANY OWNERSHIP INTEREST IN AN ENCROACHMENT AREA TO ANY PROPERTY OWNER.

ASSESSOR'S PARCEL NUMBERS FOR PROPOSED CONDOMINIUM UNITS

LOT NO.	CONDOMINIUM UNIT NO.	PROPOSED ASSESSOR'S PARCEL NUMBER
LOT 1	1 THRU 121	APN 3741-047 THRU 167

NOTE: THE PROPOSED ASSESSOR'S PARCEL NUMBERS SHOWN HEREON ARE FOR INFORMATIONAL USE ONLY AND SHOULD NOT BE RELIED UPON FOR ANY OTHER PURPOSE.

FINAL MAP 9115 A 120 RESIDENTIAL UNIT AND 1 COMMERCIAL UNIT MIXED-USE CONDOMINIUM PROJECT BEING A SUBDIVISION OF THE LANDS DESCRIBED IN THAT CERTAIN GRANT DEED RECORDED MAY 9, 2017, DOCUMENT NO. 2017-K448648, OFFICIAL RECORDS BEING A PORTION OF 100 VARA BLOCK 322 CITY AND COUNTY OF SAN FRANCISCO, STATE OF CALIFORNIA MARTIN M. RON ASSOCIATES, INC. Land Surveyors 1"=40 FEET 859 Harrison Street, Suite 200 20 40 80 San Francisco California SCALE: 1'' = 40'SHEET 3 OF 3 OCTOBER 2020

GRAPHIC SCALE

APN: 3741-045

75 HOWARD STREET



From:	Mapping, Subdivision (DPW)
To:	BOS Legislation, (BOS)
Cc:	<u>Spitz, Jeremy (DPW); TOM, CHRISTOPHER (CAT); MARQUEZ, JENINE (CAT); SKELLEN, LAUREN (CAT); Suskind,</u> <u>Suzanne (DPW); PETERSON, ERIN (CAT); Ryan, James (DPW)</u>
Subject:	PID:9115 BOS Final Map Submittal
Date:	Friday, December 4, 2020 2:20:25 PM
Attachments:	Order203777.docx.pdf Summary.pdf 9115 Motion 20201016.doc 9115 SIGNED MOTION 20201204.pdf 9115 - DCP Conditional Approval 20161103.pdf 9115 UPDATED TAX CERTIFICATE 20201204.pdf 9115 SIGNED MYLAR 20201204.pdf

To: Board of Supervisors,

The following map is being forwarded to you for your information, as this map will be in front of you for approval at the December 15, 2020 meeting.

Please view link below which hold the documents for review:

RE: Final Map signature for 75 Howard Street & 2 Folsom Street, PID: 9115

Regarding: BOS Approval for Final Map APN: 3741/031 & 035 Project Type: 121 Units New Condominium

See attached documents:

- PDF of signed DPW Order and DocuSign Summary
- Word document of Motion and signed Motion
- PDF of DCP conditional approval & conditions
- PDF of current Tax Certificate
- PDF of signed Mylar map

If you have any questions regarding this submittal please feel free to contact James Ryan at 628.271.2132 or by email at <u>James.Ryan@sfdpw.org</u>.

Kind regards,

Jessica Mendoza | Subdivision and Mapping Bureau of Street Use & Mapping | San Francisco Public Works 49 South Van Ness Avenue, 9th Floor | San Francisco, CA 94103 Jessica.Mendoza@sfdpw.org