File No	210051	Committee Item No	1
		Board Item No.	13

# **COMMITTEE/BOARD OF SUPERVISORS**

	AGENDA PACKET CON	ITENTO LIOT	
Committee:	Budget & Finance Committee	Date	February 24, 2021
Board of Su	pervisors Meeting	Date	March 2, 2021
Cmte Boar	Motion Resolution Ordinance Legislative Digest Budget and Legislative Analys Youth Commission Report Introduction Form Department/Agency Cover Let MOU Grant Information Form Grant Budget Subcontract Budget Contract/Agreement Form 126 – Ethics Commission Award Letter Application Public Correspondence	ter and/or R	eport
OTHER	(Use back side if additional sp	ace is neede	ed)
	PUC Resolution No. 20-0217 General Plan Referral - November 1 PUC Presentation - February 24, 20		
	<b>by:</b> Linda Wong <b>by:</b> Linda Wong	_	oruary 18, 2021 ebruary 25, 2021

	[Transfer of \$500,000]	Real Property	- Portion of Fo	rmer Wool Rai	nch - Alameda	County, Califor	nıa -
2	•						

Resolution authorizing the Director of Property to execute a Quitclaim Deed and the San Francisco Public Utilities Commission (SFPUC) General Manager to execute an Agreement for Sale of Real Estate for the conveyance of real property by the City and County of San Francisco to the East Bay Regional Park District, commonly known as a portion of the Former Wool Ranch, Assessor's Parcel Block No. 096-0090-005-11 (20 acres); adopting findings under the California Environmental Quality Act; adopting findings that the conveyance is consistent with the General Plan, and the eight priority policies of Planning Code, Section 101.1; adopting findings declaring that the real property is "exempt surplus land;" and authorizing the Director of Property and the SFPUC General Manager to execute any documents, make certain modifications, and take certain actions in furtherance of this Resolution, as defined herein.

WHEREAS, The City and County of San Francisco (City), under the jurisdiction of the San Francisco Public Utilities Commission (SFPUC), owns certain real property located in an unincorporated portion of Alameda County near the Town of Sunol, California that constitutes approximately 20 acres (Property) of underutilized unimproved agricultural property designated as Assessor Parcel Block No. 096-0090-005-11; and

WHEREAS, The City acquired the Property in 2019 as part of the SFPUC's acquisition of the former 786.63-acre Wool Ranch (Former Wool Ranch) for watershed purposes, pursuant to that certain deed recorded on November 13, 2019, in the Official Records of Alameda County; and

WHEREAS, The Property is unimproved, except for a water well and fencing, and is not considered primary watershed land; and

1	WHEREAS, Even though the City had no use for the Property, it purchased the
2	Property because the Former Wool Ranch owners would not sell the ranch to the City unless
3	the City also acquired the Property; and
4	WHEREAS, Because the SFPUC has no utility purpose for the Property, SFPUC
5	management proposed to sell the Property to raise needed funds for the SFPUC Water
6	Enterprise and executed a statement of underutilization for the Property dated January 13,
7	2020; and
8	WHEREAS, The noticing requirements of the State Surplus Lands Act (as amended by
9	Assembly Bill 1486 as of January 1, 2020) are not applicable here because, pursuant to
10	California Government Code, Section 54221(f)(i)(D), the Property constitutes "exempt surplus
11	property" as its proposed conveyance will be to another local agency for that local agency's
12	use; and
13	WHEREAS, Per Section 23.3 of the Administrative Code, the City may convey the
14	Property to the East Bay Regional Park District (Park District) without a competitive bidding
15	process if the Board of Supervisors determines a competitive process "is impractical,
16	impossible, or is otherwise not in the public interest, including, for example only and not by
17	way of limitation, when the Real Property is not capable of independent development, will be
18	exchanged for other Real Property, or when the Board determines that a negotiated direct
19	Conveyance of the Real Property will further a public purpose." (S.F. Admin. Code, Sec.

WHEREAS, By Resolution No. 20-0217, the SFPUC Commission found that, in this case, a competitive bidding process is impractical because the Property is landlocked by the Park District's adjacent lands and there is no possible party other than the Park District to which the City, through the SFPUC, may convey the Property, and the Commission further found the conveyance will further a public purpose because the Park District's adjoining

23.3); and

20

21

22

23

24

25

1	property is designated as parkland and the Park District intends to integrate the Property into
2	its adjoining parkland; and
3	WHEREAS, On October 27, 2020, per Commission Resolution No. 20-0217, the
4	SFPUC Commission declared the Property surplus to its utility needs pursuant to Charter,
5	Section 8B.121(e), and approved the terms and conditions of the Agreement for Sale of Real
6	Estate (Sale Agreement), subject to approval by the Board of Supervisors; and
7	WHEREAS, A City-hired MAI appraiser, Mateo Advisors, LLC, appraised the fair
8	market value of the Property as of March 25, 2020, at \$500,000 and the City's Director of
9	Property approved the appraisal on September 24, 2020; and
10	WHEREAS, On September 3, 2020, the Park District agreed to purchase the Property
11	for \$500,000 pursuant to the terms of the Sale Agreement; and
12	WHEREAS, City, through the SFPUC, will sell the Property to the Park District on an
13	"as is-where is basis;" and
14	WHEREAS, The City's Planning Department has found that the transactions
15	contemplated by the Sale Agreement are consistent with the City's General Plan, and with the
16	eight priority policies of Planning Code, Section 101.1, a copy of these findings are on file
17	with the Clerk of the Board of Supervisors under File No. 210051, and are incorporated
18	herein by this reference; and
19	WHEREAS, On October 27, 2020, per Resolution No. 20-0217, the SFPUC
20	Commission determined that this action does not constitute a project under California
21	Environmental Quality Act (CEQA) Guidelines, Section 15378 because there would be no
22	physical change in the environment, and the Board of Supervisors hereby adopts this
23	determination as its own; now, therefore, be it
24	RESOLVED, That this Board of Supervisors further declares the Property to be
25	"exempt surplus land" under California Government Code, Section 54221(f)(1)(D) because a

1	"local agency is transferring [the Property] to another local, state, or federal agency for the
2	agency's use;" and, be it
3	FURTHER RESOLVED, That this Board of Supervisors further declares that in
4	accordance with Section 23.3 of the Administrative Code, that a competitive bidding process
5	for the conveyance of the Property is impractical and impossible because the Property is
6	landlocked, remote, and thus extremely unlikely to be capable of independent development;
7	and, be it
8	FURTHER RESOLVED, That this Board of Supervisors further declares that in
9	accordance with Section 23.3 of the Administrative Code, the proposed conveyance will
10	further a public purpose because the Park District's adjoining property is designated as
11	parkland and the Park District intends to integrate the Property into its adjoining parkland;
12	and, be it
13	FURTHER RESOLVED, That this Board of Supervisors hereby ratifies, approves, and
14	authorizes all actions heretofore taken by any City official in connection with the Sale
15	Agreement; and, be it
16	FURTHER RESOLVED, That this Board of Supervisors hereby approves the terms and
17	conditions of the Sale Agreement; and, be it
18	FURTHER RESOLVED, That this Board of Supervisors authorizes and directs City's
19	Director of Property to execute the Deed, and the SFPUC General Manager to execute and
20	deliver the Sale Agreement to the Park District; and, be it
21	FURTHER RESOLVED, That this Board of Supervisors hereby authorizes the City's
22	Director of Property and/or the SFPUC General Manager to enter into any amendments or
23	modifications to the Deed or the Sale Agreement, including without limitation, the exhibits, that

City's Director of Property and/or the SFPUC General Manager determines, in consultation

with the City Attorney, are in the best interest of the City; do not materially increase the

24

25

1	obligations or liabilities of the City; are necessary or advisable to effectuate the purposes and
2	intent of the Sale Agreement or this Resolution; and are in compliance with all applicable
3	laws, including the City Charter; and be it
4	FURTHER RESOLVED, That the Board of Supervisors authorize the SFPUC General
5	Manager and/or City's Director of Property to take any and all other steps they, in consultation
6	with the City Attorney, deem necessary and advisable to effectuate the purpose and intent of
7	this Resolution; and, be it
8	FURTHER RESOLVED, That within thirty (30) days of the agreement being fully
9	executed by all parties, the SFPUC shall provide the final agreement to the Clerk of the Board
10	for inclusion into the official file.
11	
12	
13	
14	
15	
16	
17	
18	
19	
20	
21	
22	
23	
24	
25	

#### AGREEMENT FOR SALE OF REAL ESTATE

by and between

#### CITY AND COUNTY OF SAN FRANCISCO,

a California municipal corporation, acting by and through its Public Utilities Commission, as Seller.

and

#### EAST BAY REGIONAL PARK DISTRICT,

a California special district, as Buyer,

for the sale and purchase of

approximately 20 acres of unimproved real property commonly known as Assessor's Parcel No. 096-0090-005-11, located in an unincorporated area of Alameda County, California

202	
, 202	0

#### TABLE OF CONTENTS

			<u>Page</u>
1.	SALI	E AND PURCHASE	2
2.	PURG	CHASE PRICE	2
3.	TITL	E	2
	3.1	Conditions of Title	2
	3.2	Buyer's Responsibility for Title Insurance	3
4.	"AS-	IS" PURCHASE; RELEASE OF CITY	3
	4.1	Buyer's Independent Investigation	3
	4.2	Property Disclosures	4
	4.3	Entry and Indemnity	4
	4.4	"As-Is" Purchase	5
	4.5	Release of City	5
5.	CON	DITIONS PRECEDENT	6
	5.1	Buyer's Conditions Precedent	6
	5.2	Contingency Period	6
	5.3	City's Condition Precedent	7
	5.4	Failure of City's Conditions Precedent	7
6.	ESCF	ROW AND CLOSING	7
	6.1	Escrow	7
	6.2	Closing Date	7
	6.3	Deposit of Documents	7
	6.4	Taxes	8
	6.5	Title Company as Real Estate Reporting Person	8
7.	RISK	OF LOSS	8
	7.1	Loss	8
	7.2	Self-Insurance	9
8.	EXPI	ENSES	9
	8.1	Expenses	9
	8.2	Brokers	9
9.	LIQU	JIDATED DAMAGES	9
10.	GEN	ERAL PROVISIONS	10
	10.1	Notices	10
	10.2	Successors and Assigns	10

10.3	Amendments	11
10.4	Authority of Buyer	11
10.5	Buyer's Representations and Warranties	11
10.6	Governing Law	11
10.7	Merger of Prior Agreements	12
10.8	Parties and Their Agents	12
10.9	Interpretation of Agreement	12
10.10	Attorneys' Fees	12
10.11	Time of Essence	12
10.12	No Merger	13
10.13	Non-Liability of City Officials, Employees, and Agents	13
10.14	Conflicts of Interest	13
10.15	Notification of Limitations on Contributions	13
10.16	Sunshine Ordinance	13
10.17	Tropical Hardwood and Virgin Redwood Ban	14
10.18	No Recording	14
10.19	Effective Date	14
10.20	Severability	14
10.21	Counterparts	14
10.22	Cooperative Drafting	14

#### LIST OF EXHIBITS

EXHIBIT A	LEGAL DESCRIPTION OF CITY'S REAL PROPERTY
EXHIBIT A-1	DEPICTION OF CITY'S REAL PROPERTY
	DECORD OF CURITIES

EXHIBIT B RECORD OF SURVEY

EXHIBIT C FORM OF QUITCLAIM DEED CITY'S ACCESS PERMIT CITY'S PROPERTY DISCLOSURE EXHIBIT D

EXHIBIT E

#### AGREEMENT FOR SALE OF REAL ESTATE

unimproved real property located in an unincorporated area of Alameda County, State of California

THIS AGREEMENT FOR SA	LE OF REAL ESTATE (this "Agreement") dated for
reference purposes only as of	, 2020, is by and between the CITY AND COUNTY
OF SAN FRÂNCISCO, a California m	unicipal corporation ("City"), by and through its Public
Utilities Commission ("SFPUC"), and	d the EAST BAY REGIONAL PARK DISTRICT, a
California special district ("Buyer"). S	eller and Buyer are sometimes collectively referred to in
this Agreement as the "Parties" or singu	ılarly as a " <b>Party</b> ."

THIS AGREEMENT IS MADE WITH REFERENCE TO THE FOLLOWING FACTS AND CIRCUMSTANCES:

- **A.** City, through the SFPUC, owns the real property located in an unincorporated area of Alameda County designated as Assessor's Parcel No. 096-0090-005-11 and more particularly described in <u>Section 1</u> [Sale and Purchase] below ("**City's Real Property**"). City's Real Property is unimproved except for a water well and fencing.
- **B.** Buyer owns real property located adjacent to City's Real Property as more particularly depicted in the Record of Survey shown on the attached <u>Exhibit B</u> ("Buyer's Adjoining Property"). Buyer's Adjoining Property is designated as parkland and Buyer has requested City to convey City's Real Property to Buyer so that Buyer may integrate City's Real Property into its neighboring parkland, which is sometimes leased to private parties for grazing purposes.
- C. The SFPUC recommends the sale of City's Real Property because it is not essential and surplus to the SFPUC's utility needs. On \_\_\_\_\_\_\_, the SFPUC Commission adopted Resolution \_\_\_\_\_\_ declaring the City's Real Property as "exempt surplus land" under the State Surplus Lands Act. Further, because the Parties are both public agencies, State Surplus Lands Act noticing requirements do not apply to the sale of City's Real Property as contemplated by this Agreement.
- **D.** Pursuant to a written appraisal dated as of March 25, 2020 conducted by John S. Mateo MAI of Mateo Advisors LLC, the fair market value of City's Real Property was determined to be Five Hundred Thousand Dollars (\$500,000). City has determined that a competitive bidding process would be impractical and unnecessary because (1) City's Real Property is landlocked, remote, and thus it is extremely unlikely to be capable of independent development; (2) the proposed conveyance of City's Real Property to Buyer for use as parkland or grazing is in the public interest as a continuing use that, at no cost to City, benefits and complements City's ownership and use of nearby watershed lands, and (3) based on Buyer's ownership of Buyer's Adjoining Property, Buyer appears to be the only potential purchaser of City's Real Property and is willing to pay its full appraised value.
- **E.** Buyer and City executed a Letter of Intent dated as of February 27, 2020 ("**LOI**") to propose nonbinding terms for the sale of City's Real Property. Pursuant to the terms of the LOI, Buyer deposited Nine Thousand Dollars (\$9,000.00) into escrow established with the Title Company (defined in Section 2(a) [Purchase Price] below) on March 16, 2020. Since then, Buyer deposited an additional One Thousand Dollars (\$1,000.00) into such escrow, so that the Title Company currently holds Ten Thousand Dollars (\$10,000.00) in such escrow.
- **F.** Buyer desires to purchase City's Real Property and City is willing to sell City's Real Property, subject to approval by City's Board of Supervisors and Mayor and the Buyer's Board of Directors, on the terms and conditions set forth below.

ACCORDINGLY, for good and valuable consideration, the receipt and sufficiency of which are hereby acknowledged, City and Buyer hereby agree as follows:

#### 1. SALE AND PURCHASE

Subject to the terms, covenants, and conditions set forth in this Agreement, City shall sell to Buyer, and Buyer shall purchase from City, City's interest in City's Real Property, which is located in an unincorporated area of Alameda County, State of California, and more particularly described in the attached **Exhibit A**, and generally shown on the map attached as **Exhibit A-1**.

#### 2. PURCHASE PRICE

The purchase price for City's Real Property is Five Hundred Thousand Dollars (\$500,000) ("**Purchase Price**"). Buyer shall pay the Purchase Price as follows:

- (a) Prior to the Effective Date (defined in Section 10.19 [Effective Date] below), Buyer deposited into an escrow held by Chicago Title Company, One Embarcadero Center, Suite 250, San Francisco, California 94111, Attention: MaryPat Noeker ("Title Company"), the sum of Ten Thousand Dollars (\$10,000) as an earnest money deposit ("Initial Deposit").
- (b) Within five (5) business days following the date Buyer waives and removes all of Buyer's Conditions Precedent (defined in Section 5.1 [Buyer's Conditions Precedent] below), Buyer will increase the Initial Deposit to Fifty Thousand Dollars (\$50,000) by depositing into escrow an additional Forty Thousand Dollars (\$40,000) ("Second Deposit," and together with the Initial Deposit, the "Deposit") in valid United States currency. If requested by the Parties, the Deposit will be held in an interest-bearing account, and all interest that accrues on the Deposit will be deemed a part of the Deposit. On the date Buyer's Conditions Precedent are approved or waived ("Contingency Waiver Date"), the Deposit will be nonrefundable unless the transaction contemplated under this Agreement is not consummated due to a material default by City, a failure of City's Conditions Precedent (defined in Section 5.4 [Failure of City's Conditions Precedent] below), or a failure of any closing condition despite neither Party being in default. At the Closing (defined below), the Deposit shall be paid to City and credited against the Purchase Price.
- (c) Buyer shall pay the balance of the Purchase Price, which is Four Hundred Fifty Thousand Dollars (\$450,000), to City at the consummation of the purchase and sale contemplated by this Agreement ("Closing").

All sums payable under this Agreement including the Deposit, shall be paid in immediately available funds of lawful money of the United States of America.

#### 3. TITLE

#### 3.1 Conditions of Title

At the Closing, City will quitclaim its entire right, title, and interest in and to City's Real Property to Buyer by quitclaim deed in the form attached as **Exhibit C** ("**Deed**"). Title to City's Real Property shall be subject to (**a**) liens of local real estate taxes and assessments, (**b**) all existing exceptions and encumbrances, whether or not disclosed by a current preliminary title report or the public records or any other documents reviewed by Buyer pursuant to <u>Section 5.1</u> [Buyer's Conditions Precedent] below, and any other exceptions to title that would be disclosed by an accurate and thorough investigation, survey, or inspection of City's Real Property, and (**c**) all items of which Buyer has actual or constructive notice or knowledge.

#### 3.2 Buyer's Responsibility for Title Insurance

Buyer understands and agrees that the right, title, and interest in City's Real Property shall not exceed that vested in City, and City is under no obligation to furnish any policy of title insurance in connection with this transaction. Buyer recognizes that any fences or other physical monument of City's Real Property's boundary lines may not correspond to the legal description of City's Real Property. City shall not be responsible for any discrepancies in the parcel area or location of the property lines or any other matters that an accurate survey or inspection might reveal. It is Buyer's sole responsibility to obtain a survey from an independent surveyor and a policy of title insurance from a title company, if desired.

#### 4. "AS-IS" PURCHASE; RELEASE OF CITY

#### 4.1 Buyer's Independent Investigation

Buyer acknowledges that City has only recently purchased City's Real Property and, except for the information provided to City prior to such purchase as identified on the attached **Exhibit E**, City has no knowledge regarding City's Real Property based on City's ownership or use of City's Real Property or any inspection of City's Real Property conducted by or on behalf of City. Buyer represents and warrants to City that Buyer has performed a diligent and thorough inspection and investigation of each and every aspect of City's Real Property, either independently or through agents of Buyer's choosing, including the following matters (collectively, the "**Property Conditions**").

- (a) All matters relating to title including the existence, quality, nature, and adequacy of City's interest in City's Real Property and the existence of physically open and legally sufficient access to City's Real Property.
- **(b)** The zoning and other legal status of City's Real Property, including the compliance of City's Real Property or its operation with any applicable codes, laws, regulations, statutes, ordinances and private or public covenants, conditions, and restrictions, and all governmental and other legal requirements such as taxes, assessments, use permit requirements, and building and fire codes.
- (c) The quality, nature, adequacy, and physical condition of City's Real Property, including the structural elements, foundation, roof, interior, landscaping, parking facilities, and the electrical, mechanical, HVAC, plumbing, sewage, and utility systems, facilities, and appliance, and all other physical and functional aspects of City's Real Property.
- (d) The quality, nature, adequacy, and physical, geological and environmental condition of City's Real Property (including soils and any groundwater), and the presence or absence of any Hazardous Materials in, on, under, or about City's Real Property or any other real property in the vicinity of City's Real Property. As used in this Agreement, "Hazardous Material" shall mean any material that, because of its quantity, concentration, or physical or chemical characteristics, is now or hereafter deemed by any federal, state, or local governmental authority to pose a present or potential hazard to human health or safety or to the environment.
- **(e)** The suitability of City's Real Property for Buyer's intended uses. Buyer represents and warrants that its intended primary use of City's Real Property is parkland and/or grazing purposes.
  - (f) The economics and development potential, if any, of City's Real Property.
  - (g) All other matters of material significance affecting City's Real Property.

#### **4.2** Property Disclosures

Buyer acknowledges that City has disclosed the matters relating to City's Real Property referred to in the attached **Exhibit E**. Nothing contained in such **Exhibit E** shall limit any of the provisions of this Article or relieve Buyer of its obligations to conduct a diligent inquiry under this Agreement, nor shall any such matters limit any of the provisions of <u>Section 4.4</u> ["As-Is" Purchase] or <u>Section 4.5</u> [Release of City].

#### 4.3 Entry and Indemnity

In connection with any entry by Buyer or its Agents (defined in Section 10.8 [Parties and Their Agents] below) onto City's Real Property, Buyer shall execute and deliver to City an access permit in the form attached as **Exhibit D** ("Access Permit") and shall conduct such entry and any associated inspections so as to minimize, to the extent possible, interference with uses being made of City's Real Property and otherwise in a manner and on terms and conditions acceptable to City. All entries by Buyer or its Agents onto City's Real Property to perform any testing or other investigations that could affect the physical condition of City's Real Property (including soil borings) or its uses will be made only pursuant to the terms and conditions of the Access Permit. Without limiting the foregoing, Buyer shall give City written notice prior to any entry by or on behalf of Buyer onto City's Real Property to perform any on-site testing, which notice shall state the identity of the company or persons who will perform such testing, the precise time and location of the testing, and the proposed scope of the testing. City shall have the right to approve, disapprove, or condition and limit the proposed testing, at City's sole discretion, within ten (10) business days after receipt of such notice. If Buyer or any of its Agents take any sample from City's Real Property in connection with any approved testing, Buyer shall provide to City a portion of such sample being tested to allow City, if it so chooses, to perform its own testing. City or its representative may be present to observe any testing or other inspection performed on City's Real Property. Buyer shall promptly deliver to City copies of any reports relating to any testing or other inspection of City's Real Property performed by Buyer or any of its Agents but shall not deliver copies of any such reports to any other person or entity without Buyer's prior written approval. Buyer shall keep all test results and information strictly confidential, and shall indemnify, reimburse, defend, and hold City harmless from and against any loss, cost, expense, or damage resulting from Buyer's failure to keep any information obtained from an inspection or testing of City's Real Property strictly confidential; provided, however, Buyer shall not be liable if and to the extent Buyer is required to disclose such information pursuant to a court order or any other law, statute, ordinance, rule, regulation, policy, order, edict, and the like (collectively, "Laws") of any governmental or other regulatory entity with jurisdiction over Buyer or City's Real Property. Buyer shall comply with all Laws in connection with any entry onto or testing of City's Real Property.

Buyer shall maintain, and shall require that its Agents maintain, public liability and property damage insurance in amounts and in form and substance adequate to insure against all liability of Buyer and its Agents, arising out of any entry or inspection of City's Real Property in connection with the transaction contemplated by this Agreement, and Buyer shall provide City with evidence of such insurance coverage upon City's request.

To the fullest extent permitted under law, Buyer shall indemnify, defend, and hold harmless City, its Agents, and each of them, from and against any liabilities, costs, damages, losses, liens, claims and expenses (including reasonable fees of attorneys, experts and consultants and related costs) arising out of or relating to any entry on, under, or about City's Real Property by Buyer or its Agents in performing the inspections, testing, or inquiries provided for in this Agreement, whether prior to the date of this Agreement or during its term, including any injuries or deaths to any persons (including Buyer's Agents) and damage to any property, from any cause whatsoever. The foregoing indemnity shall survive beyond the Closing, or, if the sale is not consummated, beyond the termination of this Agreement.

#### 4.4 "As-Is" Purchase

BUYER SPECIFICALLY ACKNOWLEDGES AND AGREES THAT CITY IS SELLING AND BUYER IS PURCHASING CITY'S INTEREST IN THE PROPERTY ON AN "AS-IS WITH ALL FAULTS" BASIS. BUYER IS RELYING SOLELY ON ITS INDEPENDENT INVESTIGATION AND NOT ON ANY REPRESENTATIONS OR WARRANTIES OF ANY KIND WHATSOEVER, EXPRESS OR IMPLIED, FROM CITY OR ITS AGENTS AS TO ANY MATTERS CONCERNING THE PROPERTY, ITS SUITABILITY FOR BUYER'S INTENDED USES, OR ANY OF THE PROPERTY CONDITIONS. CITY DOES NOT GUARANTEE THE LEGAL, PHYSICAL, GEOLOGICAL, ENVIRONMENTAL, OR OTHER CONDITIONS OF THE PROPERTY, NOR DOES IT ASSUME ANY RESPONSIBILITY FOR THE COMPLIANCE OF THE PROPERTY OR ITS USE WITH ANY STATUTE, ORDINANCE, OR REGULATION. IT IS BUYER'S SOLE RESPONSIBILITY TO DETERMINE ALL BUILDING, PLANNING, ZONING, AND OTHER REGULATIONS RELATING TO THE PROPERTY AND THE USES TO WHICH IT MAY BE PUT.

#### 4.5 Release of City

As part of its agreement to purchase City's Real Property in its "As-Is With All Faults" condition, Buyer, on behalf of itself and its successors and assigns, waives any right to recover from, and forever releases and discharges, City and each of its Agents, and their respective heirs, successors, legal representatives, and assigns, from any and all demands, claims, legal, or administrative proceedings, losses, liabilities, damages, penalties, fines, liens, judgments, costs, or expenses whatsoever (including attorneys' fees and costs), whether direct or indirect, known or unknown, foreseen or unforeseen, that may arise on account of or in any way be connected with (a) Buyer's and its Agents and customer's past, present and future use of City's Real Property, (b) the physical, geological, or environmental condition of City's Real Property, including any Hazardous Material in, on, under, above, or about City's Real Property, and (c) any federal, state, local, or administrative Law applicable to City's Real Property, including the Comprehensive Environmental Response, Compensation and Liability Act of 1980 ("CERCLA", also commonly known as the "Superfund" law), as amended by Superfund Amendments and Reauthorization Act of 1986 ("SARA") (42 U.S.C. Sections 9601-9657), the Resource Conservation and Recovery Act of 1976, as amended by the Solid Waste and Disposal Act of 1984 (collectively, "RCRA") (42 U.S.C. Sections 6901-6987), the Federal Water Pollution Control Act, as amended by the Clean Water Act of 1977 (collectively the "Clean Water Act") (33 U.S.C. Section 1251 et seq.), the Toxic Substances Control Act ("TSCA") (15 U.S.C. Sections 2601-2629), Hazardous Materials Transportation Act (49 U.S.C. Section 1801 et seq.), the Carpenter-Presley-Tanner Hazardous Substance Account Law (commonly known as the "California Superfund" law) (California Health and Safety Code Sections 25300-25395), Hazardous Waste Control Act (California Health and Safety Code Section 25100 et seq.), Hazardous Materials Release Response Plans and Inventory Law (commonly known as the "Business Plan Law") (California Health and Safety Code Section 25500 et seq.), Porter-Cologne Water Quality Control Act (California Water Code Section 13000 et seq.), and the Safe Drinking Water and Toxic Enforcement Act of 1986 (commonly known as "Proposition 65") (California Health and Safety Code Section 25249.5 et seq.).

In connection with the foregoing release, Buyer expressly waives the benefits of Section 1542 of the California Civil Code, which provides as follows:

A GENERAL RELEASE DOES NOT EXTEND TO CLAIMS THAT THE CREDITOR OR RELEASING PARTY DOES NOT KNOW OR SUSPECT TO EXIST IN HIS OR HER FAVOR AT THE TIME OF EXECUTING THE RELEASE AND THAT, IF KNOWN BY HIM OR HER, WOULD HAVE MATERIALLY AFFECTED HIS OR HER SETTLEMENT WITH THE DEBTOR OR RELEASED PARTY.

BY PLACING ITS INITIALS BELOW, BUYER SPECIFICALLY ACKNOWLEDGES AND CONFIRMS THE VALIDITY OF THE RELEASES MADE ABOVE AND THE FACT THAT BUYER WAS REPRESENTED BY COUNSEL WHO EXPLAINED, AT THE TIME THIS AGREEMENT WAS MADE, THE CONSEQUENCES OF THE ABOVE RELEASES.

INITIALS: BUYER:	
------------------	--

#### 5. CONDITIONS PRECEDENT

#### 5.1 Buyer's Conditions Precedent

Buyer's obligation to purchase City's Real Property is conditioned upon the following:

- (a) Buyer's review and approval of an updated preliminary title report, together with copies of the underlying documents, and the Record of Survey filed June 25, 2019, in Record of Survey Map Book 45, Pages 82-87, inclusive, in the Official Records of Alameda County attached as **Exhibit B**.
- **(b)** Buyer's review and approval of the physical condition of City's Real Property.
- (c) Buyer's review and approval of all zoning, land use, building, environmental, and other statutes, rules, or regulations applicable to City's Real Property.
- (d) Buyer's review and approval of soils reports and other documents of significance to City's Real Property in City's possession. City shall make available to Buyer at City's Real Estate Division's offices, without representation or warranty of any kind whatsoever, all non-privileged items in its files relating to City's Real Property for Buyer's review and inspection, at Buyer's sole cost, during normal business hours. Notwithstanding the foregoing, Buyer's review shall not include a review of any of City's internal memoranda or reports, any privileged or confidential information, or City's appraisals of City's Real Property, if any.
- (e) Buyer's receipt of approval of this purchase and sale transaction by its Board of Directors on or before August 31, 2020.

#### **5.2** Contingency Period

Buyer shall have until 5:00 p.m. San Francisco Time on the date that is ten (10) business days after the Effective Date to review and approve or waive Buyer's Conditions Precedent (such period being referred to in this Agreement as the "Contingency Period"). If Buyer elects to proceed with the purchase of City's Real Property, then Buyer shall, before the expiration of the Contingency Period, notify City in writing that Buyer has approved all such matters. If before the end of the Contingency Period Buyer fails to give City such written notice and fails to object to any of Buyer's Conditions Precedent, then Buyer shall be deemed to have waived Buyer's Conditions Precedent. Notwithstanding the foregoing, if Buyer objects to any of the matters contained in <u>Section 5.1</u> [Buyer's Conditions Precedent] within the Contingency Period, then City may, but shall have no obligation to, remove or remedy any objectionable matter. If City agrees to remove or remedy the objectionable matter, it shall notify Buyer within ten (10) days following Buyer's notice of objection, and the Closing Date shall be delayed for so long as City diligently pursues such removal or remedy. If and when City elects not to remove or remedy the objectionable matter, which City may do at any time including following an initial election to pursue remedial or corrective actions, this Agreement shall automatically terminate, the Deposit shall be returned to Buyer, and neither Party shall have any further rights or obligations under this Agreement except as provided in <u>Section 4.3</u> [Entry and Indemnity], <u>Section 8.2</u> [Brokers], or <u>Section 10.4</u> [Authority of Buyer] or as otherwise expressly provided in this Agreement.

#### **5.3** City's Condition Precedent

The following are conditions precedent to City's obligation to sell City's Real Property to Buyer ("City's Conditions Precedent"):

- (a) Buyer has performed all of its obligations pursuant to or in connection with this Agreement and all of Buyer's representations and warranties shall be true and correct.
- (b) A resolution approving and authorizing the transactions contemplated by this Agreement and finding that the public interest or necessity demands, or will not be inconvenienced by, the sale of City's Real Property, shall have been adopted by City's Board of Supervisors and Mayor, at their respective sole and absolute discretion, and duly enacted on or before February 28, 2021.
- (c) Title Company shall have agreed to be the real estate reporting person for the Closing in compliance with the Reporting Requirements (as defined in Section 6.5 [Title Company as Real Estate Reporting Person] below).

#### 5.4 Failure of City's Conditions Precedent

Each of City's Conditions Precedent are intended solely for the benefit of City. If any of City's Conditions Precedent are not satisfied as provided above, at its option, City may terminate this Agreement. Upon any such termination, neither Party shall have any further rights or obligations under this Agreement except as provided in <a href="Section 4.3">Section 4.3</a> [Entry and Indemnity], <a href="Section 8.2">Section 8.2</a> [Brokers], or <a href="Section 10.4">Section 10.4</a> [Authority of Buyer] or as otherwise expressly provided in this Agreement.

#### 6. ESCROW AND CLOSING

#### 6.1 Escrow

Within five (5) days after the Effective Date, Buyer and City shall deposit an executed counterpart of this Agreement with the Title Company, and this instrument shall serve as the instructions to the Title Company as the escrow holder for consummation of the purchase and sale contemplated by this Agreement. City and Buyer shall execute such supplementary escrow instructions as may be appropriate to enable the Title Company to comply with the terms of this Agreement; provided, however, in the event of any conflict between the provisions of this Agreement and any supplementary escrow instructions, the terms of this Agreement shall control.

#### 6.2 Closing Date

The Closing will be held, and delivery of all items to be made at the Closing under the terms of this Agreement shall be made, at the offices of the Title Company on a date that is not more than forty-five (45) days after the Effective Date, before 1:00 p.m. San Francisco time ("Closing Date").

#### **6.3** Deposit of Documents

- (a) At or before the Closing, City shall deposit into escrow the following items:
- (i) the duly executed and acknowledged Deed conveying City's Real Property to Buyer subject to the Conditions of Title; and

- (ii) such other instruments as are reasonably required by the Title Company or otherwise required to close the escrow and consummate the purchase of City's Real Property in accordance with the terms of this Agreement.
- **(b)** At or before the Closing, Buyer shall deposit into escrow the following items:
  - (i) the funds necessary to close this transaction; and
- (ii) such other instruments as are reasonably required by the Title Company or otherwise required to close the escrow and consummate the purchase of City's Real Property in accordance with the terms of this Agreement.

#### 6.4 Taxes

Any real property taxes and assessments will be prorated as of 12:01 a.m. on the date the Deed is recorded, on the basis of a three hundred sixty-five (365)-day year. If any of the real property taxes and assessment prorations cannot be calculated accurately on the Closing Date, then they will be calculated as soon as reasonably practicable after the Closing Date and either Party owing the other Party a sum of money based on such subsequent proration(s) shall promptly pay said sum to the other Party.

#### 6.5 Title Company as Real Estate Reporting Person

Section 6045(e) of the United States Internal Revenue Code of 1986 and the regulations promulgated thereunder (collectively, the "Reporting Requirements") require that certain information be made to the United States Internal Revenue Service, and a statement to be furnished to City, in connection with the Closing. Buyer and City agree that if the Closing occurs, Title Company will be the party responsible for closing the transaction contemplated in this Agreement and is by this Agreement designated as the real estate reporting person (defined in the Reporting Requirements) for such transaction. Title Company shall perform all duties required of the real estate reporting person for the Closing under the Reporting Requirements, and Buyer and City shall each timely furnish Title Company with any information reasonably requested by Title Company and necessary for the performance of its duties under the Reporting Requirements with respect to the Closing.

#### 7. RISK OF LOSS

#### **7.1** Loss

Prior to Closing, City shall give Buyer notice of the occurrence prior to Closing of (a) material damage to City's Real Property or (b) the commencement of condemnation proceedings affecting any portion of City's Real Property. In the event that all or any portion of City's Real Property is condemned or is materially damaged by fire or other casualty prior to the Closing, then, at Buyer's option to be exercised within ten (10) days of City's notice of the occurrence of the damage or the commencement of condemnation proceedings, Buyer may either terminate this Agreement or consummate the purchase for the full Purchase Price as required by the terms of this Agreement. If Buyer elects to terminate this Agreement or fails to give City notice within such ten (10)-day period that Buyer will proceed with the purchase, then this Agreement shall terminate at the end of such ten (10)-day period, the Title Company shall return the Deposit to Buyer, and neither Party shall have any further rights or obligations under this Agreement except as provided in Section 4.3 [Entry and Indemnity], Section 8.2 [Brokers], or Section 10.4 [Authority of Buyer] or otherwise expressly provided in this Agreement. If Buyer elects to proceed with the purchase of City's Real Property, then upon the Closing, Buyer shall receive a credit against the Purchase Price payable under this Agreement equal to the amount of

any insurance proceeds or condemnation awards actually collected by City as a result of any such damage or destruction or condemnation, plus the amount of any insurance deductible, less any sums expended by City toward the restoration or repair of City's Real Property. If the proceeds or awards have not been collected as of the Closing, then City shall assign such proceeds or awards to Buyer, except to the extent needed to reimburse City for sums expended to collect such proceeds or repair or restore City's Real Property, and Buyer shall not receive any credit against the Purchase Price with respect to such proceeds or awards.

#### 7.2 Self-Insurance

Notwithstanding anything to the contrary above, Buyer acknowledges that City self-insures and shall not be obligated to purchase any third-party commercial liability insurance or property insurance in connection with City's Real Property or any of City's obligations pursuant to this Agreement.

#### 8. EXPENSES

#### 8.1 Expenses

Buyer shall pay any transfer taxes applicable to the sale, personal property taxes, escrow fees, and recording charges and any other costs and charges of the escrow for the sale.

#### 8.2 Brokers

The Parties represent and warrant to each other that no broker or finder was instrumental in arranging or bringing about this transaction and that there are no claims or rights for brokerage commissions or finder's fees in connection with the transactions contemplated by this Agreement. If any person brings a claim for a commission or finder's fee based on any contact, dealings, or communication with Buyer or City, then the party through whom such person makes a claim shall defend the other party from such claim, and shall indemnify the indemnified party from, and hold the indemnified party against, any and all costs, damages, claims, liabilities, or expenses (including reasonable attorneys' fees and disbursements) that the indemnified party incurs in defending against the claim. The provisions of this Section shall survive the Closing, or, if the purchase and sale is not consummated for any reason, any termination of this Agreement.

#### 9. LIQUIDATED DAMAGES

IF THE SALE OF CITY'S REAL PROPERTY IS NOT CONSUMMATED BECAUSE OF THE FAILURE OF ANY CONDITION PRECEDENT OR CITY'S DEFAULT UNDER THIS AGREEMENT AND BUYER IS NOT THEN IN DEFAULT. THEN THE TITLE COMPANY SHALL RETURN THE DEPOSIT TOGETHER WITH ACCRUED INTEREST THEREON TO BUYER. IF THE SALE IS NOT CONSUMMATED BECAUSE OF ANY DEFAULT BY BUYER UNDER THIS AGREEMENT AND CITY IS NOT THEN IN DEFAULT, THEN THE TITLE COMPANY SHALL DELIVER THE DEPOSIT TOGETHER WITH ACCRUED INTEREST THEREON TO CITY, AND CITY SHALL BE ENTITLED TO RETAIN SUCH SUM AS LIQUIDATED DAMAGES. THE PARTIES HAVE AGREED THAT CITY'S ACTUAL DAMAGES, IN THE EVENT OF A FAILURE TO CONSUMMATE THIS SALE AS SPECIFIED IN THE PRECEDING SENTENCE, WOULD BE EXTREMELY DIFFICULT OR IMPRACTICABLE TO DETERMINE. AFTER NEGOTIATION, THE PARTIES HAVE AGREED THAT, CONSIDERING ALL THE CIRCUMSTANCES EXISTING ON THE DATE OF THIS AGREEMENT, THE AMOUNT OF THE DEPOSIT TOGETHER WITH ACCRUED INTEREST THEREON IS A REASONABLE ESTIMATE OF THE DAMAGES THAT CITY WOULD INCUR IN SUCH AN EVENT. BY PLACING THEIR RESPECTIVE INITIALS BELOW, EACH PARTY SPECIFICALLY CONFIRMS THE

ACCURACY OF THE STATEMENTS MADE ABOVE AND THE FACT THAT EACH PARTY WAS REPRESENTED BY COUNSEL WHO EXPLAINED, AT THE TIME THIS AGREEMENT WAS MADE, THE CONSEQUENCES OF THIS LIQUIDATED DAMAGES PROVISION.

INITIALS:	CITY:	BUYER: _	
CENERAL	PROVISIONS		
GENERAL	PROVISIONS		

#### 10.1 Notices

10.

Any notice, consent, or approval required or permitted to be given under this Agreement shall be in writing and shall be given by (a) hand delivery, against receipt, (b) reliable next-business-day courier service that provides confirmation of delivery, or (c) United States registered or certified mail, postage prepaid, return receipt required, and addressed as follows (or to such other address as either party may from time to time specify in writing to the other upon five (5) days' prior, written notice in the manner provider above):

<u>CITY</u>: <u>BUYER</u>:

San Francisco Public Utilities Commission 525 Golden Gate Avenue, 10<sup>th</sup> Floor San Francisco, California 94102 Attn: Real Estate Director

Re: Sale of 20-Acre former Wool

Ranch Parcel

Tel: (415) 487-5210 Email: RES@sfwater.org

with a copy to:

Office of the City Attorney
City Hall, Room 234
1 Dr. Carlton B. Goodlett Place
San Francisco, California 94102
Attn: Real Estate Transactions Team
Re: Sale of 20-Acre former Wool

Ranch Parcel

Tel: (415) 554-6760

Email: richard.handel@sfcityatty.org

East Bay Regional Park District 2950 Peralta Oaks Court Oakland, California 94605

Attn: Rachel Lem, Senior Land Acquisition

**Specialist** 

Re: Sale of 20-Acre former Wool

Ranch Parcel Tel: (510) 544-2605

Email: Rlem@ebparks.org

A properly addressed notice transmitted by one of the foregoing methods shall be deemed received upon the confirmed date of delivery, attempted delivery, or rejected delivery, whichever occurs first. Any e-mail addresses, telephone numbers, or facsimile numbers provided by one party to the other shall be for convenience of communication only; neither party may give official or binding notice orally or by e-mail or facsimile. The effective time of a notice shall not be affected by the receipt, prior to receipt of the original, of an oral notice or an e-mail or facsimile copy of the notice.

#### 10.2 Successors and Assigns

This Agreement shall be binding upon, and inure to the benefit of, the parties to this Agreement and their respective successors, heirs, legal representatives, administrators and assigns. Buyer's rights and obligations under this Agreement shall not be assignable without the prior

written consent of City; provided, however, even if City approves any such proposed assignment, in no event shall Buyer be released of any of its obligations under this Agreement.

#### 10.3 Amendments

This Agreement may be amended or modified only by a written instrument signed by the Buyer and City.

#### **10.4** Authority of Buyer

Buyer represents and warrants to City that Buyer is a California special district duly organized, validly existing, and in good standing under the laws of the State of California. Buyer further represents and warrants to City that this Agreement and all documents executed by Buyer, which are to be delivered to City at Closing: (a) are or at the time of Closing will be duly authorized, executed and delivered by Buyer; (b) are or at the time of Closing will be legal, valid, and binding obligations of Buyer; and (c) do not and at the time of Closing will not violate any provision of any agreement or judicial order to which Buyer is a party or to which Buyer is subject. Notwithstanding anything to the contrary in this Agreement, the foregoing representations and warranties and any and all other representations and warranties of Buyer contained in this Agreement or in other agreements or documents executed by Buyer in connection herewith, shall survive the Closing Date.

#### 10.5 Buyer's Representations and Warranties

Buyer makes the following representations as of the date of this Agreement and at all times throughout this Agreement:

- (a) Buyer is a California special district duly organized and validly existing and in good standing under the laws of the jurisdiction in which it was formed. Buyer has duly authorized by all necessary action the execution, delivery, and performance of this Agreement. Buyer has duly executed and delivered this Agreement and this Agreement constitutes a legal, valid, and binding obligation of Buyer, enforceable against Buyer in accordance with the terms hereof.
- (b) Buyer represents and warrants to City that it has not been suspended, disciplined, or disbarred by, or prohibited from contracting with, any federal, state, or local governmental agency. In the event Buyer has been so suspended, disbarred, disciplined, or prohibited from contracting with any governmental agency, it shall immediately notify City of same and the reasons therefore together with any relevant facts or information requested by City. Any such suspension, debarment, discipline, or prohibition may result in the termination or suspension of this Agreement.
- (c) No document or instrument furnished or to be furnished by the Buyer to City in connection with this Agreement contains or will contain any untrue statement of material fact or omits or will omit a material fact necessary to make the statements contained therein not misleading, under the circumstances under which any such statement shall have been made.

#### 10.6 Governing Law

This Agreement shall be governed by, subject to, and construed in accordance with the laws of the State of California and City's Charter and Administrative Code.

#### **10.7** Merger of Prior Agreements

This Agreement, together with the attached exhibits, contain any and all representations, warranties, and covenants made by Buyer and City and constitutes the entire understanding between the Parties with respect to the subject matter of this Agreement. Any prior correspondence, memoranda, or agreements are replaced in total by this Agreement together with the attached exhibits.

#### **10.8** Parties and Their Agents

The term "Buyer" as used in this Agreement shall include the plural as well as the singular. If Buyer consists of more than one (1) individual or entity, then the obligations under this Agreement imposed on Buyer shall be joint and several. As used in this Agreement, the term "Agents" when used with respect to either Party shall include the agents, employees, officers, contractors, and representatives of such Party.

#### 10.9 Interpretation of Agreement

The article, section, and other headings of this Agreement and the table of contents are for convenience of reference only and shall not affect the meaning or interpretation of any provision contained in this Agreement. Whenever the context so requires, the use of the singular shall be deemed to include the plural and vice versa, and each gender reference shall be deemed to include the other and the neuter. This Agreement has been negotiated at arm's length and between persons sophisticated and knowledgeable in the matters dealt with in this Agreement. In addition, each Party has been represented by experienced and knowledgeable legal counsel. Accordingly, any rule of law (including California Civil Code Section 1654) or legal decision that would require interpretation of any ambiguities in this Agreement against the Party that has drafted it is not applicable and is waived. The provisions of this Agreement shall be interpreted in a reasonable manner to effect the purposes of the Parties and this Agreement. Use of the word "including" or similar words will not be construed to limit any general term, statement, or other matter in this Agreement, whether or not language of non-limitation, such as "without limitation" or similar words, are used.

#### 10.10 Attorneys' Fees

If either Party to this Agreement fails to perform any of its respective obligations under this Agreement or if any dispute arises between the Parties concerning the meaning or interpretation of any provision of this Agreement, then the defaulting Party or the Party not prevailing in such dispute, as the case may be, shall pay any and all costs and expenses incurred by the other Party on account of such default or in enforcing or establishing its rights under this Agreement, including court costs and reasonable attorneys' fees and disbursements. For purposes of this Agreement, the reasonable fees of attorneys of the Office of the City Attorney of the City and County of San Francisco shall be based on the fees regularly charged by private attorneys with the equivalent number of years of experience in the subject matter area of the law for which the City Attorney's services were rendered who practice in the City of San Francisco in law firms with approximately the same number of attorneys as employed by the City Attorney's Office.

#### **10.11** Time of Essence

Time is of the essence with respect to the performance of the Parties' respective obligations contained in this Agreement.

#### 10.12 No Merger

The obligations contained in this Agreement shall not merge with the transfer of title to City's Real Property but shall remain in effect until fulfilled.

#### 10.13 Non-Liability of City Officials, Employees, and Agents

Notwithstanding anything to the contrary in this Agreement, no elective or appointive board, commission, member, officer, employee, or agent of City shall be personally liable to Buyer or its successors and assigns in the event of any default or breach by City or for any amount that may become due to Buyer or its successors and assigns or for any obligation of City under this Agreement.

#### **10.14** Conflicts of Interest

Through its execution of this Agreement, Buyer acknowledges that it is familiar with the provisions of Article III, Chapter 2 of City's Campaign and Governmental Conduct Code, and Section 87100 et seq. and Section 1090 et seq. of the Government Code of the State of California, and certifies that it does not know of any facts that constitute a violation of said provisions and agrees that if it becomes aware of any such fact during the term of this Agreement, Buyer shall immediately notify City.

#### **10.15** Notification of Limitations on Contributions

Through its execution of this Agreement, Buyer acknowledges that it is familiar with Section 1.126 of the San Francisco Campaign and Governmental Conduct Code, which prohibits any person who contracts with City for the selling or leasing of any land or building to or from City whenever such transaction would require the approval by a City elective officer, the board on which that City elective officer serves, or a board on which an appointee of that individual serves, from making any campaign contribution to (a) City elective officer, (b) a candidate for the office held by such individual, or (c) a committee controlled by such individual or candidate, at any time from the commencement of negotiations for the contract until the later of either the termination of negotiations for such contract or six months after the date the contract is approved. Buyer acknowledges that the foregoing restriction applies only if the contract or a combination or series of contracts approved by the same individual or board in a fiscal year have a total anticipated or actual value of \$50,000 or more. Buyer further acknowledges that the prohibition on contributions applies to each Buyer; each member of Buyer's board of directors, and Buyer's chief executive officer, chief financial officer, and chief operating officer; any person with an ownership interest of more than twenty percent (20%) in Buyer; any subcontractor listed in the contract; and any committee that is sponsored or controlled by Buyer. Additionally, Buyer acknowledges that Buyer must inform each of the persons described in the preceding sentence of the prohibitions contained in Section 1.126. Buyer further agrees to provide to City the names of each person, entity, or committee described above.

#### **10.16** Sunshine Ordinance

Buyer understands and agrees that under City's Sunshine Ordinance (San Francisco Administrative Code, Chapter 67) and the State Public Records Law (Gov. Code Section 6250 et seq.), this Agreement and any and all records, information, and materials submitted to City under this Agreement are public records subject to public disclosure. Buyer by this Agreement acknowledges that City may disclose any records, information, and materials submitted to City in connection with this Agreement.

#### 10.17 Tropical Hardwood and Virgin Redwood Ban

The City and County of San Francisco urges companies not to import, purchase, obtain, or use for any purpose, any tropical hardwood, tropical hardwood wood product, virgin redwood, or virgin redwood wood product except as expressly permitted by the application of Sections 802(b) and 803(b) of the San Francisco Environment Code.

#### 10.18 No Recording

Neither this Agreement nor any memorandum or short form of this Agreement may be recorded by Buyer.

#### **10.19 Effective Date**

As used in this Agreement, the term "**Effective Date**" shall mean the date on which both Parties shall have executed this Agreement provided the Agreement and the transactions contemplated by the Agreement shall have been authorized (a) in a manner required by law governing Buyer, (b) by a duly adopted resolution of City's Public Utilities Commission, and (c) if required by City's Charter, a duly adopted resolution of City's Board of Supervisors and Mayor.

#### 10.20 Severability

If any provision of this Agreement or its application to any person, entity, or circumstance shall be invalid or unenforceable, the remainder of this Agreement, or the application of such provision to persons, entities, or circumstances other than those as to which it is invalid or unenforceable, shall not be affected thereby, and each other provision of this Agreement shall be valid and be enforceable to the fullest extent permitted by law, except to the extent that enforcement of this Agreement without the invalidated provision would be unreasonable or inequitable under all the circumstances or would frustrate a fundamental purpose of this Agreement.

#### **10.21** Counterparts

This Agreement may be executed in two (2) or more counterparts, each of which shall be deemed an original, but all of which taken together shall constitute one and the same instrument.

#### **10.22** Cooperative Drafting

This Agreement has been drafted through a cooperative effort of both Parties, and both Parties have had an opportunity to have the Agreement reviewed and revised by legal counsel. No Party shall be considered the drafter of this Agreement, and no presumption or rule that an ambiguity shall be construed against the Party drafting the clause shall apply to the interpretation or enforcement of this Agreement.

NOTWITHSTANDING ANYTHING TO THE CONTRARY CONTAINED IN THIS AGREEMENT, BUYER ACKNOWLEDGES AND AGREES THAT NO OFFICER OR EMPLOYEE OF CITY OR BUYER HAS AUTHORITY TO COMMIT CITY OR BUYER TO THIS AGREEMENT UNLESS AND UNTIL A RESOLUTION OF CITY'S BOARD OF SUPERVISORS AND BUYER'S BOARD OF DIRECTORS SHALL HAVE BEEN DULY ENACTED APPROVING THIS AGREEMENT AND AUTHORIZING THE TRANSACTIONS CONTEMPLATED BY THIS AGREEMENT. THEREFORE, ANY OBLIGATIONS OR LIABILITIES OF CITY OR BUYER UNDER THIS AGREEMENT ARE CONTINGENT UPON THE DUE ENACTMENT OF SUCH A RESOLUTION, AND THIS AGREEMENT SHALL BE NULL AND VOID IF CITY'S BOARD OF SUPERVISORS AND MAYOR OR BUYER'S BOARD OF DIRECTORS DO NOT APPROVE THIS AGREEMENT AT THEIR RESPECTIVE

SOLE DISCRETION. APPROVAL OF THE TRANSACTIONS CONTEMPLATED BY THIS AGREEMENT BY ANY DEPARTMENT, COMMISSION OR AGENCY OF CITY OR BUYER SHALL NOT BE DEEMED TO IMPLY THAT SUCH RESOLUTION WILL BE ENACTED NOR WILL ANY SUCH APPROVAL CREATE ANY BINDING OBLIGATIONS ON CITY OR BUYER.

[SIGNATURES ON FOLLOWING PAGE]

The parties have duly executed this Agreement as of the respective dates written below.

CITY:	BUYER:		
CITY AND COUNTY OF SAN FRANCISCO, a municipal corporation	EAST BAY REGIONAL PARKS DISTRICT, a California special district		
By:  HARLAN L. KELLY, JR.  General Manager San Francisco Public Utilities Commission	By:		
Date:, 2020	APPROVED AS TO FORM:		
APPROVED AS TO FORM:			
DENNIS J. HERRERA, City Attorney	By: Jason Rosenberg, Assistant District Counsel		
By: Richard Handel			
Deputy City Attorney			

#### **EXHIBIT A**

#### CITY'S REAL PROPERTY DESCRIPTION

All that certain real property located in the County of Alameda, State of California, described as follows:

THE NORTHEAST 1/4 OF THE SOUTHWEST 1/4; THE NORTHEAST 1/4 OF THE NORTHWEST 1/4; AND LOTS 1, 2, 3 AND 4, SECTION 16, TOWNSHIP 5 SOUTH, RANGE 1 EAST, M.D.B. AND M.

EXCEPTING THEREFROM, THAT PORTION THEREOF CONVEYED IN THE DEED TO EAST BAY REGIONAL PARK DISTRICT, A CALIFORNIA SPECIAL DISTRICT, RECORDED DECEMBER 4, 1989, SERIES NO. 89-32664, ALAMEDA COUNTY RECORDS.

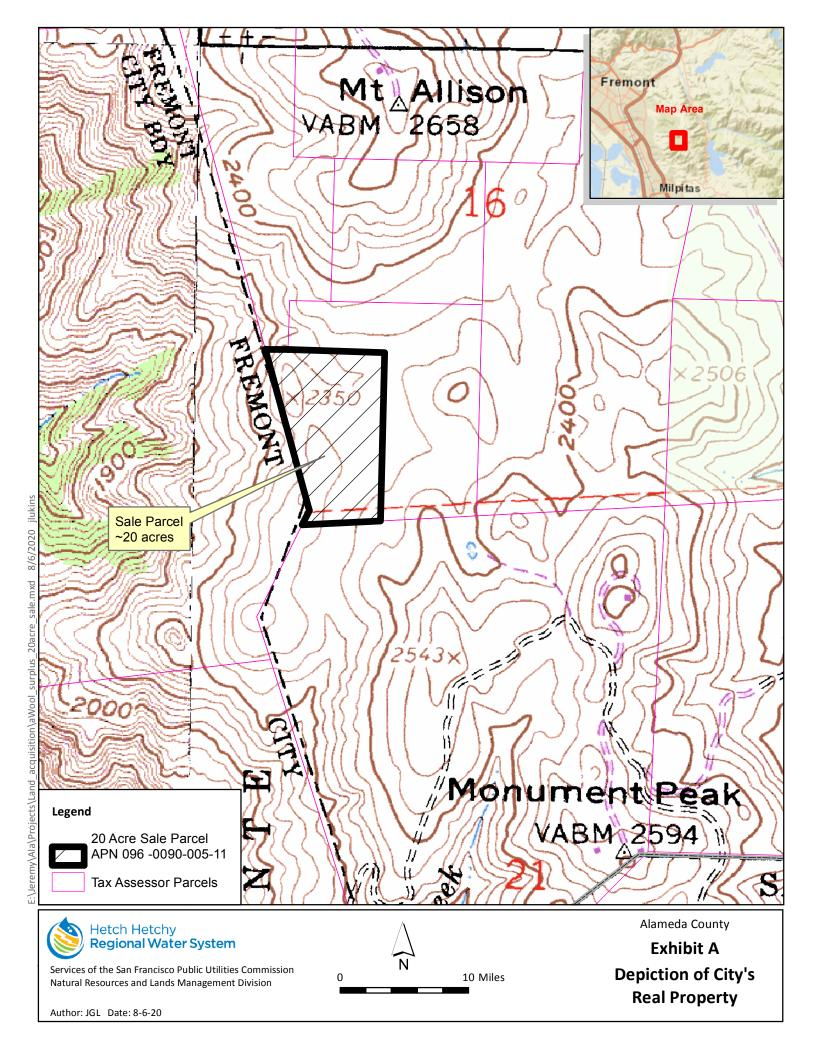
ALSO EXCEPTING THEREFROM, THAT PORTION THEREOF CONVEYED IN THE DEED TO COMMUNICATIONS AND CONTROL, INC., A CALIFORNIA CORPORATION, RECORDED APRIL 19, 1990, SERIES NO. 90-106180, ALAMEDA COUNTY RECORDS.

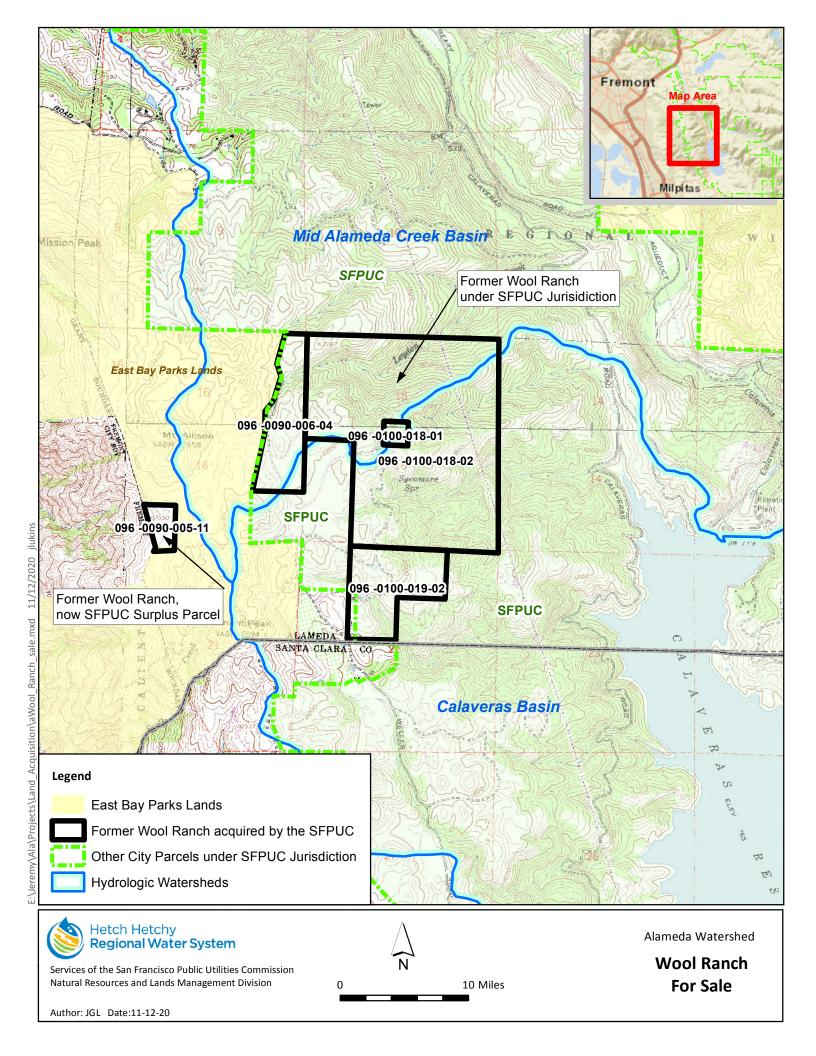
ALSO EXCEPTING THEREFROM, THAT PORTION THEREOF CONVEYED IN THE DEED TO EAST BAY REGIONAL PARK DISTRICT, RECORDED JUNE 26, 1992, SERIES NO. 92-209707, ALAMEDA COUNTY RECORDS.

APN: 096-0090-005-11

## **EXHIBIT A-1**

## **DEPICTION OF CITY'S REAL PROPERTY**





## **EXHIBIT B**

## RECORD OF SURVEY

[see attached]

## **CONTROL NOTES**

COORDINATES, BEARINGS, AND DISTANCES SHOWN ON THIS MAP ARE REFERENCED TO THE CALIFORNIA COORDINATE SYSTEM OF 1983, 2011 EPOCH [CCS83 (2011)], ZONE 3 AND BASED ON REFERENCE STATIONS LISTED BELOW:

SITE	<u>NORTHING</u>	<b>EASTING</b>	<b>ELEVATION</b>	NAME
MSHP	2028176.28	6148650.57	672.80'	COYOTHILLSCN2004
P222	2022694.97	6102643.12	283.98'	MISSION HILLS
P227	2019106.78	6187747.14	2427.03'	SUNOLWILDRCN2006
MONB	2002077.60'	6165090.94	2569.40'	MONUMENT PEAK
MILP	1988729.92	6174414.23'	1210.62'	MILPITAS - STARB

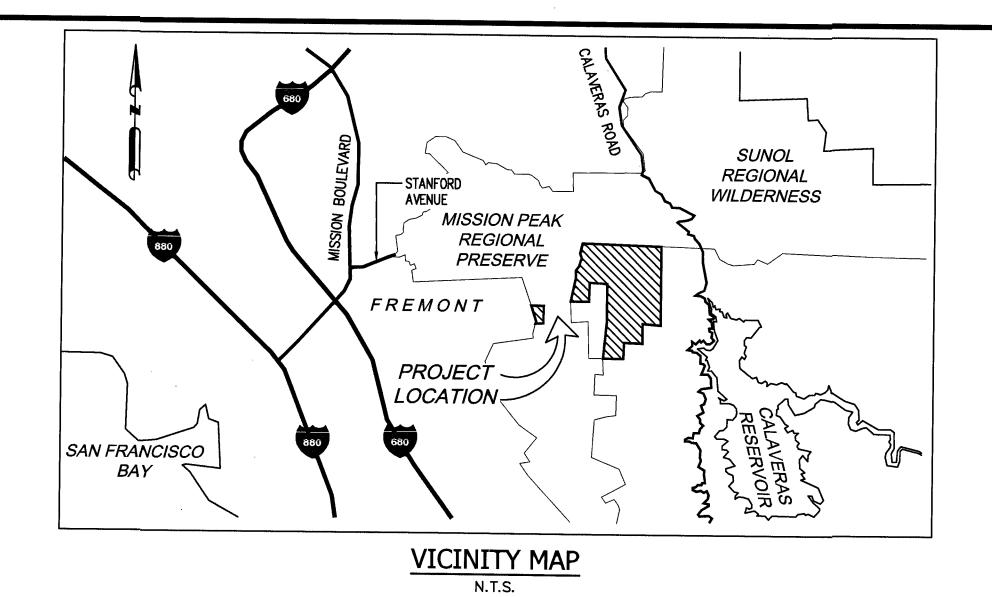
MULTIPLY DISTANCES SHOWN BY 1.00018341 TO OBTAIN GROUND LEVEL DISTANCES.

ALL REFERENCED DISTANCES IN PARENTHESES ARE GROUND DISTANCES.
MULTIPLY THESE DISTANCES BY 0.99981662 TO OBTAIN GRID DISTANCES.

THE MAPPING ANGLE FOR THIS PROJECT IS: -0°50'22.40"

# BASIS OF BEARINGS

THE BASIS OF BEARING OF N15°52'26"W BEING THE LINE BETWEEN FOUND MONUMENTS "ALLISON" AND "MONUMENT 2 NO. 3 1967" PER RECORD OF SURVEY 663 (R6), RECORDED IN BOOK 15 AT PAGES 1–16, ALAMEDA COUNTY RECORDERS OFFICE.




# REFERENCED RECORD MAPS, NOTES & DEEDS

REF. NO.	DOCUMENT	DOCUMENT I.D.	DATE	TITLE
1. 2. 3.	FIELD NOTES FIELD NOTES NOT USED	Bk 239 - Pg 545-564 Bk 24 - Pg 83-84	05/1866 10/1910	FIELD NOTES OF THE SURVEY OF T5S, R1E, MT. DIABLO MERIDIAN FIELD NOTES OF A SURVEY OF TRACT No. 42
4. 5.	FIELD NOTES TOWNSHIP PLAT	Bk 009 - Pg 123-140	12/1856 10/24/1906	FIELD NOTES OF A SURVEY OF THE RANCHO AGUA CALIENTE MAP OF TOWNSHIP No. 5S, RANGE 1E, MT. DIABLO MERIDIAN
6. 7.	RECORD OF SURVEY CORNER RECORD	Bk 15 PG 1-16 CR2000	05/09/1990 01/22/2015	RECORD OF SURVEY NO. 663
8. 9.	RECORD OF SURVEY		03/27/1995	CORNER RECORD FOR MONUMENT PEAK SHOWING PART OF THE EXTERIOR BOUNDARY OF SANTA CLARA COUNTY ED R. LEVIN PARK
10.	DEED	1989.326664	12/04/1989	GRANT DEED TO EAST BAY REGIONAL PARK DISTRICT GRANT DEED TO EAST BAY REGIONAL PARK DISTRICT
11. 12.	DEED DEED	2018.133830 1988.314040	07/09/2018 12/08/1988	GRANT DEED TO WOOL, WOOL, WOOL, AND WRIGHT GRANT DEED TO E.O. WOOL RANCH, A CALIFORNIA GENERAL PARTNERSHIP
13. 14.	DEED UNRECORDED MAP	1990.106180 15B6P-18-466-001	04/19/1990 -	GRANT DEED TO COMMUNICATION AND CONTROL, INC.
15.	RECORD OF SURVEY	Bk 18 Pg 17-37	05/16/1994	RECORD OF SURVEY NO. 946

# SURVEYOR'S STATEMENT

THIS MAP CORRECTLY REPRESENTS A SURVEY MADE BY ME OR UNDER MY DIRECTION IN CONFORMANCE WITH THE REQUIREMENTS OF THE PROFESSIONAL LAND SURVEYORS' ACT AT THE REQUEST OF CITY & COUNTY OF SAN FRANCISCO ON THIS DAY 3rd OF





# **COUNTY SURVEYOR'S STATEMENT**

THIS MAP HAS BEEN EXAMINED IN ACCORDANCE WITH SECTION 8766 OF THE PROFESSIONAL LAND SURVEYORS' ACT ON THE DAY \_\_\_\_\_\_, 2019

MICHAEL RUBNER
COUNTY SURVEYOR
P.L.S. No. 6843



# RECORDER'S STATEMENT

FILED THIS DAY 25TH OF JUNE, 2019, AT 4:29 P.MIN BOOK 45 OF RECORDS OF SURVEY AT PAGE(S) 82-87 AT THE REQUEST OF CITY & COUNTY OF SAN FRANCISCO MELISSA WILK COUNTY RECORDER

DEPUTY COUNTY RECORDER

MST: 2019 121181 Fee: \$ 18.00

## **ABBREVIATIONS**

BK	BOOK
CH	CHAINS
COR	CORNER
CR	CORNER RECORD
FND	FOUND
IP	IRON PIPE
MON	MONUMENT
NR	NO RECORD FOUND
OR	OFFICIAL RECORDS
PG	PAGE
ROS, RS	RECORD OF SURVEY MAP
R#	MAP REFERENCE NUMBER (SEE TABLE ON THIS SHEET)
SFWD	SAN FRANCISCO WATER DEPARTMENT
UO	UNKNOWN ORIGIN
Т	TOWNSHIP
R	RANGE
MDB&M	MT. DIABLO BASE & MERIDIAN

## **LEGEND**

	EXTERIOR BOUNDARY OF SUBJECT PROPERTY
Δ	FOUND TYPE B (BRASS DISC SET IN CONC. IN 6" DIA. PIPE), AS NOTED (NO RECORD)
•	FOUND MONUMENT, AS NOTED
•	FOUND WOOD POST, AS NOTED
0	SET 3/4" IP W/ PLUG LS 8570 (UNLESS OTHERWISE NOTED)
0	FOUND ROCK PILE
NF O	SEARCH FOR RECORD MONUMENT, NOTHING FOUND
)	RECORD DIMENSIONS
	PROPORTIONATE MEASUREMENT

## **NOTES**

1. THIS RECORD OF SURVEY IS BEING FILED IN COMPLIANCE WITH SECTION 8762, PARAGRAPH(S) (b)(2) OF THE PROFESSIONAL LAND SURVEYORS' ACT (SECTION 8764 PLSA)

# RECORD OF SURVEY R/S No. 3171

BEING A RECORD OF SURVEY OF THE LANDS DESCRIBED IN THAT CERTAIN GRANT DEED RECORDED ON 7-9-2018 AS SERIES NO. 2018.133830 OFFICIAL RECORDS OF

ALAMEDA COUNTY

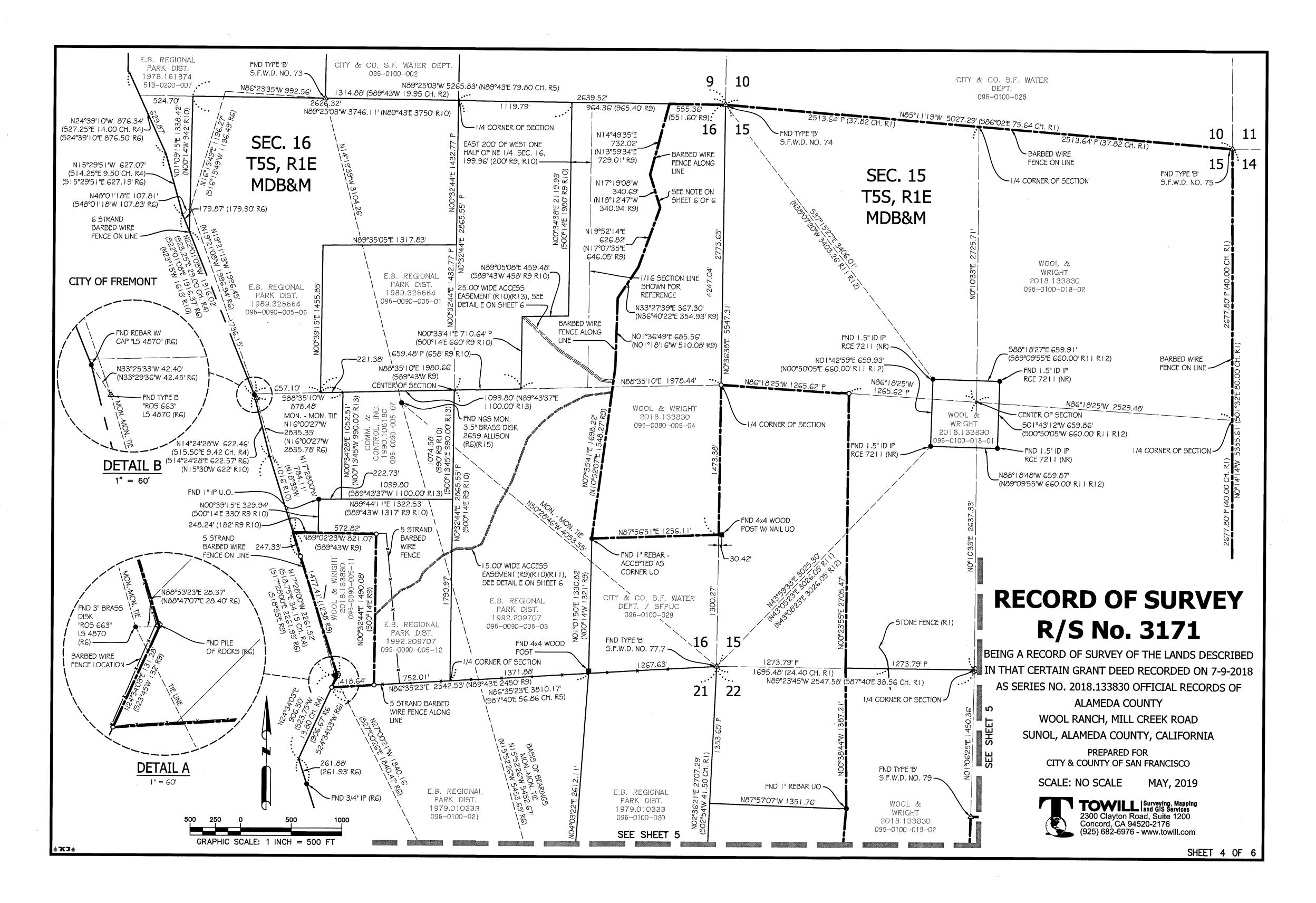
WOOL RANCH, MILL CREEK ROAD SUNOL, ALAMEDA COUNTY, CALIFORNIA

PREPARED FOR CITY & COUNTY OF SAN FRANCISCO

SCALE: NO SCALE



MAY, 2019



#### **EXHIBIT C**

#### FORM OF QUITCLAIM DEED

RECORDING REQUESTED BY,	
AND WHEN RECORDED RETURN TO	)

Real Estate Division City and County of San Francisco 25 Van Ness Avenue, Suite 400 San Francisco, California 94102 Attn: Director of Property

and

San Francisco Public Utilities Commission Real Estate Services 525 Golden Gate Avenue, 10<sup>th</sup> Floor San Francisco, California 94102 Attn: Real Estate Director

MAIL TAX STATEMENTS TO: East Bay Regional Parks District

Attn: //INSERT/

The undersigned hereby declares this instrument to be exempt from Recording Fees (CA Govt. Code § 27383) and Documentary Transfer Tax (CA Rev. & Tax Code § 11922 and S.F. Bus. & Tax Reg. Code § 1105)

APN: 096-0090-005-11 (Space above this line reserved for Recorder's use only)

# QUITCLAIM DEED (Assessor's Parcel No. 096-0090-005-11)

FOR VALUABLE CONSIDERATION, receipt and adequacy of which are hereby acknowledged, the CITY AND COUNTY OF SAN FRANCISCO, a municipal corporation ("City"), pursuant to Resolution No. \_\_\_\_\_\_\_, adopted by the Board of Supervisors on \_\_\_\_\_\_\_, 2020 and approved by the Mayor on \_\_\_\_\_\_\_, 2020, hereby RELEASES, REMISES, AND QUITCLAIMS to EAST BAY REGIONAL PARKS DISTRICT, a California special district, any and all right, title and interest City may have in and to the real property located in an unincorporated portion of Alameda County, State of California, described on the attached Exhibit A and made a part of this quitclaim deed.

[SIGNATURES ON FOLLOWING PAGE]

Executed as of this	day of	, 2020.
		CITY AND COUNTY OF SAN FRANCISCO a municipal corporation
		By:  ANDRICO PENICK Director of Property
		APPROVED AS TO FORM:  DENNIS J. HERRERA City Attorney
		By:  Richard Handel Deputy City Attorney
		DESCRIPTION CHECKED/APPROVED:
		By: Tony Durkee, Chief Surveyor

A notary public or other officer completing this certificate verifies only the identity of the individual who signed the document to which this certificate is attached, and not the truthfulness, accuracy, or validity of that document.

State of California	)		
State of California  County of			
within instrument ar authorized capacity(i	nd acknowledged to r	me that he/she/they e er/their signature(s) o	, a notary public in and for, who proved to me name(s) is/are subscribed to the xecuted the same in his/her/their n the instrument the person(s), or e instrument.
I certify under PENA paragraph is true and		er the laws of the Stat	e of California that the foregoing
WITNESS my hand ar	nd official seal.		
Signature		(Seal)	

#### EXHIBIT D

#### **CITY'S ACCESS PERMIT**

[see attached]

# City and County of San Francisco Public Utilities Commission

# San Francisco Water Department Natural Resources Division



# APPLICATION FOR LAND OR RIGHT-OF-WAY ACCESS PERMIT

The San Francisco Public Utilities Commission's Land or Right-of -Way Access Program provides for short-term access through its lands and right-of-ways to the owners of adjoining property. The purpose for this access is quite diverse, but some examples include: the removal of private property, vegetation, vehicles, etc.; access for construction, tree removal/maintenance, fence construction or repair; or other reasons where access through private property is difficult or not feasible.

The procedures for securing access involve the completion of an Access Permit Application, along with the submittal of the appropriate insurance indemnification and the associated fees. The fees associated with issuance of an Access Permit have been approved by the Public Utilities Commission and are intended to recover the Department's costs as related to processing, handling and inspecting the permit area.

#### **ACCESS PERMIT COSTS**

Short-Term Access (1 to 14 days)......\$628.00 plus \$195.00/day

#### **PROCEDURES**

To apply for an ACCESS PERMIT, complete the attached application and submit your application to this office along with your permit fees. Your application will be reviewed and processed and may require a field inspection prior to issuance. Make sure to fill out the attached Permit and sign it on page 8.

Once the application has been approved, a permit will be mailed to you. If your access will require obtaining keys to locked gates, it will be necessary to pick up a security key at one of our offices, depending upon where the permit is located and the date the permit will be active. Our offices are located in Burlingame for access in San Mateo and Santa Clara Counties, or in Sunol for access in Alameda County. Your permit will indicate the location of the office where you will pick up and return keys.

#### **INSURANCE**

For liability reasons, a Certificate of Insurance will be required for issuance of an Access Permit. Evidence of insurance coverage for comprehensive general liability in an amount of a least \$1,000,000 must be provided. Insurance may be in the form of either a homeowners or vehicle insurance policy. The Certificate of Insurance shall list the City and County of San Francisco and its Public Utilities Commission as the certificate holder and must also state that the City and County of San Francisco and its Public Utilities Commission are Additional Insureds. Please request that your insurance carrier mail the Certificate of Insurance directly to this office.

#### RELEASE AND INDEMNITY

Any entry onto and use of the Land or Right-of-Way without prior written permission from the SFPUC is STRICTLY PROHIBITED, and any and every entry onto the Land or Right-of-Way shall be at the entering person(s)' sole risk and expense. By entering onto the Land or Right-of-Way, the entering person(s) agree (i) to INDEMNIFY, DEFEND, REIMBURSE AND HOLD HARMLESS the City and County of San Francisco and each of its divisions, employees and agents from and against any and all demands, claims, losses, costs, damages and liabilities of any kind, arising in any manner out of or relating to such entry, and (ii) to fully RELEASE, WAIVE AND DISCHARGE forever any and all claims, known and unknown, direct and indirect, and to COVENANT NOT TO SUE the City and County of San Francisco, its divisions, employees and agents, for any matters related to such entry, including but not limited to any claim relating to condition of the Land or Right-of-Way.

#### INSPECTION OR CONSULTATION

If the nature of your request involves access for construction, access by heavy equipment, removal of large trees or in any way may involve the removal of City property such as temporarily removing a fence for access, it may be determined to require inspection or consultation, and an additional fee may be charged.

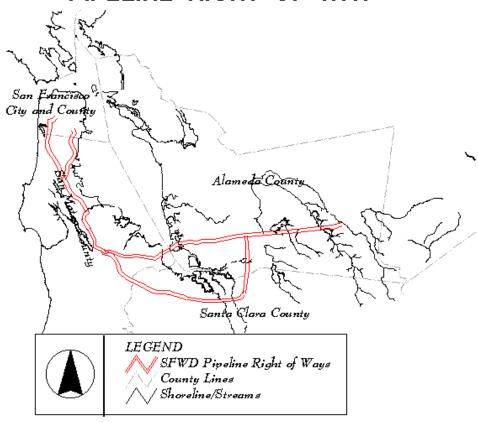
If the nature of your request involves any construction or access by heavy equipment on or near a pipeline, or if it may require the installation, construction or storage of any material on City property, it may be determined that an Engineering Permit is necessary. In this case, your application will be returned and you will be required to apply for a Land Use Permit to the San Francisco Public Utilities Commission Land Engineering Section.

#### **CONTACTS**

For general information regarding the permit process, please call (650) 652-3212. If you need information specific to a particular right-of-way location, please refer to the following numbers.

San Mateo or Santa Clara Counties	650-652-3209
Alameda County	650-872-5916

#### SAN FRANCISCO WATER DEPARTMENT PIPELINE RIGHT OF WAY





# APPLICATION FOR LAND OR RIGHT-OF-WAY ACCESS PERMIT

PERMITTEE INFORMATION				File No
NAME & COMPANY NAME:				
NUMBER AND STREET:				APT. No.
CITY:		STATE:		ZIP:
BUSINESS/HOME PHONE:	CELL:	F	AX:	
DESCRIPTION OF ACCESS		No. of p	eople	e in group:
DATE(S):	TIME ENTERIN	G:	TIME	ELEAVING:
ACCESS POINT:				
DESTINATION:				
PURPOSE OF ACCESS:  ☐ Simple Access ☐ Vegetation Removal ☐ Tree Work ☐ Construction Access	□ Utilit □ Vehi	is Removal y Maintenance cle Removal Iscaping		
PLEASE STATE THE NAME OF YOUR PROJECT AND DES	SCRIBE THE PURPOSE (	OF THIS ACCESS AS T	THOROU	GHLY AS POSSIBLE.

VEHIC	JLE IN	FORMATION						
PLEASE LI	ST INFORMA	TION FOR ALL VEHICLES,	WHICH WILL ACCE	ESS THE	Land or Right-of-Way	<b>/</b> .		
YEAR	MAKE	MODEL	COLOR	V	EHICLE WEIG	НТ	LICENSE No.	STATE
EQUII	PMENT	INFORMATIO	N	•		•		•
PLEASE LI	ST INFORMA	TION FOR ALL EQUIPMENT	T, WHICH WILL AC	CESS TI	HE Land or Right-of-W	ʻay.		
TYPE E	QUIPME	NT	EQUIPMEN	IT W	EIGHT			
INSU	RANCE	INFORMATIO	N					
PLEASE in have.	dicate the ty	oe of insurance coverage y	ou Policy Nur	nber	Ca	ırrier/Ager	nt	Expiration Date
□ Ce	ertificate	of Insurance						
□ но	ome Owi	ners Policy						
□ Ve	hicle Ins	urance						
F	REQUIRE	D SIGNATURE						
omission	n or falsifi	he best of my knowle cation of information on of my Access Pern	or failure to o			_		
Applicant	Signature:					Date:		
			BELOW FOR	R OFFI	CE USE ONLY	<u> </u>		
INSPE	CTION	I / REVIEW						
Application		Processing		Perr	nit Information			

File No.:

Date Issued:

Site Review

Assign Inspct.

Permit Ended

Filed

**CAO** Review

GM

PUC

MAP

Fees

Insurance

Comp Permit

Ы

DA

Ш

RS

EΑ

THIS REVOCABLE ACCESS PERMIT (this "Permit"), dated for reference purposes only as of the date adjacent to the applicant's signature on the attached Application for Land Use or Right-of-Way Access Permit (the "Application"), is made by and between the CITY AND COUNTY OF SAN FRANCISCO, a municipal corporation ("City"), acting by and through its Public Utilities Commission ("SFPUC") and the San Francisco Water Department ("SFWD"), and Permittee (shown on the Application).

City and Permittee agree as follows:

- 1. <u>License</u>. City confers to Permittee a revocable, personal, and non-exclusive license to enter upon the real property owned by City and described in <u>Exhibit A</u> attached hereto (the "**Permit Area**"), for the limited purpose and subject to the terms, conditions and restrictions set forth below. Permittee shall bear all costs or expenses of any kind or nature in connection with its use of the Permit Area, and shall keep the Permit Area free and clear of any liens or claims of lien arising out of its use of the Permit Area. The privilege given to Permittee under this Permit is effective only insofar as the rights of City in the Permit Area are concerned, and Permittee shall obtain any further permission necessary. Without limiting the foregoing, this Permit is being issued subject and subordinate to all of the terms and conditions of all existing and future documents and instruments of record affecting the Permit Area (collectively, the "**Recorded Documents**"). PERMITTEE ACCEPTS THE PERMIT AREA IN ITS "AS IS" CONDITION, AND ACKNOWLEDGES AND AGREES THAT NEITHER CITY NOR ANY OF ITS AGENTS HAVE MADE, AND CITY HEREBY DISCLAIMS, ANY REPRESENTATIONS OR WARRANTIES, EXPRESS OR IMPLIED, CONCERNING THE PERMIT AREA.
- 2. <u>Use of Permit Area</u>. Permittee may enter upon and traverse the Permit Area for the sole purpose indicated in the Application, and for no other purpose whatsoever. Permittee is aware that the Permit Area constitutes a portion of City's water pipeline delivery system. Notwithstanding anything to the contrary in this Permit, any and all of Permittee's activities hereunder shall be subject and subordinate at all times to City's existing and future use of the Permit Area. If any portion of the Permit Area or any property of City located on or about the Permit Area is damaged by any of Permittee's or its agents activities, Permittee shall immediately notify City and, at its sole cost, shall immediately repair any and all such damage and restore the Permit Area or property to its previous condition.
- 3. Additional Restrictions on Use. Permittee agrees that, by way of example only and without limitation, the following uses of the Permit are strictly prohibited: the use of heavy equipment and vehicles (Permittee's use of vehicles shall be limited to the vehicle(s) and equipment, if any, stated on the Application); the transport, use or disposal of any hazardous or toxic material; and any act that constitutes waste, nuisance or unreasonable annoyance. Notwithstanding the above, Permittee shall immediately notify City when Permittee learns of, or has reason to believe that, a release of hazardous material has occurred on or about the Permit Area. For purposes hereof, the term "hazardous material" shall include asbestos, petroleum and gas products, except as used in a permitted vehicle.
- **Permit Fee.** Permittee shall pay to City a one-time non-refundable permit fee in the amount of the Permit Fee shown in the Inspection/Review section of the Application. If this Permit is for thirty (30) days or longer (and without limiting its right to revoke this Permit), City may at any time, upon not less than 30 days' written notice to Permittee, charge a use fee for the privilege given hereunder, and City may increase such fee from time to time.
- 5. <u>Term of Permit</u>. The privilege conferred to Permittee pursuant to this Permit shall commence on the date on which this Permit is executed and delivered by City (the "Commencement Date") (subject to the provisions of Section 19(m) below), and shall immediately expire upon the earlier of (i) oral or written notice from City revoking this Permit, and (ii) the final date for access stated on the Application. City may, at its sole option, freely revoke this Permit at any time without cause or liability, and without any obligation to pay any consideration or return any permit fee to Permittee. Upon the revocation or termination of this Permit, Permittee shall immediately surrender the Permit Area in the same condition as received, free from hazards and debris, and shall repair, at its cost, any damage to the Permit Area.

#### 6. <u>Insurance</u>.

- (a) Permittee shall procure at its expense and keep in effect at all times during the term of this Permit insurance, in form and from an insurer reasonably acceptable to City, as follows: (i) General Liability Insurance with limits not less than \$1,000,000 each occurrence Combined Single Limit for Bodily Injury and Property Damage; and (ii) Automobile Liability Insurance with limits not less than \$1,000,000 each occurrence Combined Single Limit for Bodily Injury and Property Damage.
- (b) All liability policies required hereunder shall provide for the following: (i) name as additional insured the City and County of San Francisco and its Public Utilities Commission; (ii) specify that such policies are primary insurance and that insurance applies separately to each insured against whom a claim is made, and (iii) include a waiver of subrogation endorsement or provision wherein the insurer acknowledges acceptance of Permittee's waiver of claims against City. Such policies shall also provide for severability of interests and that an act or omission of one of the named insured which would void or otherwise reduce coverage shall not reduce or void the coverage as to any other insured, and shall afford coverage for all claims based on acts, omissions, injury or damage which occurred or arose in whole or in part during the policy period.
- (c) Prior to commencement of this Permit and immediately at City's request at any time, Permittee shall deliver to City certificates of insurance in form and with insurers satisfactory to City, evidencing the coverages required hereunder. Permittee's compliance with the provisions of this Section 6 shall in no way relieve or decrease Permittee's indemnification obligations hereunder. Notwithstanding anything to the contrary in this Permit, this Permit shall terminate immediately, without notice to Permittee, upon the lapse of any required insurance coverage.
- 7. <u>Compliance with Laws</u>. Permittee shall, at its expense, conduct and cause to be conducted all activities on the Permit Area allowed hereunder in a safe and reasonable manner and in compliance with all laws, statutes, ordinances, rules, regulations, policies, orders, edicts and the like (collectively, "Laws") of any governmental or other regulatory entity. Permittee understands and agrees that City is entering into this Permit in its capacity as a property owner with a proprietary interest in the Permit Area and not as a regulatory agency with police powers.
- 8. Indemnity. Permittee shall indemnify, defend, reimburse and hold harmless City, its officers, agents, employees and contractors, and each of them, from and against any and all demands, claims, legal or administrative proceedings, losses, costs, penalties, fines, liens, judgments, damages and liabilities of any kind ("Claims"), arising in any manner out of (a) any injury to or death of any person or damage to or destruction of any property occurring in, on or about the Permit Area, relating to any use or activity under this Permit, (b) any failure by Permittee to faithfully observe or perform any of the terms of this Permit, or (c) any release or discharge, or threatened release or discharge, of any hazardous material caused or allowed by Permittee, its agents or invitees; except to the extent of Claims solely resulting directly from the negligence or willful misconduct of City. In addition to Permittee's obligation to indemnify City, Permittee specifically acknowledges and agrees that it has an immediate and independent obligation to defend the City from any claim that actually or potentially falls within this indemnity provision even if such allegation may be groundless, fraudulent or false, which obligation arises at the time such claim is tendered to Permittee by City. The foregoing indemnity shall include, without limitation, all costs and expenses incurred by the City, including, without limitation, damages for decrease in the value of the Permit Area and claims for damages or decreases in the value of adjoining property.
- 9. Waiver of Claims and Release. (a) Neither City nor any of its commissions, boards, officers, agents or employees shall be liable for any damage to, or for any bodily injury or death, resulting or arising from the condition of the Permit Area or its use by Permittee. (b) Permittee acknowledges that this Permit is freely revocable by City and in view of such fact, Permittee expressly assumes the risk of making any expenditures in connection with this Permit, even if such expenditures are substantial. (c) Without limiting any indemnifications or other waivers contained herein, Permittee fully RELEASES, WAIVES AND DISCHARGES forever any and all Claims relating to the Permit Area or this Permit, and covenants not to sue, City, its departments, commissions,

officers, and employees, and all persons acting through them, under any present or future laws. (d) Permittee acknowledges that the above release includes all known and unknown, direct or indirect, and anticipated and unanticipated Claims. The releases contained herein shall survive any termination of this Permit.

- 10. <u>MacBride Principles Northern Ireland</u>. The City urges companies doing business in Northern Ireland to move toward resolving employment inequities and encourages them to abide by the MacBride Principles as expressed in San Francisco Administrative Code Sections 12F.1 <u>et seq</u>. The City also urges companies to do business with corporations that abide by the MacBride Principles. Permittee acknowledges that it has read and understands the above statement of the City concerning doing business in Northern Ireland.
- 11. <u>No Tobacco Advertising</u>. Permittee acknowledges and agrees that no advertising of cigarettes or tobacco products is allowed on any real property owned by or under the control of the City, including the property that is the subject of this Permit. This prohibition includes the placement of the name of a company producing, selling or distributing cigarettes or tobacco products or the name of any cigarette or tobacco product in any promotion of any event or product. This prohibition does not apply to any advertisement sponsored by a state, local or nonprofit entity designed to communicate the health hazards of cigarettes and tobacco products or to encourage people not to smoke or to stop smoking.
- 12. <u>Taxes</u>. Permittee agrees to pay taxes of any kind, including, but not limited to, possessory interest taxes, that may be lawfully assessed on the interest hereby created and to pay all other taxes, excises, licenses, permit charges and assessments based on Permittee's usage of the Permit Area that may be imposed upon Permittee by law, all of which shall be paid when the same becomes due and payable and before delinquency.
- 13. <u>Conflict of Interest</u>. Through its execution of this Permit, Permittee acknowledges that it is familiar with the provisions of Sections 15.103 of the San Francisco Charter, Article III, Chapter 2 of the City's Campaign and Governmental Conduct Code and Sections 87100 <u>et seq.</u> and Sections 1090 <u>et seq.</u> of the Government Code of the State of California and certifies that it does not know of any facts which would constitute a violation of said provision, and agrees that if Permittee becomes aware of any such fact during the term of this Permit, Permittee shall immediately notify the City.
- 14. Notification of Limitations on Contributions. Whenever a lease of land from the City requires the approval by a City elective officer or the board on which that City elective officer serves, Section 1.126 of the San Francisco Campaign and Governmental Conduct Code prohibits the person leasing such land from making any campaign contribution to the officer at any time from the commencement of negotiations for such contract until the termination of negotiations for such contract or three (3) months following the date the contract is approved by the City elective officer or the board on which that City elective officer serves. Although this Permit is not a lease and creates only a non-possessory interest in the Permit Area, the provisions of Section 1.126 of the San Francisco Campaign and Governmental Conduct Code may nevertheless apply to this Permit.
- 15. <u>Tropical Hardwoods and Virgin Redwoods</u>. The City urges companies not to import, purchase, obtain or use for any purpose, any tropical hardwood, tropical hardwood wood product, virgin redwood, or virgin redwood wood product, except as expressly permitted by the application of Sections 802(b) and 803(b) of the San Francisco Environment Code. Permittee agrees that, except as permitted by the application of Sections 802(b) and 803(b), Permittee shall not use or incorporate any tropical hardwood, tropical hardwood wood product, virgin redwood or virgin redwood wood product in the performance of its activities under this Permit.
- 16. Non-Discrimination. Permittee covenants and agrees not to discriminate on the basis of the fact or perception of a person's race, color, creed, religion, national origin, ancestry, age, sex, sexual orientation, gender identity, domestic partner status, marital status, height, weight, disability or Acquired Immune Deficiency Syndrome or HIV status (AIDS/HIV status) against any employee of, any City employee working with, or applicant for employment with Permittee, in any of Permittee's operations within the United States, or against any person seeking accommodations, advantages, facilities, privileges, services, or membership in all business, social, or other

establishments or organizations operated by Permittee. The provisions of Chapters 12B and 12C of the San Francisco Administrative Code, relating to non-discrimination by parties contracting with the City and County of San Francisco, are incorporated herein by reference and made a part hereof as though fully set forth herein. Permittee agrees to comply with all of the provisions of such Chapters 12B and 12C that apply to permittees under revocable permits.

17. <u>Notices</u>. Except as otherwise expressly provided herein, any notices given under this Permit shall be effective only if in writing and given by delivering the notice in person, by sending it first class mail or certified mail with a return receipt requested, or nationally-recognized overnight courier that guarantees next day delivery and provides a receipt therefore, with postage prepaid, addressed to Permittee at the address shown on the Application or addressed to City as follows (or such alternative address as may be provided in writing):

**City or SFWD:** SFPUC

Natural Resources Division 1657 Rollins Road Burlingame, CA 94010

Notices herein shall be deemed given two (2) days after the date when they shall have been mailed if sent by first class, certified or overnight courier, or upon the date personal delivery is made.

**18.** <u>Key Issuance</u>. Access keys will be issued from the SFPUC office, which is closest to the location of the Permit Area as indicated below. A refundable key deposit of \$150 will be paid at the time of key pick up. The key deposit will be refunded at the time of key return. Office locations for key pick up and return are as follows:

Location 1
SFPUC, Burlingame Office
1657 Rollins Road
Burlingame, CA 94010

Location 2 SFPUC, Sunol Office 505 Paloma Way Sunol, CA 94586

19. General Provisions. (a) This Permit may be amended or modified only by a writing signed by City and Permittee. (b) No waiver by any party of any of the provisions of this Permit shall be effective unless in writing and signed by an officer or other authorized representative, and only to the extent expressly provided in such written waiver. No wavier shall be deemed a subsequent or continuing waiver of the same, or any other, provision of this Permit. (c) Except as expressly provided to the contrary, all approvals, consents and determinations to be made by City hereunder may be made in the sole and absolute discretion of City. (d) This instrument contains the entire agreement between the parties and all prior written or oral negotiations, discussions, understandings and agreements are merged herein. (e) The section and other headings of this Permit are for convenience of reference only and shall be disregarded in the interpretation of this Permit. (f) Time is of the essence in all matters relating to this Permit. (g) This Permit shall be governed by California law and City's Charter and Administrative Code. (h) If either party commences an action against the other or a dispute arises under this Permit, the prevailing party shall be entitled to recover from the other reasonable attorneys' fees and costs. For purposes hereof, reasonable attorneys' fees of City shall be based on the fees regularly charged by private attorneys in San Francisco with comparable experience notwithstanding the City's use of its own attorneys. (i) If Permittee consists of more than one person then the obligations of each person shall be joint and several. (j) This Permit is personal to Permittee and shall not be assigned or otherwise transferred by Permittee under any circumstances. Subject to this prohibition against transfers, this Permit shall be binding upon and inure to the benefit and burden of the parties and their respective heirs, successors and assigns. (k) All of Permittee's obligations, including all releases and indemnities hereunder, shall survive the termination or expiration of this Permit. (I) The Application is incorporated herein by reference. In the event of a conflict between the Application and the terms of this Permit, the terms of this Permit shall apply. (m) Permittee acknowledges that if Permittee obtains access to the Permit Area prior to the date City executes this Permit, such access shall be governed by the terms of this Permit and Permittee shall be bound by the terms hereof, including, without limitation, the provisions of Section 6, 7, 8 and 9 hereof.

PERMITTEE REPRESENTS AND WARRANTS TO CITY THAT IT HAS READ AND UNDERSTANDS THE CONTENTS OF THIS PERMIT, HAS HAD AN OPPORTUNITY TO REVIEW AND DISCUSS IT WITH COUNSEL OF ITS CHOOSING, AND AGREES TO COMPLY WITH AND BE BOUND BY ALL OF ITS PROVISIONS.

PERMITTEE:
By:
Print Name:
Date:
CITY:
CITY AND COUNTY OF SAN FRANCISCO, a municipal corporation
Ву:
Land and Resources Manager, SFPUC
Date:

#### **EXHIBIT A**

#### **Description of Permit Area**

All that certain real proper	ty located in	County, California, described as follows:
A portion of Drawing No.	attached hereto as	, according to SFWD records and as shown on Exhibit A-1 and made a part hereof.
[If this <u>Exhibit A</u> or <u>Exhibit</u> Access Point and Destinati		ne "Permit Area" shall be that portion of City lands between the ication.]

#### **EXHIBIT A-1**

<b>SFWD</b>	<b>Drawing No.</b>	
	[Attached]	

[Applicant may substitute a drawing of Permit Area or a map clearly marked to show the Permit Area for this page if desired. Any substitute drawing or map must be labeled "Exhibit A-1".]

#### INSURANCE REQUIREMENTS

- a. Permittee will maintain in force, during the full term of the Permit, insurance in the following amounts and coverage:
  - (1) Workers' Compensation, in statutory amounts, with Employers' Liability limits not less than \$1,000,000 each accident, required only if Permittee has employees, as defined by the California Labor Code.
  - (2) Commercial General Liability Insurance with limits not less than \$1,000,000 each occurrence Combined Single Limit for Bodily Injury and Property Damage, including Contractual Liability, Personal Injury, Products and Completed Operations.
  - (3) Commercial Automobile Liability Insurance with limits not less than \$1,000,000 each occurrence Combined Single Limit for Bodily Injury and Property Damage, including Owned, Non-owned and Hired auto coverage, as applicable.
- b. General Liability and Automobile Liability insurance policies shall provide the following:
  - (1) Name as Additional Insured the City and County of San Francisco, its Officers, Agents, and Employees.
  - (2) That such policies are primary insurance to any other insurance available to the Additional Insured, with respect to any claims arising out of this contract, and that insurance applies separately to each insured against whom claim is made or suit is brought.
- c. All policies shall be endorsed to provide:

Thirty (30) days' advance written notice to City cancellation, non-renewal or reduction in coverage, mailed to the following certificate holder at the following address:

City and County of San Francisco Attention: Joe Naras Watershed Resources Manager 1657 Rollins Road Burlingame, CA 94010

- d. Should any of the required insurance be provided under a claims-made form, Permittee shall maintain such coverage continuously throughout the term of this Permit, and, without lapse, for a period of three years beyond the Permit expiration, to the effect that, should occurrences during the Permit term give rise to claims made after expiration of the Permit, such claims shall be covered by such claims-made policies.
- e. Should any of the required insurance be provided under a form of coverage that includes a general aggregate limit or provides that claims investigation or legal defense costs be included in such annual aggregate limit, such annual aggregate limit shall be double the occurrence limits specific above.
- f. Certificates of Insurance and Additional Insured Policy Endorsements, in form and with insurers satisfactory to City, evidencing all coverage above shall be furnished to City before commencing any operations under this Permit, and Permittee shall provide to the City complete copies of policies promptly upon request.
- g. Approval of the insurance by City shall not relieve or decrease the liability of Permittee hereunder.
- h. This Permit shall terminate immediately, without notice to Permittee, upon any lapse of required insurance coverage.

#### **EXHIBIT E**

#### CITY'S PROPERTY DISCLOSURE

[see attached]



#### SELLER VACANT LAND QUESTIONNAIRE

(C.A.R. Form VLQ, 11/12)

l.	Seller makes the following	disclosures with regard to t	he real property described	d as Mill Creek Road Sunol
	Assessor's Parcel No County of	see comments	, situated in lameda	, California, ("Property").
	The following are represo licensee or other person broker is qualified to adv attorney.	entations made by the S working with or through vise on real estate trans	Broker have not verificactions. If Seller or Buy	specified in writing, Broker and any real estate ed information provided by Seller. A real estate ver desire legal advice, they should consult an
	Property and help to elimina  Answer based on action  Something that you  Think about what you  Read the questions	ate misunderstandings about all the misunderstand in the colle do not consider material or would want to know if you carefully and take your time	ut the condition of the Propertion at this time. significant may be percely u were buying the Property	ved differently by a Buyer. y today,
	of the Property and help to  Something that may  If something is impo  Sellers can only disc  Seller's disclosures	eliminate misunderstanding be material or significant to rtant to you, be sure to put close what they actually kno are not a substitute for you	ps about the condition of tromby you, may not be perceive your concerns and questions. Seller may not know a rown investigations, person	ed the same way by the Seller. ons in writing (C.A.R. Form BMI). bout all material or significant items. onal judgments or common sense.
٧.	SELLER AWARENESS: F "Yes" or "No." Provide ex	or each statement below planations to answers in t	<ul> <li>answer the question " he space provided or att</li> </ul>	'Are you (Seller) aware of" by checking either ach additional comments and check section VI.
	<ol> <li>Any unrecorded easy affecting access to,</li> <li>Use of the Proper</li> </ol>	takes, pins or maps showir sement, encroachment or o or the boundaries of ,the P ty, or any part of it, by	ng the location of the Property  anyone other than you,	with or without permission, for
	or egress, or other to the Property by other to Use of any neighbo	ravel or drainageements, service contracts, lers	icenses, permits or related	Yes ☑No  d agreements regarding use of ☐ Yes ☑No
		1	. Pi	
	8. Radon, methane or the Property	otherwise), soil instability, co other gases, contaminated 	aves, mines, caverns, or s I soil or water, hazardous v  nderground sts or odors	ARE YOU (SELLER) AWARE OF lippage on the Property
Вι	yer's Initials () ( _	)		Seller's Initials ( ) ()
re m C	e copyright laws of the United production of this form, or any cans, including facsimile or ALIFORNIA ASSOCIATION OF A REVISED 11/12 (PAGE	portion thereof, by photocopy computerized formats. Copy REALTORS®, INC. ALL RIGH	machine or any other yright © 2006-2012, HTS RESERVED.	Reviewed by Date
	•	SELLER VACANT LA	ND QUESTIONNAIRE (V	(LQ PAGE 1 OF 4)  Phone: 707-455-4444 Fax: 707-455-0455 Wool Ranch

Property Address:	Mill Creek Road,	Sunol, CA	94586

GOVERNMENTAL:	ARE YOU (SELLER) AWARE OF
11. Agricultural use restrictions pursuant to the Williamson Act or other law 12. Whether the Property is in or adjacent to an area with Right to Farm right.	ints in the interest of th
13. Presence of any endangered, threatened, "candidate" species, wetland	ds, historic artifacts or numan
remains on the Property	□ Voc □ No
14. Any protected habitat for plants, trees, animals or insects that apply to	or could affect the Property
15. Conditions of laws that may affect the ability to blace and/or use a mai	dulactured floring on the Froperty
16. Special taxes pursuant to the Melio -Roos Community Facilities Act, in	Yes No
17. Ongoing or contemplated eminent domain, condemnation, annexation	er change in zoning or general
plan that apply to or could affect the Property	103 210
18. Existence or pendency of any rent control, occupancy restrictions or re	it a fit was a circumanta that apply to ar
19. Existing or contemplated building or use moratorium that apply to or co	ould affect the Property Yes No
19. Existing or contemplated building of use moratorium that apply to or contemplated building or use moratorium that apply the contemplated building or use the contemplat	and the Dranarty tay hill that apply to
20. Current or proposed bonds, assessments, or fees that do not appear of	T Yes No
20. Current or proposed bonds, assessments, or fees that do not appear or could affect the Property	to William and the state of
ZT. Proposed construction, reconfiguration, or closure of hearby government	SHE INCOME OF CHINATED SECTION OF
schools, parks, roadways and traffic signals	
22. Existing or proposed government requirements affecting the Property	(i) that tall grass, brush or other
	ing removal or cutting, or titl
that flammable materials be removed	Yes Mo
Explanation:	
WATER DELATER ICCITEC.	ARE YOU (SELLER) AWARE OF
22 Standing water flooding numbs underground water or water-related	soil settling or slippage on or
23. Standing water, flooding, pumps, underground water, or water-related affecting the Property	☐ Yes ☐ No
24. Rivers, streams, flood channels, underground springs, high water table	
24. Rivers, streams, flood channels, underground springs, high water table	e, hoods of tides on of affecting the
Property	as a star of the original the
Explanation: Thereseens to be atteast to	of the property
sother which are exilly vil	The forany observer
Property  Explanation: Thereseems to be at least to	ARE YOU (SELLER) AWARE OF  Property
☐ electric ☐ telephone ☐ cable ☐ other	—
If no, are you aware of the distance such utilities or services are from	the Property? Yes No
Explanation:	
LANDSCAPING, AGRICULTURE, STRUCTURES OR OTHER IMPROVEM	ENTS: ARE YOU (SELLER) AWARE OF
26 Diseases or infestations affecting trees, plants or vegetation on or nea	ar the Property
Dunament	Tes = NO
28 Operational sprinklers or irrigation systems on the Property	, □ Yes ☑ No
29. Any structures or improvements (such as pad, foundations, or shelter	)
Evolunation: There is a concrete block bu	ilding former used for
to a contract of there	I can old bern and two correls
29. Any structures or improvements (such as pad, foundations, or shelter.  Explanation: There is a concrete block but to economic at con o full ment. There	ARE YOU (SELLER) AWARE OF
NEIGHBORHOOD:	AND 100 (OLLELY) AWARD OF III
30. Neighborhood noise, nuisance or other problems from sources such	as, but not limited to, the following.
neighbors, livestock, wildlife, insects or pests, traffic, parking cor	ngestion, airplanes, trains, light rail,
subway, trucks, freeways, buses, schools, parks, refuse storage	e or landfill processing, agricultural
operations business odor recreational facilities, restaurants, er	ntertainment complexes or facilities,
and the second force and the second parties litter construction	on air conditioning equipment air
compressors, generators, pool equipment or appliances, or wildlife	Yes Aro
Explanation:	
*APIGHANOTH	
	. 4 #
	MAXA
Buyer's Initials () ()	Seller's Initials (************************************
	0
Copyright © 2006-2012, CALIFORNIA ASSOCIATION OF REALTORS®, INC.	D. James II.
	Reviewed by Date



Property	Address:	Mill	Creek	Road,	Sunol,	CA	94586

COMMON INTEREST CONDOMINIUMS AND DEVELOPMENTS:  31. Any Homeowner or Property Owner Association (OA) governing the Proposed dues increases, special assessments, rules changes, insura threatened or pending litigation by or against the OA affecting the Proposed Common C	Property, or any pending or ance, availability issues or perty
Explanation:	
TITLE, OWNERSHIP AND LEGAL CLAIMS:  32. Any other person or entity on title other than Seller(s) signing this form  33. Leases, options or claims affecting or relating to title or use of the Pro  34. Any other person or entity other than Seller(s) signing this form with a  water rights  35. Past, present, pending or threatened lawsuits, mediations, arbitrations  mechanics' liens, notice of default, bankruptcy or other court fillings, or  or relating to the Property, OA or neighborhood  Explanation:  ONLY (SA COUNT SETTLEMENT:  36. Financial relief or assistance, insurance or settlement, sought or received.	legal claim to oil, mineral, gas or ☐ Yes ☑No ☐ Yas ☑No
DISASTER RELIEF, INSURANCE OR CIVIL SETTLEMENT:	ARE YOU (SELLER) AWARE OF+
36. Financial relief or assistance, insurance or settlement, sought or received or private agency, insurer or private party, by past or present owners or alleged damage to the Property arising from a flood, earthquake, findefect, whether or not any money received was actually used to correspond to the property arising from a flood, earthquake, findefect, whether or not any money received was actually used to correspond to the property arising from a flood, earthquake, findefect, whether or not any money received was actually used to correspond to the property arising from a flood, earthquake, findefect, whether or not any money received was actually used to correspond to the property arising from a flood, earthquake, findefect, whether or not any money received was actually used to correspond to the property arising from a flood, earthquake, findefect, whether or not any money received was actually used to correspond to the property arising from a flood, earthquake, findefect, whether or not any money received was actually used to correspond to the property arising from a flood, earthquake, findefect, whether or not any money received was actually used to correspond to the property arising from a flood of the pro	of the Property, due to any actual
OTHER:	ARE YOU (SELLER) AWARE OF
<ul> <li>37. Reports, inspections, disclosures, warranties, maintenance recomme or other documents, pertaining to the condition of the Property or eas disputes or environmental conditions affecting the Property (If yes, provide any such documents in your possession to Buyer)</li> <li>38. Department of Real Estate Public Report, or subdivision map</li> <li>39. An Order from a government health official identifying the Property as methamphetamine. (If yes, attach a copy of the Order.)</li></ul>	ements, encroachments, boundary  Yes No  Yes No  S being contaminated by  Perty. Yes No  Perty.
. ☐ (IF CHECKED) ADDITIONAL COMMENTS: The attached a comments in response to specific questions answered "yes" above.	Refer to line and question number in explanation.
uyer's Initials () ()	Seller's Initials ( x ( ) ()
pyright © 2006-2012, CALIFORNIA ASSOCIATION OF REALTORS®, INC.	Seller's Initials ( x ( ) ()  Reviewed by Date
	TAGMOMOG DJ

VLQ REVISED 11/12 (PAGE 3 OF 4)



Seller represents that Seller has provided the answers and, if any, explanations and comments on this Form and any attached addenda and that such information is true and correct to the best of Seller's knowledge as of the date signed by Seller. Seller acknowledges (i) Seller's obligation to disclose information requested by this Form is independent from any duty of disclosure that a real estate licensee may have in this transaction, and (ii) nothing that any such real estate licensee does or says to Seller relieves Seller from his/her own duty of disclosure.

Date	Date SELLER
By Milliani	Ву
Print name Russell H. Marshall, Referee	Print name
Title	Title
by signing below, buyer democrated that buyer me	is read, understands and has received a copy of this Seller Vacant Land
Questionnaire form.	is read, understands and has received a copy of this sener vacant Earn
Questionnaire form.	
Questionnaire form.  Date	Date
Questionnaire form.  Date BUYER	DateBUYER
Questionnaire form.  Date	DateBUYER

THIS FORM HAS BEEN APPROVED BY THE CALIFORNIA ASSOCIATION OF REALTORS® (C.A.R.). NO REPRESENTATION IS MADE AS TO THE LEGAL VALIDITY OR ADEQUACY OF ANY PROVISION IN ANY SPECIFIC TRANSACTION. A REAL ESTATE BROKER IS THE PERSON QUALIFIED TO ADVISE ON REAL ESTATE TRANSACTIONS. IF YOU DESIRE LEGAL OR TAX ADVICE, CONSULT AN APPROPRIATE PROFESSIONAL.

This form is available for use by the entire real estate industry. It is not intended to identify the user as a REALTOR®. REALTOR® is a registered collective membership mark which may be used only by members of the NATIONAL ASSOCIATION OF REALTORS® who subscribe to its Code of Ethics.



Published and Distributed by: REAL ESTATE BUSINESS SERVICES, INC. a subsidiary of the California Association of REALTORS® 525 South Virgil Avenue, Los Angeles, California 90020

Reviewed by \_\_\_\_\_\_Date \_\_\_\_



#### **PUBLIC UTILITIES COMMISSION**

City and County of San Francisco

RESOLUTION N	O. <b>20-0217</b>

WHEREAS, The City and County of San Francisco (City) owns certain real property under the jurisdiction of the San Francisco Public Utilities Commission (SFPUC) constituting approximately 20 acres of underutilized unimproved agricultural property designated as Assessor Parcel No. 096-0090-005-11 in the unincorporated Town of Sunol in Alameda County, California (Property). The Property is unimproved, except for a water well and fencing; and

WHEREAS, The Property is part of the SFPUC's acquisition of the former 786.63-acre Wool Ranch (Former Wool Ranch), pursuant to that certain deed recorded on November 13, 2019, in the Official Records of Alameda County. The Property is not considered primary watershed land; and

WHEREAS, Because the Former Wool Ranch owners would not sell their ranch to the City unless the City also acquired the Property, the City purchased the Property as part of the Former Wool Ranch purchase even though it had no use for the Property; and

WHEREAS, The SFPUC has no utility purpose for the Property and proposes to sell the Property to raise needed funds for the Water Enterprise. SFPUC management executed a statement of underutilization for the Property dated January 13, 2020; and

WHEREAS, The notice requirements of the State Surplus Lands Act (as amended by Assembly Bill 1486 as of January 1, 2020) are not applicable here because the proposed conveyance of the Property constitutes a transfer of land from one local agency to another local agency for that local agency's use; and

WHEREAS, Per Section 23.3 of the Administrative Code, the City may convey the Property to the East Bay Regional Park District (Park District) without a competitive bidding process if the Board of Supervisors determines a competitive process "is impractical, impossible, or is otherwise not in the public interest, including, for example only and not by way of limitation, when the Real Property is not capable of independent development, will be exchanged for other Real Property, or when the Board determines that a negotiated direct Conveyance of the Real Property will further a public purpose." (S.F. Admin. Code Sec. 23.3); and

WHEREAS, This Commission finds that in this case, a competitive bidding process is impractical because the Property is landlocked by the Park District's adjacent lands and there is no possible party other than the Park District to which the City, through the SFPUC, may convey the Property. The Park District's adjoining property is designated as parkland and the Park District intends to integrate the Property into its neighboring parkland, which furthers a public purpose; and

WHEREAS, A City-hired MAI appraiser, Mateo Advisors, LLC, appraised the fair market value of the Property as of March 25, 2020 at \$500,000 and the City's Director of Property approved the appraisal on September 24, 2020; and

WHEREAS, On September 3, 2020, the Park District agreed to purchase the Property for \$500,000 pursuant to the terms of an Agreement for Sale of Real Estate (Sale Agreement); and

WHEREAS, City, through the SFPUC, will sell the Property to the Park District "as iswhere is basis"; and

WHEREAS, This action does not constitute a project under California Environmental Quality Act (CEQA) Guidelines Section 15378 because there would be no physical change in the environment; now, therefore, be it

RESOLVED, That this Commission finds, in consideration of the foregoing and in accordance with Charter Section 8B.121(e), that the Property is surplus to the SFPUC's utility needs and not necessary for the SFPUC's use; and be it

FURTHER RESOLVED, This Commission further declares the Property to be "exempt surplus land" under California Government Code Section 54221(f)(1)(D) because "a local agency is transferring [the Property] to another local, state, or federal agency for the agency's use"; and, be it

FURTHER RESOLVED, That this Commission authorizes the General Manager of the SFPUC and/or City's Director of Property to seek approval from the Board of Supervisors to execute and deliver a quitclaim deed as contemplated by the Sale Agreement to convey the Property to the Park District; and, be it

FURTHER RESOLVED, That this Commission asks the Board of Supervisors to determine, in accordance with Section 23.3 of the Administrative Code, that a competitive bidding process for the conveyance of the Property is impractical and impossible because the Property is landlocked, remote, and, thus, is extremely unlikely to be capable of independent development; and, be it

FURTHER RESOLVED, That this Commission hereby ratifies, approves, and authorizes all actions heretofore taken by any City official in connection with the Sale Agreement; and, be it

FURTHER RESOLVED, That this Commission hereby approves the terms and conditions of the Sale Agreement; and, be it

FURTHER RESOLVED, That, upon approval by City's Board of Supervisors and the Mayor, this Commission authorizes and directs City's Director of Property to execute the Deed, and the SFPUC General Manager to execute the and deliver the Sale Agreement to the Park District; and be it

FURTHER RESOLVED, That this Commission hereby authorizes the City's Director of Property and/or the SFPUC General Manager to enter into any amendments or modifications to the Deed or the Sale Agreement, including without limitation, the exhibits, that City's Director of Property and/or the SFPUC's General Manager determines, in consultation with the City Attorney, are in the best interest of the City; do not materially increase the obligations or liabilities of the City; are necessary or advisable to effectuate the purposes and intent of the Sale Agreement or this Resolution; and are in compliance with all applicable laws, including the City Charter; and be it

FURTHER RESOLVED, That upon approval by City's Board of Supervisors and the Mayor, this Commission authorizes the SFPUC General Manager and/or City's Director of Property to take any and all other steps they, in consultation with the City Attorney, deem necessary and advisable to effectuate the purpose and intent of this Resolution.

I hereby certify that the foregoing resolution was adopted by the Public Utilities Commission at its meeting of October 27, 2020.

Secretary, Public Utilities Commission



## **GENERAL PLAN REFERRAL**

November 19, 2020

Case No.: 2020-009859GPR

Block/Lot No.: N/A – unimproved land in Alameda County

**Project Sponsor:** SF PUC

Applicant: Rosanna Russell - (415) 420-6996

rsrussell@sfwater.org

San Francisco Public Utilities Commission

525 Golden Gate Ave San Francisco, CA 94102

**Staff Contact:** Ben Caldwell - (628) 652-7443

ben.caldwell@sfgov.org

**Recommended By:** 

Rich Hillis, Director of Planning

**Recommendation:** Finding the project, on balance, is **in conformity** with the General Plan

#### **Project Description**

The applicant, San Francisco Public Utilities Commission (SFPUC), proposes to sell a recently-purchased 20-acre parcel of unimproved agricultural land in Alameda County to the East Bay Regional Park District (District). The parcel is a non-contiguous piece of the 767-acre Wool Property in SFPUC's Alameda Creek Watershed, purchased in 2019 as part of the of the SFPUC'S Watershed and Environment Improvement Program (WEIP), a strategy to protect natural areas and open space, prevent development and other activities that may degrade water quality, and enable the SFPUC to protect water quality as well as native terrestrial and wildlife species and their habitats in the watershed.

The 20-acre non-contiguous parcel is surrounded by existing East Bay Regional Park District land. The District wishes to add the parcel to its neighboring parkland to preserve it as open space for the public and enhance its existing natural conditions and historical resources. The SFPUC no longer desires to keep the 20-acre parcel in its real estate portfolio and has agreed to sell the parcel to the District.

#### **Environmental Review**

The proposed real estate transaction would not be defined as a project under CEQA Guidelines Sections 15378 and 15060(c)(2) because it would not result in a direct or indirect physical change in the environment.

#### **General Plan Compliance and Basis for Recommendation**

As described below, the proposed avigation easement to CCSF is consistent with the Eight Priority Policies of Planning Code Section 101.1 and is, on balance, in conformity with the Objectives and Policies of the General Plan.

Note: General Plan Objectives are shown in **BOLD UPPER CASE** font; Policies are in **Bold** font; staff comments are in *italic* font.

#### **ENVIRONMENTAL PROTECTION ELEMENT**

#### **OBJECTIVE 1**

ACHIEVE A PROPER BALANCE AMONG THE CONSERVATION, UTILIZATION, AND DEVELOPMENT OF SAN FRANCISCO'S NATURAL RESOURCES.

#### Policy 1.2

Improve the quality of natural resources.

The proposed project will support improvement of natural resources that impact San Francisco's water quality in the Alameda Creek Watershed in the long-term, while also enhancing and connecting open space for all San Francisco Bay Area residents on East Bay Regional Park District land in Alameda County.

#### **OBJECTIVE 2**

#### IMPLEMENT BROAD AND EFFECTIVE MANAGEMENT OF NATURAL RESOURCES.

#### Policy 2.1

Coordinate regional and local management of natural resources.

The proposed project demonstrates a commendable coordination of regional and local management of natural resources, with SFPUC and the East Bay Regional Parks District collaborating to help preserve land for watershed protection and better connect open space for public use.

#### OBJECTIVE 5

ASSURE A PERMANENT AND ADEQUATE SUPPLY OF FRESH WATER TO MEET THE PRESENT AND FUTURE NEEDS OF SAN FRANCISCO.

Policy 5.2



Exercise controls over development to correspond to the capabilities of the water supply and distribution system.

The project will ensure that undeveloped land in Alameda County important to San Francisco's water quality will be preserved and protected forever as open space.

#### RECREATION AND OPEN SPACE ELEMENT

#### **OBJECTIVE 2**

# INCREASE RECREATION AND OPEN SPACE TO MEET THE LONG-TERM NEEDS OF THE CITY AND BAY REGION

Policy 2.1

Prioritize acquisition of open space in high needs areas.

Policy 2.7

Expand partnerships among open space agencies, transit agencies, private sector and nonprofit institutions to acquire, develop and/or manage existing open spaces.

The SFPUC's purchase of the Wool Property in 2019 supported the City's goal of open space acquisition in an area important to water quality in the Alameda Creek Watershed. The PUC's land sale of a small, non-contiguous piece of the Wool Property to the East Bay Regional Park District for expanded and connected public open space demonstrates the value of regional partnerships and collaborations to both preserve open space for land protection and expand access to open space for the public.

#### **OBJECTIVE 4**

# PROTECT AND ENHANCE THE BIODIVERSITY, HABITAT VALUE, AND ECOLOGICAL INTEGRITY OF OPEN SPACES AND ENCOURAGE SUSTAINABLE PRACTICES IN THE DESIGN AND MANAGEMENT OF OUR OPEN SPACE SYSTEM

Policy 4.1

Preserve, protect and restore local biodiversity.

Policy 4.2

Establish a coordinated management approach for designation and protection of natural areas and watershed lands.

The proposed real estate sale would preserve and protect local biodiversity in the greater regional area. The sale demonstrates that a coordinated management approach for protection of natural areas and watershed lands is effective to ensure both natural resource protection and public open space access.



#### **Planning Code Section 101 Findings**

Planning Code Section 101.1 establishes Eight Priority Policies and requires review of discretionary approvals and permits for consistency with said policies. The Project is found to be consistent with the Eight Priority Policies as set forth in Planning Code Section 101.1 for the following reasons:

- 1. That existing neighborhood-serving retail uses be preserved and enhanced and future opportunities for resident employment in and ownership of such businesses enhanced;
  - The proposed land sale by SFPUC is located within the unincorporated County of Alameda, and would not affect existing neighborhood-serving retail uses in San Francisco.
- 2. That existing housing and neighborhood character be conserved and protected in order to preserve the cultural and economic diversity of our neighborhoods;
  - The proposed land sale by SFPUC is located within the unincorporated County of Alameda, and would not affect existing housing and neighborhood character in San Francisco.
- 3. That the City's supply of affordable housing be preserved and enhanced;
  - The proposed land sale by SFPUC is located within the unincorporated County of Alameda, and would not affect San Francisco's supply of affordable housing.
- 4. That commuter traffic not impede MUNI transit service or overburden our streets or neighborhood parking;
  - The proposed land sale by SFPUC is located within the unincorporated County of Alameda, and would not affect commuter traffic, MUNI transit service or neighborhood parking in San Francisco.
- 5. That a diverse economic base be maintained by protecting our industrial and service sectors from displacement due to commercial office development, and that future opportunities for resident employment and ownership in these sectors be enhanced;
  - The proposed land sale by SFPUC is located within the unincorporated County of Alameda, and would not affect the City's industrial and service sectors, or future employment opportunities for residents.
- 6. That the City achieve the greatest possible preparedness to protect against injury and loss of life in an earthquake;
  - The proposed land sale by SFPUC would not directly affect the City's preparedness against injury and loss of life in an earthquake. By preserving land important for the City's long term water quality, it helps ensure access to fresh water is available to all residents at all times, including in the immediate aftermath or an earthquake or other natural disaster.
- 7. That the landmarks and historic buildings be preserved;



The proposed land sale by SFPUC is located within the unincorporated County of Alameda, and would have no effect on the City's Landmarks and historic buildings.

8. That our parks and open space and their access to sunlight and vistas be protected from development;


The proposed land sale by SFPUC is located within the unincorporated County of Alameda. While it would protect open space from development in unincorporated Alameda County, it would have no effect on San Francisco's parks and open space and their access to sunlight and vistas.

Recommendation: Finding the project, on balance, is in conformity with the General Plan

#### **Attachments:**

Map of the Project Site, with Wool Property and noncontiguous parcel to be sold shown, with East Bay Regional Park land delineated







525 Golden Gate Avenue, 13th Floor San Francisco, CA 94102 T 415.554.3155 F 415.554.3161 TTY 415.554.3488

TO: Angela Calvillo, Clerk of the Board

FROM: John Scarpulla, Policy and Government Affairs

**DATE:** January 13, 2021

SUBJECT: Quitclaim Deed for Transfer of 20-Acre Portion of Former

Wool Ranch in Alameda County, California - \$500,000

Attached please find a proposed Resolution authorizing the Director of Property to execute a Quitclaim Deed for the conveyance of real property by the City and County of San Francisco to the East Bay Regional Park District, commonly known as a portion of the Former Wool Ranch, Assessor's Parcel No. 096-0090-005-11 (20 acres).

The following is a list of accompanying documents:

- BOS Resolution
- SFPUC Resolution No. 20-0217
- Purchase of Sale Agreement
- SF Planning General Plan Referral

Please contact John Scarpulla at (415) 934-5782 or jscarpulla@sfwater.org if you need any additional information on these items.

London N. Breed

Mayor

Sophie Maxwell President

Anson Moran

Vice President

Tim Paulson Commissioner

**Ed Harrington** Commissioner

COMMISSIONE

**Michael Carlin**Acting
General Manager



 From:
 Balenzuela, Justin

 To:
 BOS Legislation, (BOS)

 Cc:
 Scarpulla, John (PUC)

Subject: SFPUC - [Quitclaim Deed for Transfer of 20-Acre Portion of Former Wool Ranch in Alameda County, California -

\$500,000]

**Date:** Wednesday, January 13, 2021 10:43:58 AM

Attachments: 3. Sale Agreement.pdf

4. Planning Department General Plan Referral.pdf

5. Cover Letter.doc

1. BOS Resolution Wool Ranch.docx

2. SFPUC Resolution.pdf

#### Hi BOS Legislative Team,

Attached please find a proposed legislation for the "Resolution authorizing the Director of Property to execute a Quitclaim Deed for the conveyance of real property by the City and County of San Francisco to the East Bay Regional Park District, commonly known as a portion of the Former Wool Ranch."

The electronic attachments are listed below:

- 1. Board of Supervisors Resolution
- 2. SFPUC Resolution
- 3. Sale Agreement
- 4. Planning Department's General Plan Referral
- 5. Cover Letter

Staff Contact: [John Scarpulla, Policy & Government Affairs Local Manager] [415-509-3070]

Thank you,

#### Justin Balenzuela

Policy & Government Affairs
San Francisco Public Utilities Commission
JBalenzuela@sfwater.org | 628.800.4355



Services of the San Francisco Public Utilities Commission

# Transfer of Former Wool Ranch Real Property

February 24, 2021

San Francisco Public Utilities Commission Real Estate Services

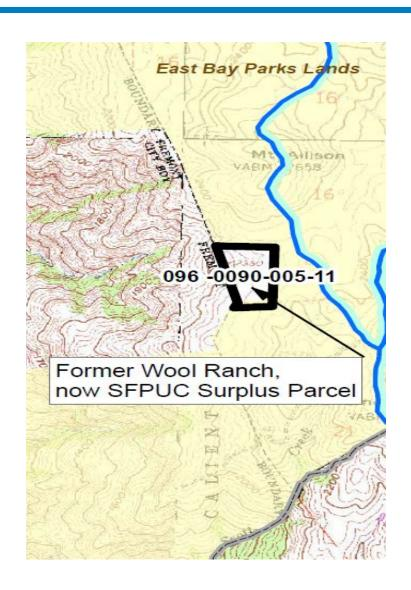


# **Conveyance of 20-Acre Parcel**

- The City and County of San Francisco (City) through it's Public Utilities Commission owns 20 acres of underutilized unimproved agricultural property in Alameda County (Property).
- The City acquired the Property as part of the SFPUC's acquisition of the former 786.63-acre Wool Ranch (Former Wool Ranch) for watershed purposes.
- The Former Wool Ranch owners would not sell the ranch unless the City also acquired the 20-acre Property.
- There is no utility purpose for the Property, therefore the City has no use for the Property.
- The SFPUC executed a statement of underutilization for the Property dated January 13, 2020.



# **Location of Property to be Conveyed**





# **Appraisal**

- The Property is unimproved, except for a water well and fencing, and is not considered primary watershed
- City hired MAI appraiser, Mateo Advisors, LLC, which appraised the fair market value of the Property at \$500,000 as of March 25, 2020.
- The City's Director of Property approved the appraisal on September 24, 2020.



## **East Bay Regional Park District**

The East Bay Regional Park District.

- owns parkland adjacent to the Property;
- desires to purchase the Property to integrate into its neighboring parkland; and
- agreed to purchase the Property for \$500,000.

### **Administrative Code Section 23.3**

Per Section 23.3 of the Administrative Code, the City may convey the Property to the EBRPD without a competitive process if the BOS determines a competitive process is impractical, impossible, or is otherwise not in the public interest, such as when a property is not capable of independent development.



## SFPUC Resolution No. 20-0217

The SFPUC Commission has determined that a competitive bidding process would be impractical and unnecessary because:

- The Property is landlocked (surrounded by EBRPD parkland), remote, and extremely unlikely to be capable of independent development.
- If acquired, the EBRPD desires to use the Property in the public's best interest for parkland or grazing.
  - Nearby City land is watershed and the City would benefit from this use as parkland or grazing,
- The EBRPD appears to be the only potential purchaser due to its adjacent parkland ownership and is willing to pay full appraised value