OWNER'S STATEMENT
WE HEREBY CERTIFY THAT WE ARE THE ONLY PARTIES HAVING ANY RECORD TITLE INTEREST IN THE LANDS SUBDIVIDED AND SHOWN ENCLOSED WITHIN THE BOUNDARY LINES UPON THIS MAP AND DO HEREBY CONSENT TO THE PREPARATION AND RECORDATION OF THIS FINAL MAP ENTITLED "FINAL MAP 10134".
CITY AND COUNTY OF SAN FRANCISCO, A MUNICIPAL CORPORATION, ACTING BY AND THROUGH THE SAN FRANCISCO PORT COMMISSION
BY: Anhund I Penniel
NAME: Andrico Q. PENICK
TITLE: DIRECTOR of Property
OWNER'S ACKNOWLEDGMENT
A NOTARY PUBLIC OR OTHER OFFICER COMPLETING THIS CERTIFICATE VERIFIES ONLY THE IDENTITY OF THE INDIVIDUAL WHO SIGNED THE DOCUMENT TO WHICH THIS CERTIFICATE IS ATTACHED AND NOT THE TRUTHFULNESS, ACCURACY OR VALIDITY OF THAT DOCUMENT.
STATE OF CALIFORNIA }
COUNTY OF San Francisco
ON December 11 , 2020 BEFORE ME Rache I Gosieng fine motory public PERSONALLY
APPEARED Andrico a. Penick
WHO PROVED TO ME ON THE BASIS OF SATISFACTORY EVIDENCE TO BE THE PERSON(S) WHOSE NAME(S) IS/ARE SUBSCRIBED TO THE WITHIN INSTRUMENT AN ACKNOWLEDGED TO ME THAT HE/SHE/THEY EXECUTED THE SAME IN HIS/HER/THEIR ALITHORIZED CAPACITY(IES) AND THAT BY HIS/HER/THEIR

E THE UMENT AND HIS/HER/THEIR AUTHORIZED CAPACITY(IES), AND THAT BY HIS/HER/THEIR SIGNATURE(S) ON THE INSTRUMENT THE PERSON(S), OR THE ENTITY UPON BEHALF OF WHICH THE PERSON(S) ACTED, EXECUTED THE INSTRUMENT.

I CERTIFY UNDER PENALTY OF PERJURY UNDER THE LAWS OF THE STATE OF CALIFORNIA THAT THE FOREGOING PARAGRAPH IS TRUE AND CORRECT.

SIGNATURE:	NAGNU	F 6/08	16441	240	
NOTARY PUBLIC	C, STATE OF	CA COMMI	ISSION NO.:	2252	252
MY COMMISSION	LEVDIDEC	Anan	ct 5.	202	9

CLERK'S STATEMENT

CLERK OF THE BOARD OF SUPERVISORS

CITY AND COUNTY OF SAN FRANCISCO

STATE OF CALIFORNIA

I, ANGELA CALVILLO, CLERK OF THE BOARD COUNTY OF SAN FRANCISCO, STATE OF CALBOARD OF SUPERVISORS BY ITS MOTION NO.	FORNIA, HEREBY STATE THAT SAID
ENTITLED, "FINAL MAP 10134".	, 20, APPROVED THIS MA
IN TESTIMONY WHEREOF, I HAVE HEREUNTO SEAL OF THIS OFFICE TO BE AFFIXED.	SUBSCRIBED MY HAND AND CAUSED T

DATE: _

SURVEYOR'S STATEMENT

BY: __


THIS MAP WAS PREPARED BY ME OR UNDER MY DIRECTION AND IS BASED UPON A FIELD SURVEY IN CONFORMANCE WITH THE REQUIREMENTS OF THE SUBDIVISION MAP ACT AND LOCAL ORDINANCE AT THE REQUEST OF BRIDGE HOUSING IN OCTOBER 2018. I HEREBY STATE THAT ALL MONUMENTS ARE OF THE CHARACTER AND OCCUPY THE POSITIONS INDICATED OR THAT THEY WILL BE SET IN THOSE POSITIONS BEFORE DECEMBER 2021, AND THAT THE MONUMENTS ARE, OR WILL BE, SUFFICIENT TO ENABLE THE SURVEY TO BE RETRACED, AND THAT THIS FINAL MAP SUBSTANTIALLY CONFORMS TO THE CONDITIONALLY APPROVED TENTATIVE MAP

CIII	8/4/2020	SSIONAL LAND S
ACQUELINE LUIK, P.L.S. 8934	DATE	A LS 8934
		OF CALLED

CITY AND COUNTY SURVEYOR'S STATEMENT

I HEREBY STATE THAT I HAVE EXAMINED THIS MAP; THAT THE SUBDIVISION AS SHOWN IS SUBSTANTIALLY THE SAME AS IT APPEARED ON THE TENTATIVE MAP, AND ANY APPROVED ALTERATIONS THEREOF; THAT ALL PROVISIONS OF THE CALIFORNIA SUBDIVISION MAP ACT AND ANY LOCAL ORDINANCES APPLICABLE AT THE TIME OF APPROVAL OF THE TENTATIVE MAP HAVE BEEN COMPLIED WITH; AND THAT I AM SATISFIED THIS MAP IS TECHNICALLY CORRECT.

JAMES M. RYAN, ACTING, BRUCE R STORRS, CITY AND COUNTY SURVEYOR CITY AND COUNTY OF SAN FRANCISCO



TAX STATEMENT

I, ANGELA CALVILLO, CLERK OF THE BOARD OF SUPERVISORS OF THE CITY AND COUNTY OF SAN FRANCISCO, STATE OF CALIFORNIA, DO HEREBY STATE THAT THE SUBDIVIDER HAS FILED A STATEMENT FROM THE TREASURER AND TAX COLLECTOR OF THE CITY AND COUNTY OF SAN FRANCISCO, SHOWING THAT ACCORDING TO THE RECORDS OF HIS OR HER OFFICE THERE ARE NO LIENS AGAINST THIS SUBDIVISION OR ANY PART THEREOF FOR UNPAID STATE, COUNTY, MUNICIPAL OR LOCAL TAXES, OR SPECIAL ASSESSMENTS COLLECTED AS TAXES.

DATED	THIS	DAY	OF,	20
DAILU	11119.	DAI	01	20

CLERK OF THE BOARD OF SUPERVISORS CITY AND COUNTY OF SAN FRANCISCO STATE OF CALIFORNIA

BOARD OF SUPERVISOR'S APPROVAL

ON				, 2	0	, THE	
BOARD OF	SUPERVISOR	RS OF THE	CITY AN	D COUNT	Y OF S	AN	
FRANCISCO	, STATE OF	CALIFORNI	A APPRO	VED AND	PASSE	D MOTION	NO.
			A 000V	OF WHICH	11 10 0	N FUE IN	THE

					, A COPY OF WHICH IS ON FILE IN	THE
OFFICE	OF	THE	BOARD	OF	SUPERVISORS IN FILE NO.	

APPROVALS THIS MAP IS APPROVED THIS	DAY OF		
March , 20 21	, BY ORD	ER NO.	
204474			
ALARIC DEGRAFINRIED ACTING DIRECTOR OF PUBLIC WORKS CITY AND COUNTY OF SAN FRANCISCO STATE OF CALIFORNIA	DATE: _	March	31, 2021
APPROVED AS TO FORM			

DENNIS J. MERKERA, CITT ATTORNET

DEPUTY CITY ATTORNEY CITY AND COUNTY OF SAN FRANCISCO

RECORDER'S STATEMENT

JAMES M. RYAN

No. 8630

FILED THIS	DAY OF
20, AT	M. IN BOOK
OF FINAL MAPS, AT PAGE _ OF THE CITY AND COUNTY	OF SAN FRANCISCO.
SIGNED:	

COUNTY RECORDER CITY AND COUNTY OF SAN FRANCISCO STATE OF CALIFORNIA

FINAL MAP 10134

BEING A 7 LOT VERTICAL SUBDIVISION (125 APARTMENT UNITS), BEING A SUBDIVISION OF THAT CERTAIN REAL PROPERTY DESCRIBED IN THAT CERTAIN DOCUMENT ENTITLED "AGREEMENT RELATING TO THE TRANSFER OF THE PORT OF SAN FRANCISCO FROM THE STATE OF CALIFORNIA TO THE CITY AND COUNTY OF SAN FRANCISCO", RECORDED JANUARY 30, 1969 IN REEL B308, IMAGE 686, OFFICIAL RECORDS OF THE CITY AND COUNTY OF SAN FRANCISCO, BEING A PORTION OF 50 VARA BLOCK "J"

> CITY AND COUNTY OF SAN FRANCISCO CALIFORNIA LUK AND ASSOCIATES 738 ALFRED NOBEL DRIVE HERCULES, CALIFORNIA 94547

> > JUNE 2020 SHEET 1 OF 6 SHEETS

APN 0140-007 88 BROADWAY

FINAL MAP GENERAL NOTES

- 1. TERMS AND PROVISIONS AS CONTAINED IN AN INSTRUMENT ENTITLED "AGREEMENT RELATING TO TRANSFER OF THE PORT OF SAN FRANCISCO TO THE CITY AND COUNTY OF SAN FRANCISCO", EXECUTED BY THE STATE OF CALIFORNIA AND THE CITY AND COUNTY OF SAN FRANCISCO, RECORDED JANUARY 30, 1969 IN REEL B308 OF OFFICIAL RECORDS, IMAGE 686, WHICH DESCRIBE THE TRANSFER OF PROPERTY FROM THE PORT OF SAN FRANCISCO TO THE CITY AND COUNTY OF SAN FRANCISCO, INCLUDING TIMING, TRANSFER OF FUNDS, LIMITATIONS OF PROPERTY TRANSFERRED, CONDITIONS AND REQUIREMENTS OF TRANSFER, AND USE OF PROPERTY. THE SUBDIVISION SHOWN HEREON IS SUBJECT TO THE TERMS AND CONDITIONS OF SAID RECORDED DOCUMENT.
- 2. NOTICE OF SPECIAL RESTRICTIONS UNDER THE CITY PLANNING CODE OF THE CITY AND COUNTY OF SAN FRANCISCO, UPON THE TERMS AND CONDITIONS CONTAINED THEREIN, RECORDED MAY 31, 2019, INSTRUMENT NO. 2019—K776858, OF OFFICIAL RECORDS. THE RESTRICTIONS CONSIST OF CONDITIONS ATTACHED TO THE AFFORDABLE HOUSING PROJECT AUTHORIZATION NO. 2016—007850PRJ AND BUILDING PERMIT APPLICATION NOS. 2017.1115.4095 & 2017.1115.4101 AUTHORIZED BY THE PLANNING DIRECTOR OF THE CITY AND COUNTY OF SAN FRANCISCO ON MAY 3, 2018 FOR NEW CONSTRUCTION OF A SIX—STORY BUILDING AT 88 BROADWAY. THE SUBDIVISION SHOWN HEREON IS SUBJECT TO THE TERMS AND CONDITIONS OF SAID RECORDED DOCUMENT.
- 3. AN UNRECORDED LEASE UPON THE TERMS, COVENANTS, AND CONDITIONS CONTAINED OR REFERRED TO THEREIN, LESSOR BEING THE CITY AND COUNTY OF SAN FRANCISCO, A MUNICIPAL CORPORATION, ACTING BY AND THROUGH THE SAN FRANCISCO PORT COMMISSION, LESSEE BEING 88 BROADWAY FAMILY LP, A CALIFORNIA LIMITED PARTNERSHIP, AS DISCLOSED BY THE MEMORANDUM OF GROUND LEASE, RECORDED MARCH 29, 2019, INSTRUMENT NO. 2019—K748756, OF OFFICIAL RECORDS. THE INITIAL TERM OF THE GROUND LEASE IS 57 YEARS, WHICH MAY BE EXTENDED FOR 18 YEARS SUBJECT TO THE PROVISIONS OF THE GROUND LEASE. THE SUBDIVISION SHOWN HEREON IS SUBJECT TO THE TERMS AND CONDITIONS OF SAID RECORDED DOCUMENT.
- 4. THIS SUBDIVISION OF LAND CONTAINS A VERTICAL SUBDIVISION OF AIRSPACE, VERTICAL SUBDIVISIONS OFTEN NECESSITATE RECIPROCAL EASEMENT AGREEMENTS SUCH AS BUT NOT LIMITED TO ACCESS, MAINTENANCE, UTILITIES, SUPPORT, ENCROACHMENTS, EMERGENCY INGRESS AND EGRESS, PERMITTED USES, NO BUILD ZONES, ENVIRONMENTAL HAZARDS, ETC. SOME OF THESE REQUIREMENTS MAY HAVE A PUBLIC NATURE TO WHICH THE CITY AND COUNTY OF SAN FRANCISCO IS OR SHOULD BE A BENEFICIARY. THESE ARE OFTEN NOT OF A NATURE TO BE DISCLOSED GRAPHICALLY ON A SURVEY MAP. USERS OF THIS MAP ARE THEREFORE ADVISED TO CONSULT THEIR TITLE COMPANY AND LEGAL COUNSEL TO DETERMINE WHETHER ADEQUATE PROVISIONS EXIST AND ARE SUFFICIENT AND ENFORCEABLE.

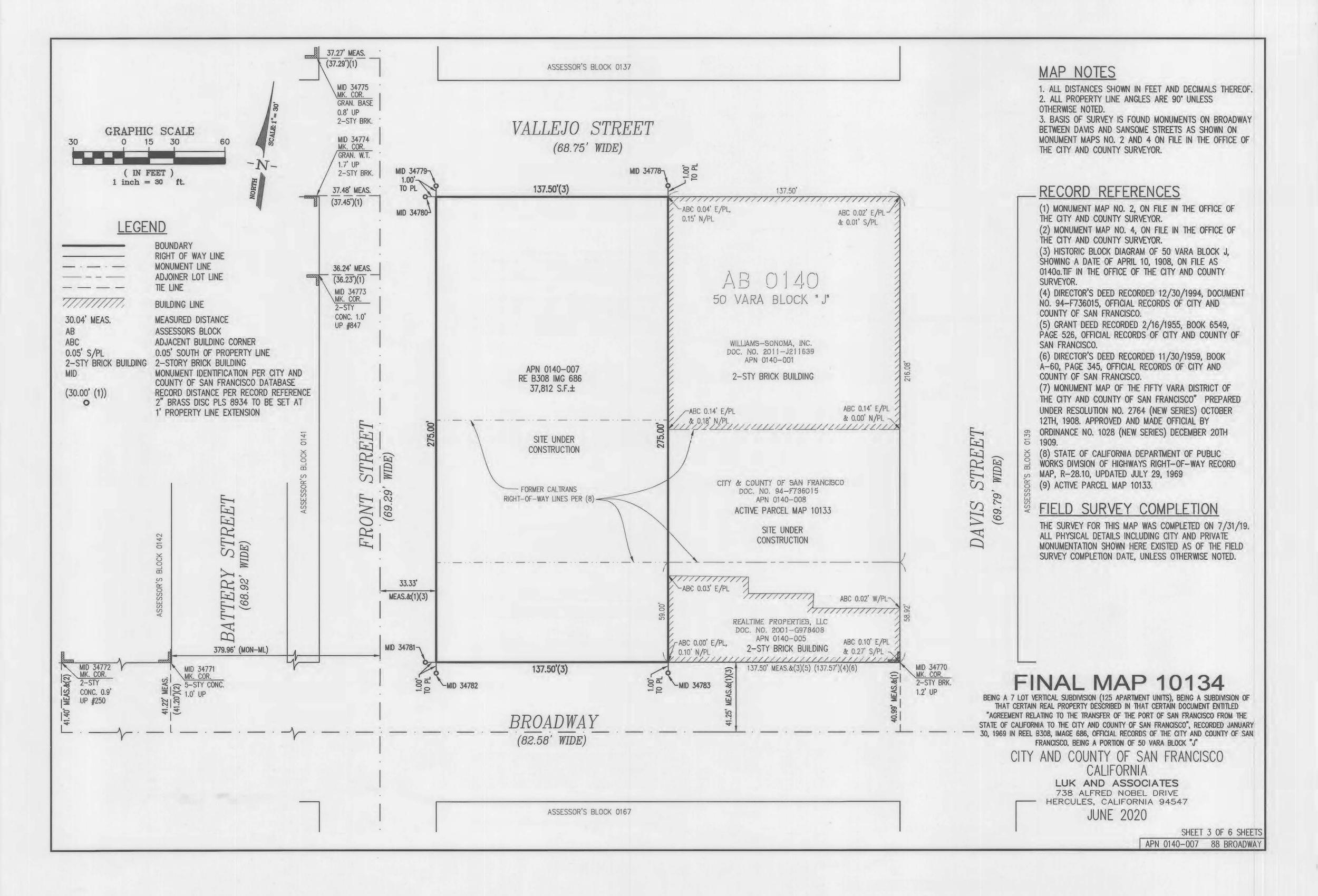
FINAL MAP 10134

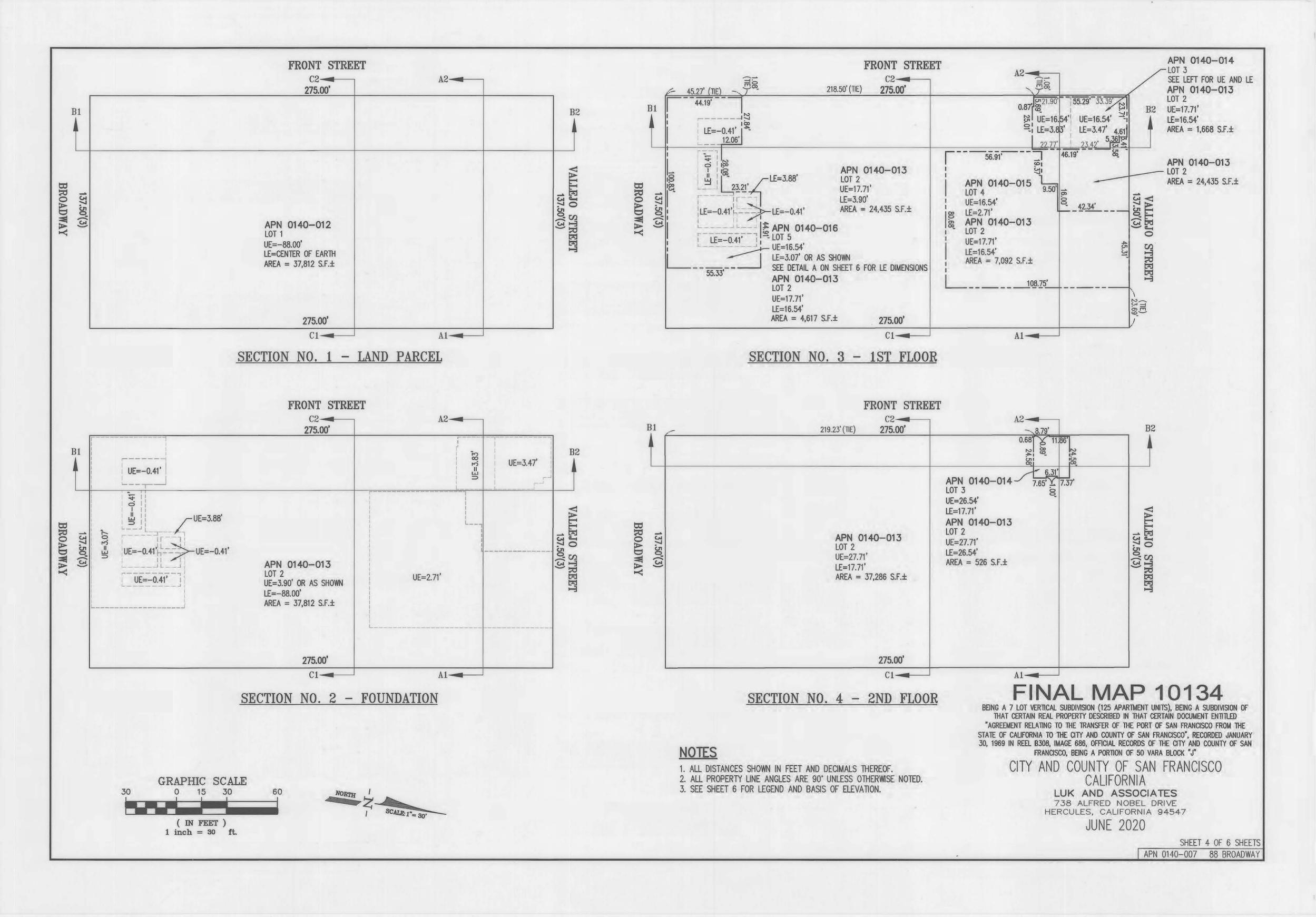
BEING A 7 LOT VERTICAL SUBDIVISION (125 APARTMENT UNITS), BEING A SUBDIVISION OF THAT CERTAIN REAL PROPERTY DESCRIBED IN THAT CERTAIN DOCUMENT ENTITLED "AGREEMENT RELATING TO THE TRANSFER OF THE PORT OF SAN FRANCISCO FROM THE STATE OF CALIFORNIA TO THE CITY AND COUNTY OF SAN FRANCISCO", RECORDED JANUARY 30, 1969 IN REEL B308, IMAGE 686, OFFICIAL RECORDS OF THE CITY AND COUNTY OF SAN FRANCISCO, BEING A PORTION OF 50 VARA BLOCK "J"

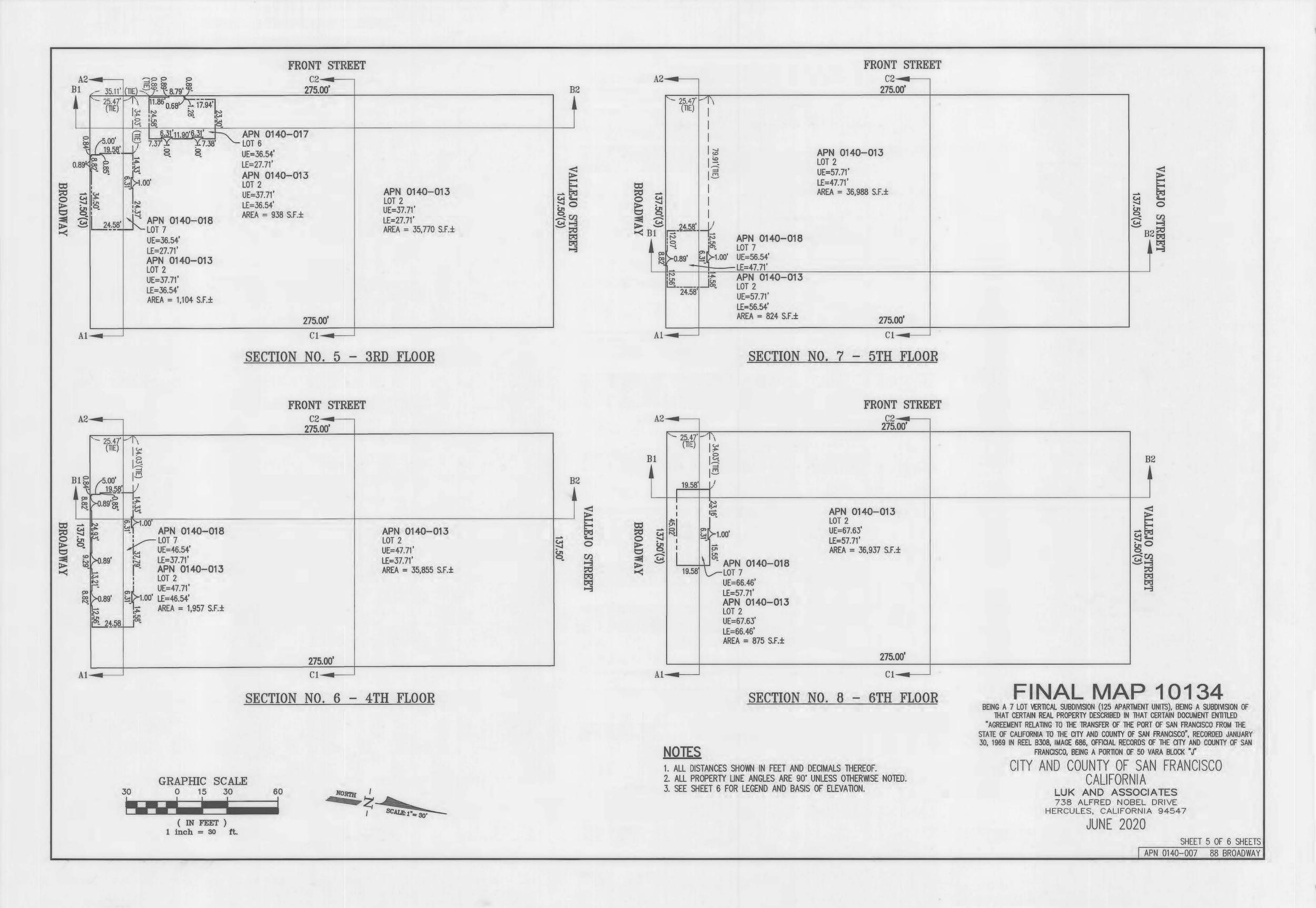
CITY AND COUNTY OF SAN FRANCISCO
CALIFORNIA
LUK AND ASSOCIATES
738 ALFRED NOBEL DRIVE
HERCULES, CALIFORNIA 94547
JUNE 2020

SHEET 2 OF 6 SHEETS

APN 0140-007 88 BROADWAY







FRONT STREET C2-A2-275.00 B1 **B2** VALLEJO STREET 137.50'(3) BROADWAY 137.50'(3) APN 0140-013 LOT 2 $AREA = 37,812 S.F.\pm$ UE=INFINITY LE=67.63' 275.00 C1-A1

LEGEND

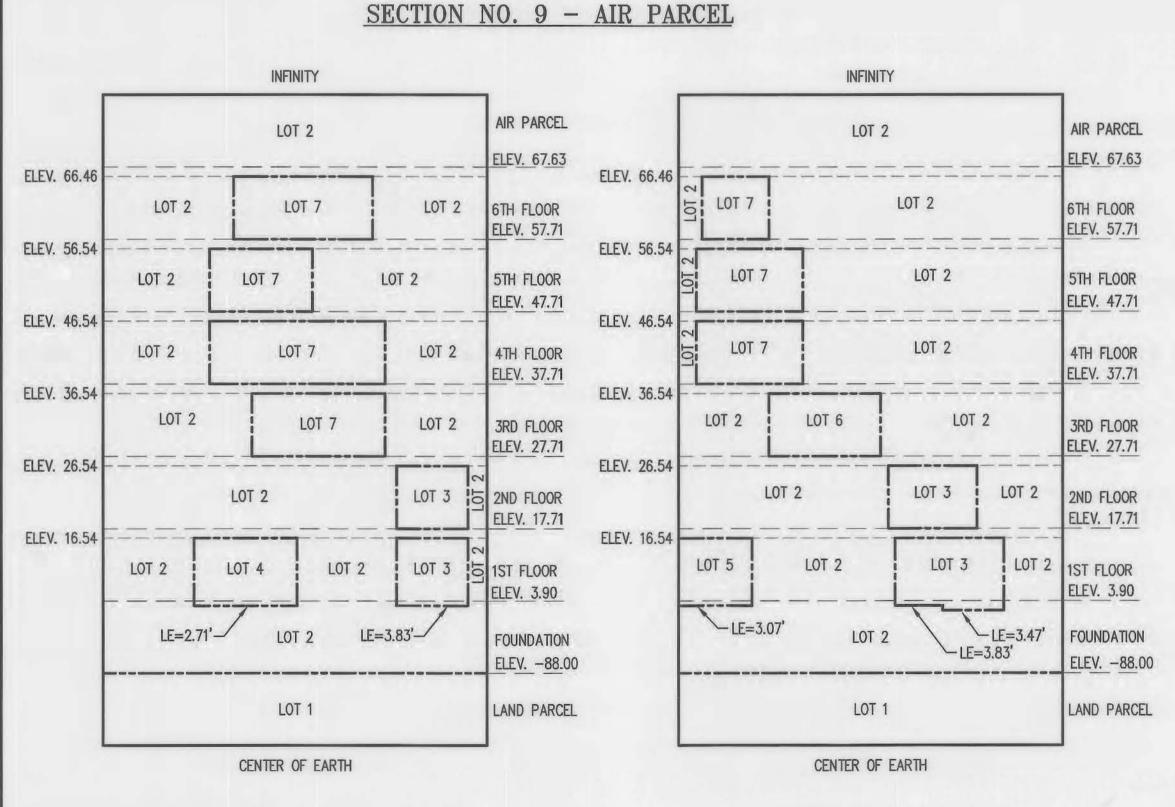
SYMBOLS	DESCRIPTION			
	 BOUNDARY - SUBJECT PROPERTY AIRSPACE BOUNDARY 			
STATE OF THE STATE				
ELEV	ELEVATION			
S.F.±	SQUARE FEET, MORE OR LESS			
UE	UPPER ELEVATION			
LE	LOWER ELEVATION			


BASIS OF ELEVATION

BENCHMARK AS SHOWN ON CITY OF SAN FRANCISCO BENCHMARK BOX 1, BOOK 490 AT PAGE 22, BEING LETTER "O" IN OPEN TOP HPFS HYDRANT, AT THE NORTHWEST RETURN OF BROADWAY AND FRONT STREET. ELEVATION = 6.091 FEET, OLD CITY OF SAN FRANCISCO DATUM.

NOTES

- 1. ALL DISTANCES SHOWN IN FEET AND DECIMALS THEREOF.
- 2. ALL PROPERTY LINE ANGLES ARE 90' UNLESS OTHERWISE NOTED.

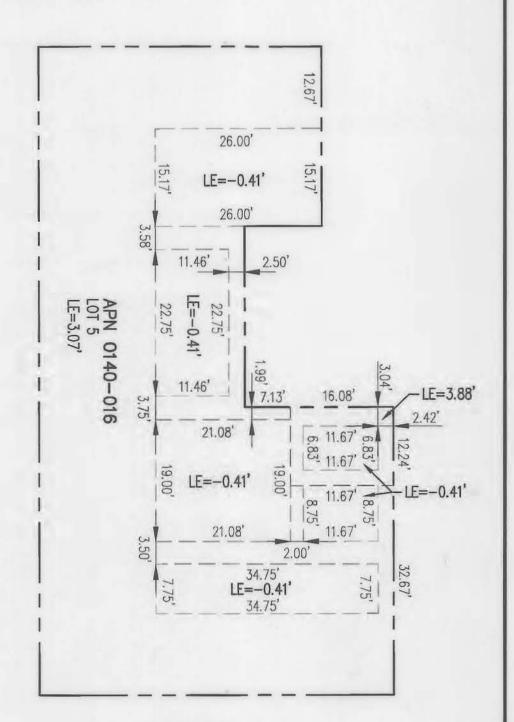




SECTION C1-C2

CENTER OF EARTH

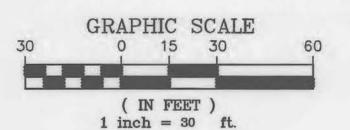
NOT TO SCALE



DETAIL A

SCALE 1" = 15'





FINAL MAP 10134

BEING A 7 LOT VERTICAL SUBDIVISION (125 APARTMENT UNITS), BEING A SUBDIVISION OF THAT CERTAIN REAL PROPERTY DESCRIBED IN THAT CERTAIN DOCUMENT ENTITLED "AGREEMENT RELATING TO THE TRANSFER OF THE PORT OF SAN FRANCISCO FROM THE STATE OF CALIFORNIA TO THE CITY AND COUNTY OF SAN FRANCISCO", RECORDED JANUARY 30, 1969 IN REEL B308, IMAGE 686, OFFICIAL RECORDS OF THE CITY AND COUNTY OF SAN FRANCISCO, BEING A PORTION OF 50 VARA BLOCK "J"

CITY AND COUNTY OF SAN FRANCISCO CALIFORNIA LUK AND ASSOCIATES

LUK AND ASSOCIATES
738 ALFRED NOBEL DRIVE
HERCULES, CALIFORNIA 94547
JUNE 2020

SHEET 6 OF 6 SHEETS
APN 0140-007 88 BROADWAY

SECTION A1-A2

NOT TO SCALE

SECTION B1-B2

NOT TO SCALE