File No.	210378	Committee Item No.	
		Board Item No.	36

COMMITTEE/BOARD OF SUPERVISORS

AGENDA PACKET CONTENTS LIST

Committee: Board of Supervisors Meeting			April 20, 2021
	Motion Resolution Ordinance Legislative Digest Budget and Legislative Analys Youth Commission Report Introduction Form Department/Agency Cover Lett MOU Grant Information Form Grant Budget Subcontract Budget Contract/Agreement Award Letter Application Public Correspondence		
OTHER			
	Public Works Order No. 204556 Tentative Map Decision 8/5/20 Planning Department CEQA De Tax Certificates - 3/12/21 Final Maps		ion 1/30/18
Prepared by	: <u>Jocelyn Wong</u>	Date:	April 16, 2021

1	[Final Map No. 10674 - 2150-2166 Hayes Street]
2	
3	Motion approving Final Map No. 10674, comprised of lots 1, 2 and 3, each a three
4	residential unit condominium project, located at 2150-2166 Hayes Street, being a
5	subdivision of Assessor's Parcel Block No. 1193, Lot Nos. 111, 112, and 123; and
6	adopting findings pursuant to the General Plan, and the eight priority policies of
7	Planning Code, Section 101.1.
8	
9	MOVED, That the certain map entitled "Final Map No. 10674", comprised of lots 1, 2,
10	and 3, each a three residential unit condominium project, located at 2150-2166 Hayes Street,
11	being a subdivision of Assessor's Parcel Block No. 1193, Lot Nos. 111, 112, and 123,
12	comprising four sheets, approved March 26, 2021, by Department of Public Works Order No.
13	204556 is hereby approved and said map is adopted as an Official Final Map No. 10674; and,
14	be it
15	FURTHER MOVED, That the San Francisco Board of Supervisors adopts as its own
16	and incorporates by reference herein as though fully set forth the findings made by the
17	Planning Department, by its letter dated August 5, 2020, that the proposed subdivision is
18	consistent with the General Plan, and the eight priority policies of Planning Code, Section
19	101.1; and, be it
20	FURTHER MOVED, That the San Francisco Board of Supervisors hereby authorizes
21	the Director of the Department of Public Works to enter all necessary recording information on
22	the Final Map and authorizes the Clerk of the Board of Supervisors to execute the Clerk's
23	Statement as set forth herein; and, be it
24	
25	

DESCRIPTION APPROVED:

kn M. Kym

James M. Ryan, PLS

Acting City and County Surveyor

RECOMMENDED:

Alaric Degrafinried

Acting Director of Public Works



San Francisco Public Works General – Director's Office 49 South Van Ness Ave., Suite 1600 San Francisco, CA 94103 (628) 271-3160 www.SFPublicWorks.org

Public Works Order No: 204556

CITY AND COUNTY OF SAN FRANCISCO SAN FRANCISCO PUBLIC WORKS

APPROVING FINAL MAP NO. 10674, 2150-2166 HAYES STREET, A 3 UNIT RESIDENTIAL CONDOMINIUM PROJECT IN EACH OF LOTS 1, 2, AND 3, BEING A SUBDIVISION OF LOTS 111, 112 AND 123 IN ASSESSORS BLOCK NO. 1193 (OR ASSESSORS PARCEL NUMBERS 1193-111, 1193-112, AND 1193-123. [SEE MAP]

A 9 UNIT RESIDENTIAL CONDOMINIUM PROJECT

The City Planning Department in its letter dated AUGUST 5, 2020 stated that the subdivision is consistent with the General Plan and the Priority Policies of City Planning Code Section 101.1.

The Director of Public Works, the Advisory Agency, acting in concurrence with other City agencies, has determined that said Final Map complies with all subdivision requirements related thereto. Pursuant to the California Subdivision Map Act and the San Francisco Subdivision Code, the Director recommends that the Board of Supervisors approve the aforementioned Final Map.

Transmitted herewith are the following:

- 1. One (1) paper copy of the Motion approving said map one (1) copy in electronic format.
- 2. One (1) mylar signature sheet and one (1) paper set of the "Final Map No. 10674", comprising 4 sheets.
- 3. One (1) copy of the Tax Certificate from the Office of the Treasurer and Tax Collector certifying that there are no liens against the property for taxes or special assessments collected as taxes.
- 4. One (1) copy of the letter dated AUGUST 5, 2020, from the City Planning Department stating the subdivision is consistent with the General Plan and the Priority Policies set forth in City Planning Code Section 101.1.

It is recommended that the Board of	Supervisors adopt this legislation.
-------------------------------------	-------------------------------------

RECOMMENDED: APPROVED:

Ryan, James

Ryan, James 368042466DEB4E8...

Acting City and County Surveyor

Degrafinried, Al&W@336C84404A5...
Acting Director of Public Works

DocuSigned by:



TENTATIVE MAP DECISION

Date: July 29, 2020

Department of City Planning 1650 Mission Street, Suite 400 San Francisco, CA 94103

Project Type	New Condominiums over 3 lots a total of 9 new Condominium units		
Address#	StreetName	Block	Lot
2150 - 2166	HAYES ST	1193	110
2150 - 2166	HAYES ST	1193	111
2150 - 2166	HAYES ST	1193	112

Attention: Mr. Corey Teague.

Please review* and respond to this referral within 30 days in accordance with the Subdivision Map Act.

Sincerely,

(*In the course of review by City agencies, any discovered items of concern should be brought to the attention of Public Works for consideration.)

Adrian VerHagen Digitally signed by Adrian VerHagen Date: 2020.07.29 13:15:25 -07'00'

for, Bruce R. Storrs, P.L	.S.
City and County Survey	or
	e Planning Department and does comply with applicable Map is consistent with the General Plan and the Priority Policies gs. The subject referral is exempt from California
Environmental Quality Act (CEQA) environmental review a	
categorically exempt Class 32, CEQA Determination Dat	e Jan. 30, 2018, based on the attached checklist.
provisions of the Planning Code subject to the attached cond	e Planning Department and does not comply with applicable
PLANNING DEPAR TMENT	
Signed Laura Ajello Digitally signed by Laura Ajello Date: 2020.08.05 11:49:03-07:00	Date August 5, 2020
Planner's Name Laura Ajello	
for, Corey Teague, Zoning Administrator	

CEQA Categorical Exemption Determination

PROPERTY INFORMATION/PROJECT DESCRIPTION

Project Address 2150A-2166 Hayes Street Case No.		Block/Lot(s) 1193048	
		2015-011253ENV	
Addition/ Alteration	Demolition (requires HRE for Category B Building)	New Construction	
Project description for	r Planning Department approval.	•	
The project site is located on the north side of Hayes Street between Shrader and Cole streets in the Haight Ashbury neighborhood. The project site is occupied by two (2) approximately 33-foot-tall, three-story, medical office buildings (constructed in 1957) that total 17,850 square feet in size. The project site also includes approximately 15 parking spaces located in a surface parking lot at the rear of the lot accessed from an existing easement. The proposed project would involve the demolition of the two buildings, removal of the surface parking lot, and construction of three (3) 40-foot-tall, four-story residential buildings containing three residential units in each building, for a total of nine units. The total square footage of the three buildings would be 24,720 square feet in size (each building would range from 8,100 to 8,360 square feet). At the ground floor, the project would include a total of nine vehicle parking spaces (three in each building). The project proposes three new curb cuts on Hayes Street. The project would require excavation of up to approximately three feet below ground surface, resulting in approximately 740 cubic yards of soil removal.			

STEP 1. EXEMPTION CLASS

STEP 1: EXEMPTION CLASS			
*Note	*Note: If neither class applies, an <i>Environmental Evaluation Application</i> is required.*		
	Class 1 - Existing Facilities. Interior and exterior alterations; additions under 10,000 sq. ft.		
	Class 3 - New Construction. Up to three new single-family residences or six dwelling units in one building; commercial/office structures; utility extensions; change of use under 10,000 sq. ft. if principally permitted or with a CU.		
	Class 32 - In-Fill Development. New Construction of seven or more units or additions greater than 10,000 sq. ft. and meets the conditions described below: (a) The project is consistent with the applicable general plan designation and all applicable general plan policies as well as with applicable zoning designation and regulations. (b) The proposed development occurs within city limits on a project site of no more than 5 acres substantially surrounded by urban uses. (c) The project site has no value as habitat for endangered rare or threatened species. (d) Approval of the project would not result in any significant effects relating to traffic, noise, air quality, or water quality. (e) The site can be adequately served by all required utilities and public services.		
	Class		

STEP 2: CEQA IMPACTS

TO BE COMPLETED BY PROJECT PLANNER

If any box is checked below, an Environmental Evaluation Application is required.			
	Air Quality: Would the project add new sensitive receptors (specifically, schools, day care facilities, hospitals, residential dwellings, and senior-care facilities within an Air Pollution Exposure Zone? Does the project have the potential to emit substantial pollutant concentrations (e.g., backup diesel generators, heavy industry, diesel trucks, etc.)? (refer to EP _ArcMap > CEQA Catex Determination Layers > Air Pollution Exposure Zone)		
	Hazardous Materials: If the project site is located on the Maher map or is suspected of containing hazardous materials (based on a previous use such as gas station, auto repair, dry cleaners, or heavy manufacturing, or a site with underground storage tanks): Would the project involve 50 cubic yards or more of soil disturbance - or a change of use from industrial to residential? If yes, this box must be checked and the project applicant must submit an Environmental Application with a Phase I Environmental Site Assessment. Exceptions: do not check box if the applicant presents documentation of enrollment in the San Francisco Department of Public Health (DPH) Maher program, a DPH waiver from the Maher program, or other documentation from Environmental Planning staff that hazardous material effects would be less than significant (refer to EP_ArcMap > Maher layer).		
	Transportation: Does the project create six (6) or more net new parking spaces or residential units? Does the project have the potential to adversely affect transit, pedestrian and/or bicycle safety (hazards) or the adequacy of nearby transit, pedestrian and/or bicycle facilities?		
	Archeological Resources: Would the project result in soil disturbance/modification greater than two (2) feet below grade in an archeological sensitive area or eight (8) feet in a non-archeological sensitive area? (refer to EP_ArcMap > CEQA Catex Determination Layers > Archeological Sensitive Area)		
	Subdivision/Lot Line Adjustment: Does the project site involve a subdivision or lot line adjustment on a lot with a slope average of 20% or more? (refer to EP_ArcMap > CEQA Catex Determination Layers > Topography)		
	Slope = or > 20%: Does the project involve any of the following: (1) square footage expansion greater than 1,000 sq. ft. outside of the existing building footprint, (2) excavation of 50 cubic yards or more of soil, (3) new construction? (refer to EP_ArcMap > CEQA Catex Determination Layers > Topography) If box is checked, a geotechnical report is required.		
	Seismic: Landslide Zone: Does the project involve any of the following: (1) square footage expansion greater than 1,000 sq. ft. outside of the existing building footprint, (2) excavation of 50 cubic yards or more of soil, (3) new construction? (refer to EP_ArcMap > CEQA Catex Determination Layers > Seismic Hazard Zones) If box is checked, a geotechnical report is required.		
	Seismic: Liquefaction Zone: Does the project involve any of the following: (1) square footage expansion greater than 1,000 sq. ft. outside of the existing building footprint, (2) excavation of 50 cubic yards or more of soil, (3) new construction? (refer to EP_ArcMap > CEQA Catex Determination Layers > Seismic Hazard Zones) If box is checked, a geotechnical report will likely be required.		
If no boxes are checked above, GO TO STEP 3. If one or more boxes are checked above, an Environmental Evaluation Application is required, unless reviewed by an Environmental Planner.			
Comments and Planner Signature (optional): Don Lewis			
area; cond The p the tr the p	The project site is not located within an air pollutant exposure zone. The project site is not located in a Maher area; additionally, the phase I environmental site assessment did not report any recognized environmental conditions. Planning staff archeologists determined the project would have no effect on archeological resources. The project site is not in a seismic hazard zone. The planning department conducted a project-level analysis of the transit, pedestrian, bicycle, loading, and construction impacts of the proposed project, and determined that the proposed project would not have significant transportation or CONTINUED ON ADDITIONAL PAGE		

STEP 3: PROPERTY STATUS - HISTORIC RESOURCE TO BE COMPLETED BY PROJECT PLANNER PROPERTY IS ONE OF THE FOLLOWING: (refer to Parcel Information Map) Category A: Known Historical Resource. GO TO STEP 5. Category B: Potential Historical Resource (over 45 years of age). GO TO STEP 4. Category C: Not a Historical Resource or Not Age Eligible (under 45 years of age). GO TO STEP 6. STEP 4: PROPOSED WORK CHECKLIST TO BE COMPLETED BY PROJECT PLANNER Check all that apply to the project. 1. Change of use and new construction. Tenant improvements not included. 2. Regular maintenance or repair to correct or repair deterioration, decay, or damage to building. 3. Window replacement that meets the Department's Window Replacement Standards. Does not include storefront window alterations. 4. Garage work. A new opening that meets the Guidelines for Adding Garages and Curb Cuts, and/or replacement of a garage door in an existing opening that meets the Residential Design Guidelines. 5. Deck, terrace construction, or fences not visible from any immediately adjacent public right-of-way. 6. Mechanical equipment installation that is not visible from any immediately adjacent public right-of-way. 7. Dormer installation that meets the requirements for exemption from public notification under Zoning Administrator Bulletin No. 3: Dormer Windows 8. Addition(s) that are not visible from any immediately adjacent public right-of-way for 150 feet in each direction; does not extend vertically beyond the floor level of the top story of the structure or is only a single story in height; does not have a footprint that is more than 50% larger than that of the original building; and does not cause the removal of architectural significant roofing features. Note: Project Planner must check box below before proceeding. Project is not listed. GO TO STEP 5. Project does not conform to the scopes of work. GO TO STEP 5. Project involves four or more work descriptions. GO TO STEP 5. Project involves less than four work descriptions. GO TO STEP 6. STEP 5: CEQA IMPACTS - ADVANCED HISTORICAL REVIEW TO BE COMPLETED BY PROJECT PLANNER

Chec	Check all that apply to the project.		
	 Project involves a known historical resource (CEQA Category A) as determined by Step 3 and conforms entirely to proposed work checklist in Step 4. 		
	2. Interior alterations to publicly accessible spaces.		
	3. Window replacement of original/historic windows that are not "in-kind" but are consistent with existing historic character.		
	4. Façade/storefront alterations that do not remove, alter, or obscure character-defining features.		
	5. Raising the building in a manner that does not remove, alter, or obscure character-defining features.		
	6. Restoration based upon documented evidence of a building's historic condition, such as historic photographs, plans, physical evidence, or similar buildings.		

	7. Addition(s) , including mechanical equipment that are minimally visible from a public right-of-way and meet the Secretary of the Interior's Standards for Rehabilitation.			
	8. Other work consistent with the Secretary of the Interior Standards for the Treatment of Historic Properties (specify or add comments):			
	9. Other work that would not materially impair a historic district	et (specify or add comments):		
	Subject property is a non-contributor to the Panhandle Historic District. New construction will not materially impair this historic district.			
	(Requires approval by Senior Preservation Planner/Preservat	on Coordinator)		
	10. Reclassification of property status . (Requires approval la Planner/Preservation	y Senior Preservation		
	Reclassify to Category A Rec	assify to Category C		
	a. Per HRER dated 03/20/2017 (attach F	IRER)		
	b. Other (specify): Subject property has been reclain Panhandle Historic District.	ssified as a non-contributor to the		
	Note: If ANY box in STEP 5 above is checked, a Preserv	ation Planner MUST check one box below.		
	Further environmental review required. Based on the information provided, the project requires an Environmental Evaluation Application to be submitted. GO TO STEP 6.			
	Project can proceed with categorical exemption review. The project has been reviewed by the Preservation Planner and can proceed with categorical exemption review. GO TO STEP 6.			
Comments (optional):				
Preser	vation Planner Signature: Stephanie Cisneros			
STEP 6: CATEGORICAL EXEMPTION DETERMINATION TO BE COMPLETED BY PROJECT PLANNER				
	Further environmental review required. Proposed project does not meet scopes of work in either (check all that apply): Step 2 - CEQA Impacts Step 5 - Advanced Historical Review STOP! Must file an Environmental Evaluation Application.			
	No further environmental review is required. The project is categorically exempt under CEQA. There are no unusual circumstances that would result in a reasonable possibility of a significant effect.			
	Project Approval Action:	Signature:		
	Building Permit If Discretionary Review before the Planning Commission is requested,	Don Lewis 01/30/2018		
	the Discretionary Review bearing is the Approval Action for the project.	01/30/2016		
	Once signed or stamped and dated, this document constitutes a categorical exemption pursuant to CEQA Guidelines and Chapter 31of the Administrative Code. In accordance with Chapter 31 of the San Francisco Administrative Code, an appeal of an exemption determination can only be filed within 30 days of the project receiving the first approval action. Please note that other approval actions may be required for the project. Please contact the assigned planner for these approvals.			

CEQA Impacts Continued

The project site is not located within an air pollutant exposure zone. The project site is not located in a Maher area; additionally, the phase I environmental site assessment did not report any recognized environmental conditions. Planning staff archeologists determined the project would have no effect on archeological resources. The project site is not in a seismic hazard zone. The planning department conducted a project-level analysis of the transit, pedestrian, bicycle, loading, and construction impacts of the proposed project, and determined that the proposed project would not have significant transportation or circulation impacts.

Construction noise, which would be temporary and intermittent, would be regulated by the San Francisco Noise Ordinance (Article 29 of the City Police Code). The project would shade portions of nearby private property at times within the project vicinity. Although occupants of nearby property may regard the increase in shadow as undesirable, the limited increase in shading of private properties as a result of the proposed project would not be considered a significant impact under CEQA.

STEP 7: MODIFICATION OF A CEQA EXEMPT PROJECT

TO BE COMPLETED BY PROJECT PLANNER

In accordance with Chapter 31 of the San Francisco Administrative Code, when a California Environmental Quality Act (CEQA) exempt project changes after the Approval Action and requires a subsequent approval, the Environmental Review Officer (or his or her designee) must determine whether the proposed change constitutes a substantial modification of that project. This checklist shall be used to determine whether the proposed changes to the approved project would constitute a "substantial modification" and, therefore, be subject to additional environmental review pursuant to CEQA.

PROPERTY INFORMATION/PROJECT DESCRIPTION

Project Address (If different than front page)			Block/Lot(s) (If different than front page)		
2150A-2166 Hayes Street			1193/048		
Case	No.	Previous Building Permit No.	New Building Permit No.		
2015-	011253PRJ	201707111490			
Plans	s Dated	Previous Approval Action	New Approval Action		
		Building Permit			
Modi	Modified Project Description:				
DET	FERMINATION IF PROJECT	CONSTITUTES SUBSTANTIAL MODIF	ICATION		
Com	pared to the approved project, w	ould the modified project:			
	Result in expansion of the buil	lding envelope, as defined in the Planning (Code;		
	Result in the change of use that would require public notice under Planning Code Sections 311 or 312;				
	Result in demolition as defined under Planning Code Section 317 or 19005(f)?				
	Is any information being presented that was not known and could not have been known at the time of the original determination, that shows the originally approved project may no longer qualify for the exemption?				
If at I	east one of the above boxes is	checked, further environmental review i	s required.		
DETERMINATION OF NO SUBSTANTIAL MODIFICATION					
The proposed modification would not result in any of the above changes.					
If this box is checked, the proposed modifications are categorically exempt under CEQA, in accordance with prior project approval and no additional environmental review is required. This determination shall be posted on the Planning Department website and office and mailed to the applicant, City approving entities, and anyone requesting written notice.					
Planı	ner Name:	Signature or Stamp:			



José Cisneros, Treasurer

TAX CERTIFICATE

I, David Augustine, Tax Collector of the City and County of San Francisco, State of California, do hereby certify, pursuant to the provisions of California Government Code Section 66492 et. seq., that according to the records of my office regarding the subdivision identified below:

There are no liens for unpaid City & County property taxes or special assessments collected as taxes, except taxes or assessments not yet payable.

The City and County property taxes and special assessments which are a lien, but not yet due, including estimated taxes, have been paid.

Block: **1193** Lot: **048**

Address: 2150-2166 HAYES ST

David Augustine, Tax Collector

Dated March 12, 2021 this certificate is valid for the earlier of 60 days from March 12, 2021 or December 31, 2021. If this certificate is no longer valid please contact the Office of Treasurer and Tax Collector at tax.certificate@sfgov.org to obtain another certificate.

OWNER'S STATEMENT:

"WE HEREBY STATE THAT WE ARE ALL THE OWNERS OF AND HOLDERS OF SECURITY INTEREST OR HAVE SOME RIGHT, TITLE, OR INTEREST IN AND TO THE REAL PROPERTY INCLUDED WITHIN THE SUBDIVISION SHOWN UPON THIS MAP; THAT WE ARE THE ONLY PERSONS WHOSE CONSENT IS NECESSARY TO PASS A CLEAR TITLE TO SAID REAL PROPERTY; THAT WE HEREBY CONSENT TO MAKING AND RECORDING OF SAID MAP AS SHOWN WITHIN THE DISTINCTIVE BORDERLINE; THAT SAID MAP CONSTITUTES AND CONSISTS OF A SURVEY MAP SHOWING MONUMENTATION ON THE GROUND WITHIN THE MEANING OF PARAGRAPHS 4120 AND 4285 OF THE CIVIL CODE OF THE STATE OF CALIFORNIA; AND THAT WE HEREBY CONSENT TO THE MAKING AND RECORDING OF SAID MAP PURSUANT TO DIVISION 4. PART 5. CHAPTER 3. ARTICLE 4 OF THE CIVIL CODE OF THE STATE OF CALIFORNIA".

IN WITNESS WHEREOF, WE, THE UNDERSIGNED, HAVE CAUSED THIS STATEMENT TO BE EXECUTED.

OWNERS:

LUCMORE LLC, A WYOMING LIMITED LIABILITY COMPANY

BY NAMIR FAIDL MANAGING MEMBER

DEA	I - I	1011	DV
BEN		11/	ARY
Bone Barre E	Channel I	V11	WAL

FIRST REPUBLIC BANK

Vice President

OWNER'S ACKNOWLEDGMENT:

A NOTARY PUBLIC OR OTHER OFFICER COMPLETING THIS CERTIFICATE VERIFIES ONLY THE IDENTITY OF THE INDIVIDUAL WHO SIGNED THE DOCUMENT TO WHICH THIS CERTIFICATE IS ATTACHED, AND NOT THE TRUTHFULNESS, ACCURACY, OR VALIDITY OF THAT DOCUMENT.

COUNTY OF San Francisco

ON 3/2/2021 BEFORE ME, JIA QI ZHANG (INSERT NAME)

WHO PROVED TO ME ON THE BASIS OF SATISFACTORY EVIDENCE TO BE THE PERSON(S) WHOSE HE/SHE/THEY EXECUTED THE SAME IN HIS/HER/THEIR AUTHORIZED CAPACITY(IES), AND THAT BY HIS/HER/THEIR SIGNATURE(S) ON THE INSTRUMENT THE PERSON(S) OR THE ENTITY UPON BEHALF OF WHICH THE PERSON(S) ACTED, EXECUTED THE INSTRUMENT.

I CERTIFY UNDER PENALTY OF PERJURY UNDER THE LAWS OF THE STATE OF CALIFORNIA THAT THE FOREGOING PARAGRAPH IS TRUE AND CORRECT.

WITNESS MY HAND AND OFFICIAL SEAL.

SIGNATURE:

PRINTED NAME:

(NOTE: SEAL OPTIONAL IF THE FOLLOWING INFORMATION IS COMPLETED)

JIAQI ZHANG

2223188

COMMISSION # OF NOTARY:

NOV 24, 2021 COMMISSION EXPIRES:

PRINCIPAL COUNTY OF BUSINESS:

RECORDER'S STATEMENT:

FILED THIS . DAY OF . , 20....., AT M. . OF FINAL MAPS, AT PAGE(S) AT THE REQUEST OF FREDERICK T. SEHER.

SIGNED . COUNTY RECORDER

BENEFICIARY ACKNOWLEDGMENT:

A NOTARY PUBLIC OR OTHER OFFICER COMPLETING THIS CERTIFICATE VERIFIES ONLY THE IDENTITY OF THE INDIVIDUAL WHO SIGNED THE DOCUMENT TO WHICH THIS CERTIFICATE IS ATTACHED, AND NOT THE TRUTHFULNESS, ACCURACY, OR VALIDITY OF THAT DOCUMENT.

COUNTY OF Contea Costa

ON 03/03/2021 BEFORE ME, Warquel HVorsworth For Nothey Public

WHO PROVED TO ME ON THE BASIS OF SATISFACTORY EVIDENCE TO BE THE PERSON(S) WHOSE NAME(S) IS/ARE SUBSCRIBED TO THE WITHIN INSTRUMENT AND ACKNOWLEDGED TO ME THAT HE/SHE/THEY EXECUTED THE SAME IN HIS/HER/THEIR AUTHORIZED CAPACITY(IES), AND THAT BY HIS/HER/THEIR SIGNATURE(S) ON THE INSTRUMENT THE PERSON(S) OR THE ENTITY UPON BEHALF OF WHICH THE PERSON(S) ACTED, EXECUTED THE INSTRUMENT.

I CERTIFY UNDER PENALTY OF PERJURY UNDER THE LAWS OF THE STATE OF CALIFORNIA THAT THE FOREGOING PARAGRAPH IS TRUE AND CORRECT.

WITNESS MY HAND AND OFFICIAL SEAL

(NOTE: SEAL OPTIONAL IF THE FOLLOWING INFORMATION IS COMPLETED)

230829 COMMISSION # OF NOTARY:

PRINCIPAL COUNTY OF BUSINESS:

SURVEYOR'S STATEMENT:

THIS MAP WAS PREPARED BY ME OR UNDER MY DIRECTION AND IS BASED UPON A FIELD SURVEY IN CONFORMANCE WITH THE REQUIREMENTS OF THE SUBDIVISION MAP ACT AND LOCAL ORDINANCE AT THE REQUEST OF NAMIR FAIDI ON NOVEMBER 2, 2018. I HEREBY STATE THAT ALL THE MONUMENTS ARE OF THE CHARACTER AND OCCUPY THE POSITIONS INDICATED OR THAT THEY WILL BE SET IN THOSE POSITIONS BEFORE JANUARY 1, 2022 AND THAT THE MONUMENTS ARE, OR WILL BE, SUFFICIENT TO ENABLE THE SURVEY TO BE RETRACED, AND THAT THIS FINAL MAP SUBSTANTIALLY CONFORMS TO THE CONDITIONALLY APPROVED TENTATIVE MAP.



FREDERICK T. SEHER, PLS

DATE: 03-02-21

CITY AND COUNTY SURVEYOR'S STATEMENT:

I HEREBY STATE THAT I HAVE EXAMINED THIS MAP; THAT THE SUBDIVISION AS SHOWN IS SUBSTANTIALLY THE SAME AS IT APPEARED ON THE TENTATIVE MAP, AND ANY APPROVED ALTERATIONS THEREOF; THAT ALL PROVISIONS OF THE CALIFORNIA SUBDIVISION MAP ACT AND ANY LOCAL ORDINANCES APPLICABLE AT THE TIME OF THE APPROVAL OF THE TENTATIVE MAP HAVE BEEN COMPLIED WITH; AND THAT I AM SATISFIED THIS MAP IS TECHNICALLY CORRECT.

JAMES M. RYAN , ACTING CITY AND COUNTY SURVEYOR CITY AND COUNTY OF SAN FRANCISCO

JAMES M. RYAN

FINAL MAP NO. 10674 LOTS 1, 2 AND 3 EACH BEING A 3 UNIT RESIDENTIAL CONDOMINIUM PROJECT

BEING A SUBDIVISION OF PARCEL "B", PARCEL "C", AND A PORTION OF PARCEL "A", AS SHOWN ON PARCEL MAP NO. 8850, FILED FOR RECORD ON MAY 11, 2020, IN BOOK 50 OF PARCEL MAPS, PAGES 67-69; SAID PORTION OF PARCEL "A" BEING DESCRIBED IN THAT CERTAIN DEED FILED FOR RECORD ON FEBRUARY 18, 2021, DOC. NO. 2021031456, ON FILE IN THE OFFICE OF THE RECORDER OF THE CITY AND COUNTY OF SAN FRANCISCO.

ALSO BEING A TOTAL OF 9 NEW RESIDENTIAL CONDOMINIUMS

ALSO BEING A PART OF WESTERN ADDITION BLOCK NO. 688

CITY AND COUNTY OF SAN FRANCISCO

CALIFORNIA MARCH, 2021



Frederick T. Seher & Associates, Inc.

PROFESSIONAL LAND SURVEYORS 841 LOMBARD STREET, SAN FRANCISCO, CA 94133 PHONE (415) 921-7690 FAX (415) 921-7655

SHEET ONE OF FOUR SHEETS

TAX STATEMENT:	
I, ANGELA CALVILLO, CLERK OF THE BOARD OF SUPER FRANCISCO, STATE OF CALIFORNIA, DO HEREBY STAT STATEMENT FROM THE TREASURER AND TAX COLLEC FRANCISCO, SHOWING THAT ACCORDING TO THE REC LIENS AGAINST THIS SUBDIVISION OR ANY PART THER OR LOCAL TAXES, OR SPECIAL ASSESSMENTS COLLEC	TE THAT THE SUBDIVIDER HAS FILED A STOR OF THE CITY AND COUNTY OF SAN CORDS OF HIS OR HER OFFICE THERE ARE N REOF FOR UNPAID STATE, COUNTY, MUNICIP.
DATED DAY OF	, 20
CLERK OF THE BOARD OF SUPERVISORS CITY AND COUNTY OF SAN FRANCISCO STATE OF CALIFORNIA	
CLERK'S STATEMENT:	
I, ANGELA CALVILLO, CLERK OF THE BOARD OF SUPER FRANCISCO, STATE OF CALIFORNIA, HEREBY STATE T	
ITS MOTION NO, ADOPTED	, 20, APPROVED THIS MA
IN TESTIMONY WHEREOF, I HAVE HEREUNTO SUBSCR OFFICE TO BE AFFIXED.	IBED MY HAND AND CAUSED THE SEAL OF T
BY: DA CLERK OF THE BOARD OF SUPERVISORS CITY AND COUNTY OF SAN FRANCISCO STATE OF CALIFORNIA	NTE:
ADDDOVALS	
APPROVALS:	Ml. 21
THIS MAP IS APPROVED THIS 26th DAY	OF, 20.21
BY ORDER NO. 204556 BY: Vari VIA DA	TE: March 31, 2021
ALARIC DEGRAFINRIED ACTING DIRECTOR OF PUBLIC WORKS CITY AND COUNTY OF SAN FRANCISCO STATE OF CALIFORNIA	
ADDDOVED AS TO FORM	
APPROVED AS TO FORM: DENNIS J. HERRERA, CITY ATTORNEY	
ву:	
DEPUTY CITY ATTORNEY CITY AND COUNTY OF SAN FRANCISCO	
BOARD OF SUPERVISORS' APPROVAL:	
ON 20 THE BO	OARD OF SUPERVISORS OF THE CITY AND

COUNTY OF SAN FRANCISCO, STATE OF CALIFORNIA APPROVED AND PASSED MOTION NO.

. A COPY OF WHICH IS ON FILE IN THE OFFICE OF THE BOARD

BENEFICIARY:

NF INDUSTRIES, LLC, A TEXAS LIMITED LIABILITY COMPANY

MANAGING MEMBER

NAMIR FAIDI PRINT NAME:

BENEFICIARY ACKNOWLEDGMENT:

A NOTARY PUBLIC OR OTHER OFFICER COMPLETING THIS CERTIFICATE VERIFIES ONLY THE IDENTITY OF THE INDIVIDUAL WHO SIGNED THE DOCUMENT TO WHICH THIS CERTIFICATE IS ATTACHED, AND NOT THE TRUTHFULNESS, ACCURACY, OR VALIDITY OF THAT DOCUMENT.

STATE OF CALIFORNIA

COUNTY OF San Francisco

ON 3/5/2021 BEFORE ME, JIA QI ZHANG

, NOTARY PUBLIC

PERSONALLY APPEARED: NAMIR FAIDI WHO PROVED TO ME ON THE BASIS OF SATISFACTORY EVIDENCE TO BE THE PERSON(S) WHOSE NAME(S) IS/ARE SUBSCRIBED TO THE WITHIN INSTRUMENT AND ACKNOWLEDGED TO ME THAT HE/SHETTHEY EXECUTED THE SAME IN HIS/HER/THEIR AUTHORIZED CAPACITY(HES), AND THAT BY HIS/HER/THEIR SIGNATURE(8) ON THE INSTRUMENT THE PERSON(S) OR THE ENTITY UPON BEHALF OF WHICH THE PERSON(S) ACTED, EXECUTED THE INSTRUMENT.

I CERTIFY UNDER PENALTY OF PERJURY UNDER THE LAWS OF THE STATE OF CALIFORNIA THAT THE FOREGOING PARAGRAPH IS TRUE AND CORRECT.

WITNESS MY HAND AND OFFICIAL SEAL.

(NOTE: SEAL OPTIONAL IF THE FOLLOWING INFORMATION IS COMPLETED)

JIAQI ZHANG

2223188 COMMISSION # OF NOTARY:

Nov 24, 2021 COMMISSION EXPIRES:

First Republic Bank PRINCIPAL COUNTY OF BUSINESS

GENERAL NOTES:

A) THIS MAP IS THE SURVEY MAP PORTION OF A CONDOMINIUM PLAN AS DESCRIBED IN CALIFORNIA CIVIL CODE SECTIONS 4120 AND 4285. THIS CONDOMINIUM PROJECT IS LIMITED TO A MAXIMUM NUMBER OF NINE (9) DWELLING UNITS.

B) ALL INGRESS(ES), EGRESS(ES), PATH(S) OF TRAVEL, FIRE/EMERGENCY EXIT(S) AND EXITING COMPONENTS, EXIT PATHWAY(S) AND PASSAGEWAY(S), STAIRWAY(S), CORRIDOR(S), ELEVATOR(S), AND COMMON USE ACCESSIBLE FEATURE(S) AND FACILITIES SUCH AS RESTROOMS THAT THE BUILDING CODE REQUIRES FOR COMMON USE SHALL BE HELD IN COMMON UNDIVIDED INTEREST.

C) UNLESS SPECIFIED OTHERWISE IN THE GOVERNING DOCUMENTS OF A CONDOMINIUM HOMEOWNERS' ASSOCIATION, INCLUDING ITS CONDITIONS, COVENANTS, AND RESTRICTIONS, THE HOMEOWNERS' ASSOCIATION SHALL BE RESPONSIBLE, IN PERPETUITY, FOR THE MAINTENANCE, REPAIR, AND REPLACEMENT OF:

(i) ALL GENERAL USE COMMON AREA IMPROVEMENTS; AND (ii) ALL FRONTING SIDEWALKS, ALL PERMITTED OR UNPERMITTED PRIVATE ENCROACHMENTS AND PRIVATELY MAINTAINED STREET TREES FRONTING THE PROPERTY, AND ANY OTHER OBLIGATION IMPOSED ON PROPERTY OWNERS FRONTING A PUBLIC RIGHT-OF-WAY PURSUANT TO THE PUBLIC WORKS CODE OR OTHER APPLICABLE MUNICIPAL CODES.

D) IN THE EVENT THE AREAS IDENTIFIED IN (C)(ii) ARE NOT PROPERLY MAINTAINED, REPAIRED, AND REPLACED ACCORDING TO THE CITY REQUIREMENTS, EACH HOMEOWNER SHALL BE RESPONSIBLE TO THE EXTENT OF HIS/HER PROPORTIONATE OBLIGATION TO THE HOMEOWNERS' ASSOCIATION FOR THE MAINTENANCE, REPAIR, AND REPLACEMENT OF THOSE AREAS. FAILURE TO UNDERTAKE SUCH MAINTENANCE, REPAIR, AND REPLACEMENT MAY RESULT IN CITY ENFORCEMENT AND ABATEMENT ACTIONS AGAINST THE HOMEOWNERS' ASSOCIATION AND/OR THE INDIVIDUAL HOMEOWNERS, WHICH MAY INCLUDE, BUT NOT BE LIMITED TO IMPOSITION OF A LIEN AGAINST THE HOMEOWNER'S PROPERTY.

E) APPROVAL OF THIS MAP SHALL NOT BE DEEMED APPROVAL OF THE DESIGN, LOCATION, SIZE, DENSITY OR USE OF ANY STRUCTURE(S) OR ANCILLARY AREAS OF THE PROPERTY ASSOCIATED WITH STRUCTURES, NEW OR EXISTING, WHICH HAVE NOT BEEN REVIEWED OR APPROVED BY APPROPRIATE CITY AGENCIES NOR SHALL SUCH APPROVAL CONSTITUTE A WAIVER OF THE SUBDIVIDER'S OBLIGATION TO ABATE ANY OUTSTANDING MUNICIPAL CODE VIOLATIONS. ANY STRUCTURES CONSTRUCTED SUBSEQUENT TO APPROVAL OF THIS FINAL MAP SHALL COMPLY WITH ALL RELEVANT MUNICIPAL CODES, INCLUDING BUT NOT LIMITED TO THE PLANNING, HOUSING AND BUILDING CODES, IN EFFECT AT THE TIME OF ANY APPLICATION FOR REQUIRED PERMITS.

F) BAY WINDOWS, FIRE ESCAPES AND OTHER ENCROACHMENTS (IF ANY SHOWN HEREON, THAT EXIST, OR THAT MAY BE CONSTRUCTED) ONTO OR OVER HAYES STREET ARE PERMITTED THROUGH AND ARE SUBJECT TO THE RESTRICTIONS SET FORTH IN THE BUILDING CODE AND PLANNING CODE OF THE CITY AND COUNTY OF SAN FRANCISCO. THIS MAP DOES NOT CONVEY ANY OWNERSHIP INTEREST IN SUCH ENCROACHMENT AREAS TO THE CONDOMINIUM UNIT OWNER(S).

G) SIGNIFICANT ENCROACHMENTS, TO THE EXTENT THEY WERE VISIBLE AND OBSERVED, ARE NOTED HEREON. HOWEVER, IT IS ACKNOWLEDGED THAT OTHER ENCROACHMENTS FROM/ONTO ADJOINING PROPERTIES MAY EXIST OR BE CONSTRUCTED. IT SHALL BE THE RESPONSIBILITY SOLELY OF THE PROPERTY OWNERS INVOLVED TO RESOLVE ANY ISSUES THAT MAY ARISE FROM ANY ENCROACHMENTS WHETHER DEPICTED HEREON OR NOT. THIS MAP DOES NOT PURPORT TO CONVEY ANY OWNERSHIP INTEREST IN AN ENCROACHMENT AREA TO ANY PROPERTY OWNER.

FINAL MAP NO. 10674 LOTS 1, 2 AND 3 EACH BEING A 3 UNIT RESIDENTIAL CONDOMINIUM PROJECT

BEING A SUBDIVISION OF PARCEL "B", PARCEL "C", AND A PORTION OF PARCEL "A", AS SHOWN ON PARCEL MAP NO. 8850, FILED FOR RECORD ON MAY 11, 2020, IN BOOK 50 OF PARCEL MAPS, PAGES 67-69; SAID PORTION OF PARCEL "A" BEING DESCRIBED IN THAT CERTAIN DEED FILED FOR RECORD ON FEBRUARY 18, 2021, DOC. NO. 2021031456, ON FILE IN THE OFFICE OF THE RECORDER OF THE CITY AND COUNTY OF SAN FRANCISCO.

ALSO BEING A TOTAL OF 9 NEW RESIDENTIAL CONDOMINIUMS

ALSO BEING A PART OF WESTERN ADDITION BLOCK NO. 688

CITY AND COUNTY OF SAN FRANCISCO

CALIFORNIA MARCH, 2021

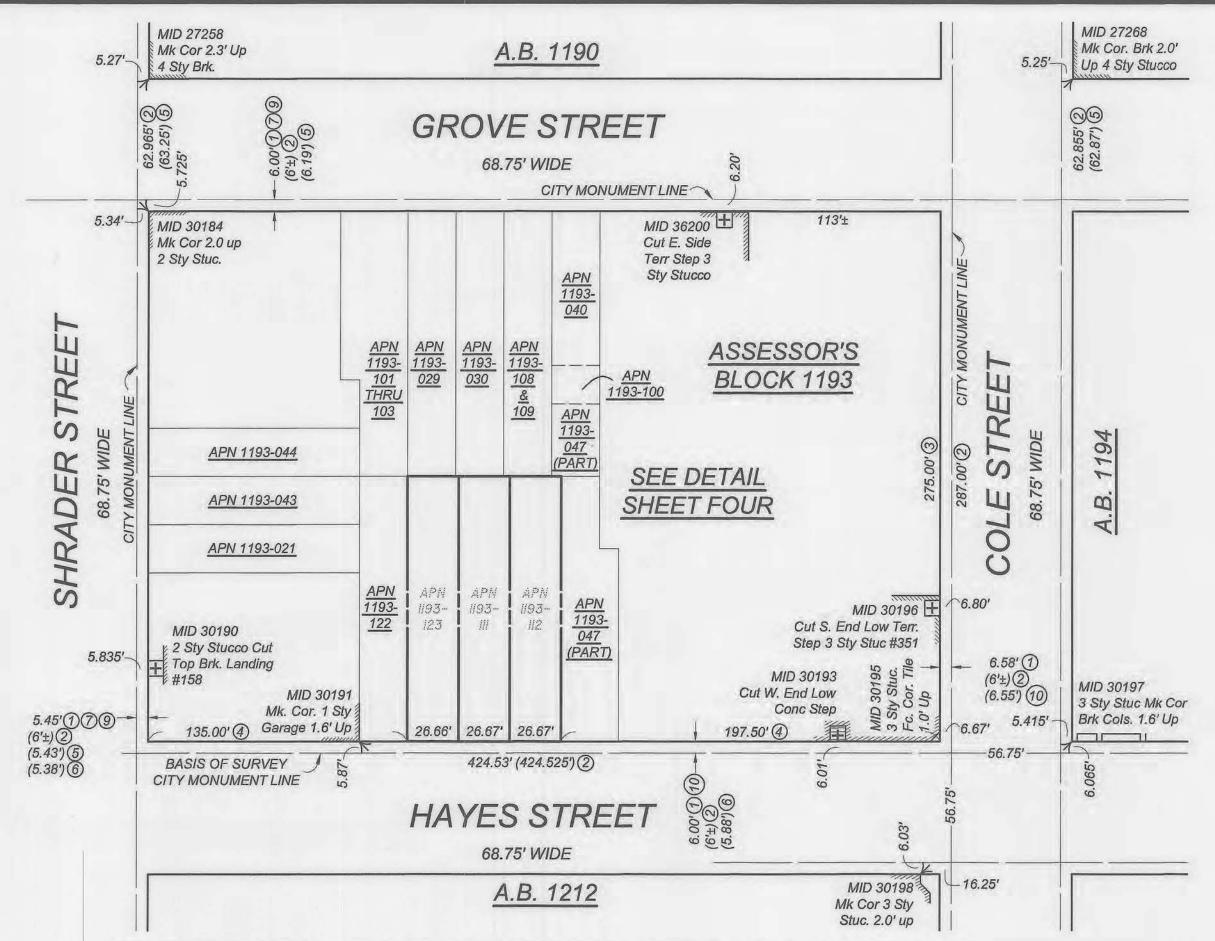


Frederick T. Seher & Associates, Inc. PROFESSIONAL LAND SURVEYORS

841 LOMBARD STREET, SAN FRANCISCO, CA 94133 PHONE (415) 921-7690 FAX (415) 921-7655

SHEET TWO OF FOUR SHEETS

OF SUPERVISORS IN FILE NO. .



MONUMENT LINE AND BOUNDARY CONTROL

LINETYPES. MONUMENT LINE ADJACENT LOT LINE

SCALE: 1" = 50'

LEGEND:

- O SET RIVET & 3/4" BRASS TAG L.S. 6216 IN CURB
- FOUND NAIL & 3/4" BRASS TAG, PER REFERENCE (OR AS NOTED)
- () INDICATES RECORD DATA IN DISCREPANCY WITH MEASURED, PER REFERENCE
- □ FOUND "L" CUT, ORIGIN UNKNOWN (OR AS NOTED)
- A.B. ASSESSOR'S BLOCK
- N/F NOW OR FORMERLY
- CLR CLEAR OF PROPERTY LINE
- OVR OVER PROPERTY LINE
- MID MONUMENT IDENTIFICATION PER CITY AND COUNTY OF SAN FRANCISCO DATABASE

JOB # 1873-15

BASIS OF SURVEY:

BLOCK LINES OF BLOCK 1193 WERE ESTABLISHED PARALLEL AND PERPENDICULAR TO THE CITY MONUMENT LINE IDENTIFIED AS BASIS OF SURVEY LINE. OTHER STREET LINES SHOWN HEREON WERE NOT ESTABLISHED. THEY ARE SHOWN TO FACILITATE THE RECOVERY OF MONUMENT LINE REFERENCE POINTS.

ASSESSOR'S PARCEL NUMBER (APN) NOTE:

THE PROPOSED ASSESSOR PARCEL NUMBERS SHOWN HEREON ARE FOR INFORMATIONAL USE ONLY AND SHOULD NOT BE RELIED UPON FOR ANY OTHER PURPOSE.

SUBDIVISION OF LOT 1: 3 CONDOMINIUM UNITS = APN 1193-113, 114 & 115

SUBDIVISION OF LOT 2: 3 CONDOMINIUM UNITS = APN 1193-116, 117 & 118

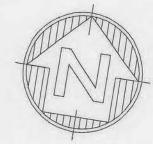
SUBDIVISION OF LOT 3: 3 CONDOMINIUM UNITS = APN 1193-119, 120 & 121

FIELD SURVEY COMPLETION NOTE

THE FIELD SURVEY FOR THIS MAP WAS COMPLETED ON 11-2-2018. ALL PHYSICAL DETAILS INCLUDING CITY AND PRIVATE MONUMENTATION SHOWN HEREON EXISTED AS OF THE FIELD SURVEY COMPLETION DATE, UNLESS OTHERWISE NOTED.

BOUNDARY NOTES:

- ALL ANGLES ARE 90° UNLESS OTHERWISE NOTED; MONUMENT LINES ARE AS SHOWN.
- ALL DISTANCES SHOWN HEREON ARE MEASURED UNLESS SHOWN OTHERWISE.
- ALL DISTANCES ARE MEASURED IN FEET AND DECIMALS THEREOF.
- DETAILS NEAR FOUND "L" CUTS AND PROPERTY LINE MAY NOT BE TO SCALE AND MAY BE EXAGGERATED FOR CLARITY.
- 5. MONUMENT MARKS WITHIN THE SUBJECT BLOCK FOR ESTABLISHED MONUMENT LINES NOT SHOWN HEREON WERE SEARCHED FOR, NOT FOUND.
- TAGS AND CUTS PER SURVEYS REFERENCED HEREON IN SUBJECT BLOCK NOT SHOWN HEREON WERE SEARCHED FOR, NOT FOUND



MAP AND DEED REFERENCES.

- PARCEL MAP NO. 8850, RECORDED MAY 11, 2020, IN BOOK 50 OF PARCEL MAPS, PAGES 67-69, ON FILE IN THE OFFICE OF THE RECORDER OF THE CITY AND COUNTY OF SAN FRANCISCO
- MONUMENT MAP NO. 51, ON FILE IN THE OFFICE OF THE CITY AND COUNTY SURVEYOR.
- BLOCK DIAGRAM OF WESTERN ADDITION BLOCK NO. 688, FILE NO. 1193B, UNDATED, ON FILE IN THE OFFICE OF THE CITY AND COUNTY SURVEYOR
- PARCEL MAP RECORDED FEBRUARY 22, 1980 IN BOOK 14 OF PARCEL MAPS, PAGES 21-22, SAN FRANCISCO COUNTY RECORDS.
- RECORD OF SURVEY #8675, RECORDED FEBRUARY 9, 2017, IN BOOK GG OF SURVEY MAPS AT PAGE 132, SAN FRANCISCO COUNTY RECORDS.
- PARCEL MAP 5365, RECORDED APRIL 21, 2009, IN BOOK 109 OF CONDOMINIUM MAPS, PAGES 141-142, SAN FRANCISCO COUNTY RECORDS.
- PARCEL MAP NO. 4480, RECORDED APRIL 23, 2008, IN BOOK 105 OF CONDOMINIUM MAPS, PAGES 58-59, SAN FRANCISCO COUNTY RECORDS
- PARCEL MAP RECORDED JULY 3, 1979, IN BOOK 11 OF PARCEL MAPS, PAGES 32-33, SAN FRANCISCO COUNTY RECORDS.
- PARCEL MAP NO. 7925, RECORDED JUNE 29, 2016, IN BOOK 129 OF CONDOMINIUM MAPS, PAGES 192-194, SAN FRANCISCO COUNTY RECORDS
- PARCEL MAP 8528, RECORDED SEPTEMBER 28, 2015, IN BOOK 128 OF CONDOMINIUM MAPS, PAGES 5-6, SAN FRANCISCO COUNTY RECORDS.
- CORNER RECORD FOR AB 1193 LOTS 101-103, ON FILE IN THE OFFICE OF THE CITY AND COUNTY SURVEYOR.

EASEMENT NOTE:

EASEMENTS FOR PUBLIC UTILITIES AND PEDESTRIAN AND VEHICULAR ACCESS FOR BENEFIT OF SUBJECT PROPERTY OVER LOT 47 AND FOR BENEFIT OF LOT 47 OVER SUBJECT PROPERTY, AS SHOWN ON 14 PM 21-22, HAVE BEEN TERMINATED BY THE BELOW DOCUMENTS

- QUITCLAIM DEED RECORDED ON MAY 2, 2019, DOC. 2019-K762887-00
- QUITCLAIM DEED RECORDED ON MAY 7, 2019, DOC. 2019-K764017-00

FINAL MAP NO. 10674

LOTS 1, 2 AND 3 EACH BEING A 3 UNIT RESIDENTIAL CONDOMINIUM PROJECT

BEING A SUBDIVISION OF PARCEL "B", PARCEL "C", AND A PORTION OF PARCEL "A", AS SHOWN ON PARCEL MAP NO. 8850, FILED FOR RECORD ON MAY 11, 2020, IN BOOK 50 OF PARCEL MAPS, PAGES 67-69; SAID PORTION OF PARCEL "A" BEING DESCRIBED IN THAT CERTAIN DEED FILED FOR RECORD ON FEBRUARY 18, 2021, DOC. NO. 2021031456, ON FILE IN THE OFFICE OF THE RECORDER OF THE CITY AND COUNTY OF SAN FRANCISCO.

ALSO BEING A TOTAL OF 9 NEW RESIDENTIAL CONDOMINIUMS

ALSO BEING A PART OF WESTERN ADDITION BLOCK NO. 688

CITY AND COUNTY OF SAN FRANCISCO SCALE AS NOTED

CALIFORNIA MARCH, 2021

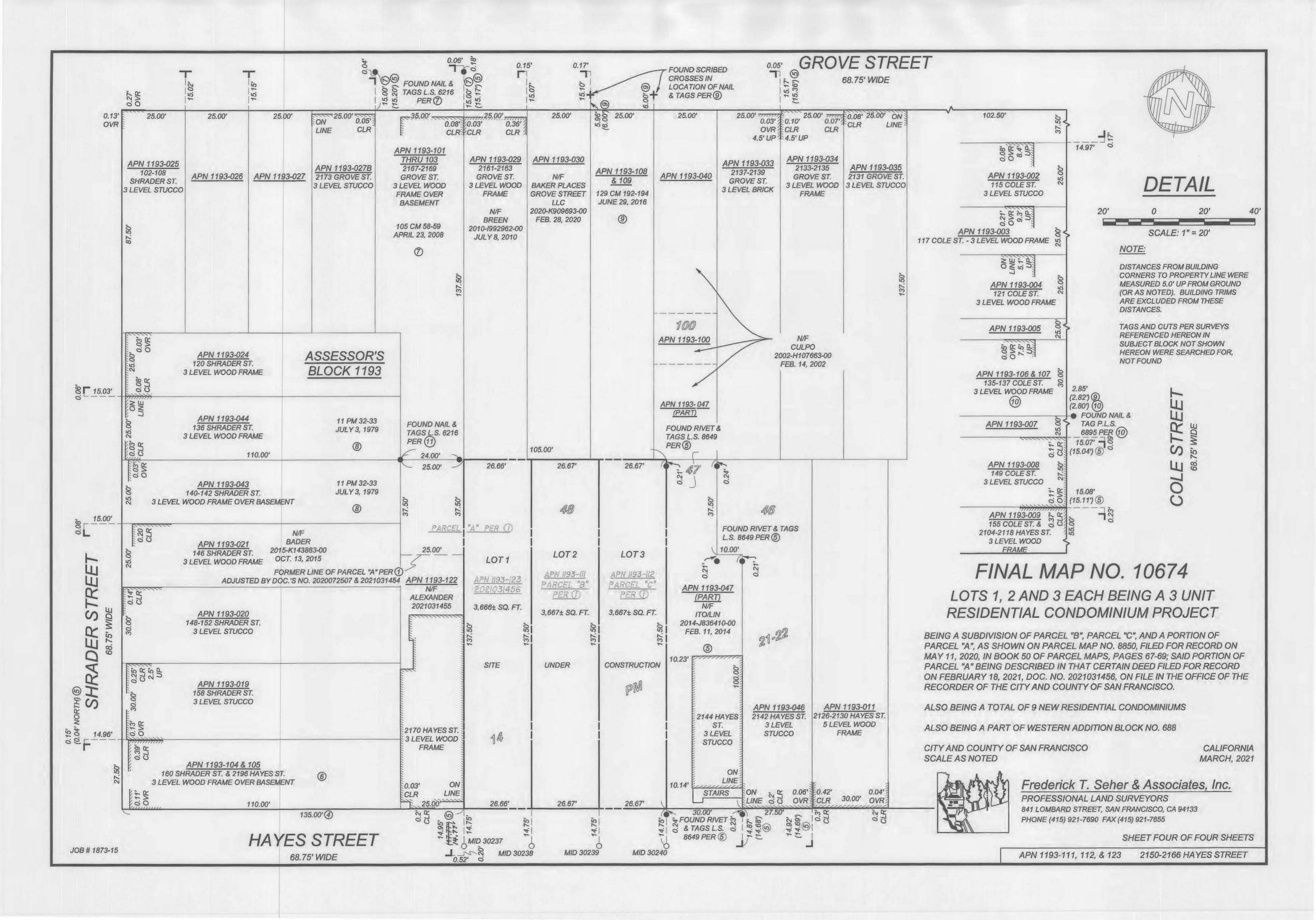


Frederick T. Seher & Associates, Inc. PROFESSIONAL LAND SURVEYORS

841 LOMBARD STREET, SAN FRANCISCO, CA 94133 PHONE (415) 921-7690 FAX (415) 921-7655

SHEET THREE OF FOUR SHEETS

APN 1193-111, 112, & 123 2150-2166 HAYES STREET



From: Mapping, Subdivision (DPW)
To: BOS Legislation, (BOS)

Cc: Spitz, Jeremy (DPW); TOM, CHRISTOPHER (CAT); MARQUEZ, JENINE (CAT); PETERSON, ERIN (CAT); Ryan.

James (DPW)

Subject:PID:10674 BOS Final Map SubmittalDate:Friday, April 9, 2021 3:35:34 PM

Attachments: Order204556.docx.pdf

Summary.pdf

10674 Motion 20210409.doc

10674 SIGNED MOTION 20210409.pdf 10674 DCP APPROVAL 20200805.pdf 2015-011253ENV-CEQA CheckList (1).pdf 10674 TAX CERTIFICATE 20210312.pdf 10674 SIGNED MYLAR 20210409.pdf

To: Board of Supervisors,

The following map is being forwarded to you for your information, as this map will be in front of you for approval at the April 20, 2021 meeting.

Please view link below which hold the documents for review:

RE: Final Map signature for 2150-2166 Hayes Street, PID: 10674

Regarding: BOS Approval for Final Map

APN:1193/110, 111 & 112

Project Type: New Condominiums Over 3 Lots a Total of 9 New Condominium Units

See attached documents:

- PDF of signed DPW Order and DocuSign Summary
- Word document of Motion and signed Motion
- PDF of DCP Approval & Checklist
- PDF of current Tax Certificate
- PDF of signed Mylar map

If you have any questions regarding this submittal please feel free to contact James Ryan at 628.271.2132 or by email at James.Ryan@sfdpw.org.

Kind regards,

Jessica Mendoza | Subdivision and Mapping
Bureau of Street Use & Mapping | San Francisco Public Works
49 South Van Ness Avenue, 9th Floor | San Francisco, CA 94103
Jessica.Mendoza@sfdpw.org