BOARD of SUPERVISORS



City Hall 1 Dr. Carlton B. Goodlett Place, Room 244 San Francisco 94102-4689 Tel. No. (415) 554-5184 Fax No. (415) 554-5163 TDD/TTY No. (415) 544-5227

MEMORANDUM

Date: April 23, 2021 To: Joaquin Torres, Assessor-Recorder From: Angela Calvillo, Clerk of the Board Subject: Final Map No. 10134 - 88 Broadway

On April 20, 2021, the Board of Supervisors approved Map 10134; the certification is below. Additionally, I have attached the Tax Statement, stating there are no liens against this subdivision or any part thereof for unpaid state, county, municipal or local taxes, or special assessments collected as taxes.

FINAL M BEING A 7 LOT VERTICAL SUBDIVISION (12 THAT CERTIAN REAL PROPERTY DESCA "AGREEMENT RELATING TO THE CITY AND CI STATE OF CALIFORM TO THE CITY AND CI STATE OF CALIFORM TO THE CITY AND CO FRANCISCO, BEING A FO CITY AND COUNTY	5 APARTMENT UNI IBED IN THAT CER & OF THE PORT OF DUNTY OF SAN FR. IAL RECORDS OF T RTION OF 50 VAR/	TS), BEING A SUBDIVISION OF TAIN DOCUMENT ENTITLED SAN FRANCISCO FROM THE ANGISCO", RECORDED JANUARY HE CITY AND COUNTY OF SAN A BLOCK "J"
0112	FORNIA	
CLERK'S STATEMENT		
I, ANGELA CALVILLO, CLERK OF THE BO COUNTY OF SAN FRANCISCO, STATE OF BOARD OF SUPERVISORS BY ITS MOTION	CALIFORNIA, H	EREBY STATE THAT SAID
Apr	il 20 20_	21 APPROVED THIS MAP
ENTITLED, "FINAL MAP 10134".		
IN TESTIMONY WHEREOF, I HAVE HEREUM	ITO SUBSCRIBE	D MY HAND AND CAUSED TH
SEAL OF THIS OFFICE TO BE AFFIXED.		
$(2n \cdot 0, 4)$		
BY: Alisa Emera	DATE:	April 23, 2021
CLERK OF THE BOARD OF SUPERVIS CITY AND COUNTY OF SAN FRANCIS STATE OF CALIFORNIA		
TAX STATEMENT		- Dig
I, ANGELA CALVILLO, CLERK OF THE AND COUNTY OF SAN FRANCISCO, S THAT THE SUBDIVIDER HAS FILED A TAX COLLECTOR OF THE CITY AND THAT ACCORDING TO THE RECORDS LIENS AGAINST THIS SUBDIVISION OR STATE, COUNTY, MUNICIPAL OR LOC/ COLLECTED AS TAXES.	TATE OF CALL STATEMENT F COUNTY OF S/ OF HIS OR HI ANY PART T	FORNIA, DO HEREBY STATE ROM THE TREASURER AND AN FRANCISCO, SHOWING ER OFFICE THERE ARE NO HEREOF FOR UNPAID
DATED THIS: DAY OF	April	, 20 21 .
CLERK OF THE BOARD OF SUPERVIS CITY AND COUNTY OF SAN FRANCISK STATE OF CALIFORNIA	ORS	
STATE OF CALIFORNIA		
BOARD OF SUPERVISO	DR'S APP	PROVAL
AI	oril 20	no 21 mir
ONA BOARD OF SUPERVISORS OF THE FRANCISCO, STATE OF CALIFORNIA	CITY AND COL	UNTY OF SAN
M21-065	A COPY OF W	HICH IS ON FILE IN THE E NO.
210375		

Final Map No. 10134 - 88 Broadway April 23, 2021 Page 2

c: Douglas Legg, Office of the Assessor-Recorder Holly Lung, Office of the Assessor-Recorder Copy to the File FILE NO. 210375

[Final Map No. 10134 - 88 Broadway]

1

2

3

4

5

6

7

8

9

10

MOTION NO. M21-065

Motion approving Final Map No. 10134, a seven lot vertical subdivision project

General Plan, and the eight priority policies of Planning Code, Section 101.1.

subdivision project consisting of 125 apartment units, located at 88 Broadway, being a

subdivision of Assessor's Parcel Block No. 0140, Lot No. 007, comprising six sheets,

consisting of 125 apartment units, located at 88 Broadway, being a subdivision of

Assessor's Parcel Block No. 0140, Lot No. 007; and adopting findings pursuant to the

MOVED, That the certain map entitled "FINAL MAP No. 10134", a seven lot vertical

FURTHER MOVED, That the San Francisco Board of Supervisors adopts as its own

FURTHER MOVED, That the San Francisco Board of Supervisors hereby authorizes

FURTHER MOVED, That approval of this map is also conditioned upon compliance by

approved March 26, 2021, by Department of Public Works Order No. 204474 is hereby 11 12 approved and said map is adopted as an Official Final Map No. 10134; and, be it 13 14 and incorporates by reference herein as though fully set forth the findings made by the 15 Planning Department, by its letter dated November 14, 2019, that the proposed subdivision is consistent with the General Plan, and the eight priority policies of Planning Code, Section 16 101.1; and, be it 17 18 the Director of the Department of Public Works to enter all necessary recording information on 19 20 the Final Map and authorizes the Clerk of the Board of Supervisors to execute the Clerk's 21 Statement as set forth herein; and, be it 22 23 the subdivider with all applicable provisions of the San Francisco Subdivision Code and 24 amendments thereto. 25

Page 1

1	DESCRIPTION APPROVED:	RECOMMENDED:
2		
3	/s/	<u>/s/</u>
4	James M. Ryan, PLS	Alaric Degrafinried
5	Acting City and County Surveyor	Acting Director of Public Works
6		
7		
8		
9		
10		
11		
12		
13		
14		
15		
16		
17		
18		
19		
20		
21		
22		
23		
24		
25		



Tails

Motion: M21-065

City Hall 1 Dr. Carlton B. Goodlett Place San Francisco, CA 94102-4689

File Number: 210375

Date Passed: April 20, 2021

Motion approving Final Map No. 10134, a seven lot vertical subdivision project consisting of 125 apartment units, located at 88 Broadway, being a subdivision of Assessor's Parcel Block No. 0140, Lot No. 007; and adopting findings pursuant to the General Plan, and the eight priority policies of Planning Code, Section 101.1.

April 20, 2021 Board of Supervisors - APPROVED

Ayes: 11 - Chan, Haney, Mandelman, Mar, Melgar, Peskin, Preston, Ronen, Safai, Stefani and Walton

File No. 210375

I hereby certify that the foregoing Motion was APPROVED on 4/20/2021 by the Board of Supervisors of the City and County of San Francisco.

2 Crailes

Angela Calvillo Clerk of the Board

OWNER'S STATEMENT

WE HEREBY CERTIFY THAT WE ARE THE ONLY PARTIES HAVING ANY RECORD TITLE INTEREST IN THE LANDS SUBDIVIDED AND SHOWN ENCLOSED WITHIN THE BOUNDARY LINES UPON THIS MAP AND DO HEREBY CONSENT TO THE PREPARATION AND RECORDATION OF THIS FINAL MAP ENTITLED "FINAL MAP 10134".

CITY AND COUNTY OF SAN FRANCISCO, A MUNICIPAL CORPORATION, ACTING BY AND THROUGH THE SAN FRANCISCO PORT COMMISSION

BY: NAME: <u>Analaico Q. PENick</u> ITTLE: <u>Director of Proventy</u> OWNER'S ACKNOWLEDGMENT

A NOTARY PUBLIC OR OTHER OFFICER COMPLETING THIS CERTIFICATE VERIFIES ONLY THE IDENTITY OF THE INDIVIDUAL WHO SIGNED THE DOCUMENT TO WHICH THIS CERTIFICATE IS ATTACHED AND NOT THE TRUTHFULNESS. ACCURACY OR VALIDITY OF THAT DOCUMENT.

STATE OF CALIFORNIA

8

COUNTY OF SEN FRANCISCO

ON December 11 2020 BEFORE ME Rachel Gesiengfias, notary public PERSONALLY APPEARED Andrico Q. Penick

WHO PROVED TO ME ON THE BASIS OF SATISFACTORY EVIDENCE TO BE THE PERSON(S) WHOSE NAME(S) IS/ARE SUBSCRIBED TO THE WITHIN INSTRUMENT AND ACKNOWLEDGED TO ME THAT HE/SHE/THEY EXECUTED THE SAME IN HIS/HER/THEIR AUTHORIZED CAPACITY(IES), AND THAT BY HIS/HER/THEIR SIGNATURE(S) ON THE INSTRUMENT THE PERSON(S), OR THE ENTITY UPON BEHALF OF WHICH THE PERSON(S) ACTED, EXECUTED THE INSTRUMENT.

I CERTIFY UNDER PENALTY OF PERJURY UNDER THE LAWS OF THE STATE OF CALIFORNIA THAT THE FOREGOING PARAGRAPH IS TRUE AND CORRECT.

WITNESS MY HAND AND OFFICIAL SEAL. SIGNATURE: Kachel Gusiengtine NOTARY PUBLIC, STATE OF CA COMMISSION NO .: 2252 852 MY COMMISSION EXPIRES: Angust 5, 2022 COUNTY OF PRINCIPAL PLACE OF BUSINESS: San Francisco

CLERK'S STATEMENT

I, ANGELA CALVILLO, CLERK OF THE BOARD OF SUPERVISORS OF THE CITY AND COUNTY OF SAN FRANCISCO, STATE OF CALIFORNIA, HEREBY STATE THAT SAID BOARD OF SUPERVISORS BY ITS MOTION NO. M21-065 ADOPTED

> April 20 20 21 ____ APPROVED THIS MAP

ENTITLED, "FINAL MAP 10134".

IN TESTIMONY WHEREOF, I HAVE HEREUNTO SUBSCRIBED MY HAND AND CAUSED THE SEAL OF THIS OFFICE TO BE AFFIXED.

BY:

Signed in counterpart CLERK OF THE BOARD OF SUPERVISORS CITY AND COUNTY OF SAN FRANCISCO STATE OF CALIFORNIA

DATE: April 23, 2021

SURVEYOR'S STATEMENT

THIS MAP WAS PREPARED BY ME OR UNDER MY DIRECTION AND IS BASED UPON A FIELD SURVEY IN CONFORMANCE WITH THE REQUIREMENTS OF THE SUBDIVISION MAP ACT AND LOCAL ORDINANCE AT THE REQUEST OF BRIDGE HOUSING IN OCTOBER 2018. I HEREBY STATE THAT ALL MONUMENTS ARE OF THE CHARACTER AND OCCUPY THE POSITIONS INDICATED OR THAT THEY WILL BE SET IN THOSE POSITIONS BEFORE DECEMBER 2021, AND THAT THE MONUMENTS ARE, OR WILL BE, SUFFICIENT TO ENABLE THE SURVEY TO BE RETRACED, AND THAT THIS FINAL MAP SUBSTANTIALLY CONFORMS TO THE CONDITIONALLY APPROVED TENTATIVE MAP.

8/4/2020 DATE COUELINE LUK, P.L.S. 8934

CITY AND COUNTY SURVEYOR'S STATEMENT

I HEREBY STATE THAT I HAVE EXAMINED THIS MAP: THAT THE SUBDIVISION AS SHOWN IS SUBSTANTIALLY THE SAME AS IT APPEARED ON THE TENTATIVE MAP. AND ANY APPROVED ALTERATIONS THEREOF: THAT ALL PROVISIONS OF THE CALIFORNIA SUBDIVISION MAP ACT AND ANY LOCAL ORDINANCES APPLICABLE AT THE TIME OF APPROVAL OF THE TENTATIVE MAP HAVE BEEN COMPLIED WITH: AND THAT I AM SATISFIED THIS MAP IS TECHNICALLY CORRECT.

JAMES M. RYAN, ACTING, E R STORRS CITY AND COUNTY SURVEYOR CITY AND COUNTY OF SAN FRANCISCO

DATE: 3-11-21 L.S. NO. 200 8630



I. ANGELA CALVILLO, CLERK OF THE BOARD OF SUPERVISORS OF THE CITY AND COUNTY OF SAN FRANCISCO, STATE OF CALIFORNIA, DO HEREBY STATE THAT THE SUBDIVIDER HAS FILED A STATEMENT FROM THE TREASURER AND TAX COLLECTOR OF THE CITY AND COUNTY OF SAN FRANCISCO, SHOWING THAT ACCORDING TO THE RECORDS OF HIS OR HER OFFICE THERE ARE NO LIENS AGAINST THIS SUBDIVISION OR ANY PART THEREOF FOR UNPAID STATE, COUNTY, MUNICIPAL OR LOCAL TAXES, OR SPECIAL ASSESSMENTS COLLECTED AS TAXES.

		23rd			A muil	
DATED	THIS:		DAY C)F	April	

Signed in counterpart

CLERK OF THE BOARD OF SUPERVISORS CITY AND COUNTY OF SAN FRANCISCO STATE OF CALIFORNIA

BOARD OF SUPERVISOR'S APPROVAL

April 20 , 20 21 , THE ON BOARD OF SUPERVISORS OF THE CITY AND COUNTY OF SAN FRANCISCO. STATE OF CALIFORNIA APPROVED AND PASSED MOTION NO.

M21-065 , A COPY OF WHICH IS ON FILE IN THE OFFICE OF THE BOARD OF SUPERVISORS IN FILE NO.

210375





20 21

APPROVALS

THIS MAP IS APPROVED THIS 26th DAY OF

March 204474

. 20 21 ... BY ORDER NO.

BY: ALARIC DEGRAFINRIED

March 31, 2021

ACTING DIRECTOR OF PUBLIC WORKS CITY AND COUNTY OF SAN FRANCISCO STATE OF CALIFORNIA

APPROVED AS TO FORM

DENNIS J. HERRERA, CITY ATTORNEY

DEPUTY CITY ATTORNEY CITY AND COUNTY OF SAN FRANCISCO

RECORDER'S STATEMENT

FILED T	HIS	DAY OF	
20	, AT	M. IN BOOK	and the local sectors and

OF FINAL MAPS, AT PAGE __ . AT THE REQUEST OF THE CITY AND COUNTY OF SAN FRANCISCO.

SIGNED:

COUNTY RECORDER CITY AND COUNTY OF SAN FRANCISCO STATE OF CALIFORNIA

FINAL MAP 10134

BEING A 7 LOT VERTICAL SUBDIVISION (125 APARTMENT UNITS), BEING A SUBDIVISION OF THAT CERTAIN REAL PROPERTY DESCRIBED IN THAT CERTAIN DOCUMENT ENTITLED "AGREEMENT RELATING TO THE TRANSFER OF THE PORT OF SAN FRANCISCO FROM THE STATE OF CALIFORNIA TO THE CITY AND COUNTY OF SAN FRANCISCO", RECORDED JANUARY 30, 1969 IN REEL B308, IMAGE 686, OFFICIAL RECORDS OF THE CITY AND COUNTY OF SAN FRANCISCO, BEING A PORTION OF 50 VARA BLOCK "J"

CITY AND COUNTY OF SAN FRANCISCO CALIFORNIA LUK AND ASSOCIATES 738 ALFRED NOBEL DRIVE

HERCULES, CALIFORNIA 94547 JUNE 2020

> SHEET 1 OF 6 SHEETS APN 0140-007 88 BROADWAY



FINAL MAP GENERAL NOTES

- 1. TERMS AND PROVISIONS AS CONTAINED IN AN INSTRUMENT ENTITLED "AGREEMENT RELATING TO TRANSFER OF THE PORT OF SAN FRANCISCO TO THE CITY AND COUNTY OF SAN FRANCISCO", EXECUTED BY THE STATE OF CALIFORNIA AND THE CITY AND COUNTY OF SAN FRANCISCO, RECORDED JANUARY 30, 1969 IN REEL B308 OF OFFICIAL RECORDS, IMAGE 686, WHICH DESCRIBE THE TRANSFER OF PROPERTY FROM THE PORT OF SAN FRANCISCO TO THE CITY AND COUNTY OF SAN FRANCISCO, INCLUDING TIMING, TRANSFER OF FUNDS, LIMITATIONS OF PROPERTY TRANSFERRED, CONDITIONS AND REQUIREMENTS OF TRANSFER, AND USE OF PROPERTY. THE SUBDIVISION SHOWN HEREON IS SUBJECT TO THE TERMS AND CONDITIONS OF SAID RECORDED DOCUMENT.
- 2. NOTICE OF SPECIAL RESTRICTIONS UNDER THE CITY PLANNING CODE OF THE CITY AND COUNTY OF SAN FRANCISCO, UPON THE TERMS AND CONDITIONS CONTAINED THEREIN, RECORDED MAY 31, 2019, INSTRUMENT NO. 2019-K776858, OF OFFICIAL RECORDS. THE RESTRICTIONS CONSIST OF CONDITIONS ATTACHED TO THE AFFORDABLE HOUSING PROJECT AUTHORIZATION NO. 2016-007850PRJ AND BUILDING PERMIT APPLICATION NOS. 2017.1115.4095 & 2017.1115.4101 AUTHORIZED BY THE PLANNING DIRECTOR OF THE CITY AND COUNTY OF SAN FRANCISCO ON MAY 3, 2018 FOR NEW CONSTRUCTION OF A SIX-STORY BUILDING AT 88 BROADWAY. THE SUBDIVISION SHOWN HEREON IS SUBJECT TO THE TERMS AND CONDITIONS OF SAID RECORDED DOCUMENT.
- 3. AN UNRECORDED LEASE UPON THE TERMS, COVENANTS, AND CONDITIONS CONTAINED OR REFERRED TO THEREIN, LESSOR BEING THE CITY AND COUNTY OF SAN FRANCISCO, A MUNICIPAL CORPORATION, ACTING BY AND THROUGH THE SAN FRANCISCO PORT COMMISSION, LESSEE BEING 88 BROADWAY FAMILY LP, A CALIFORNIA LIMITED PARTNERSHIP, AS DISCLOSED BY THE MEMORANDUM OF GROUND LEASE, RECORDED MARCH 29, 2019, INSTRUMENT NO. 2019-K748756, OF OFFICIAL RECORDS. THE INITIAL TERM OF THE GROUND LEASE IS 57 YEARS, WHICH MAY BE EXTENDED FOR 18 YEARS SUBJECT TO THE PROVISIONS OF THE GROUND LEASE. THE SUBDIVISION SHOWN HEREON IS SUBJECT TO THE TERMS AND CONDITIONS OF SAID RECORDED DOCUMENT.
- 4. THIS SUBDIVISION OF LAND CONTAINS A VERTICAL SUBDIVISION OF AIRSPACE. VERTICAL SUBDIVISIONS OFTEN NECESSITATE RECIPROCAL EASEMENT AGREEMENTS SUCH AS BUT NOT LIMITED TO ACCESS, MAINTENANCE, UTILITIES, SUPPORT, ENCROACHMENTS, EMERGENCY INGRESS AND EGRESS, PERMITTED USES, NO BUILD ZONES, ENVIRONMENTAL HAZARDS, ETC. SOME OF THESE REQUIREMENTS MAY HAVE A PUBLIC NATURE TO WHICH THE CITY AND COUNTY OF SAN FRANCISCO IS OR SHOULD BE A BENEFICIARY. THESE ARE OFTEN NOT OF A NATURE TO BE DISCLOSED GRAPHICALLY ON A SURVEY MAP. USERS OF THIS MAP ARE THEREFORE ADVISED TO CONSULT THEIR TITLE COMPANY AND LEGAL COUNSEL TO DETERMINE WHETHER ADEQUATE PROVISIONS EXIST AND ARE SUFFICIENT AND ENFORCEABLE.

FINAL MAP 10134

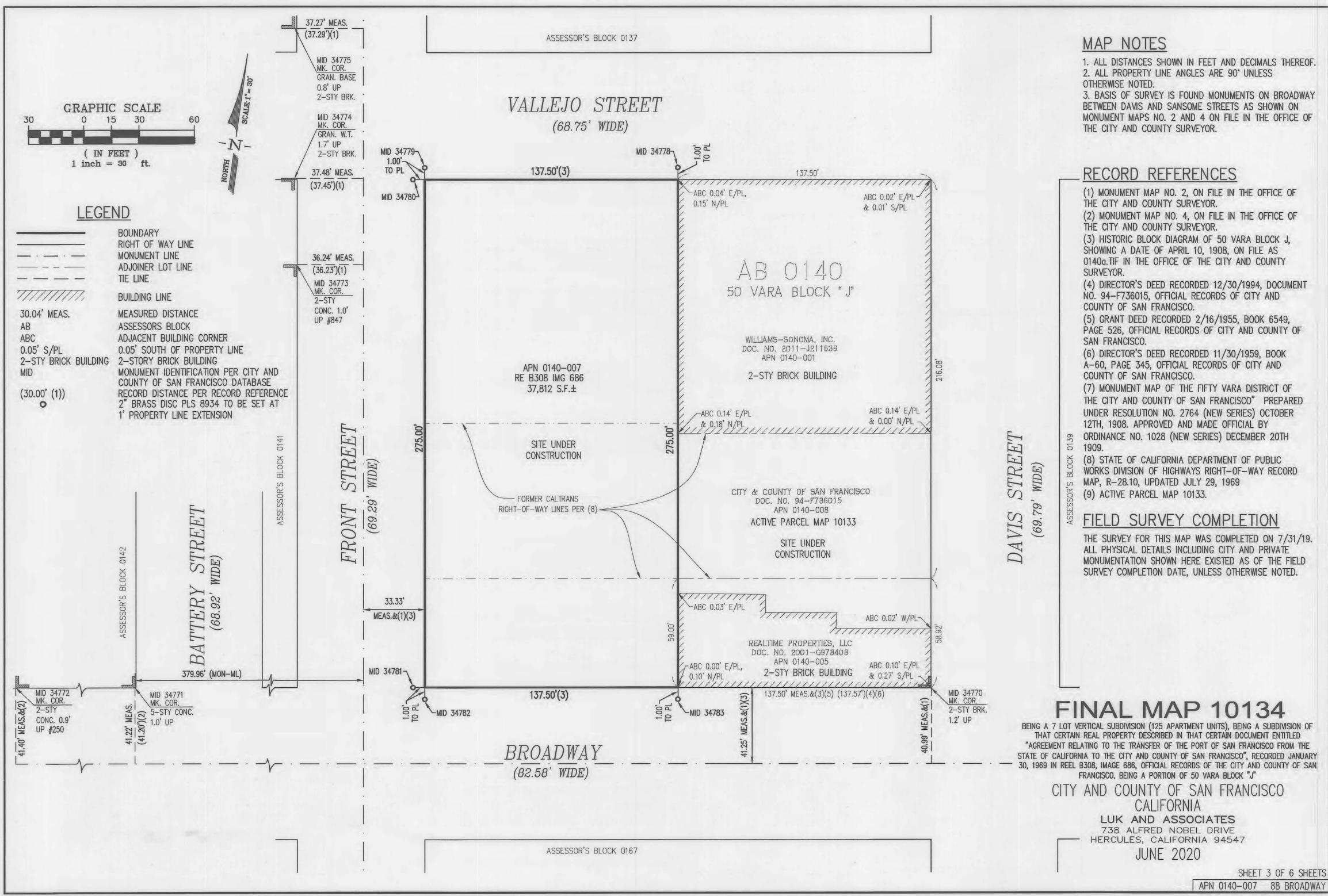
BEING A 7 LOT VERTICAL SUBDIVISION (125 APARTMENT UNITS), BEING A SUBDIVISION OF THAT CERTAIN REAL PROPERTY DESCRIBED IN THAT CERTAIN DOCUMENT ENTITLED "AGREEMENT RELATING TO THE TRANSFER OF THE PORT OF SAN FRANCISCO FROM THE STATE OF CALIFORNIA TO THE CITY AND COUNTY OF SAN FRANCISCO", RECORDED JANUARY 30, 1969 IN REEL B308, IMAGE 686, OFFICIAL RECORDS OF THE CITY AND COUNTY OF SAN FRANCISCO, BEING A PORTION OF 50 VARA BLOCK "J"

> CITY AND COUNTY OF SAN FRANCISCO CALIFORNIA LUK AND ASSOCIATES 738 ALFRED NOBEL DRIVE HERCULES, CALIFORNIA 94547

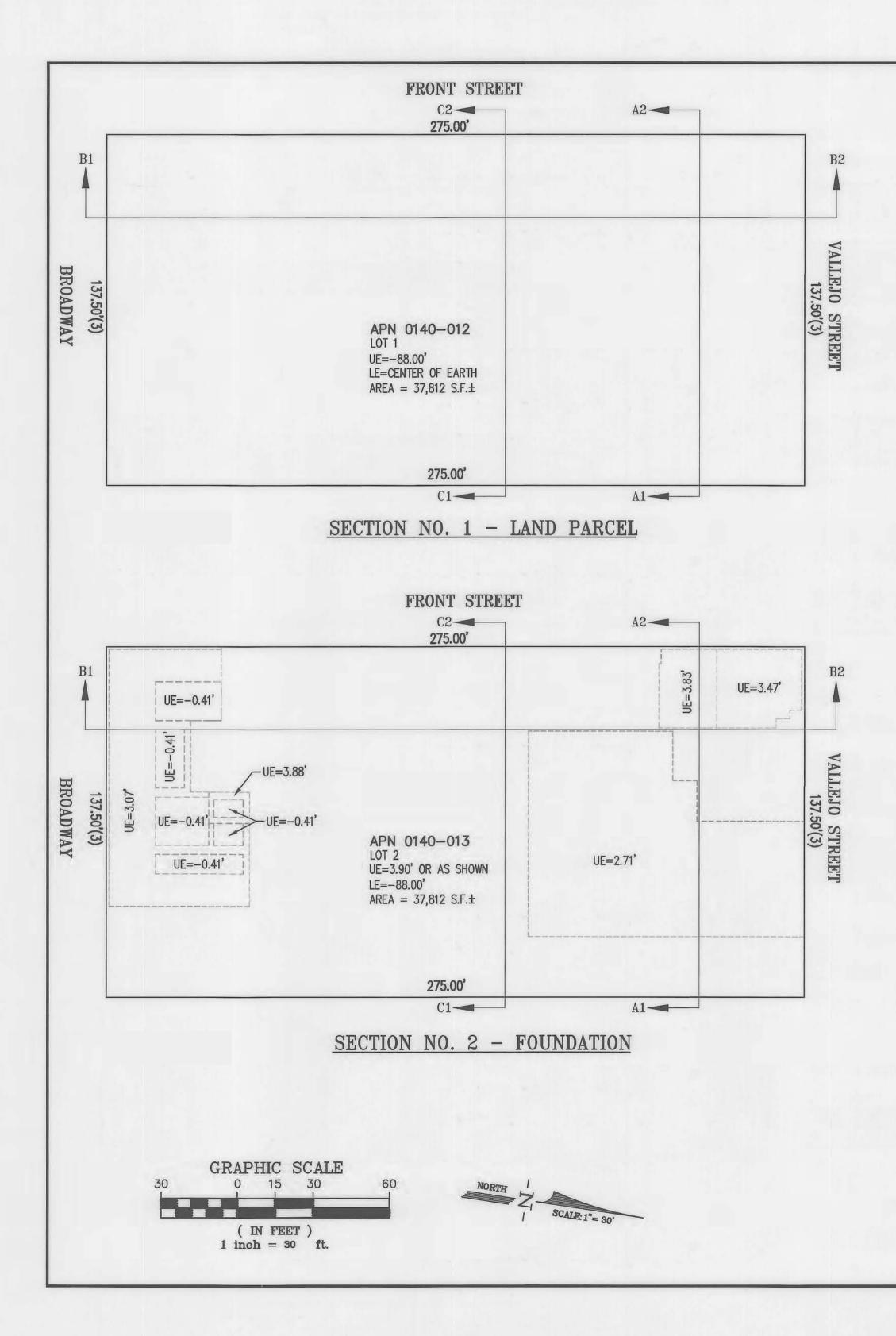
> > JUNE 2020

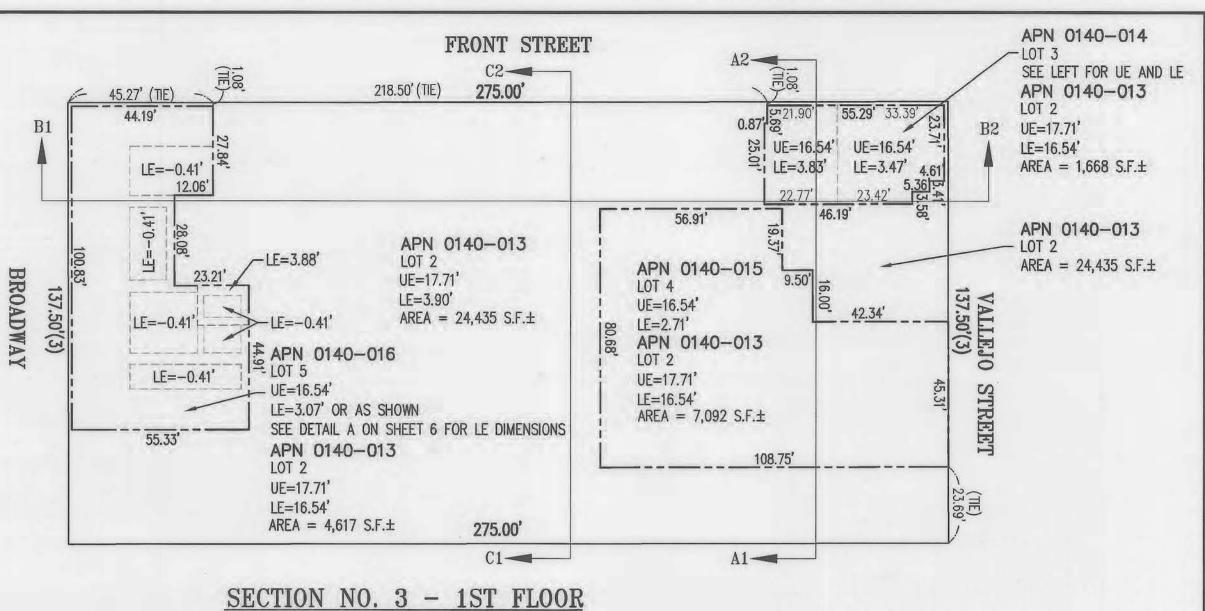
SHEET 2 OF 6 SHEETS APN 0140-007 88 BROADWAY

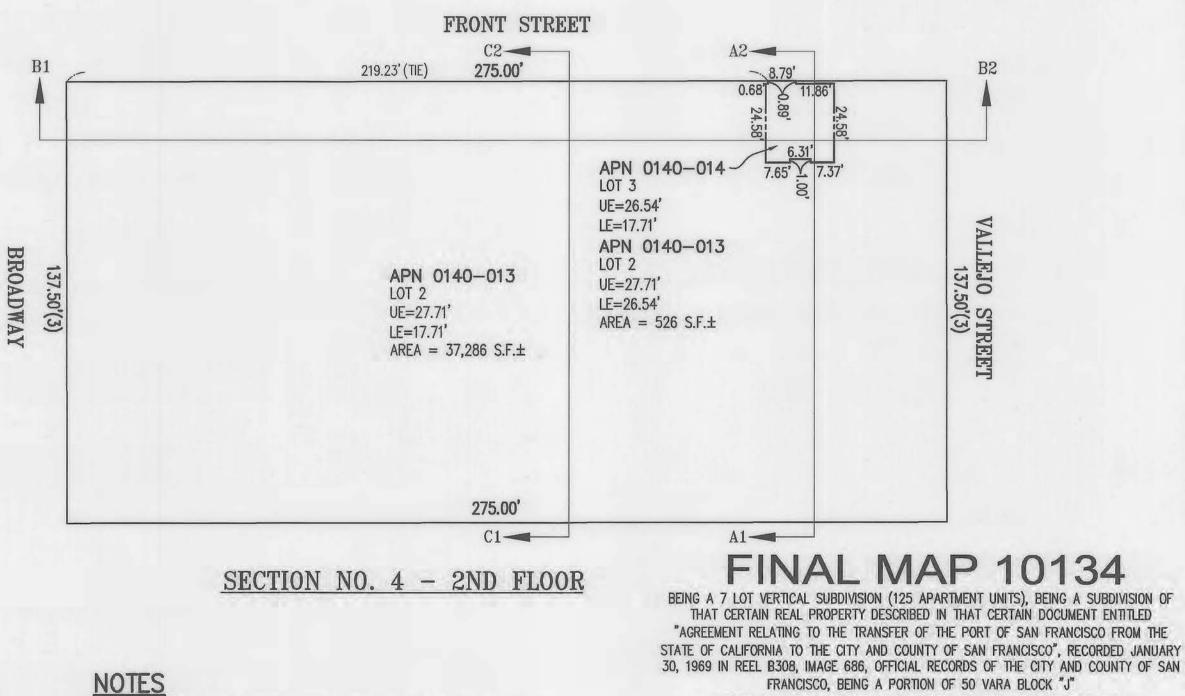












- 1. ALL DISTANCES SHOWN IN FEET AND DECIMALS THEREOF.
- 2. ALL PROPERTY LINE ANGLES ARE 90' UNLESS OTHERWISE NOTED.
- 3. SEE SHEET 6 FOR LEGEND AND BASIS OF ELEVATION.

SHEET 4 OF 6 SHEETS APN 0140-007 88 BROADWAY

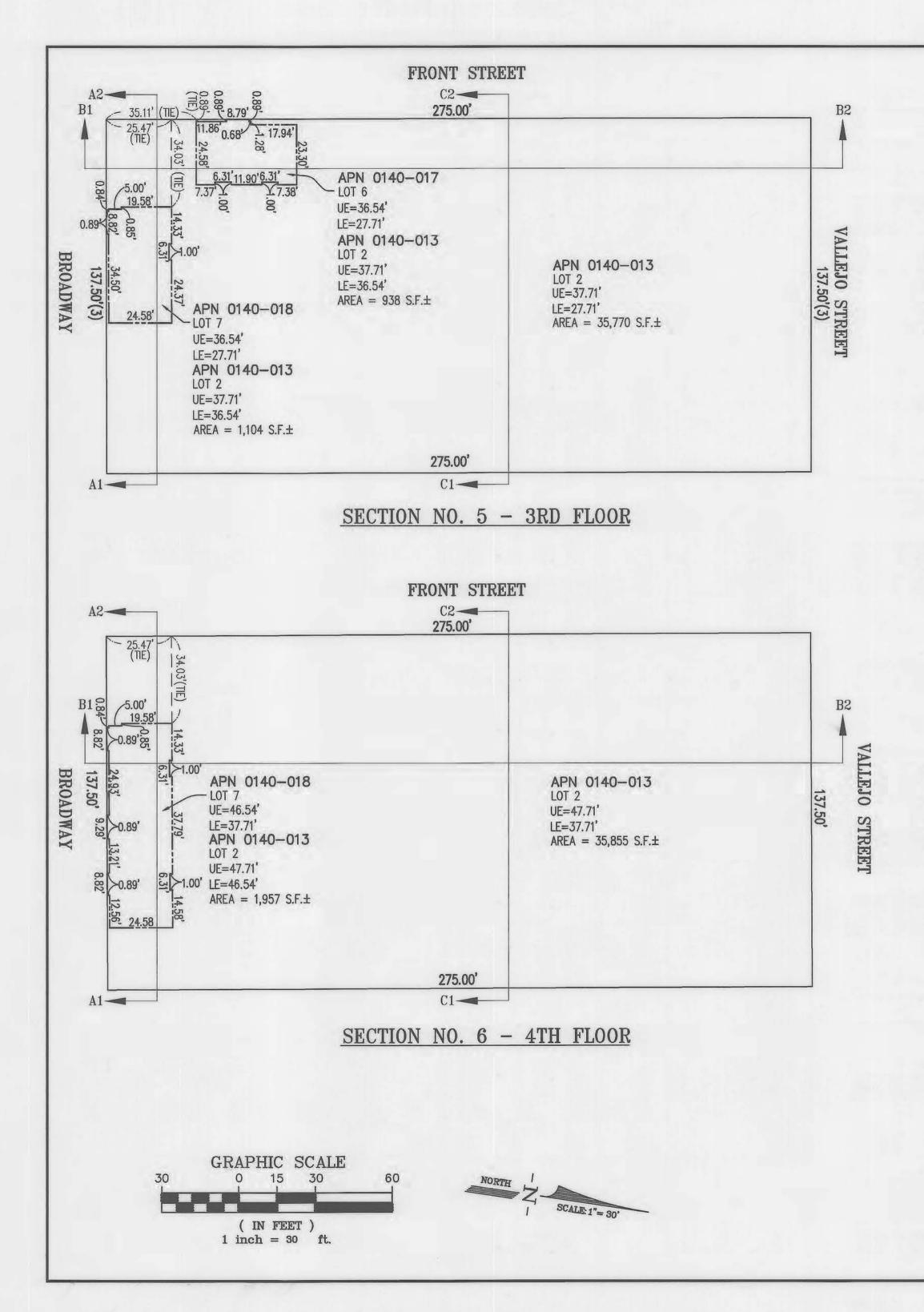
CITY AND COUNTY OF SAN FRANCISCO

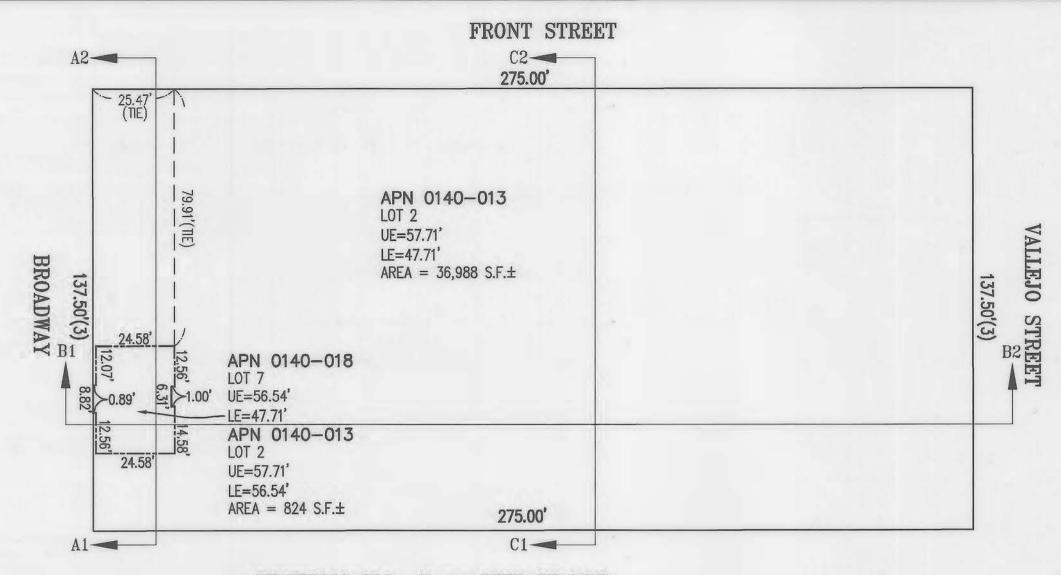
CALIFORNIA

LUK AND ASSOCIATES 738 ALFRED NOBEL DRIVE

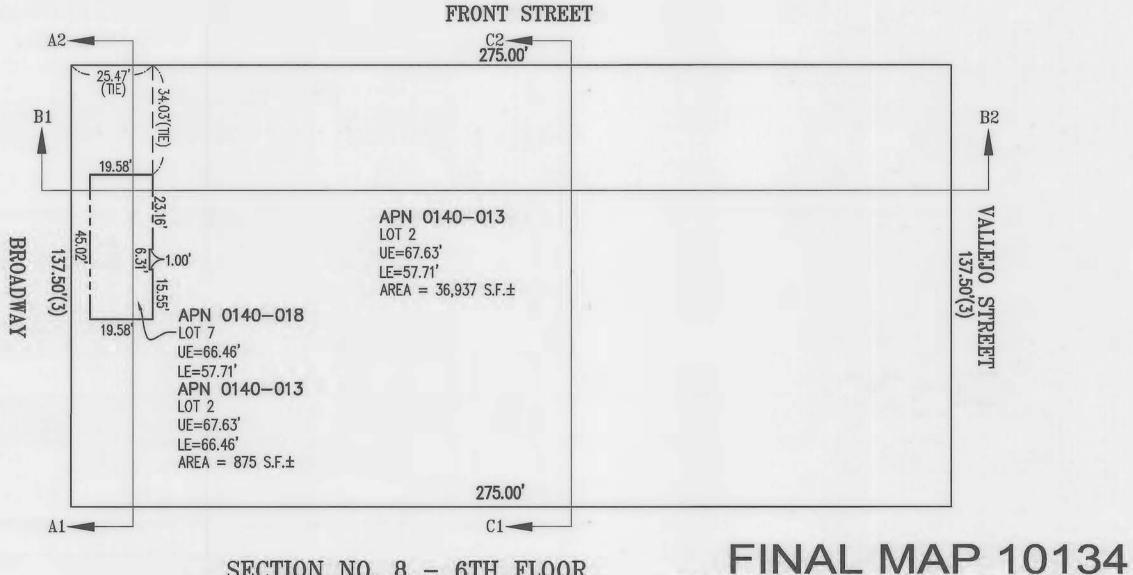
HERCULES, CALIFORNIA 94547 JUNE 2020







SECTION NO. 7 - 5TH FLOOR



SECTION NO. 8 - 6TH FLOOR

NOTES

- 1. ALL DISTANCES SHOWN IN FEET AND DECIMALS THEREOF.
- 2. ALL PROPERTY LINE ANGLES ARE 90° UNLESS OTHERWISE NOTED.
- 3. SEE SHEET 6 FOR LEGEND AND BASIS OF ELEVATION.

FRANCISCO, BEING A PORTION OF 50 VARA BLOCK "J" CITY AND COUNTY OF SAN FRANCISCO CALIFORNIA

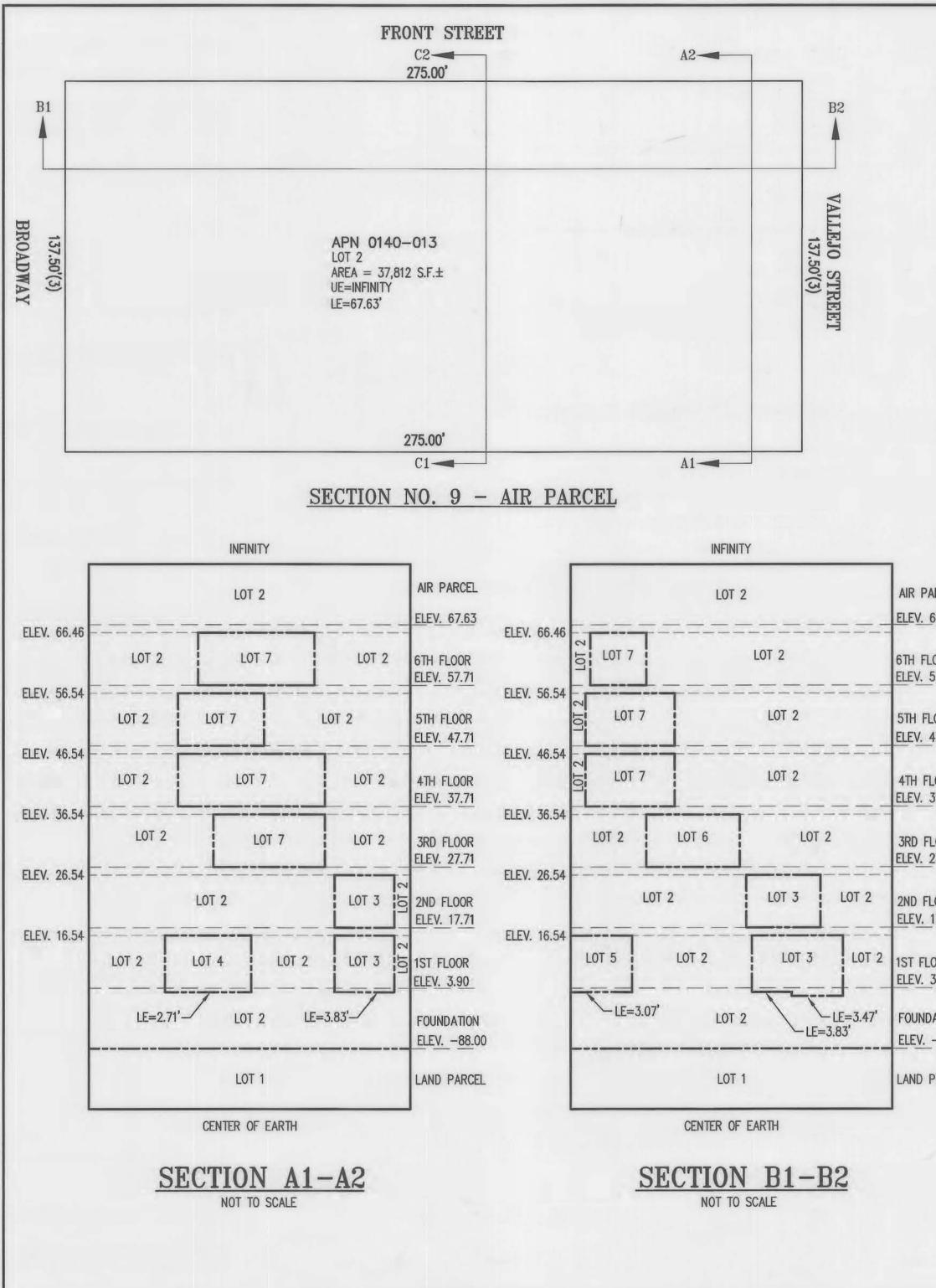
BEING A 7 LOT VERTICAL SUBDIVISION (125 APARTMENT UNITS), BEING A SUBDIVISION OF THAT CERTAIN REAL PROPERTY DESCRIBED IN THAT CERTAIN DOCUMENT ENTITLED "AGREEMENT RELATING TO THE TRANSFER OF THE PORT OF SAN FRANCISCO FROM THE STATE OF CALIFORNIA TO THE CITY AND COUNTY OF SAN FRANCISCO", RECORDED JANUARY 30, 1969 IN REEL B308, IMAGE 686, OFFICIAL RECORDS OF THE CITY AND COUNTY OF SAN

> LUK AND ASSOCIATES 738 ALFRED NOBEL DRIVE HERCULES, CALIFORNIA 94547

JUNE 2020

SHEET 5 OF 6 SHEETS APN 0140-007 88 BROADWAY





LEGEND

	SYMBOLS	DESCRIPTION
-		BOUNDARY – SUBJECT PROPERTY AIRSPACE BOUNDARY
	ELEV	ELEVATION
	S.F.± UE	SQUARE FEET, MORE OR LESS UPPER ELEVATION
	LE	LOWER ELEVATION

BASIS OF ELEVATION

BENCHMARK AS SHOWN ON CITY OF SAN FRANCISCO BENCHMARK BOX 1, BOOK 490 AT PAGE 22, BEING LETTER "O" IN OPEN TOP HPFS HYDRANT, AT THE NORTHWEST RETURN OF BROADWAY AND FRONT STREET. ELEVATION = 6.091 FEET, OLD CITY OF SAN FRANCISCO DATUM.

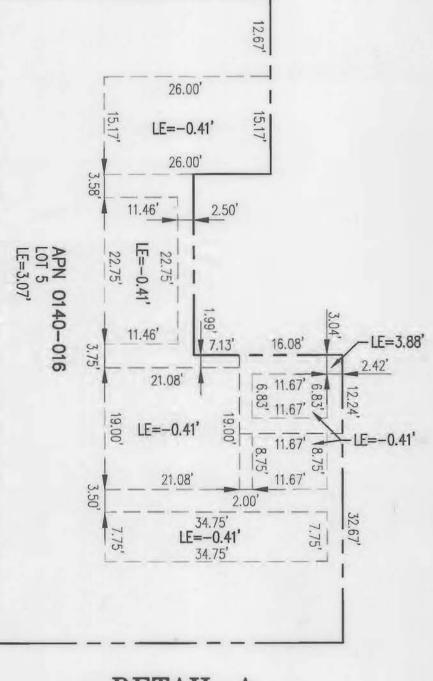
NOTES

1. ALL DISTANCES SHOWN IN FEET AND DECIMALS THEREOF. 2. ALL PROPERTY LINE ANGLES ARE 90" UNLESS OTHERWISE NOTED.

ARCEL LOT 2	AIR PARCEL
67.63	ELEV. 67.63
LOOR LOT 2	6TH FLOOR ELEV. 57.71
LOOR LOT 2 47.71	5TH FLOOR ELEV. 47.71
LOT 2	4TH FLOOR ELEV. 37.71
LOT 2 27.71	3RD FLOOR ELEV. 27.71
LOT 2	2ND FLOOR ELEV. 17.71
LOOR LOT 2 3.90	1ST FLOOR ELEV. VARIES SEE SHEET 4
LOT 2	FOUNDATION ELEV88.00
PARCEL LOT 1	LAND PARCEL

CENTER OF EARTH

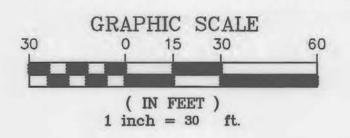




DETAIL A

SCALE 1" = 15'





FINAL MAP 10134

BEING A 7 LOT VERTICAL SUBDIVISION (125 APARTMENT UNITS), BEING A SUBDIVISION OF THAT CERTAIN REAL PROPERTY DESCRIBED IN THAT CERTAIN DOCUMENT ENTITLED "AGREEMENT RELATING TO THE TRANSFER OF THE PORT OF SAN FRANCISCO FROM THE STATE OF CALIFORNIA TO THE CITY AND COUNTY OF SAN FRANCISCO", RECORDED JANUARY 30, 1969 IN REEL B308, IMAGE 686, OFFICIAL RECORDS OF THE CITY AND COUNTY OF SAN FRANCISCO, BEING A PORTION OF 50 VARA BLOCK "J"

CITY AND COUNTY OF SAN FRANCISCO CALIFORNIA LUK AND ASSOCIATES 738 ALFRED NOBEL DRIVE HERCULES, CALIFORNIA 94547 JUNE 2020

> SHEET 6 OF 6 SHEETS APN 0140-007 88 BROADWAY

