# 7.0 CEQA CONSIDERATIONS

This chapter describes those potential environmental effects identified in Chapter 3.0, Transportation, Chapter 5.0, Environmental Consequences and Mitigation Measures, and Chapter 6.0, Construction Methods, Impacts, and Mitigation Measures, that would be considered significant under the California Environmental Quality Act (CEQA). Potential cumulative impacts and the potential for the Project to stimulate unplanned growth are also described.

While CEQA requires that a determination of significant impacts be stated in an EIR, the National Environmental Policy Act (NEPA) does not have a similar requirement for an EIS. Under NEPA, significance is used to determine whether an EIS or some other level of documentation is required, and once a decision to prepare an EIS is made, the magnitude of the impact is evaluated and no further judgment of its significance is required. The CEQA significance criteria and determinations of significance of adverse effects have been summarized in this chapter. Significant environmental impacts which can not be avoided are also described in this chapter.

Under CEQA, a finding of significant impacts requires that mitigation measures be identified to alleviate or reduce the impact to less-than-significant, NEPA anticipates that an EIS will identify means to mitigate or reduce the adverse impacts of a project if such measures are not already included in the proposed action or alternatives. While Chapters 5.0 and 6.0 identify general mitigation measures, this chapter identifies mitigation measures as defined under CEQA to address significant impacts and improvement measures are identified to address impacts, which may be less-than-significant.

# 7.1 SIGNIFICANCE CRITERIA

CEQA requires that an EIR identify the significant environmental effects of the Project (CEQA Guidelines Section 15126), but does not provide thresholds for significance. Instead, CEQA Guidelines Section 15064(b) states that "the determination...calls for careful judgment on the part of the public agency involved..." and that "an ironclad definition of significant effect in not possible because the significance of an activity may vary with the setting." In May 2006, the San Francisco Board of Supervisors adopted Ordinance 1160-06 requiring the use of the CEQA Initial Study Checklist based on the form included in Appendix G in the state CEQA Guidelines for determining level of significance. Accordingly the Planning Department has recently adopted a new Initial Study checklist, consistent with Appendix G, but also incorporating additional questions specific to the urban environment of San Francisco. This new checklist includes some new topic areas that are generally not relevant within San Francisco and, upon consideration, have been determined not to involve any potential impacts resulting

from the proposed Project. These topics include agriculture, airports and airport plans, septic systems, and mineral resources. All other of the Appendix G requirements are discussed in their appropriate environmental categories. These criteria are summarized in Table 7-1.

Some impact categories lend themselves to scientific or mathematical analysis, and therefore to quantification. For other impact categories that are more qualitative or are dependent on changes to the existing setting, a hard-and-fast threshold is not generally feasible. In these cases, the definition of significant effects from the CEQA Guidelines (Section 15382), "a substantial adverse change in physical conditions" has been applied as the significance criterion. Also CEQA, unlike NEPA, does not require a discussion of socioeconomic effects except where they would result in physical changes, and states that social or economic effects shall not be treated as significant effects (see CEQA Guidelines Sections 15064 (f) and 15131). For this reason, socioeconomic criteria are not included in Table 7-1.

	TABLE 7-1				
	CEQA SIGNIFICANCE CRITERIA				
Impact Category	CEQA Significance Threshold	Source(s)			
Traffic (Congestion)	The operational impact on signalized intersections is considered significant when project-related traffic causes the intersection level of service to deteriorate from LOS D or better to LOS E or F, or from LOS E to LOS F. The project may result in significant adverse impacts at intersections that operate at LOS E or F under existing conditions depending upon the magnitude of the project's contribution to the worsening of the average delay per vehicle.	State CEQA Guidelines, Appendix G and San Francisco Planning Department			
	In addition, the project would have a significant adverse impact if it would cause major traffic hazards or contribute considerably to cumulative traffic increases that would cause deterioration in levels of service to unacceptable levels.				
Traffic (Circulation)	A significant impact would occur if the project would substantially change traffic circulation patterns, creating an unusual safety hazard, or eliminating access to surrounding areas.	State CEQA Guidelines, Appendix G.			
Parking	San Francisco does not consider parking supply as part of the permanent physical environment. Parking conditions are not static, as parking supply and demand varies from day to day, from day to night, from month to month, etc. Hence, the availability of parking spaces (or lack thereof) is not a permanent physical condition, but changes over time as people change their modes and patterns of travel.	San Francisco Planning Department			
	Parking deficits are considered to be social effects, rather than impacts on the physical environment as defined by CEQA. Under CEQA, a project's social impacts need not be treated as significant impacts on the environment. Environmental documents should, however, address the secondary physical impacts that could be triggered by a social impact. (CEQA Guidelines § 15131(a).) The social inconvenience of parking deficits, such as having to hunt for scarce parking spaces, is not an environmental impact, but there may be secondary physical environmental impacts, such as increased traffic congestion at intersections, air quality impacts, safety impacts, or noise impacts caused by congestion. In the experience of San Francisco transportation planners, however, the absence of a ready supply of parking spaces, combined with available alternatives to auto travel (e.g., transit service, taxis, bicycles or travel by foot) and a relatively dense pattern of urban development, induces many drivers to seek and find alternative parking facilities, shift to other modes of travel, or change their overall travel habits. Any such resulting shifts to transit service in particular, would be in keeping with the City's "Transit First" policy. The City's Transit First Policy, established in the City's Charter Section 16.102 provides that "parking policies for areas well served by public transit.  The transportation analysis accounts for potential secondary effects, such as cars circling and looking for a parking space in areas of limited parking supply, by assuming that all drivers would attempt to				
	for a parking space in areas of limited parking supply, by assuming that all drivers would attempt to find parking at or near the project site and then seek parking farther away if convenient parking is				

	TABLE 7-1				
	CEQA SIGNIFICANCE CRITERIA				
Impact Category	CEQA Significance Threshold	Source(s)			
	unavailable. Moreover, the secondary effects of drivers searching for parking is typically offset by a reduction in vehicle trips due to others who are aware of constrained parking conditions in a given area. Hence, any secondary environmental impacts which may result from a shortfall in parking in the vicinity of the proposed project would be minor, and the traffic assignments used in the transportation analysis, as well as in the associated air quality, noise and pedestrian safety analyses, reasonably addresses potential secondary effects.				
Transit Services and Accessibility	The project would have a significant effect on the environment if it would cause a substantial increase in transit demand that could not be accommodated by adjacent transit capacity, resulting in unacceptable levels of transit service; or cause a substantial increase in delays or operating costs such that significant adverse impacts in transit service levels could result.	San Francisco Planning Department			
Pedestrians	The project would have a significant effect on the environment if it would result in substantial overcrowding on public sidewalks, create potentially hazardous conditions for pedestrians, or otherwise interfere with pedestrian accessibility to the site and adjoining areas.	San Francisco Planning Department			
Bicycles	The project would have a significant effect on the environment if it would create potentially hazardous conditions for bicyclists or otherwise substantially interfere with bicycle accessibility to the site and adjoining areas.	San Francisco Planning Department			
Loading Activities	A project would have a significant effect on the environment if it would result in a loading demand during the peak hour of loading activities that could not be accommodated within proposed on-site loading facilities or within convenient on-street loading zones, and created potentially hazardous conditions or significant delays affecting traffic, transit, bicycles or pedestrians.	San Francisco Planning Department			
Land Use	A significant impact would occur if the project would physically divide an established community; have a substantial adverse impact upon the existing character of the project's vicinity or conflict with any applicable land use plan, policy or regulation adopted for the purpose of avoiding or mitigating an environmental affect.	State CEQA Guidelines, Appendix G.			
Population/Housing	A significant impact would occur if the project would directly or indirectly induce substantial population growth in an area or displace substantial numbers of existing housing units or residents requiring the construction of replacement housing elsewhere.  Unlike NEPA, CEQA does not require a discussion of socioeconomic effects, except where they	State CEQA Guidelines, Appendix G.			
	would result in physical changes, and states that social or economic effects shall not be treated as significant effects unless there is a physical effect.	CEQA Guidelines Sections 15064(e) and 15131			
Community Facilities and Services	A significant impact would occur if the project would: conflict with established recreational, educational or religious uses; conflict with adopted plans and goals of the community; or create additional demand for public service facilities, the expansion of which would result in significant environmental impact. A significant impact would also occur if acceptable service ratios, response	State CEQA Guidelines, Appendix G.			

	TABLE 7-1				
	CEQA SIGNIFICANCE CRITERIA				
Impact Category	CEQA Significance Threshold	Source(s)			
	times or other performance objectives for Fire, Police, schools, parks or other public facilities would not be maintained or if the project would increase the use of public facilities such that substantial physical deterioration would occur or be accelerated.				
Cultural Resources	A project is normally found to have a significant impact on the environment if the project would have a substantial adverse change to an historic resource – an archaeological site, an historic architectural structure, or an historic district.	State CEQA Guidelines, Appendix G, Section 21084.1 and San Francisco Planning Department			
	A "historic resource" is defined as a resource that is listed in or determined eligible for listing in the California Register of Historic Resources; listed in or determined eligible for listing in the National Register of Historic Places; one that is included as significant in a locally adopted register such as Article 10 and 11 of the San Francisco Planning Code; or one determined by the lead agency to be historically significant.				
	A resource that is deemed significant due to its identification in a historic resource survey that meets the criteria of Public Resources Code Section 5024.1(g) would be presumed an historic resource unless a preponderance of evidence demonstrates otherwise. A "substantial adverse change" is defined as demolition, destruction, relocation, or alteration of the resource or its immediate surroundings such that the significance of the resource would be materially impaired (a major change to the defining elements of historic character).				
	A project may be found to have a significant impact on an archeological resource if it would impair or have a substantial adverse change to a resource that has been deemed an "historical resource" or a "unique archeological resource" or where it can be demonstrated that there is a potential for the resource to significantly contribute to questions of scientific or historical importance. Destruction of a unique paleontological site or geological feature or disturbance of human remains would also be considered a significant adverse effect of a project.				
Visual and Aesthetics	Would the project have a substantial effect on a scenic vista ,substantially degrade the existing visual character or the quality of the site and its surroundings, or generate obtrusive light or glare that would adversely affect day and nighttime views or substantially affect other properties?	State CEQA Guidelines, Appendix G.			
	The project would have a significant effect on the environment if it would substantially damage degrade or obstruct publicly accessible views and resources or result in a substantial, demonstrable negative aesthetic effect;	San Francisco Planning Department			
Shadow	A project would have a significant effect if it would result in substantial new shadow on public open	San Francisco Planning Code,			

	TABLE 7-1			
CEQA SIGNIFICANCE CRITERIA				
Impact Category	CEQA Significance Threshold	Source(s)		
	space under the jurisdiction of the Recreation and Park Commission during the period from one hour after sunrise to one hour before sunset, at any time of the year.	Sections 295 and 146		
	A project could also have a significant effect if it were to cast shadow so that direct sunlight was not maintained on named sidewalks in the downtown C-3 districts as defined in San Francisco Planning Code Section 146.			
Utilities	A significant impact would occur if the project would conflict with wastewater treatment requirements of the Bay Area Regional water Quality Control Board or require or result in the construction of: new water or wastewater treatment facilities or new storm water drainage facilities the construction of which would cause significant environmental effects. A significant impact would also occur if there were not sufficient water, wastewater treatment or landfill facilities available to serve the projects needs.	Derived from State CEQA Guidelines, Appendix G		
Energy	A significant impact would occur if the project would encourage activities which result in the use of large amounts of fuel, water or energy; or use fuel, water, or energy in a wasteful manner.	Derived from State CEQA Guidelines, Appendix G		
Geology and Seismicity	A significant impact would occur if the project would expose people or structures to major geologic hazards such as rupture of a known earthquake fault, strong seismic ground-shaking, liquefaction or landslides. A significant impact would also occur if the project resulted in substantial soil erosion, loss of topsoil or a substantial change in the topography of any unique geologic or physical features or if it were located on unstable or expansive soils so that there were substantial risks to life or property.	State CEQA Guidelines, Appendix G.		
Hydrology and Water Quality	A significant impact would occur if the project would violate any water quality standards or waste discharge requirements, substantially change the existing drainage patterns, create or contribute substantially to runoff water that exceeds the existing or planned stormwater system or cause substantial flooding, erosion, or siltation, or would substantially degrade water quality, or would substantially degrade or deplete ground water resources.	Derived from State CEQA Guidelines, Appendix G		
Biological Resources	A project would have significant impact if there were a substantial adverse effect, either directly or through habitat modifications, on any species identified as a candidate, sensitive, or special status species in local or regional plans, policies, or regulations, or if there would be a substantial adverse effect on any riparian habitat or other sensitive natural community identified in local or regional plans, policies, regulations or by the California Department of Fish and Game or U.S. Fish and Wildlife Service.  A significant impact would also occur if the project were to substantially conflict with any local policies or ordinances protecting biological resources, such as natural areas or policies of the Open Space/Recreation Element or with the provisions of an adopted Habitat Conservation Plan, Natural Community Conservation Plan, or other approved local, regional, or state habitat conservation plan.	State CEQA Guidelines, Appendix G		
Hazards /Hazardous Materials	A significant impact would occur if the project would create a potential public health hazard involving the transport, use, production, or disposal of materials which pose a hazard to people or animal or plant	State CEQA Guidelines, Appendix G; City and County		

	TABLE 7-1					
	CEQA SIGNIFICANCE CRITERIA					
Impact Category						
	populations in the area affected, or if the project would emit hazardous emissions or handle hazardous or acutely hazardous materials, substances, or waste within one-quarter mile of an existing or proposed school, or be located on a site which is included on a list of hazardous materials sites compiled pursuant to Government Code 65962.5 or within the area in San Francisco identified pursuant to Article 20 of the S.F. Health Code (Maher Area) and, as a result, would create a significant hazard to the public or the environment.	of San Francisco Health Code				
	A significant impact would also occur if the project would impair implementation of or physically interfere with an adopted emergency response plan or emergency evacuation.					
Air Quality	A significant impact would occur if the project would violate any ambient air quality standard (NAAQS or CAAQS) or obstruct implementation of the current BAAQMD Clean Air Plan, increase the number or frequency of violations of air quality standards, contribute substantially to an existing or projected air quality violations, expose sensitive receptors to substantial pollutant concentrations or cause objectionable odors affecting a substantial number of people.	State CEQA Guidelines, Appendix G; US EPA; BAAQMD				
Noise and Vibration	A significant impact would occur if the project would create a substantial permanent increase in the ambient noise levels above levels common and accepted in urban areas resulting in the exposure of people to noise levels in excess of local noise ordinance established standards and affect the use or enjoyment of nearby areas. A noise increase of 10 db is perceived as a doubling of noise, and is generally considered substantial.  A significant impact would occur if the project would expose people to excessive and intrusive	State CEQA Guidelines, Appendix G				
	a significant impact would occur if the project would expose people to excessive and intrusive groundborne vibration or a groundborne noise level substantially affecting adjacent land uses. A vibration level of 75 VdB is generally considered intrusive for residential land uses.  A significant impact would also occur if the project were to expose people to existing excessive ambient noise levels in the project vicinity.					
Construction Period Effects	Construction impacts on traffic, transit, noise, air quality, and the visual environment would generally not be considered significant since construction-related changes are by their nature temporary. A significant impact would occur only if temporary effects substantially affected accessibility to an area for a long period of time, or posed a severe health or safety threat.	San Francisco Planning Department; State CEQA Guidelines, Section 15382				
Source: San Francisco Pl	anning Department					

### 7.2 FINDINGS OF SIGNIFICANCE

A summary of the environmental impacts associated with the implementation of the Project are summarized in Table 7-2. A determination as to the significance of the impacts and the mitigation measures and improvement measures recommended to reduce Project impacts are also identified. The detailed discussion of impacts and mitigation measures is included in Chapter 3.0, Transportation and Chapter 5.0, Environmental Consequences and Mitigation Measures.

All of the significant environmental impacts identified can be mitigated to a less-than-significant level except those related to traffic, residential and small business displacement, archaeological resources, and historical resources. These are summarized in Section 7.3.

#### 7.3 SIGNFICANT ENVIRONMENTAL EFFECTS WHICH CAN NOT BE AVOIDED

# 7.3.1 TRAFFIC (CONGESTION)

Under the No Project/TSM Alternative, traffic congestion and delays would increase at all of the five intersections analyzed. The Third/King and Fourth/Harrison-Streets intersections would degrade from LOS D to LOS E, the Fourth/King Streets intersection would continue to operate at LOS E, and Sixth/Brannan Streets intersection would experience increased delays at LOS F in the a.m. peak hour. In the p.m. peak hour, the Third/King, Fourth/King, and Sixth/Brannan Streets intersections would continue to operate at LOS F. Under all Build Alternatives, the Third/King, Fourth/King, and Sixth/Brannan Streets intersections would operate at LOS F in the a.m. or p.m. peak hours. The Project would have a cumulatively considerable contribution to the 2030 adverse cumulative impact at the following locations: Sixth/Brannan Streets intersection for Alternative 2; and Third/King, and Fourth/King for Alternatives 3A and 3B, and Fourth/Harrison Streets intersections for Alternative 3A and 3B (see Tables E-12 and E-13 in Appendix E). This determination was based on the examination of traffic volumes for the traffic movements which determine overall LOS intersection performance.

For Alternative 2, two-three of the five intersections analyzed would operate at LOS E or F conditions for Cumulative 2030 conditions during the a.m. peak hour and three of the five intersections analyzed would operate at LOS E or F conditions for Cumulative 2030 conditions during the p.m. peak hour. There would be a project-specific significant traffic impact at the Third/King intersection compared to No Project/TSM conditions due to a deterioration of LOS from D to F for the a.m. peak hour. The Project's share of future traffic growth at the Sixth/Brannan Streets intersection would constitute a cumulatively considerable contribution to adverse 2030 cumulative traffic conditions for the p.m. peak hour. Alternative 2 contributions to adverse cumulative conditions were found to be significant, in particular, as under Alternative 2 project-related traffic would constitute substantial percentages for

critical volume movements that would operate with adverse conditions. As project-related traffic would represent a

TABLE 7-2
SUMMARY OF ENVIRONMENTAL IMPACTS

Environmental Area/Impacts	Alternative 1 -No Project/TSM	Alternative 2 - EIS/EIR Enhanced Alignment	Alternative 3A - Fourth/Stockton Alignment Option A	Alternative 3B - Fourth/Stockton Alignment Option B
TRANSPORTATION Transit Construction	No construction impacts.	Less-than-Significant Impact:  1. Temporary reduction in traffic lanes on King, Third, Fourth, Harrison, Kearny, Geary, and Stockton Streets during construction would disrupt transit operations.  2. F-line service would be temporarily disrupted for the subway crossing of Market Street.  3. Rerouting of the 30-Stockton and 45-Union/Stockton trolley bus lines would likely be required.  Improvement Measures:  1. DPT will develop detour routes for all non-transit related traffic to minimize the construction disruption to transit.  2. Overhead wires for the 30-Stockton and the 45-Union/Stockton lines will be temporarily relocated or reconstructed to alternative routes where feasible or motor coaches would be temporarily substituted on alternative routes.	Less-than-Significant Impact: Same as Alternative 2, except: 1. Reduction in traffic lanes would not occur on Third, Harrison, Kearny, or Geary Streets 2. Buses would be temporarily rerouted to the west side of Fourth Street. 3. The bus stop at the southwest corner of Fourth and Howard Streets would be temporarily relocated. 4. Construction of a TBM retrieval shaft near Washington Square would require temporary relocation of bus stops for the 30-Stockton and 45-Union/Stockton and possible temporary shifting of overhead wires to accommodate continued transit service. 5. Excavation of the construction shaft under the I-80 freeway between Bryant and Harrison Streets would also impact Golden Gate Transit bus operations. 6. Temporary disruption to BART service could occur	Less-than-Significant Impact: Same as Alternative 3A, except: 1. The overall project duration of construction would be .5 years shorter. 2. The bus stop at the southwest corner of Fourth and Howard Streets would not need to be relocated. 3. The BART entry at One Stockton Street would need to be closed temporarily during construction. Improvement Measures: Same as Alternative 2-3A.

Environmental Area/Impacts	Alternative 1 -No Project/TSM	Alternative 2 - EIS/EIR Enhanced Alignment	Alternative 3A - Fourth/Stockton Alignment Option A	Alternative 3B - Fourth/Stockton Alignment Option B
		3. SFMTA will provide signing related to transit changes in Chinese as well as English.	Improvement Measures: Same is Alternative 2, except SFMTA would coordinate with TJPA and GGBHTD to minimize construction impacts on Golden Gate Transit. SFMTA would stage excavation shaft construction and utility relocation to maintain access to the bus storage facility by Golden Gate buses and work with GGBHTD to develop bus detour routing plans for continued access. Access to the construction shaft would be scheduled to avoid conflict with the active bus periods.  MTA and BART will prepare and enter into a Station Improvement Coordination Plan to include construction management procedures and processes to address any and all construction and operational impacts resulting from the tuneel boring. MTA will also coordinate with BART to develop bus bridges, if needed, public outreach, and other programs to minimize impacts to transit riders during construction.	
Operation/Cumulative	Less-than-Significant Impact:	Less-than-Significant Impact:	Less-than-Significant Impact:	Less-than-Significant Impact:

Environmental Area/Impacts	Alternative 1 -No Project/TSM	Alternative 2 - EIS/EIR Enhanced Alignment	Alternative 3A - Fourth/Stockton Alignment Option A	Alternative 3B - Fourth/Stockton Alignment Option B
	1. Muni Metro rail service on the Embarcadero and the 9AX San Bruno express buses are projected to experience capacity issues by 2030. The capacity constraints on the Embarcadero rail line between Market Street and Folsom Street would preclude capacity improvements for the rail service.  2. Surface transit travel times would increase as a result of increased congestion on streets.  Improvement Measure:  Muni will monitor ridership levels and modify service plans to increase transit capacity as ridership demand warrants.	The Central Subway rail service and the 9AX/BX San Bruno express buses are projected to experience capacity issues by 2030.  Improvement Measure: Same as Alternative 1.	Same as Alternative 2, except the Powell Street Station may also experience capacity issues at the concourse level due to increased passenger activity at the northeast end of the station.  Improvement Measure:  Same as Alternative 2, except the MTA and BART will prepare and enter into a Station Improvement Coordination Plan for the Powell Street Station that will provide for, at a minimum, implementation of allocation of cost for any station infrastructure improvements necessary to maintain pedestrian safety and a pedestrian level of service of D or better at the Powell Street Station as a result of the Central Subway Project.	1. The Central Subway rail service and the 9AX San Bruno Express are is-projected to experience capacity issues by 2030.  2. The Powell Street Station may also experience capacity issues at the concourse level due to increased passenger activity at the northeast end of the station.  Improvement Measure:  Same as Alternative-2, 3A.
Traffic Construction	No construction impacts.	Less-than-Significant Impact:  1. Temporary reduction in traffic lanes on King, Third, Fourth, Harrison, Kearny, Geary, and Stockton Streets during construction would disrupt traffic flows.  2. The subway crossing of Market Street would disrupt traffic.  Improvement Measures:  DPT will develop detour routes for all non-transit related traffic	Less-than-Significant Impact: Temporary reduction in traffic lanes on Fourth and Stockton Streets during construction would disrupt traffic flows.  Improvement Measures: Same as Alternative 2.	Less-than-Significant Impact: Same as Alternative 3A, except the overall duration would be 0.5 years shorter.  Improvement Measures: Same as Alternative 2.

Environmental Area/Impacts	Alternative 1 -No Project/TSM	Alternative 2 - EIS/EIR Enhanced Alignment	Alternative 3A - Fourth/Stockton Alignment Option A	Alternative 3B - Fourth/Stockton Alignment Option B
		to minimize the construction		

Environmental Area/Impacts	Alternative 1 -No Project/TSM	Alternative 2 - EIS/EIR Enhanced Alignment	Alternative 3A - Fourth/Stockton Alignment Option A	Alternative 3B - Fourth/Stockton Alignment Option B
		disruption to traffic.		
Operation/Cumulative	Significant Impacts:	Significant Impacts:	Significant Impacts:	Significant Impacts:
	Increases in traffic congestion and delays would occur in 2030 at all of the five intersections evaluated as a result of cumulative traffic growth. Third/King (a.m. peak only), Streets intersection would degrade from LOS E to LOS F in the a.m. peak hour and would continue to operate at LOS F in the p.m. peak hour. Fourth/King, and Sixth/Brannan Streets intersections would continue to operate at LOS E or F conditions in the a.m. and p.m. peak hours. The intersection of Fourth and Harrison Streets would degrade from LOS B to LOS E when compared to the existing conditions.  Mitigation Measure: Restriping the southbound curb lane of Fourth Street to accommodate a shared through/right turn lane to Harrison Street would mitigate the impacts to LOS B resulting in a less than significant impact. Harrison Street would mitigate the impacts to LOS B resulting in a less than	Increases in traffic congestion and delays would occur in 2030 at three out of the five intersections evaluated. The Project would have a significant traffic impact at the Third/King Streets intersection in the a.m. peak hour due to degradation in LOS from DE to F when compared to the No Project/TSM Alternative and a cumulatively considerable contribution to the cumulative traffic impacts at the Sixth/Brannan Streets intersection during the p.m. peak hour in 2030.  Significant environmental effects which can not be avoided: The traffic impacts at Third/King and Sixth/Brannan Streets intersections could not be reasonably mitigated to a less-than-significant level.	Increases in traffic congestion and delays would occur in 2030 at three out of the five intersections evaluated. The Project would have a significant traffic impact at the Third/King Streets intersection in the a.m. peak hour due to a degradation in LOS from D-E to F and at the Fourth/Harrison Streets intersection in the p.m. peak hour due to a degradation in LOS from C to E when compared to the No Project/TSM Alternative. This alternative would have a cumulatively considerable contribution to the adverse cumulative traffic impacts at the King Street intersections with Third and Fourth Streets and the Fourth/Harrison Streets intersection during the p.m. peak hour in 2030.  Mitigation Measure:  Restriping the southbound curb lane of Fourth Street to accommodate a shared through/right-turn lane to Harrison Street would mitigate the impacts to LOS B resulting in a less-than-significant	1. Same as Alternative 3A, except the Project would also have a significant impact at the Fourth/Harrison Streets intersection during the a.m. peak hour when compared to the No Project/TSM Alternative and a cumulatively considerable impact on the cumulative traffic impacts at the King Street and Third Streets intersection during a.m. peak hour and the Fourth/Harrison Streets intersection during the p.m. peak hour in 2030.  2. In addition, the portal at Fourth Street under I-80 may restrict access to the proposed bus storage facility at Perry Street and large truck movements onto Stillman Street.  Mitigation Measures:  Same as Alternative 3A, in addition SFMTA will explore options design modifications to the portal location with Caltrans, the TJPA and Golden Gate Transit that will permit bus access to Perry Street and truck access to Stillman Street that will to-reduce the impacts to

Environmental Area/Impacts	Alternative 1 -No Project/TSM	Alternative 2 - EIS/EIR Enhanced Alignment	Alternative 3A - Fourth/Stockton Alignment Option A	Alternative 3B - Fourth/Stockton Alignment Option B
	significant impact.		impact.	a less-than-significant level.

Environmental Area/Impacts	Alternative 1 -No Project/TSM	Alternative 2 - EIS/EIR Enhanced Alignment	Alternative 3A - Fourth/Stockton Alignment Option A	Alternative 3B - Fourth/Stockton Alignment Option B
	Significant environmental effects which can not be avoided:  None of the remaining traffic impacts could be reasonably mitigated. The traffic impacts at Third/King, Fourth/King, and Sixth/Brannan Streets intersections could not be reasonably mitigated to a less-than-significant level.		Significant environmental effects which can not be avoided: The traffic impacts at the Third/King and Fourth/King Streets intersections could not be reasonably mitigated to a less- than-significant level.	Significant environmental effects which can not be avoided: Same as Alternative 3A.
Freight and Loading Construction	No construction impacts.	Less-than-Significant Impact:  1. During construction, temporary disruption to truck traffic flow and removal of onstreet loading zones adjacent to construction work areas would occur along the Corridor on King, Third, Fourth, Harrison, Kearny, Geary, and Stockton Streets.	Less-than-Significant Impact: Same as Alternative 2, except there would be no loss of onstreet loading zones on King, Third, Harrison, Kearny, or Geary Streets.  Improvement Measures: Same as Alternative 2.	Significant Impacts: Cumulative construction impacts could occur on the block bounded by Perry, Third, Stillman, and Fourth Streets due to sequential construction of the I-80 retrofit, Golden Gate Transit bus storage facility, and the Central Subway projects.
		Improvement Measures; 1. DPT will develop detour routes for all non-transit related traffic to minimize the construction disruption to traffic. 2. Immediately adjacent to the construction zones, a portion of the curb parking should be converted to short-term truck		Mitigation Measures:  DPT will work with the property and business owners on Perry and Stillman Streets to develop temporary detour routes for traffic to maintain property access during construction.  With the implementation of this mitigation measure, the

Environmental Area/Impacts	Alternative 1 -No Project/TSM	Alternative 2 - EIS/EIR Enhanced Alignment	Alternative 3A - Fourth/Stockton Alignment Option A	Alternative 3B - Fourth/Stockton Alignment Option B
		loading zones to facilitate delivery of goods to nearby businesses.		construction freight and loading impacts on this block would be mitigated to a less-than-significant level.
				Less-than-Significant Impact: Same as Alternative 3A.  Improvement Measures: Same as Alternative 2.
Operation/Cumulative	Less-than-Significant Impact: The increase in traffic volumes is expected to impact all traffic flows, but would not disproportionately affect truck traffic.  Improvement Measures: No improvement measures are proposed.	Less-than-Significant Impact: Permanent removal of approximately 10 or 11 on-street loading spaces (3 on Third, Street, 2 on Fourth Street, and 5 or 6 near Union Square Station) would occur.  Improvement Measures; During final design, new locations for off-street loading should be identified along Third and Fourth Streets, which may displace on-street parking.	Less-than-Significant Impact: Permanent removal of some onstreet loading spaces on Fourth Street, 5 or 6 near Union Square Station, and two spaces on Stockton Street between Clay and Washington Streets would occur.  Improvement Measures; During final design, new locations for off-street loading should be identified along Fourth Street or on Brannan Street for the 601 Lofts Building, which may displace on-street parking.	Less-than-Significant Impact:  1. Permanent removal of some on-street loading spaces on Fourth Street and four spaces on Stockton Street between Washington and Jackson Streets would occur.  2. The access to Stillman Street for larger trucks would be restricted under this alternative due to the portal location.  Improvement Measures;  Same as Alternative 2, except SFMTA will explore with the TJPA and Golden Gate Transit options that will permit truck access to Stillman Street.
Parking Construction	No construction impacts.	Less-than-Significant Impact:  1. All on-street parking would be temporarily prohibited in construction zones.	Less-than-Significant Impact: Less than Alternative 2 because less surface disruption with TBM.	Less-than-Significant Impact: Same as Alternative 3A.  Improvement Measures;

Environmental Area/Impacts	Alternative 1 -No Project/TSM	Alternative 2 - EIS/EIR Enhanced Alignment	Alternative 3A - Fourth/Stockton Alignment Option A	Alternative 3B - Fourth/Stockton Alignment Option B
		2. Use of the SXM would mean sequential loss of parking on a block by block basis along the	Improvement Measures;	Same as Alternative 2.

Environmental Area/Impacts	Alternative 1 -No Project/TSM	Alternative 2 - EIS/EIR Enhanced Alignment	Alternative 3A - Fourth/Stockton Alignment Option A	Alternative 3B - Fourth/Stockton Alignment Option B
		Corridor.  Improvement Measures;  1. During construction, signs denoting alternative parking areas would be placed upstream of the construction zone.  2. Retained parking spaces should be designated for short-term and freight loading purposes.	Same as Alternative 2.	
Operation/Cumulative	No operation or cumulative impacts.	Less-than-Significant Impact: This alternative would eliminate 111 on-street parking spaces and 59 off-street parking spaces.  Improvement Measures; No improvement measures are proposed.	Less-than-Significant Impact: This alternative would eliminate 29 on-street parking spaces and 29 off-street parking spaces.  Improvement Measures; No improvement measures are proposed.	Less-than-Significant Impact: This alternative would eliminate 82 on-street parking spaces for the semi-exclusive option and 8179 spaces for the mixed-flow option and 59 off-street parking spaces. An additional 3 spaces may be removed on the north side of Ellis Street to accommodate emergency exiting.  Improvement Measures; No improvement measures are proposed.
Pedestrians Construction	No construction impacts.	<ul> <li>Less-than-Significant Impact:</li> <li>1. Sidewalks on one side of the street would be temporarily closed during excavation of each of the subway stations.</li> <li>2. The west sidewalk of Stockton Street would be closed during the entire construction period adjacent to the Union Square and Chinatown stations.</li> </ul>	Less-than-Significant Impact: Same as Alternative 2.  Improvement Measures: Same as Alternative 2.	Less-than-Significant Impact: Same as Alternative 2, except that the west sidewalk on Stockton Street would be closed only during construction of the Chinatown Station Improvement Measures; Same as Alternative 2.

Environmental Area/Impacts	Alternative 1 -No Project/TSM	Alternative 2 - EIS/EIR Enhanced Alignment	Alternative 3A - Fourth/Stockton Alignment Option A	Alternative 3B - Fourth/Stockton Alignment Option B
		Improvement Measures; During excavation of subway stations, access to adjacent businesses should be maintained on the existing sidewalk or via temporary ADA compliant access ways.		
Operation/Cumulative	No operation or cumulative impacts	Less-than-Significant Impact: Sidewalk widths would be reduced adjacent to the Market Street and Union Square Stations.	Less-than-Significant Impact: Sidewalk widths would be reduced adjacent to the Moscone and Union Square/Market Street Stations.	Less-than-Significant Impact: Sidewalk widths on Geary Street would be reduced adjacent to the Union Square Station.
		Improvement Measures; 1. During final design, consideration should be given to widening the Stockton Street sidewalks near Union Square or reducing the width of the stairways and escalators.	Improvement Measures; Same as Alternative 2, except that consideration should also be given to securing an easement within the Moscone Center right-of-way to maintain	Improvement Measures; 1. During final design consideration should be given to ensure that stairways and escalators would not compete with sidewalk space for pedestrians.
		2. Elevator shafts should be located so as not to block the line of sight of motorists exiting the garage to maximize pedestrian safety.	a minimum sidewalk width adjacent to the Moscone Center on Fourth and Howard Streets at the station entrance.	2. Elevator shafts should be located so as not to block the line of sight of motorists exiting the garage to maximize pedestrian safety.
		3. During final design, elevators, escalators, and stairways should be located as close as possible to the primary circulation path to facilitate disabled access.		3. During final design, elevators, escalators, and stairways should be located as close as possible to the primary circulation path to facilitate disabled access.
Bicycles	No construction impacts.	Less-than-Significant Impact:	Less-than-Significant Impact:	Less-than-Significant Impact:
Construction		1. During construction, congestion on Third and Fourth	Same as Alternative 2 except:  1. There would be no Third	Same as Alternative 3A.
		Streets resulting from the temporary lane reduction could	Street traffic diversion related to	Improvement Measures;

Environmental Area/Impacts	Alternative 1 -No Project/TSM	Alternative 2 - EIS/EIR Enhanced Alignment	Alternative 3A - Fourth/Stockton Alignment Option A	Alternative 3B - Fourth/Stockton Alignment Option B
		divert traffic to Second and Fifth Streets, thereby impacting bicycle travel on Bicycle Routes # 11 and #19, respectively.	the Project.  2. There would be no disruption to Market Street at Third due to the shallow subway crossing.	Same as Alternative 2.
		2. Temporary diversion of traffic from Geary and Stockton Streets could impact bicycle travel, especially on Route #17.	Improvement Measures; Same as Alternative 2.	
		3. Construction of the subway crossing of Market Street could impact travel on Bicycle Route #50 along Market Street.		
		Improvement Measures; 1. During construction, it is recommended that every effort be made to maintain wide curb lanes to facilitate bicycle travel or to reroute bicycle travel to Second and Fifth Streets. 2. Implementation of the bicycle improvements proposed on Second and Fifth Streets would facilitate bicycle travel on these routes.		
Operation/Cumulative	No operation or cumulative impacts	Less-than-Significant Impact: Diversion of traffic from Third and Fourth Street resulting from increased congestion associated with the project implementation could permanently impact the proposed bicycle lanes along Second and Fifth Streets.	Less-than-Significant Impact: Diversion of traffic from Fourth Street, resulting from increased congestion associated with the project implementation could permanently impact the proposed bicycle lanes along Second and Fifth Streets.	Less-than-Significant Impact: Same as Alternative 3A.  Improvement Measures: Same as Alternative 2.
		Improvement Measures:	Improvement Measures:	

Environmental Area/Impacts	Alternative 1 -No Project/TSM	Alternative 2 - EIS/EIR Enhanced Alignment	Alternative 3A - Fourth/Stockton Alignment Option A	Alternative 3B - Fourth/Stockton Alignment Option B
		Implementation of the Second and Fifth Street bicycle projects are recommended to facilitate bicycle travel in South of Market.	Same as Alternative 2.	
Emergency Vehicle Access Construction	No construction impacts.	Less-than-Significant Impact:  1. Response times from Fire Station #8 along Third and Fourth Streets would be impacted by construction along Third and Fourth Streets for approximately 18 to 24 months.  2. Construction on the Union Square Station would affect response from Fire Station #1 times along Stockton Street for 12 to 18 months.  3. Temporary lanes closures on Stockton Street for the construction of the Chinatown Station may affect response times from Fire Station #2.  Improvement Measures;  1. DPT will develop alternative detour routes for all general traffic to minimize the construction disruption to traffic flows and emergency vehicles.  2. Contractor will be required to develop a site specific emergency access response plan as part of compliance with bid specifications.	Less-than-Significant Impact: Same as Alternative 2, except: 1. Construction would occur only on Fourth Street, not on Third Street and if the TBM were extracted in North Beach rather than in Chinatown, there would be one less week of potential disruption to Fire Station #2. 2. The following locations would have temporary disruption to emergency access: west side of Fourth Street between Clementina and Howard Streets; Moscone Center West at the northwest corner of Fourth and Howard Streets; east side of Stockton Street between Post and Ellis; west side of Stockton Street between O'Farrell and Ellis; and the southwest corner of Stockton and Clay Streets. Improvement Measures; Same as Alternative 2.	Less-than-Significant Impact: Same as Alternative 3A, except: 1. There would be no impacts at Moscone Center West. 2. No impacts on Stockton Street between Post and Maiden Lane. 3. Access to the west side of Stockton Street between Washington and Jackson Streets would be restricted.  Improvement Measures; Same as Alternative 2.
Operation/Cumulative	No operation or cumulative impacts	Less-than-Significant Impact: The introduction of a single-track	Less-than-Significant Impact: Same as Alternative 2, except	Less-than-Significant Impact: Same as Alternative 3A, except

Environmental Area/Impacts	Alternative 1 -No Project/TSM	Alternative 2 - EIS/EIR Enhanced Alignment	Alternative 3A - Fourth/Stockton Alignment Option A	Alternative 3B - Fourth/Stockton Alignment Option B
		median in the middle of Fourth Street would require fire trucks exiting Fire Station #8 on Bluxome Street to cross the entire trackway to travel contra-flow on Fourth Street.  Improvement Measures; DPT will be upgrading traffic signals with emergency vehicle preemption equipment in order to minimize the emergency response time and improve signal operations.	there would be a double-track median to cross in Fourth Street.  Improvement Measures; Same as Alternative 2.	the trackway would be about 3 feet wider than under Alternative 2 and with two-way operation on Fourth Street, there would be no contra-flow travel.  Improvement Measures; Same as Alternative 2.
LAND USE Construction	No construction impacts.	Less-than-Significant Impact: Construction would not cause a change in land use patterns or neighborhood character, but would temporarily disrupt access to the adjacent uses as described under Transportation.  Improvement Measures: Public information programs and signage will be used to minimize impacts to adjacent land uses during construction.	Less-than-Significant Impact: Same as Alternative 2, but would have a lesser area of surface disruption.  Improvement Measures: Same as Alternative 2.	Less-than-Significant Impact: Same as Alternative 3A, except that the surface area of disruption would be greater than under Alternative 3A and an amendment of Planning Code would be required to allow the demolition of residential apartment units.  Improvement Measures: Same as Alternative 2.
Operation/Cumulative	No operation or cumulative impacts.	Less-than-Significant Impact: Minor changes to land use or neighborhood character would be associated with the new station that would be built in the street (Third Street) or off-street for the subway sections as demolition of	Less-than-Significant Impact: Same as Alternative 2, except the Moscone Station would also replace a gas station.	Less-than-Significant Impact: Same as Alternative 3A.

Environmental Area/Impacts	Alternative 1 -No Project/TSM	Alternative 2 - EIS/EIR Enhanced Alignment	Alternative 3A - Fourth/Stockton Alignment Option A	Alternative 3B - Fourth/Stockton Alignment Option B
		one building in Chinatown would be required.		
SOCIOECONOMIC (POPULATION AND HOUSING) Construction	No construction impacts.	Less-than-Significant Impact: The Project would create temporary construction-related jobs that would not be expected to have a substantial effect on the regional population.	Less-than-Significant Impact: Same as Alternative 2.	Less-than-Significant Impact: Same as Alternative 2, except an amendment of Planning Code would be required to allow the demolition of residential apartment units.
Operation/Cumulative	Less-than-Significant Impacts:  1. Lack of transit investment could result in long-term degradation of mobility in the Corridor, but would not be expected to have a major affect on planned employment and population growth.	Significant Impacts: Acquisition of one parcel for the Chinatown Station would cause the displacement of 10 small businesses and one or two residential units in a predominantly minority and low income neighborhood.—All displaced residents would be relocated.  Mitigation Measures: Redevelop the Chinatown Station site with affordable housing units above the station and ground floor retail where possible.  Significant environmental effects which can not be avoided: The construction of new affordable housing units/ground floor retail would not mitigate to a less-than-significant level the disruption to existing residents and-small businesses associated with the temporary dislocation as	Significant Impacts: Same as Alternative 2.  Mitigation Measures: Same as Alternative 2.  Significant environmental effects which can not be avoided: Same as Alternative 2.  Less-than-Significant Impacts: Same as Alternative 2, except: 1. Alternative 3A would displace only 29 public offstreet parking spaces. 2. Would require acquisition of an additional parcel for the Moscone Station causing the displacement of one business. 3. Would not result in the displacement of subsurface basement uses along Market Street.	Significant Impacts: Acquisition of one parcel for the Chinatown Station would cause the displacement of 8 small businesses and 17 residential units in a predominantly minority and low income neighborhood.  Mitigation Measures: Same as Alternative 2, except the loss of affordable housing would not mitigate to a less-than significant level the disruption to existing residents as well as businesses.  Significant environmental effects which can not be avoided: Same as Alternative 2.  Less-than-Significant Impacts: Same as Alternative 2, except:  1. The Project would require the

Environmental Area/Impacts	Alternative 1 -No Project/TSM	Alternative 2 - EIS/EIR Enhanced Alignment	Alternative 3A - Fourth/Stockton Alignment Option A	Alternative 3B - Fourth/Stockton Alignment Option B
		new units are constructed  Less-than-Significant Impacts:  1. The Project would create 40 new jobs that would not be expected to have a long-term major impact on the employment or population characteristics of the city or the region.  2. The Project would require the acquisition of 4 easements and the displacement of 30 private and 29 public off-street parking spaces.  3. The greatest amount of business and residential displacement would occur in the Chinatown neighborhood, but the neighborhood would receive increased accessibility as called for in the Project Purpose & Need.  4. There would be displacement of subsurface basement uses along Stockton Street at the Union Square Station and along Market Street between the Powell and Montgomery Street BART Stations.  Improvement measures:  No improvement measures would be required as acquisition and relocation activities would follow the Uniform Relocation Act and eminent domain law.	Improvement measures: Same as Alternative 2.	acquisition of 2 easements and the displacement of 59 public off-street parking spaces.  3. Would not result in the displacement of subsurface basement uses along Market Street.  Improvement measures:  Same as Alternative 2.

Environmental Area/Impacts	Alternative 1 -No Project/TSM	Alternative 2 - EIS/EIR Enhanced Alignment	Alternative 3A - Fourth/Stockton Alignment Option A	Alternative 3B - Fourth/Stockton Alignment Option B
COMMUNITY FACILITIES Construction	No construction impacts.	Less-than-Significant Impacts:  1. Construction of this alternative could temporarily disrupt access to community facilities and parks along the Corridor (Union Square and Willie "Woo Woo" Wong Playground).  2. Lane closures during construction could affect emergency vehicle access time, particularly for Fire Station #8 which is located on Bluxome Street off of Fourth Street.  3. Station construction at Union Square and Chinatown Stations and adjacent to Yerba Buena Gardens would result in temporary noise and dust impacts for park users, which would be minimized by adherence to noise regulations.  4. Emergency access and circulation could be temporarily disrupted on streets leading to construction sites.  Improvement Measures:  1. Pedestrian access would be maintained to all community facilities, parks, and recreation areas during construction.  2. Traffic detours will be put in place to minimize disruption to traffic and public transit along the	Less-than-Significant Impacts: Impacts would be less than those identified for Alternative 2 as Third, Harrison, Kearny, and Geary Streets would not be disrupted. The use of the TBM would result in less surface disruption than would occur under the surface excavation method used in Alternative 2.  Improvement Measures:  Same as Alternative 2.	Less-than-Significant Impacts: Impacts same as Alternative 2, except the impacts would not occur for Willie "Woo Woo" Wong Playground. Construction impacts would occur at the Gordon Lau Elementary School.  Improvement Measures: Same as Alternative 2, except no noise wall would be required at Willie "Woo Woo" Wong Playground.

Environmental Area/Impacts	Alternative 1 -No Project/TSM	Alternative 2 - EIS/EIR Enhanced Alignment	Alternative 3A - Fourth/Stockton Alignment Option A	Alternative 3B - Fourth/Stockton Alignment Option B
		Corridor.  3. Noise limits will be included in the specifications to ensure that construction is in compliance with City regulations.  4. A temporary noise wall will be constructed east of the Chinatown Station site to minimize noise and dust impacts to the Willie "Woo Woo" Wong Playground during construction.  5. Use of a uniform police officer or traffic control officer, paid for by MTA, at construction sites could facilitate traffic flows.		
Operation	Less-than-Significant Impacts:  1. Lack of transit investment could result in long-term degradation of mobility in the Corridor, but would not be expected to have a major affect on access to community facilities, parklands, or recreational facilities or cause major impedance for emergency response times.	Less-than-Significant Impacts:  1. The placement of vent shafts and station entries and elevators in Union Square Plaza would permanently remove 1,517 square feet of open space for transportation purposes.  2. Pedestrian traffic to and from the Union Square plaza would be increased as would pedestrian traffic on Hang Ah Alley.  Improvement Measures:  1. During the final design, minimize the footprint of station entrances in Union Square plaza and locate them in such a manner as to minimize disruption to park users.  2. Design subway entrances so	Less-than-Significant Impacts: Same as described for Alternative 2, except improvements to the existing Powell Street Station, as needed for the connection to the UMS Station, will be addressed in cooperation with BART during final design of the station connections. This will include assessment and, if necessary, implementation of improvements to the existing vertical circulation, platform capacity, lighting, ventilation system, fire suppression system and way-finding. The emergency ventilation system for the UMS shall be designed and operating procedures written/revised and tested to ensure that the UMS and Powell	Less-than-Significant Impacts: Same as Alternative 2 3A, except that only 1,690 square feet of open space would be permanently removed for transportation purposes in Union Square. The vent shafts would be located in the Ellis/O'Farrell garage rather than in Union Square. Access to the Union Square/Market Street Station would be from Geary Street and would not result in increased pedestrian traffic through the plaza and access to and from Willie "Woo Woo" Wong Playground would not be impacted.  Improvement Measures: Same as Alternative 2, except

Environmental Area/Impacts	Alternative 1 -No Project/TSM	Alternative 2 - EIS/EIR Enhanced Alignment	Alternative 3A - Fourth/Stockton Alignment Option A	Alternative 3B - Fourth/Stockton Alignment Option B
		they are visually integrated with the existing park design.  3. Ensure subway entrances are maintained by MTA on a regular basis to keep them free of litter and graffiti in perpetuity.  4. The secondary access to the Chinatown Station could be closed to minimize impacts to Hang Ah Alley.	Street Station emergency ventilation systems do not adversely affect each other during an emergency event or system test.  Improvement Measures: Same as described for Alternative 2.	closure of Hang Ah Alley would not be relevant.
Cumulative	Same as operation impacts described above for Alternative 1.	Less-than-Significant Impacts. Growth in the Study Area in conjunction with increased access could place increased demands on community facilities, parks, and recreation facilities.	Less-than-Significant Impacts. Same as Alternative 2.	Less-than-Significant Impacts. Same as Alternative 2.
CULTURAL RESOURCES Archaeological Construction	No construction impacts.	Significant Impacts:  1. One known prehistoric archaeological resource (CA-SFR-2) may be impacted as a result of construction trenching on Third Street, between Folsom and Bryant Streets.  2. At least 14 locations were identified in this alignment as sensitive for the presence of prehistoric archaeological resources.  3. Six locations where historical archaeological resources might be uncovered were identified in the alignment.  Mitigation Measures:	Significant Impacts:  1. At least 6 locations were identified in this alignment as sensitive for the presence of prehistoric archaeological resources.  2. One known historical archaeological resource (CA-SFR-137H) may be impacted as a result of the placement of a construction yard in this alignment.  3. Fifteen locations where historical archaeological resources might be uncovered were identified in the alignment.  Mitigation Measures:	Significant Impacts: Same as Alternative 3A, except 13 locations have been identified along the alignment, where historical archaeological resources may be uncovered during construction.  Mitigation Measures: Same as Alternative 2.
		1. Consistent with the SHPO	mingation measures:	

Environmental Area/Impacts	Alternative 1 -No Project/TSM	Alternative 2 - EIS/EIR Enhanced Alignment	Alternative 3A - Fourth/Stockton Alignment Option A	Alternative 3B - Fourth/Stockton Alignment Option B
		Programmatic Agreement and the MOU with the City, MTA would work with a qualified archaeologist to ensure that all state and federal regulations regarding Native American concerns are enforced.	Same as Alternative 2.	
		2, Limited subsurface testing in identified archaeologically sensitive areas shall be conducted once an alignment has been selected.		
		3. During construction, archaeological monitoring shall be conducted in those sections of the alignment identified in the HCASR and through preconstruction testing as moderately to highly sensitive for prehistoric and historic-era archaeological deposits.		
		4. Upon completion of archaeological field investigations, a comprehensive technical report shall be prepared for approval by the San Francisco Environmental Review Officer and SHPO that describes the archaeological findings and interpretations in accordance with state and federal guidelines.		
		5. If unanticipated cultural deposits are found during subsurface construction, soil disturbing activities in the vicinity of the find shall be halted until a qualified archaeologist can		

Environmental Area/Impacts	Alternative 1 -No Project/TSM	Alternative 2 - EIS/EIR Enhanced Alignment	Alternative 3A - Fourth/Stockton Alignment Option A	Alternative 3B - Fourth/Stockton Alignment Option B
		assess the discovery and make recommendations for evaluation and appropriate treatment in keeping with adopted regulations and policies.		
		Significant environmental effects which can not be avoided:  There is no absolute assurance that the impacts to archaeological resources can be mitigated to a less-than-significant level.		
Operation	No operational impacts.	No operational impacts.	No operational impacts.	No operational impacts.
Cumulative	No cumulative impacts.	No cumulative impacts.	No cumulative impacts.	No cumulative impacts.
Historic Architectural Resources Construction	No construction impacts.	Significant Impacts:  1, One historical architectural resource located at 814-828 Stockton Street that is contributory to the Chinatown Historic District would be demolished to construct the Chinatown Station. Removal of this building would have an adverse effect on the Historic District.  2. 34 historical architectural resources along the alignment could potentially be affected by temporary construction-related ground-borne vibration or visual impacts.	Significant Impacts: Same as Alternative 2, except 25 (34 if the North Beach Construction Variant is implemented) historical architectural resources have the potential for temporary construction effects from ground-borne vibration or visual disturbance.  Mitigation Measures: Same as Alternative 2.	Significant Impacts:  1, One historical architectural resource located at 933-949 Stockton Street that is contributory to the Chinatown Historic District would be demolished to construct the Chinatown Station. This would have an adverse effect on the Historic District.  2. 25 historical architectural resources along the alignment could potentially be impacted by construction-related ground-borne vibration and visual disturbance.
		Mitigation Measures: 1. Partial preservation of 814-		Mitigation Measures: Same as Alternative 2, except the historic resource is 933-949

Project/TSM	Alternative 2 - EIS/EIR Enhanced Alignment	Fourth/Stockton Alignment Option A	Fourth/Stockton Alignment Option B
	828 Stockton Street or incorporation of elements of 814-828 Stockton Street into the design of the new station building; salvage significant architectural features from the building for conservation into a historical display or exhibit in the new Chinatown station or in museums; and/or develop a permanent interpretive display for public use on the T-Third line cars or station walls.		Stockton Street.
	Significant environmental effects which can not be avoided: Implementation of these mitigation measures would not reduce the impacts to historical resources to a less-than-significant level; significant adverse impacts to historic resources and to the Historic District would occur.		
	Improvement Measures:  1. If the 814-828 Stockton Street building is demolished, perform a Historic American Buildings Survey/Historic American engineering Record documentation.  2. Pre-drilling for pile installation in areas that would employ seasont piles with		
		incorporation of elements of 814-828 Stockton Street into the design of the new station building; salvage significant architectural features from the building for conservation into a historical display or exhibit in the new Chinatown station or in museums; and/or develop a permanent interpretive display for public use on the T-Third line cars or station walls.  Significant environmental effects which can not be avoided: Implementation of these mitigation measures would not reduce the impacts to historical resources to a less-thansignificant level; significant adverse impacts to historic resources and to the Historic District would occur.  Improvement Measures:  1. If the 814-828 Stockton Street building is demolished, perform a Historic American Buildings Survey/Historic American engineering Record documentation.  2. Pre-drilling for pile	incorporation of elements of 814-828 Stockton Street into the design of the new station building; salvage significant architectural features from the building for conservation into a historical display or exhibit in the new Chinatown station or in museums; and/or develop a permanent interpretive display for public use on the T-Third line cars or station walls.  Significant environmental effects which can not be avoided: Implementation of these mitigation measures would not reduce the impacts to historical resources to a less-than-significant level; significant adverse impacts to historic resources and to the Historic District would occur.  Improvement Measures:  1. If the 814-828 Stockton Street building is demolished, perform a Historic American Buildings Survey/Historic American engineering Record documentation.  2. Pre-drilling for pile installation in areas that would employ seacant piles with

Environmental Area/Impacts	Alternative 1 -No Project/TSM	Alternative 2 - EIS/EIR Enhanced Alignment	Alternative 3A - Fourth/Stockton Alignment Option A	Alternative 3B - Fourth/Stockton Alignment Option B
		cut-and-cover areas would reduce the potential effects of vibration.  3. Vibration monitoring of historic structures adjacent to tunnels and portals will be specified in the construction documents to ensure that historic properties do not sustain damage during construction. Vibration impacts would be mitigated to a less-than-significant level. If a mitigation monitoring plan provides the following:  a. The contractor will be responsible for the protection of vibration-sensitive historic building structures that are within 200 feet of any construction activity.  b. The maximum peak particle vibration (PPV) velocity level, in any direction, at any of these historic structures should not exceed 0.12 inches/second for any length of time.  c. The Contractor will be required to perform periodic vibration monitoring at the closest structure to ground disturbing construction activities, such as tunneling and station excavation, using approved seismographs.  d. If at any time the construction activity exceeds this level, that activity will immediately be halted until such time as an		

Environmental Area/Impacts	Alternative 1 -No Project/TSM	Alternative 2 - EIS/EIR Enhanced Alignment	Alternative 3A - Fourth/Stockton Alignment Option A	Alternative 3B - Fourth/Stockton Alignment Option B
		alternative construction method can be identified that would result in lower vibration levels.		
Operation	No operational impacts.		Significant Impacts: Same as Alternative 2.  Mitigation Measures: Same as Alternative 2.  Significant environmental effects which can not be avoided: Same as Alternative 2.  Less-Than-Significant Impacts: Same as Alternative 2.  Improvement Measures: Same as Alternative 2.	Significant Impacts: Same as Alternative 2.  Mitigation Measures: Same as Alternative 2.  Significant environmental effects which can not be avoided: Same as Alternative 2.  Less-Than-Significant Impacts: Same as Alternative 2.  Improvement Measures: Same as Alternative 2.
		alter the plaza and parking garage, but would not be considered significant due to the recently redesigned landscape of		

Environmental Area/Impacts	Alternative 1 -No Project/TSM	Alternative 2 - EIS/EIR Enhanced Alignment	Alternative 3A - Fourth/Stockton Alignment Option A	Alternative 3B - Fourth/Stockton Alignment Option B
		Improvement Measures:  1. Potential visual impacts at Union Square and Chinatown Stations will be minimized through the use of design and architectural materials that would be compatible with the surrounding structures and landscape. All final designs for stations will be subject to Design Review by the City.  2. The design for each of the new stations will be reviewed by the Environmental Review Officer, the City Preservation Officer, and a historic architect hired by MTA for compliance with the Secretary of Interior's standards based on their compatibility with the character-defining features of each of the districts.		
Cumulative	No cumulative impacts.	No cumulative impacts.	No cumulative impacts.	No cumulative impacts.
VISUAL AND AESTHETIC RESOURCES Construction	No construction impacts.	Less-than-Significant Impacts: The presence of construction equipment at the Moscone, Union Square, and Chinatown Station locations would temporarily obstruct public views of these scenic landscapes and would temporarily change the streetscape along the Corridor.	Less-than-Significant Impacts: Same as Alternative 2, except the North Beach Construction Variant would introduce temporary visual impacts near Washington Square.  Improvement Measures: Same as Alternative 2.	Less-than-Significant Impacts: Same as Alternative 3A.  Improvement Measures: Same as Alternative 2.

Environmental Area/Impacts	Alternative 1 -No Project/TSM	Alternative 2 - EIS/EIR Enhanced Alignment	Alternative 3A - Fourth/Stockton Alignment Option A	Alternative 3B - Fourth/Stockton Alignment Option B
		Improvement Measures: 1. Construction staging areas and excavation sites will be screened from view during construction. 2. In visually sensitive landscapes, like Union Square and Chinatown, temporary screening or physical barriers (noise walls) around the station construction sites and shaded night lights are recommended to reduce the visual effects of construction equipment and to reduce glare.		
Operation/Cumulative	No operational or cumulative impacts.	Less-than-Significant Impacts:  1. The portals on Third and Fourth Street would introduce new visual elements on the streetscape that would be visible to motorists, pedestrians, and adjacent residents and businesses.  2. The station entrances at Moscone Station would be located in the Tehama Pedestrian Way and vent shafts along the southeast exterior of the Moscone Center; they would not detract from existing architecture or landscape features.  3. Utility cabinets would be installed along the east and west sides of the Mission and Third Street intersections and would be visible to pedestrians.  4. Station entrances and vent shafts for the Union Square	Less-than-Significant Impacts:  1. The portals on Fourth Street would introduce new visual elements on the streetscape that would be visible to motorists, pedestrians, and adjacent residents and businesses.  2. The station entrances and vent shafts at Moscone Station would be located at an off-street location. This would require the demolition of an existing gas station and construction of a station entrance and transit-oriented development in the future which would change the visual character at the southwest corner of Fourth and Clementina Streets.  3. Visual impacts for the Union Square/Market Street and the Chinatown Stations would be	Less-than-Significant Impacts:  1. By moving the portals on Fourth Street to under the freeway, the visual impacts to pedestrians and adjacent residents and businesses would be less than under Alternative 3A.  2. The station entrances and vent shafts at Moscone Station would be located at an off-street location. This would require the demolition of an existing gas station and construction of a station entrance and transitoriented development in the future which would change the visual character at the southwest corner of Fourth and Clementina Streets.  3. Station entrances for the Union Square Station would be

Environmental Area/Impacts	Alternative 1 -No Project/TSM	Alternative 2 - EIS/EIR Enhanced Alignment	Alternative 3A - Fourth/Stockton Alignment Option A	Alternative 3B - Fourth/Stockton Alignment Option B
		Station would be visible in the plaza from Maiden Lane and the east side of Stockton Street.  5. The demolition of an existing building to accommodate the Chinatown Station and the construction of a new station entrance and transit-oriented development in the future would visually change the street façade along Stockton Street and also the view from Willie "Woo Woo" Wong Playground.  6. There would be minor shading of the tennis courts at Willie "Woo Woo" Wong Playground, but would not be considered substantial in the context of the adjacent 4- and 6-story buildings.  Improvement Measures:  Station architectural treatment for the exterior façade in the visually sensitive Union Square and Chinatown station areas would be developed during preliminary and final design in consultation with the Planning, Recreation and Parks Departments, the Union Square Merchants Association, and the Chinatown Association.	the same as described for Alternative 2.  Improvement Measures: Same as Alternative 2.	visible in the plaza from Stockton and Geary Streets. Vent shafts would be extended above the roof of the Ellis/O'Farrell garage rather than be placed in Union Square and therefore would not be visible to pedestrians.  4. The demolition of an existing building to accommodate the Chinatown Station and the construction of a new station entrance and transit-oriented development in the future would visually change the street façade along Stockton Street.  Improvement Measures: Same as Alternative 2.
UTILITIES AND ENERGY Construction	No construction impacts.	Less-than-Significant Impacts: 1. Construction of the subway and stations would require major utility relocation work, which could affect private parcel	Less-than-Significant Impacts: Same as Alternative 2, except: 1. The use of TBMs would result in less disruption of	Less-than-Significant Impacts: Same as Alternative 3A. Improvement Measures:

7-31

Environmental Area/Impacts	Alternative 1 -No Project/TSM	Alternative 2 - EIS/EIR Enhanced Alignment	Alternative 3A - Fourth/Stockton Alignment Option A	Alternative 3B - Fourth/Stockton Alignment Option B
		connections to main utility lines and result in short-term utility service disruption as relocated utility lines are reconnected to the utility system.  2. Utility relocation would require street and sidewalk excavations that would impact traffic and pedestrian flows adjacent to the relocation areas. Permanent vacation of subsurface sidewalk basements may be required.  Improvement Measures:  Utility relocation coordination would take place during detailed design in consultation with the utility agencies to ensure that pedestrian and vehicular flows are maintained.	utilities along the tunnel.  2. The North Beach Construction Variant would result in disruption to utilities on Columbus Avenue between Union and Filbert Streets for construction of the TBM retrieval shaft.  Improvement Measures: Same as Alternative 2.	Same as Alternative 2.
Operation/Cumulative	No operational or cumulative impacts.	No operational or cumulative impacts.	Less-than-Significant Impacts: This alternative would increase energy consumption above that projected for Alternative 1 by 16 million BTU's, as the reduction in fossil use would not completely offset the increased electrical energy consumption associated with the operation of light rail service.	No operational or cumulative impacts.
GEOLOGY AND SEISMICITY Construction	No construction impacts.	Significant Impacts: 1. Construction period settlement could cause damage to existing building foundations, subsurface	Significant Impacts: Same as Alternative 2, except the use of TBMs for deep tunnel construction would minimize	Significant Impacts: Same as Alternative 3.  Mitigation Measures:

Environmental Area/Impacts	Alternative 1 -No Project/TSM	Alternative 2 - EIS/EIR Enhanced Alignment	Alternative 3A - Fourth/Stockton Alignment Option A	Alternative 3B - Fourth/Stockton Alignment Option B
		utilities, and surface improvements.  2. Construction of the shallow subway crossing over the BART tunnel would be expected to result in reduction of ground loads and upward displacement of the BART/Muni Metro tunnels.  Mitigation Measures:	the impact to BART/Muni Metro tunnels. Similar to Alternative 2, the construction of a deep tunnel could result in the potential downward displacement of the BART structures.  Mitigation Measures: Same as Alternative 2.	Same as Alternative <u>2 3A</u> .  Less-than-Significant Impacts: Same as Alternative 2.
		1. Provisions such as concrete diaphragm walls to support the excavation and instrumentation to monitor settlement and deformation would be used to ensure that structures adjacent to tunnel alignments are not affected by excavations.	Less-than-Significant Impacts: Same as Alternative 2.	
		2. Tunnel construction methods that minimize ground movement, such as pressure-faced TBMs, Sequential Excavation Method, and ground improvement techniques such as compensation grouting, jet grouting or underpinning will be used.		
		<ul> <li>3. Rigorous geomechanical instrumentation would be used to monitor underground excavation and grouting or underpinning will be employed to avoid displacement of structures.</li> <li>4. Automated ground movement monitoring will be used to detect distortion on the BART/Muni</li> </ul>		

Environmental Area/Impacts	Alternative 1 -No Project/TSM	Alternative 2 - EIS/EIR Enhanced Alignment	Alternative 3A - Fourth/Stockton Alignment Option A	Alternative 3B - Fourth/Stockton Alignment Option B
		Metro tunnels and grout pipes will be placed prior to tunnel excavation to allow immediate injection of compensation grouting to replace ground losses if deformation exceeds established thresholds.		
		With the implementation of these mitigation measures the impacts would be less-than-significant.		
		Less-than-Significant Impacts: Adherence to all applicable federal, state and local safety and health codes and practices for construction of the underground tunnels, shafts, and excavations would be required to minimize harm to workers should an earthquake occur during construction. MTA would also require contractors to submit a site-specific earthquake preparedness and emergency response plan as part of compliance with bid specifications.		
Operation/Cumulative	No operational or cumulative impacts.	Less-than-Significant Impacts: The subway tunnels would be designed and built to current seismic standards to withstand a design earthquake on the San Andreas Fault (Magnitude ~7).	Less-than-Significant Impacts: Same as described for Alternative 2.	Less-than-Significant Impacts: Same as described for Alternative 2.
HYDROLOGY AND	No construction impacts.	Significant Impacts:	Significant Impacts:	Significant Impacts:

Environmental Area/Impacts	Alternative 1 -No Project/TSM	Alternative 2 - EIS/EIR Enhanced Alignment	Alternative 3A - Fourth/Stockton Alignment Option A	Alternative 3B - Fourth/Stockton Alignment Option B
WATER QUALITY Construction		Construction activities at the Union Square Station could increase or otherwise disrupt flow of ground water to the Powell Street Station.  Less-than-Significant Impacts: Excavation for tunnel and station construction would result in exposure of soil to erosion and run-off, mobilizing sediments toward the bay or the City's combined storm and sanitary sewer system. As required by SFPUC Ordinance 19-92, Sections 118 and 123, MTA would develop and submit to the PUC a Storm Water Pollution Prevention Plan (SWPPP).  Mitigation Measures: Watertight shoring and fully waterproof station structures will be designed and constructed to avoid compounding ground water inflows to the Powell Street Station.  With the implementation of these mitigation measures, the impacts would be less-than-significant.	Same as Alternative 2.  Less-than-Significant Impacts: Impacts would be the same as Alternative 2 except that the amount of excavation would be less under this Alternative.  Mitigation Measures: Same as Alternative 2.	Same as Alternative 3A.  Less-than-Significant Impacts: Impacts would be the same as Alternative 2 except that the amount of excavation would be less under this Alternative.  Mitigation Measures: Same as Alternative 2.
Operation/Cumulative	No operational or cumulative impacts.	No operational or cumulative impacts related to flooding or groundwater recharge.	No operational or cumulative impacts related to flooding or groundwater recharge.	No operational or cumulative impacts related to flooding or groundwater recharge.

Environmental Area/Impacts	Alternative 1 -No Project/TSM	Alternative 2 - EIS/EIR Enhanced Alignment	Alternative 3A - Fourth/Stockton Alignment Option A	Alternative 3B - Fourth/Stockton Alignment Option B
		Less-than-Significant Impacts:  1. Operation of the light rail system would result in discharge of contaminants, including heavy metals, solvents, and petroleum hydrocarbons, to the environment that would be transported to the city combined storm and sanitary sewer system which is operated in accordance with the existing NPDES permits.  2. Hydrologic modeling would be used to determine whether measures to encourage lateral flows of ground water around the Union Square Station would be required to avoid impacts to the ground water inflows at the Powell Street Station.	Less-than-Significant Impacts: Impacts would be the same as Alternative 2.	Less-than-Significant Impacts: Impacts would be the same as Alternative 2.
BIOLOGICAL AND WETLAND RESOURCES Construction	No construction impacts.	Less-than-Significant Impacts: Construction may result in the removal of some existing street trees along Third, Fourth, and Stockton Streets at surface segments and at station entrances.  Improvement Measures: Street trees removed or damaged during construction would be replaced at a 1:1 ratio.	Less-than-Significant Impacts:  1. Same as Alternative 2, except there would be no construction on Third Street.  2. If the North Beach Construction Variant is implemented, mature trees roots could be exposed along Columbus Avenue adjacent to Washington Square Park.  Improvement Measures:  1. Street trees removed or damaged during construction would be replaced at a 1:1 ratio.  2. A certified arborist would be	Less-than-Significant Impacts: Same as Alternative 3A.  Improvement Measures: Same as Alternative 3A.

Environmental Area/Impacts	Alternative 1 -No Project/TSM	Alternative 2 - EIS/EIR Enhanced Alignment	Alternative 3A - Fourth/Stockton Alignment Option A	Alternative 3B - Fourth/Stockton Alignment Option B
			present during construction of the Columbus Avenue tunnel portal to monitor and ensure protection of the tree roots during the 2 to 3 week excavation period.	
Operation/Cumulative	No operational or cumulative impacts.	No operational or cumulative impacts.	No operational or cumulative impacts.	No operational or cumulative impacts.
HAZARDOUS MATERIALS Construction	No construction impacts.	Significant Impacts:  1. Previous subsurface soils investigations indicate the potential for exposure of site workers and the public to potentially hazardous materials, including metals, volatile organic compounds (VOCs), and semi-VOCs, during site excavation or transport of excavated soil materials (35,000 cubic yards) which would be disposed of at a Class I facility. Servicing and fueling of diesel-powered construction equipment on-site could result in exposure to lubricants, diesel fuel, antifreeze, motor oils, degreasing agents, and other hazardous materials. Properties landside of the 1851 highwater mark that are not subject to Article 20 would have potential for exposure to hazardous materials.  Mitigation Measures: Implementation of mitigation measures similar to those	Significant Impacts: Same as Alternative 2.  Less-than-Significant Impacts: Same as Alternative 2, except: 1. The amount of excavated materials would be less (25,000 cubic yards) which would be disposed of at a Class I facility. 2. There would be additional investigation in Soils Analysis Report north of Jackson Street if the North Beach Construction Variant is implemented.  Potentially Significant Impacts: Same as Alternative 2.  Mitigation Measures: Same as described for Alternative 2.	Significant Impacts: Same as Alternative 2.  Less-than-Significant Impacts: Impacts would be the same as described for Alternative 3A, except the amount of excavated materials would be less (13,000 cubic yards) which would be disposed of at a Class I facility.  Mitigation Measures: Same as described for Alternative 2.

Environmental Area/Impacts	Alternative 1 -No Project/TSM	Alternative 2 - EIS/EIR Enhanced Alignment	Alternative 3A - Fourth/Stockton Alignment Option A	Alternative 3B - Fourth/Stockton Alignment Option B
		required for properties under the jurisdiction of Article 20: preparation of a Site History Report; Soil Quality Investigation, including a Soils Analysis Report and a Site Mitigation Report (SMR); description of Environmental Conditions; Health and Safety Plan (HSP); Guidelines for the Management and Disposal of Excavated Soils; and a Certification Statement that confirms that no mitigation is required or the SMR would mitigate the risks to the environment of human health and safety. This measure would ensure that the project impacts are mitigated to a less-than-significant level.		
		Less-than-Significant Impacts:  1. Previous subsurface soils investigations indicate the potential for exposure of site workers and the public to potentially hazardous materials, including metals, volatile organic compounds (VOCs), and semi-VOCs, during site excavation or transport of excavated soil materials (35,000 cubic yards) which would be disposed of at a Class I facility. Servicing and fueling of diesel-powered construction equipment on-site		

Environmental Area/Impacts	Alternative 1 -No Project/TSM	Alternative 2 - EIS/EIR Enhanced Alignment	Alternative 3A - Fourth/Stockton Alignment Option A	Alternative 3B - Fourth/Stockton Alignment Option B
		could result in exposure to lubricants, diesel fuel, antifreeze, motor oils, degreasing agents, and other hazardous materials. Measures to avoid adverse effects of hazardous materials as required by Article 20 of the San Francisco Municipal Code for all properties on the Bay side of the 1851 high water mark would be implemented as part of this alternative.		
		2. Dewatering activity occurring as part of the construction work would require a permit or approval from the Regional Water Quality Control Board (RWQCB) to ensure that thresholds identified in the San Francisco Bay Basin Water Quality Control Plan are not exceeded.		
		3. Dewatering activity that generates water to the combined City storm and sanitary sewer system would need to obtain from the San Francisco Public Utilities Commission, Bureau of Environmental Regulation and Management a Batch Wastewater Discharge permit prior to discharge to ensure that it meets threshold limits. Previously		
		collected groundwater quality data indicate the potential for dewatered effluent throughout portions of the alignment to contain elevated metals, VOCs,		

Environmental Area/Impacts	Alternative 1 -No Project/TSM	Alternative 2 - EIS/EIR Enhanced Alignment	Alternative 3A - Fourth/Stockton Alignment Option A	Alternative 3B - Fourth/Stockton Alignment Option B
		petroleum hydrocarbons, and oil and grease concentrations which may require pretreatment to reduce contaminant concentrations to acceptable levels.  4. Off-site disposal of contaminated soils excavated from construction of this and other projects would be controlled by landfill operators to ensure their capacity is not exceeded.		
Operation/Cumulative	No operational or cumulative impacts.	Less-than-Significant Impacts:  Operation of the light rail would involve the use, handling, and storage of hazardous materials including degreaser, lubricants, cleaning solutions, solvents, paints, and miscellaneous petroleum products, which may be used for maintenance activities. In addition, further excavation for track maintenance could expose workers to soil contaminants. The California General Industry Safety Order requires all employers in the state to prepare and implement an Emergency Acton Plan, Fire Prevention Plan, and Injury and Illness Prevention Program to ensure safe workplace and employee work practices.	Less-than-Significant Impacts: Same as Alternative 2.	Less-than-Significant Impacts: Same as Alternative 2.
AIR QUALITY Construction	No construction impacts.	Less-than-Significant Impacts: 1. Dust emissions occurring over	Less-than-Significant Impacts: Impacts would be similar to	Less-than-Significant Impacts: Impacts would be similar to
		1. Dust chinssions occurring over	Impacts would be similar to	impacts would be similar to

Environmental Area/Impacts	Alternative 1 -No Project/TSM	Alternative 2 - EIS/EIR Enhanced Alignment	Alternative 3A - Fourth/Stockton Alignment Option A	Alternative 3B - Fourth/Stockton Alignment Option B
		the approximately six-year construction period will be controlled by the implementation of BAAQMD dust controls measures.  2. Air monitoring at playgrounds and schoolyards during construction would be required as part of the project.  3. Short-term exhaust emissions from construction-related equipment and from off-site transport of soils will be reduced by implementation of exhaust emission control measures.	Alternative 2, except that the surface area disrupted during construction would be smaller.	Alternative 3A, except that the construction duration is expected to last approximately 5 years or one year less than other alternatives.
Operation/Cumulative	Less-than-Significant Impacts: PM <sub>10</sub> emissions from vehicles are expected to increase with population growth.	No operational or cumulative impacts.	No operational or cumulative impacts.	No operational or cumulative impacts.
NOISE AND VIBRATION Construction	No construction impacts.	Significant Impacts: Historic buildings within 200 feet of a construction area may be subject to adverse vibration impacts if the maximum peak particle vibration (PPV) velocity level in any direction exceeds 0.12 inches/second for any length of time.  Mitigation Measures: The Contractor shall be required to perform periodic vibration monitoring using approved seismographs at the historic structure closest to the	Less-than-Significant Impacts: Same as Alternative 2, except construction of a portal on Third Street would be eliminated.  Improvement Measures: Same as Alternative 2.  Potentially Significant Impacts: Same as Alternative 2.  Mitigation Measures: Same as Alternative 2.	Less-than-Significant Impacts: Same as Alternative 3A.  Improvement Measures: Same as Alternative 2.  Potentially Significant Impacts: Same as Alternative 2.  Mitigation Measures: Same as Alternative 2.

Environmental Area/Impacts	Alternative 1 -No Project/TSM	Alternative 2 - EIS/EIR Enhanced Alignment	Alternative 3A - Fourth/Stockton Alignment Option A	Alternative 3B - Fourth/Stockton Alignment Option B
		construction activity. If the construction activity exceeds a 0.12 inches/second level, the construction activity shall be immediately halted until an alternative construction method that would result in lower vibration levels can be identified.		
		2. During final design engineering, a more detailed construction noise and vibration analysis will be prepared to address construction staging areas, tunnel portals, cut-and-cover construction, and underground mining and excavation operations.		
		Implementation of these mitigation measures would reduce the impacts to a less-than-significant level.		
		Less-than-Significant Impacts:  1. Noise in the range of 85 to 89 dBA at 100 feet would be generated from construction activities along surface portions of the alignment and staging areas and station or portal construction areas.		
		2. Vibration levels of 58 to 112 Lv at 25 feet would be experienced as a result of equipment used during at-grade construction activities.		

Environmental Area/Impacts	Alternative 1 -No Project/TSM	Alternative 2 - EIS/EIR Enhanced Alignment	Alternative 3A - Fourth/Stockton Alignment Option A	Alternative 3B - Fourth/Stockton Alignment Option B
		3. Vibration impacts on buildings could result from equipment used for underground construction, particularly from tunneling.		
		Improvement Measures:  1. The incorporation of noise control measures would minimize noise impacts during construction: noise control devices such as equipment mufflers, enclosures, and barriers; stage construction as far away from sensitive receptors as possible; maintain sound reducing devices and restrictions throughout construction period; replace noisy with quieter equipment; schedule the noisiest construction activities to avoid sensitive times of the day; hire an Acoustical Engineer to oversee the implementation of the Noise Control and Monitoring Plans; prepare a Noise Control Plan; comply with the nighttime noise variance provisions; conduct periodic noise measurements to ensure compliance with the Noise Monitoring Plan; and use equipment certified to meet specified lower noise level limits		
Operation/Cumulative	No operational or cumulative	during nighttime hours.  Significant Impacts:	Significant Impacts:	Significant Impacts:
Sportation/Camadative	impacts.	The FTA vibration criteria of 72 VdB would be exceeded at one	The FTA vibration criteria of 72 VdB would be exceeded at one	Impacts same as Alternative 3A.

Environmental Area/Impacts	Alternative 1 -No Project/TSM	Alternative 2 - EIS/EIR Enhanced Alignment	Alternative 3A - Fourth/Stockton Alignment Option A	Alternative 3B - Fourth/Stockton Alignment Option B
		residential building at 570 Fourth Street at Freelon Alley and the FTA ground-borne noise criteria of 35 dBA would be exceeded at two residential buildings at 527 and 529 Third Street. All locations have residential development over ground-floor commercial.  Mitigation Measures:  Vibration propagation testing will be conducted at these locations during final engineering to determine the predicted impacts and finalize the mitigation measures. MTA will select one of the following mitigation measures during final design of the project: high resilience (soft) direct fixation fasteners for embedded track and in underground subway tunnels or ballast mat for ballast and tie track. Implementation of these measures would reduce the impacts to a less-than-significant level.  Less-than-Significant Impacts:  1. No light rail noise impacts	residential building at 570 Fourth Street at Freelon Alley.  Mitigation Measures: Mitigation measure same as Alternative 2.  Less-than-Significant Impacts:  1. No light rail noise impacts would occur provided standard operational maintenance practices as outlined are implemented for light rail operations.  2. The traffic noise would be 0.4 dB higher at the Hotel Utah site under this alternative.  3. Vent shafts and traction power substations would be designed to standards of the San Francisco Noise Ordinance to ensure no adverse noise impacts.  Improvement Measures: Improvement measures same as Alternative 2.	Mitigation Measures: Mitigation measure same as Alternative 2.  Less-than-Significant Impacts:  1. No light rail noise impacts identified provided standard operational maintenance practices are implemented for light rail operations.  2. Vent shafts and traction power substations would be designed to standards of the San Francisco Noise Ordinance to ensure no adverse noise impacts.  Improvement Measures: Improvement measures same as Alternative 2.

Environmental Area/Impacts	Alternative 1 -No Project/TSM	Alternative 2 - EIS/EIR Enhanced Alignment	Alternative 3A - Fourth/Stockton Alignment Option A	Alternative 3B - Fourth/Stockton Alignment Option B
		substations would be designed to standards of the San Francisco Noise Ordinance to ensure no adverse noise impacts.		
		Improvement Measures: Improvement measures for the vent shafts and traction power substations will be determined during preliminary and final design of the project.		

considerable contribution to adverse cumulative conditions for Alternative 2 during the p.m. peak hour at the Sixth/Brannan Streets intersection and because there would also be a project-specific significant impact during the a.m. peak hour at the Third/King Streets intersection, Alternative 2 would have a significant traffic impact.

For Alternative 2, the project's share of future traffic growth would not constitute a cumulatively considerable contribution to adverse 2030 cumulative traffic conditions at the Sixth/Brannan Streets intersection for the a.m. peak hour nor at the Third/King Streets and Fourth/King Streets intersections for the p.m. peak hour. At the Sixth/Brannan Streets intersection for the a.m. peak hour and the Third/King Streets and Fourth/King Streets intersections for the p.m. peak hour Alternative 2 contributions to adverse cumulative conditions were found to be not significant, because project-related traffic would generally be added to movements that would continue to operate satisfactorily. In some instances, Alternative 2 would add vehicles to movements which would operate poorly under cumulative conditions. However, in these instances the project's contributions to these movements would be small. Therefore, for a.m. peak hour conditions at the Sixth/Brannan Streets intersection as well as p.m. peak hour conditions at the Third/King Streets and Fourth/King Streets intersections, project traffic would not represent a considerable contribution to the adverse cumulative conditions, and the project would not have a significant traffic impact at these intersections for these conditions.

For Alternative 3A, there would be a project-specific significant traffic impact at the Third/King Streets intersection compared to No Project/TSM conditions due to a deterioration of LOS from PE to F for the a.m. peak hour and Fourth/Harrison Streets due to a deterioration of LOS C to LOS PE in the p.m. peak hour compared to No Project/TSM conditions. Four of the five intersections analyzed would operate at LOS E or F conditions for Cumulative 2030 conditions for the p.m. peak hour. For Alternative 3A, the project's share of future traffic growth at the Third/King Streets, Fourth/King Streets, and Fourth/Harrison Streets intersections would constitute a cumulatively considerable contribution to adverse 2030 cumulative traffic conditions for the p.m. peak hour. Under Alternative 3A project-related traffic would constitute substantial percentages of critical volumes for movements at each of these three intersections that would operate with adverse conditions. As project-related traffic would represent a considerable contribution to the cumulative conditions for Alternative 3A during the p.m. peak hour for the Third/King Streets, Fourth/King Streets, and Fourth/Harrison Streets intersections as well as a project-specific significant impact at the Third/King Streets intersection during the a.m. peak hour, the project would have a significant traffic impact.

For Alternative 3A, the project's share of future traffic growth would not constitute a cumulatively considerable contribution to adverse 2030 cumulative traffic conditions at the Sixth/Brannan Streets intersection for the p.m. peak hour nor for a.m. peak hour conditions at the Fourth/King Streets and Sixth/Brannan Streets intersections. At the intersections where project contributions to adverse cumulative conditions were found to be not significant, the project would generally add traffic to movements that would continue to operate satisfactorily. In some instances, Alternative 3A would add vehicles to movements which would operate poorly under cumulative conditions. However, in these instances the project's contributions to these movements would be small. Therefore, for the Sixth/Brannan Streets intersection for p.m. peak hour conditions and at the Fourth/King Streets and Sixth/Brannan Streets intersections for a.m. peak hour conditions, project traffic would not represent a considerable contribution to the cumulative conditions, and the project would not have a significant traffic impact for Alternative 3A at these intersections for these conditions.

For Alternative 3B, the impacts would be the same as described for Alternative 3A, except that at the Fourth/Harrison Streets intersection there would also be a Project specific impact in the a.m. peak hour where level of service would degrade from LOS E to LOS F and the LOS would degrade from LOS C to LOS F in the p.m. peak hour the Project's share of future traffic growth would also constitute a cumulatively considerable contribution to adverse 2030 cumulative traffic conditions at the Third/King Streets intersection in the a.m. peak hour.

No mitigation measures have been identified that would mitigate the impacts to a less-than-significant level at the Third/King, Fourth/King, and Sixth/Brannan Streets intersections, therefore the impacts at these intersections would be considered significant effects which can not be avoided. The impacts at the Fourth and Harrison Street intersection can be mitigated with striping and signal timing changes as outlined in Table 7-2.

## 7.3.2 POPULATION, HOUSING, AND EMPLOYMENT (SOCIOECONOMIC CHARACTERISTICS)

Alternatives 2 and 3A would result in the displacement of 10 small businesses (10 or fewer employees per business) and 1 or 2 residential units in the Chinatown neighborhood at 814-828 Stockton Street for construction of the proposed Chinatown Station. Alternative 3B would result in the displacement of 8 small businesses (10 or fewer employees each) and 17 residential units at 933-949 Stockton Street for the Chinatown Station. As the Chinatown District has a high proportion of minority and low income residents, this displacement is likely to result in the displacement of affordable housing units. While the replacement of affordable units in the redeveloped station site under each of the Build Alternatives would partially mitigate the displacement of existing affordable units, the impacts would not be reduced to a

less-than-significant level because of the temporary disruption and dislocation of the residents while the new housing units are being constructed.

## 7.3.3 CULTURAL RESOURCES

### Alternative 2 – Enhanced EIS/EIR Alignment

## Prehistoric Archaeological Resources

The following known prehistoric archaeological resource may be affected by the Project:

• Cultural deposits associated with site CA-SFR-2 (official designation by the State Office of Historic Preservation) may be impacted as a result of construction trenching in two of the Alternative 2 sections; on Third Street, between Folsom and Harrison Streets; and on Third Street, between Harrison and Bryant Streets. Based on the range and quantity of cultural materials that are documented from CA-SFR-2, and the presence of human remains, the site appears potentially eligible for inclusion on the NRHP/CRHR under Criterion D/4. There is, however, no certainty that eligible site materials extend into the Project's vertical APE.

As a result of geoarchaeological analysis summarized in Section 4.1 of this SEIS/SEIR and described in detail in the HCASR (ASC 2007), at least 14 locations were identified that are considered sensitive for the presence of prehistoric archaeological resources along the Alternative 2 alignment. No specific evidence confirms that subsurface prehistoric cultural deposits are present at these locations; the sensitivity assessments are based on preliminary geoarchaeological research.

#### Historical Archaeological Resources

No construction impacts will affect known historic-era resources within Alternative 2. The block-by-block historic overview, developed in the HCASR to predict areas of potential historic-era archaeological sensitivity, identified six locations at which previously unrecorded archaeological resources might be encountered.

- Union Square Station is moderately sensitive for early historic refuse deposits in fill;
- Chinatown Station Head House is highly sensitive for buried architectural remains, archaeological features, and/or sheet refuse;
- Two locations of Chinatown Station Emergency Stairs are highly sensitive for buried architectural remains, archaeological features, and/or sheet refuse.

Among the specific resources indicated by the block-by-block overview are potential caches of artifacts, as well as isolated objects within the Gold Rush-era fill layer at the northbound portal on Third Street; historic tent pads and artifacts at the Market Street Station that may have been buried during filling of the Third Street roadway prior to 1854; and artifact caches dating prior to 1854 where the roadway was filled

to grade at Union Square. At the Chinatown Station site, potential finds are artifact-filled features dating to the Gold Rush era or earlier, prior to street paving; and architectural remains and archaeological features dating up to and including 1906 beneath the modern sidewalks (based on an 1850s photograph), including basement room or niche extensions and tunnels of the type reported in San Francisco's Chinatown and found elsewhere in California. Also possible are garden features, as well as artifact caches and architectural deposits from the Gold Rush or earlier up to 1906, at the Chinatown Station Head House location.

#### Historical Architectural Resources

The demolition of one historical architectural resource, a contributing building in the Chinatown Historic District (out of 371 contributing buildings) located at 814-828 Stockton Street, for construction of the Chinatown Station would be significant. While mitigation measures have been identified, the implementation of these measures would not necessarily reduce the impacts to a less-than-significant level, therefore there would be significant environmental effects that can not be avoided. Measures to reduce the impact are described in Chapter 5.0, such as retaining or replicating historic architectural features in the station design and recording the history of the building site for posterity.

## Alternative 3 - Fourth/Stockton Alignment Option A (LPA) and Option B

#### Prehistoric Archaeological Resources

No construction impacts will affect known prehistoric resources within Alternative 3A. As a result of geoarchaeological analysis, described in detail in the HCASR (ASC 2007) and in Section 4.4.2 of this SEIS/SEIR, at least 6 locations of prehistoric archaeological sensitivity were identified in the Alternative 3A and 3B alignment.

## Historical Archaeological Resources

One known historical archaeological resource may be affected by Project activities within these two alternatives:

• CA-SFR-137H consists of the buried remains of a historic city block (bounded by Fourth, Fifth, Harrison, and Bryant Streets, and intermediate streets). The location will be used for a construction yard. Resources include the archaeological remains of residential and commercial buildings, 1906 earthquake/fire debris, intact ground surfaces, and hollow-filled features from the 1870s. The site is eligible to the NRHP/CRHR under Criterion D/4.

The block-by-block historic overview, developed in the HCASR to predict areas of potential historic-era archaeological sensitivity, identified 15 locations at which archaeological resources may be encountered in the Alternative 3A alignment and 13 locations for Alternative 3B.

#### Historical Architectural Resources

The impacts on historical architectural resources would be the same for Alternatives 3A and 3B as defined under Alternative 2, except Alternative 3B would result in demolition of one contributory building, located at 933-949 Stockton Street (rather than at 814-828 Stockton Street), out of a total 371 contributory buildings in the Chinatown Historic District.

#### 7.4 SUMMARY OF CUMULATIVE IMPACTS

CEQA defines cumulative impacts as "two or more individual effect which, when considered together are considerable" and notes that cumulative impacts may "result from individually minor, but collectively significant projects taking place over a period of time" (State CEQA Guidelines Section 15355). CEQA documents are required to include a discussion of potential significant cumulative effects using one of the following two methods. The list-based approach considers a list of past, present, and reasonably foreseeable future projects to assess the potential for creating related or cumulative impacts. The projections-based approach uses a summary of growth projections contained in an adopted general plan or related planning document to evaluate regional or area wide conditions.

While CEQA allows a choice in approaching cumulative impacts, NEPA and FTA guidelines require that regional growth projections from the Metropolitan Planning Organization (MPO) be used as input for evaluating the cumulative impacts of transportation projects for future year conditions. In the San Francisco Bay Area, the Metropolitan Transportation Commission (MTC) maintains a regional travel demand forecast model that uses the regional population and employment growth forecasts by the Association of Bay Area Governments (ABAG).

To be consistent with both the CEQA and NEPA guidelines, the projections-based approach was used for this analysis. The San Francisco Transportation Authority (SFCTA) countywide travel demand forecasting model (San Francisco Model) was used to develop the travel forecasts for development and growth through the year 2030 in the region, as well as to determine travel demand to and from the Study Area. The SFCTA Model is consistent with MTC's regional model in terms of population and employment forecasts for the region. The San Francisco model estimates demand for San Francisco residents only and integrates the citywide travel demand with the regional travel demand estimated by the MTC model. The most up-to-date version of the San Francisco Model, estimates travel demand based on

regional growth estimates developed and adopted by ABAG in 1998 (Projections `98). Travel demand was estimated for the year 2030.

## 7.4.1 REGIONAL CONTEXT

The analysis in this document is based on accepted, regional and San Francisco land use forecasts for 2030 and includes the implementation of proposed and funded transportation improvements listed in the Regional Transportation Plan. The analysis of land use, socioeconomic conditions, transportation, air quality, and noise cumulative impacts have all been assessed in a regional context using the San Francisco Model forecasts.

After mitigation, the Central Subway Project would have a cumulatively considerable contribution to the identified region wide cumulative significant traffic impacts as shown in Table 7-2 and discussed in Section 7.3.1, Traffic (Congestion). These impacts are expected to occur in the future whether or not the Project is adopted and constructed, but the Project would have a substantial contribution to the significant impacts.

#### 7.4.2 LOCAL CONTEXT

Cumulative effects that are local in context were also analyzed in this SEIS/SEIR. The impacts of the proposed Project were considered to determine whether less-than-significant local impacts could become significant when taken into account with other reasonably foreseeable development citywide as described in Section 4.1.

Construction of planned projects in the general vicinity of the Central Subway Project could involve temporary (over five to six years) cumulative traffic disruptions, including lane closures and detours, construction—related noise and dust and visual effects. As construction of the Central Subway Project is underway, construction of the Transbay Terminal improvements and ongoing Mission Bay and South of Market development could also be underway. While construction effects are normally temporary and not considered significant, when combined with other major projects in the Study Area these impacts could be considered cumulatively significant. Though the Central Subway Project would have an incremental contribution to a cumulative effect, the Project would be consistent with approved plans (*Four Corridors Transit Plan, MTC Long Range Plan, Bay Area Air Quality Plan*) and would comply with all conditions for permits and approvals and with mitigation measures described in Sections 3.0 and 5.0 of this SEIS/SEIR. MTA would continue to coordinate with other Project sponsors and City agencies through the on-going outreach program, particularly as actual construction schedules are confirmed.

## 7.5 GROWTH INDUCING IMPACTS

This section examines whether the proposed Central Subway Project would encourage growth at a level in excess of what is projected for the Bay Area region and for San Francisco, resulting in growth inducement. Increased development and growth in an area are dependent on a variety of factors, including employment opportunities, land use controls and availability of developable land, and availability of infrastructure, water, and power resources.

Transportation projects are potentially growth inducing when they extend service to the edge of an urban area, reducing travel times and improving access between employment opportunities and vacant or underdeveloped land to the extent that the travel time savings and enhanced accessibility outweigh other factors affecting locational decisions. The Central Subway Project would replace existing bus service with improved transit service in a relatively built-out urban environment. It is expected to increase public transportation reliability and to provide some travel time savings for Muni patrons. The Project would support the additional or higher density development on specific parcels in the immediate vicinity of stations and would in general accommodate the transit needs envisioned for growth planned in the Study Area and the immediate vicinity.

Plans to redevelop parts of the Corridor, such as Mission Bay North, the Transbay Area, Rincon Hill, and South of Market are expected to proceed whether or not the Central Subway Project is built. The development projected for these areas is outlined in Section 4.1. Section 4.2 summarizes the population and employment growth projected in the Study Area by the year 2030. The overall growth within the City of San Francisco and within the Study Area is not expected to change as a result of the implementation of the Project. Growth may be redirected within the Study Area in a manner to take the greatest advantage of improved transit accessibility around stations that would be afforded by the proposed Project. In San Francisco, growth of population and employment is controlled by the San Francisco General Plan and the San Francisco Planning Code which specifies the level of development appropriate to each neighborhood within the City. As part of the General Plan, area plans are intended to guide the type and intensity of development allowed throughout the City. The neighborhoods through which the Corridor passes in the South of Market area are slated for redevelopment and increasing density and the area north of Market Street is already one of the most densely developed areas of the City. The implementation of the Central Subway Project (consistent with the General Plan and with adopted area plans) would be consistent with the growth already planned for the South of Market area and with the high density development that already exists north of Market Street. The implementation of the Project is not expected to generate substantial new development in and of itself.

## 7.6 IRREVERSIBLE AND IRRETREIVABLE COMMITMENT OF RESOURCES

CEQA calls for a discussion of the uses of non-renewable resources during the initial and continued phases of the Project that could be irreversible because of a commitment of resources that make removal or nonuse of the resource unlikely thereafter. Implementation of the Central Subway Project would involve the use of some non-renewable resources. Materials (such as fossil fuels and lubricants) and energy would be consumed during Project construction and operation. By accommodating a greater number of trips on transit in the future, however, the Project would provide for a more efficient use of fossil fuels than if these trips were to use private automobiles.

## 7.7 ENVIRONMENTALLY SUPERIOR ALTERNATIVE

Section 15126 (A)(d)(4) of the CEQA Guidelines sates that "if the environmentally superior alternative is the "no project" alternative, the EIR shall also identify an environmentally superior alternative among the other alternatives. For the Central Subway Project, the No Project/TSM Alternative would not have the temporary construction impacts, the business, residential, and parking displacements, potential archaeological and historical architectural impacts, impacts on parks, and noise and vibration impacts as would the Build Alternatives. The No Project/TSM Alternative would, however, result in reduced transit reliability, increased travel times for transit patrons, diminished mobility for residents in the southeast quadrant of the City, and increased air pollutants when compared to the Build Alternatives. It would also have a higher level of energy consumption than the Enhanced EIS/EIR or Fourth/Stockton Alignment Option B alternatives. The No Project/TSM Alternative would not be consistent with the goals and objectives set forth in the City's adopted land use and transportation plans and policies calling for rail transit investment in the Project Corridor. As a result, the No Project/TSM Alternative would not meet the stated Purpose and Need for the Project.

All Build Alternatives would result in the potential loss of affordable housing units and small businesses in the Chinatown neighborhood as a result of station construction. Alternatives 2 and 3A would result in the loss of 10 small businesses and 1 or 2 residential units while Alternative 3B would result in the loss of 8 small businesses and 17 residential units. If affordable housing is provided on the station sites as part of the redevelopment of these properties, then the impacts would be reduced.

Of the Build Alternatives, the Fourth/Stockton Alignment Option B would be the environmentally superior alternative. This alternative was structured to reduce construction duration so as to minimize temporary construction impacts. Through the use of a TBM construction method and a refined alignment and station and mechanical structure locations, the impacts on park and recreation facilities (particularly impacts to Willie "Woo Woo" Wong playground and Hang Ah Alley), archaeological and historical

architectural resources, utility relocation, noise and vibration, and soil disturbing activities would be minimized when compared to the other two alternatives.

## 8.0 FINANCIAL FEASIBILITY

This section of the SEIS/SEIR summarizes the cost and revenue projections for the various Central Subway Project alternatives and for the San Francisco Municipal Transportation Agency (MTA) as a whole. The primary basis for this section is the MTA's Central Subway FY 2008–2009 New Starts Report, Financial Plan, which was prepared in 2006–2007, although this section also includes in addition to updated costs estimates and revenue projections for Project alternatives, which that have been provided by the MTA and its consultants. The analysis is not required for CEQA environmental review, but is presented for informational purposes as a financial plan is an important element of the federal and local project approval process. Total forecast o Operating and capital costs are compared to operating and non-operating revenues from federal, state and local sources to determine the financial feasibility of the Project alternatives. The feasibility of the capital investment, as well as the ability of the MTA to support ongoing system-wide capital and operating needs, is factored into the determination.

Typical of projects at this stage of financial feasibility analysis, capital and operating costs, as well as ridership, operating and non-operating revenues are preliminary and will be further refined throughout the Project's development process. Project cost estimates become more certain as Preliminary Engineering is completed and Project details and funding strategies become more certain. This will lead to continuing refinements of the financial plan for the Project. The MTA expects to update the Project financial plan in September 2007–2008.

## 8.1 COSTS AND AVAILABLE REVENUES

## 8.1.1 CAPITAL COSTS

This section describes the techniques, assumptions and methodology used for estimating the capital cost for the Project alternatives.

#### **Cost Estimation Methods**

## General Approach

Capital costs have been estimated according to the Federal Transit Administration (FTA) Guidelines for Preparation of a Capital Cost Estimate for New Starts Projects. Detailed estimates of quantities for different cost categories are based on preliminary engineering drawings for tunnels and stations and typical section sketches, with contingencies consistent with the level of the design. Cost estimates for various components of the Project or line items in the cost estimate have been developed based on a breakdown of labor, permanent materials, construction materials, plant and equipment required to

construct or install a component of the project, indirect costs and margin plus any additional subcontractor costs. All construction and systems costs include design contingencies to cover design development and uncertain market conditions at the time of bids. Contingencies as applied to the direct construction cost do not cover changes to the currently identified scope of work. A Project reserve or "unallocated contingency" is also applied to the entire Project cost. Excluded from the capital cost estimates are subsequent reconstruction or replacement of facilities and components, as well as replacement of vehicles. Annualized costs, which are discussed later, account for reconstruction and replacement and assume no finance charges.

## Approach for Major Cost Categories

Cost estimates have been prepared for all Project Alternatives. The cost estimate for the Alternative 2 was originally prepared in 2004 and escalated to 2007 dollars in accordance with construction industry published indices for escalation and reflects further refinement of the Project and construction methods since the 2004 estimate. The Alternative 3A estimate is based on the estimate prepared in 2005 and escalated to 2007 with adjustments for refinements and construction methods. The cost estimate for the Alternative 3B has been developed as a new "bottom-up" estimate in 2007.

The estimating approach for construction of guideway and station components of the LPA and Modified LPA has been developed using heavy civil engineering estimating software where bid items were prepared for each component of the guideway and stations construction. A "bottom-up" estimate was prepared by developing labor crew costs for construction; adding the costs of permanent and construction materials, plant and equipment used in the construction process; and contractor indirect costs plus contingencies consistent with the level of design. Where appropriate, unit rates for major components of a structure or construction process (e.g. precast tunnel linings, muck haulage and disposal, escalators, elevators, ventilation fans etc) are based on manufacturer and supplier quotations. The detailed methodology for each cost category is as follows:

**Guideway & Track** - Horizontal alignment plans on a scale of 1 inch to 400 feet and profiles on a scale of 1 inch to 80 feet have been prepared for all Project Alternatives. Detailed quantity take-offs have been developed from cross section drawings for both surface guideway and underground elements of the guideway. The estimate assumed new TBMs would be procured for excavation of the underground tunnels. An extensive geotechnical site investigation program carried out during preliminary engineering defined the ground types allowing adjustments to be made for excavation rates and costs. The surface guideway and track costs were compared with known costs from the recently completed T-Third Line (Initial Operating Segment).

Stations, Stops, Terminals, & Intermodal Buildings - The unit costs for the underground stations and surface platforms have been developed in accordance with the general approach described above and compared against as-built construction costs for a number of recently completed transit systems. Station architecture and finishes costs are developed from conceptual level architectural finishing drawings. An allowance of two percent of the station construction costs is included for the provision of public art at each of the stations, as required by the San Francisco public arts policy.

**Support Facilities: Yards, Shops, & Administrative Buildings -** The Central Subway would use existing support facilities. No allowance has been provided in the cost estimate for expansion of the facilities.

**Sitework & Special Conditions -** The special conditions consist of roadway modifications, utility relocations at the stations, portals and surface guideway footprints, traffic control, environmental remediation, demolition and reinstatement. Lane modifications or the relocation of curbs and medians would be required. Given that the majority of the guideway is deep underground, excavated using TBMs, there would be a relatively modest amount of utility relocation required for Alternatives 3A and 3B to support excavation and construction of the stations and portal. The construction methods required for excavation and construction of Alternative 2 would require significantly more utility relocations.

**Systems -** The systems costs include signals (train control), communications and traction power. The LPA would be similar in guideway length and fleet size to several transit projects currently in operation or under design. The basis of the system cost estimate is experience with the existing T-Third Line. Actual supplier bid prices in 2007 dollars have been used to develop unit costs. The resulting unit costs are multiplied by the Project quantities to obtain the cost estimate.

**Right-of-Way Acquisition, Land, Easements, and Existing Improvements -** Market research determined the price of real estate parcels required at Chinatown Station, Moscone Station and for public parking spaces required at the Ellis/O'Farrell and Union Square parking garages (Alternative 2 would also include use of space in the Moscone Garage and Hearst Garage). The costs reflected the value of the land in 2005 dollars, which is increased by 20 percent to reflect year 2007 costs. The costs of easements required where the tunnels pass under private property are also included. No adjustments have been made in the capital cost estimate for potential real estate cost savings related to joint development.

**Vehicles -** The patronage forecasting model and transit operations plan show that four additional rail cars (three plus one spare) would be required for the LPA (Alternative 3A). The capital costs have been developed on a per car basis, based on recent light rail transit car purchases.

**Professional Services** – The estimate is based on a percentage of construction cost, including preliminary engineering, final design, project management for design and construction, construction administration, legal costs, permits, reviews by other agencies, survey testing, inspection and start up costs. An allowance of 25 percent of construction costs has been allocated for all professional services.

**Unallocated Contingency -** Unallocated contingency covers unexpected changes or additions in the work scope and unanticipated costs above and beyond the assumed normal rates that occur during construction, particularly construction change orders and claims. Eight percent on all items is included in the cost estimate.

#### **Cost Estimation Results**

Table 8-1 presents the capital cost estimates for the Enhanced EIS/EIR Alignment (Alternative 2), Fourth/Stockton Alignment Option A (Alternative 3A - LPA) and Fourth/Stockton Alignment Option B (Alternative 3B - Modified LPA) in both 2007 (constant) dollars and year of expenditure (YOE) dollars. The 2007 dollars cost estimates represent the cost of the alternatives if they were built this year and the YOE cost estimates escalate the costs to reflect the MTA's estimated implementation schedule and the associated cost inflation. When evaluating financial feasibility and comparing Project costs to available funding, which is usually expressed in year-of-occurrence dollars, the year of expenditure cost estimates are the most relevant.

## <u>Implementation Schedule</u>

Preliminary estimates predict that utility relocations for the Central Subway will commence in 2010-2009 with heavy construction scheduled to begin in 2011\_2010. The start of revenue service Completion of construction is scheduled for 2016 for Alternative 3B and 2017 for Alternative 2 and Alternative 3A.

The project delivery approach assumes design/bid/build for all contracts including stations, tunnels and underground guideway, systems, surface guideway and platforms.

TABLE 8-1
CENTRAL SUBWAY CAPITAL COSTS (IN \$MILLIONS)

<b>Project Elements</b>	ements Alternative 2		Alternative 3A <sup>1</sup>		Alternative 3B <sup>1</sup>	
-	\$2007	YOE\$	\$2007	YOE\$	\$2007	YOE\$
Guideway & Track Elements	\$364	\$446	\$248	\$304	\$244	\$296
Stations, Stops, Terminals, Intermodal <sup>2</sup>	\$376	\$473	\$376	\$473	\$325	\$403
Sitework & Special Conditions	\$94	\$115	\$70	\$85	\$47	\$56
Systems	\$118	\$161	\$110	\$151	\$94	\$122
Row, Land, Existing Improvements	\$15	\$24	\$20	\$24	\$20	\$23
Vehicles	\$21	\$28	\$21	\$28	\$21	\$26
Professional Services	\$229	\$271	\$202	\$237	\$188	\$214
Unallocated Contingency	\$97	\$122	\$84	\$105	\$75	\$94
Finance Charges		\$45		\$0.8		\$0
Total Project Cost	\$1,345	\$1,685	\$1,131	\$1,407	\$1,014	\$1,235

Source: PB/Wong 2007

Note: Escalation is assumed to average approximately four percent per year over the duration of the project.

#### **Comparative Discussion**

Alternative 3A would extend light rail service along Fourth Street as a semi-exclusive double-track surface line for a short distance from the T-Third terminus at Fourth and King Streets. The rail would transition to a subway (tunnel) between Townsend and Brannan Streets for the remainder of the Project's 1.7-mile length. Three underground subway stations are included in this alternative and four additional light rail vehicles (LRVs) would be required beyond the No Project/TSM Alternative.

Alternative 3B is similar to Alternative 3A, but its cost estimates differ in part because of a shorter tunnel (with a longer surface line), four stations (the fourth is a surface platform), and a shorter (one year less) construction period than the other build alternatives. Tunnel sections and subway stations are typically more expensive to construct than surface lines and surface platforms. Alternative 3B is similar to Alternative 3A, but its cost estimates differ in part because of a shorter tunnel (with a longer surface line), four stations (the fourth is a surface platform), and a shorter (one year six months less) construction period than the other build alternatives.

Other differences in Alternative 2 that affect the alternatives cost estimates include: operation as a surface line on both Third and Fourth Streets, south of Harrison Street; two portals (one on Third Street and one on Fourth Street) rather than one portal; a tunnel under Third Street instead of in addition to

Costs for Alternatives 3A and 3B do not include the North Beach Variant. The North Beach Variant would add approximately \$54 million (YOE\$).

<sup>&</sup>lt;sup>2</sup> Alternative 2 and 3B would have four stations and Alternative 3A would have three stations.

Fourth Street, and five stations (four underground and one surface). A detailed description of the alternatives and their differences can be found in Chapter 2.0.

## 8.1.2 OPERATING AND MAINTENANCE COSTS

#### **Cost Estimation Methods**

### General Approach

Once the Central Subway is complete, the T-Third line would operate as a new line from the southern terminal at the Caltrain Bayshore Station through the Central Subway to the northern terminus in Chinatown (T-Third Long Line). A second independent line (The T-Third Short Line) is anticipated to operate between Chinatown and a turnaround loop near 18th Street and the T-Third Very Short Line is planned to operate between Chinatown and Fourth and Berry Streets. Service levels are planned for single car trains on the T-Third Long and Short lines and two-car trains on the T-Third Very Short Line operating at five-six-minute peak period and 10-minute midday frequencies on each line. For Alternative 3B (the LPA as selected in February 2008), t This would require three additional LRVs, plus one spare, for a total of four additional LRVs in 2030. For Alternative 2, it would require six additional LRVs (five peak plus one spare) and for Alternative 3A, it would require three additional LRVs (two peak plus one spare). It would also require the MTA to bring the spare ratio on the LRV fleet to the 20 percent recommended by FTA. Service changes to Muni bus routes would also be implemented in conjunction with Central Subway service start-up. When the operation of the T-Third line into the Central Subway begins, the Castro Shuttle would be restored.

## Basis for Rail Estimating Operation and Maintenance Costs

Light rail operating expenses were estimated in four major cost categories: vehicle operations, vehicle maintenance, non-vehicle maintenance, and general and administrative. Total MTA costs including the Central Subway Project were estimated by using FY2005 MTA data to calculate cost ratios (e.g., \$37.13 per train revenue hour for vehicle operator salaries and wages) for subcategories of the four major categories and multiplying the ratios by an appropriate cost driver (e.g., revenue car miles, number of service and inspection yards, etc.). The MTA has assumed that rail operating and maintenance (O&M) costs increase at a rate of 3.5 percent per year on average.

#### **Basis for Other Costs**

MTA system operating expenses for motor bus, trolley bus, and cable car were estimated using the same major cost categories and methodology as rail costs. Similar to the rail costs, the MTA has assumed that bus and cable car O&M costs increase 3.5 percent per year on average.

The system wide Operations and Maintenance (O&M) expenses were estimated by applying the results of an O&M cost model developed for the Transit Effectiveness Project (TEP) and the FY 2009 Central

Subway New Starts Report submission to the FTA.

The O&M cost model is disaggregate and resource build-up in structure, consistent with the approach suggested by the Federal Transit Administration (FTA). Line item costs are determined according to the quantity of service supplied and other system characteristics. Expenses are classified as fixed and/or variable (a driving variable drives the variable costs). Costs are broken out by class so appropriate inflation rates can be applied to project future costs for labor, fringes, and energy costs, which historically have varied significantly from each other.

The O&M cost model was calibrated and unit costs computed based on the SFMTA FY 2006 actual operating expenses, staffing costs, and levels of service provided. The following inflation factors were applied to FY 2006 dollars to forecast unit costs in year-of-expenditure dollars.

- Salaries and Wages: San Francisco Consumer Price Index All Urban Consumers (CPI-U) + 0.5%,
   based on historical growth in salaries and wages
- Health Benefits: Historical growth in healthcare expenses of 10%
- Other Benefits: San Francisco CPI-U All Items
- Fuel and Lubes: Crude Oil Price: West Texas Intermediate Sweet Wellhead
- Materials & Supplies: San Francisco CPI-U All Items
- Propulsion Electricity: San Francisco CPI-U Electricity
- Other: San Francisco CPI-U All Items

## Factors That May Alter Operating Cost Estimates

Altering the following variables in the operating plan for the Central Subway Project would change the operating cost forecasts: number of peak cars; car revenue miles; train revenue hours; subway stations; one way route miles; and number of service and inspection yards. The O&M cost model estimates unit costs using a variety of variables, including peak vehicles, revenue bus/train hours, weekday peak revenue bus/train hours, revenue vehicle miles, ridership, manned stations, wayside or surface platforms, maintenance garages, power sub-stations, miles of trolley wire lines, and track miles. Some of these variables were broken out to associate mode-specific costs to the mode-specific variable. Any change in the value of these variables would affect the forecast of O&M costs for the baseline and the build alternatives.

#### **Cost Estimation Results**

The projected incremental operating costs for both the T-Third line (IOS) and Central Subway Alternatives are summarized in Table 8-2 in year of expenditure dollars (YOE). All Project a Alternatives 3A and 3B are expected to result in a net operating cost savings relative to the No Project/TSM Alternative, however, Alternative 2 would result in a net-operating increase. The 2016 figures represent the cost at the startup of the Central Subway operations, while the 2030 figures are for a selected forecast year.

## **Comparative Discussion**

Due to a faster and more direct alignment, Alternative 3A creates an annual reduction of 2,400 40,300 LRV car hours on the Central Subway Corridor and a system-wide annual reduction-increase of 27,800 11,900 car hours when compared to the No Project Alternative. Alternative 3A would also reduce the number of system-wide annual bus hours by 76,400. Alternative 3B would save the same number of annual bus hours, however, it would increase reduce the annual LRV car hours by 6,000 39,000 on the Central Subway Corridor while reducing increasing by 19,400 13,200 system-wide LRV hours compared to the No Project/TSM Alternative. Alternative 2 would result in yields an annual increase decrease of 7,100 33,100 LRV car hours, a system-wide annual reduction-increase of 18,300 19,100 car hours, and would reduce the number of system-wide annual bus hours by 76,400 when compared to the No Project/TSM Alternative.

	TABLE 8-2					
CENTRAL SUBWAY INCREMENTAL OPERATING COSTS (IN YOE\$ MILLIONS)						
	No Project/TSM Alternative	Alternative 2	Alternative 3A	Alternative 3B		
2016	<del>\$707.9</del> <u>\$852.61</u>	<del>\$693.4</del> <u>\$852.73</u>	<del>\$693.</del> 0 <u>\$849.65</u>	<del>\$693.2 \$</del> 849.41		
2030	<del>\$1,145.9</del> \$1,261.49	\$1,122.3 \$1,262.13	\$1,121.7 \$1,257.77	\$1,122.1 <u>\$1,258.31</u>		
Difference from No Project/TSM Alternative						
2016	N/A	<del>(\$14.5)</del> <u>\$.011</u>	<del>(\$14.9</del> <u>\$2.96)</u>	<del>(\$14.7</del> <u>\$3.20</u> )		
2030	N/A	<del>(\$23.6)</del> <u>\$0.64</u>	<del>(\$24.2</del> \$3.72)	<del>(\$23.8</del> \$3.18)		
Note: YOE is Year of Expenditure.  Source: MTA, May 2007-AECOM Consult, Inc. April 2008.						

# 8.1.3 PROJECT FUNDING

## **Capital Sources**

Project Specific

A total of \$432.2 \$473 million in state and local capital funding has been committed to the Central Subway Project. In addition, the MTA is currently seeking \$762.2 million in federal "New Starts" funding, for a total of \$1,194.4 \$1,235 million in capital funding identified for the Project. These sources are discussed in this

section. Only Alternative 3B is fully funded; and the steps that the MTA is taking to overcome the capital funding shortfalls for the other alternatives are discussed in Section 8.1.4. MTA's funding plan for the Central Subway Project alternatives are is displayed in Table 8-3.

TABLE 8-3
CENTRAL SUBWAY CAPITAL FUNDING PLAN (IN SMILLIONS)

Source	Amount
Federal – 5309 New Starts	\$762
State	\$306
Local	<del>\$126</del> \$167
Total	<del>\$1,194</del> <u>\$1,235</u>
Source: MTA Central Subway FY20089 New Starts Financial Plan	

FTA Section 5309 "New Starts." The Section 5309 New Starts program administered by the Federal Transit Administration (FTA) provides discretionary capital grants for construction of new fixed guideway systems or extensions to existing fixed guideway systems. To receive a New Starts grant, projects must complete a planning and project development process that consists of Alternatives Analysis, Preliminary Engineering, and Final Design phases. The funding program is discretionary and highly competitive, with funding decisions made on the basis of New Starts Criteria specified in law and regulation. Near the completion of Final Design, highly-rated projects are eligible to receive a Full Funding Grant Agreement (FFGA), which defines the scope of the Project, specifies requirements with which the Project sponsor must comply to receive New Starts funds, identifies the multi-year federal financial commitment to the Project, and signals federal intent to seek the specified amounts of funding through future appropriations.

The MTA is seeking a minimum of \$762.2 million in Section 5309 New Starts funding. The MTA started receiving New Starts funds for the Central Subway Project in FY 2003. To date, the MTA has received \$45.3 million in New Starts funds as follows: \$1.5 million in 2003; \$8.9 million in 2004; \$9.9 million in 2005; and \$25 million in 2006, and \$11.74 million approved for 2008. These funds were allocated for preliminary engineering and environmental review. The Central Subway Project still-needs to complete Preliminary Engineering and enter Final Design before it is eligible to receive an FFGA, and the federal government's allocation of New Starts funding to-date does not guarantee that the Central Subway Project will receive an FFGA. A project must also have a "Medium" or higher Overall Rating, have a "Medium" or higher Cost Effectiveness Rating, and be able to be implemented within the available Section 5309 program resources to receive an FFGA. In FTA's FY 20089 New Starts Report to

Congress, the Central Subway Project (Alternative 3AB) received a "Medium" Overall Rating, a "Medium" Local Financial Commitment Rating, a "Medium" Project Justification Rating, a "Medium—Low" Cost Effectiveness Rating, and a "High" <u>Transit Supportive</u> Land Use Rating.

The MTA is currently performing value engineering reviews to lower the capital cost and to improve the Central Subway's Cost Effectiveness Rating.

**State Traffic Congestion Relief Program** (**TCRP**). The San Francisco County Transportation Authority (SFCTA) has committed \$14.0 million in State of California Traffic Congestion Relief Program (TCRP) funds to the Central Subway Project through a Program Supplement for the TCRP funds. A \$140 million TCRP allocation was made to the Third Street Light Rail Project, of which \$126 million was used for the T-Third line (IOS).

**State Regional Improvement Program.** The SFCTA has committed \$92.2 million in State Regional Improvement Program funds to the Central Subway Project. This commitment was made in the Regional Transportation Plan and Resolution #04-62.

**State Infrastructure Bonds (Prop. 1B).** Working in cooperation with MTC, the MTA has secured \$200 million in state infrastructure bond funds for the Project; \$100 million of revenue-based funds, which have been approved by the MTA, and \$100 million in population-based funds, which have been approved by MTC.

**Local (San Francisco County Transportation Authority) Sales Tax.** The SFCTA committed \$126.0 million in Local Proposition K Sales Tax funds to the Central Subway Project in the Proposition K Expenditure Plan. Proposition K, which began collecting revenues in April 2004, is a one-half cent sales tax program approved by San Francisco County voters in November 2003.

#### **Systemwide**

The MTA's 20-year Capital Improvement Program (CIP), covering FY2006-FY2025, is divided into two parts, a State of Good Repair CIP and an Enhancement/Expansion CIP. Muni-The MTA has either planned, programmed, or been awarded funding for all capital projects in the State of Good Repair CIP, which includes the capital projects needed to maintain the current level of service as well as the Central Subway Project Alternative 3AB. The MTA's estimated State of Good Repair CIP expenditures and capital funding forecast are shown in Tables 8-4 and 8-5, respectively.

As shown in Table 8-5, the MTA projects \$4.0 billion in capital funding will be available for the State of Good Repair CIP.<sup>1</sup> This funding projection includes approximately \$416 million in other local funding sources, which are to be determined. Tables 8-4 and 8-5 reflect the 2006 cost estimate for Alternative 3A

-

MTA Central Subway FY2008 New Starts Financial Plan, Figure 9.

TABLE 8-4
TWENTY-YEAR CAPITAL PLAN - STATE OF GOOD REPAIR EXPENDITURES
(IN YOE \$MILLIONS)

Fiscal Year	Fleet	Infrastructure	Facilities	Equipment	Other Projects	Total Expenditures
FY06	\$23	\$98	\$7	\$0	\$20	\$148
FY07	\$16	\$80	\$31		\$3	\$129
FY08	\$14	\$148	\$10	\$0	\$1	\$172
FY09	\$10	\$169	\$1		\$0	\$181
FY10	\$40	\$265			\$0	\$306
FY11	\$42	\$222	\$0		\$0	\$264
FY12	\$85	\$184			\$0	\$269
FY13	\$38	\$159			\$0	\$198
FY14	\$64	\$159			\$0	\$223
FY15	\$154	\$159			\$0	\$313
FY16	\$155	\$159			\$0	\$314
FY17	\$72	\$126			\$0	\$198
FY18	\$128	\$56			\$0	\$184
FY19	\$108	\$29			\$0	\$137
FY20	\$110	\$38			\$0	\$148
FY21	\$83	\$38			\$0	\$121
FY22	\$99	\$38			\$0	\$137
FY23	\$114	\$38			\$0	\$152
FY24	\$156	\$38			\$0	\$194
FY25	\$174	\$38			\$0	\$212
20-Year Total	\$1,684	\$2,239	\$49	\$0	\$24	\$3,996
Percent of Total						
	42.1%	56.0%	1.2%	0.0%	0.6%	100.0%

Source: MTA Central Subway FY2008 New Starts Financial Plan, Figure 11.

of \$1.410.8 million, compared to the current Alternative 3A cost estimate of \$1.418.1 million. Representing 0.2 percent of the State of Good Repair CIP, the change in cost is negligible within the scope of the larger program, and is well within the margin of forecasting error. No additional capital funding beyond the State of Good Repair CIP was projected as of 2006; however, the MTA is updating its funding forecast and the MTA's funding agencies estimate that an additional \$2.2 billion, for a total of \$6.2 billion, might be available for capital improvement projects during the life of the 20-year CIP based on a review of recent regional funding history. These estimates are shown in Table 8-6. If the MTA receives more than \$4.0 billion during the life of the current CIP, the MTA could pursue projects in the Enhancement/Expansion CIP or make other capital investments, although these projects could be deferred if sufficient funding does not become available. A list of the CIP projects and short descriptions can be found in the MTA FY2006-2025 Short Range Transit Plan.

MTA Central Subway FY2008 New Starts Financial Plan, p.10-13, Figure 9 and Figure 10.

http://www.sfmta.com/cms/rsrtp/documents/ShortRangeTransitPlanFy20062025-Web.pdf

TABLE 8-5
TWENTY-YEAR CAPITAL PLAN - STATE OF GOOD REPAIR FUNDING PROJECTIONS
(IN \$MILLIONS YEAR OF OCCURRENCE)

Fiscal Year	Federal	State	Local	Total Funds
FY06	\$106	\$0	\$42	\$148
FY07	\$79		\$50	\$129
FY08	\$111		\$61	\$172
FY09	\$90	\$1	\$89	\$181
FY10	\$173		\$133	\$306
FY11	\$170		\$95	\$264
FY12	\$160		\$108	\$269
FY13	\$140		\$58	\$198
FY14	\$165		\$58	\$223
FY15	\$218		\$95	\$313
FY16	\$206		\$108	\$314
FY17	\$172		\$25	\$198
FY18	\$167		\$17	\$184
FY19	\$87		\$50	\$137
FY20	\$84		\$63	\$148
FY21	\$110		\$11	\$121
FY22	\$126		\$11	\$137
FY23	\$107		\$45	\$152
FY24	\$132		\$61	\$194
FY25	\$160		\$51	\$212
0-Year Total	\$2,763	\$1	\$1,232	\$3,996
ercent of Total	69.1%	0.0%	30.8%	100.0%

TABLE 8-6
CAPTIAL FUNDING ESTIMATES BASED ON CURRENT FUNDING LEVELS
(IN \$MILLIONS YEAR OF OCCURRENCE)

Fiscal Year	Federal	State	Local	Total Funds
FY06	\$106.5	\$0.0	\$48.2	\$154.7
FY07	\$137.7		\$54.0	\$191.6
FY08	\$182.0		\$72.8	\$254.8
FY09	\$177.4		\$119.6	\$296.9
FY10	\$238.0		\$113.0	\$351.0
FY11	\$244.3		\$170.9	\$415.2
FY12	\$250.6		\$102.5	\$353.1
FY13	\$257.0		\$121.5	\$378.5
FY14	\$263.8		\$95.0	\$358.8
FY15	\$270.8		\$97.9	\$368.7
FY16	\$278.1		\$91.5	\$369.0
FY17	\$285.7		\$58.5	\$344.2
FY18	\$240.5		\$42.6	\$283.
FY19	\$221.8		\$43.0	\$264.
FY20	\$230.2		\$66.7	\$296.9
FY21	\$239.0		\$44.0	\$283.0
FY22	\$248.1		\$44.6	\$292.7
FY23	\$257.5		\$45.2	\$302.7
FY24	\$267.3		\$45.8	\$313.
FY25	\$277.6		\$46.5	\$324.0
20-Year Total	\$4,673.8	\$0.0	\$1,523.7	\$6,197.5

#### **Operating Sources**

Project Specific Transit Farebox and Non-farebox Operating Revenue Sources

In 2030 tThe MTA's estimates that the of additional annual fare revenues by from the Central Subway Project would be is \$9.0-7.0 million per year for Alternative 3A, based on the estimated change in ridership and an increase in the average fare that is consistent with the MTA's estimate for inflation (3.2 2.3 percent per year). Alternative 3B is predicted projected to generate slightly less incremental annual revenues of \$8.8-6.6 million and Alternative 2 is expected to generate \$11.6-5.6 million more than the No Project/TSM Alternative. The operating revenue estimates are shown in Table 8-7. MTA has assumed that the Central Subway Project will generate the same non-farebox operating revenue as the No Project/TSM Alternative.

TABLE 8-7
2030 CENTRAL SUBWAY OPERATING REVENUES (NOMINAL\$)

	Alternative 2	Alternative 3A	Alternative 3B
Boardings with Central Subway	283,284,830	281,333,060	281,151,420
Boardings for No Project/TSM Alternative	274,528,660	<del>274,528,660</del>	274,528,660
Change in Boardings	8,756,170	6,804,405	6,622,764
Average Fare	<del>\$1.33</del>	\$1.33	<del>\$1.33</del>
Fare Revenue Generated by Central Subway	<del>\$11,645,710</del>	\$9,049,860	\$8,808,280
Note: Estimates developed using MTA methodolog	gy from MTA Central Subwa	y FY2008 New Starts Financial	Plan, Figure 15 and

TABLE 8-7
2030 CENTRAL SUBWAY OPERATING REVENUES (YOE\$)

	Alternative 2	Alternative 3A	Alternative 3B
Light Rail, Bus Trolley Bus, and Historic Streetcar			
Boardings with Central Subway	<u>262,855,770</u>	265,115,520	264,783,700
Boardings for No Project/TSM Alternative	<u>259,447,570</u>	259,447,570	<u>259,447,570</u>
Change in Boardings	<u>3,408,200</u>	<u>5,66,950</u>	<u>5,336,130</u>
Average Fare	<u>\$0.98</u>	<u>\$0.98</u>	<u>\$0.98</u>
Fare Revenue Generated by Central Subway	<u>\$3,325,750</u>	\$5,530,840	<u>\$5,207,040</u>
Cable Car			
Boardings with Central Subway	11,717,740	11,591,460	11,573,020
Boardings for No Project/TSM Alternative	11,329,200	11,329,200	11,329,200
Change in Boardings	388,540	262,260	243,820
Average Fare	<u>\$5.79</u>	<u>\$5.79</u>	<u>\$5.79</u>

Fare Revenue Generated by Central Subway	\$2,250,580	<u>\$1,519,120</u>	<u>\$5,579,950</u>
<b>Total Change in Boardings</b>	3,796,740	<u>5,930,210</u>	<u>5,579,950</u>
Total Fare Revenue Generated by Central Subway	\$5,576,330	<u>\$7,049,950</u>	<u>\$6,619,330</u>

Note: YOE is Year of Expenditure.

Estimates developed using MTA methodology from MTA Central Subway FY2009 New Starts Financial Plan and updated MTA boarding estimates.

# Systemwide

The MTA has estimated the amount of revenue available for operating and maintaining the New Starts Project while maintaining the existing and proposed level of service. This estimate is shown in Table 8-8. It also assumes two new revenue measures—requiring third party approval. The first of these is an increase to the parking tax of 10 percent, from the current rate of 25 percent to a proposed rate of 35 percent. The MTA's analysis assumes it would be approved by voters in FY2008 that was approved by voters in November 2007 and will begin to generate additional revenues in FY2009. The second new revenue source MTA staff is currently pursing is the development of a Transit Operations fee. proactive management of parking collections in on-street meters and off-street parking facilities generating an expected increase of \$30 million annually.

The MTA's operating financial plan is based on its estimates of long term growth trends rather than the budget estimate or requirements for any given year. The MTA has indicated that deficits or surpluses shown in Table 8-8 are for planning purposes only, and are intended to flag years in which revenue

-

Maintaining existing service levels is required to receive a Federal New Starts Full Funding Grant Agreement.

<sup>&</sup>lt;sup>5</sup> MTA Central Subway FY2008 New Starts Financial Plan, p.10-27.

DELETED TABLE 8-8
MTA 20-YEAR FINANCIAL PLAN INCLUDING CENTRAL SUBWAY ALTERNATIVE 3A(YOE \$MILLIONS)

								( – – –	- 4-1-		0 - 10	,									
	Total	FY06	FY07	FY08	FY09	FY10	FY11	FY12	FY13	FY14	FY15	FY16	FY17	FY18	FY19	FY20	FY21	FY22	FY23	FY24	FY25
SOURCES																					
Operating																					
Fare Revenues	\$4,152	\$131	\$159	\$159	\$159	\$179	\$179	\$179	\$197	\$197	\$197	\$216	\$216	\$216	\$236	\$236	\$236	\$259	\$259	\$259	\$284
Parking Revenues	4,847	173	177	182	190	196	202	211	218	225	234	242	249	260	268	277	288	298	307	320	330
Parking Tax Increase	198	0	0	0	9	9	10	10	10	10	11	11	12	12	12	13	13	13	14	14	15
New Cong. Mgmt/Trans. Imp. Fee	221	0	0	0	10	10	11	11	11	12	12	12	13	13	14	14	15	15	16	16	17
Charges for Service	137	5	5	5	5	6	6	6	6	6	6	7	7	7	8	8	8	8	8	8	9
Intergovernmental Revenue	3,032	91	114	151	122	125	129	133	137	141	146	151	155	160	166	171	176	182	188	194	200
Miscellaneous Revenue	755	14	29	30	31	32	33	34	35	36	37	38	40	41	42	44	45	46	48	49	51
Gen. Fund Cont Prop E Form.	4,150	140	154	160	167	172	178	184	189	195	202	208	215	222	229	236	244	252	260	268	27€
Use of Carryforward Fund Bal.	9	0	9	0	0	0	0	0	0	0	0	0	0	0	0	0	0	0	0	0	(
Interdepartmental Recoveries	419	15	16	16	17	17	18	18	19	20	20	21	22	22	23	24	25	25	26	27	28
Departmental Transfer Adj.	(256)	(9)	(10)	(10)	(10)	(11)	(11)	(11)	(12)	(12)	(12)	(13)	(13)	(14)	(14)	(15)	(15)	(15)	(16)	(16)	(17
Dedicated Paratransit Funding	351	16	16	16	16	16	16	17	17	17	17	18	18	18	18	19	19	19	19	20	20
Special Revenue - TIDF	247	10	10	10	10	10	10	11	11	11	12	12	13	13	13	14	14	15	15	16	10
Total Operating Sources	18,262	586	679	720	726	764	781	802	839	859	882	923	945	970	1,015	1,040	1,068	1,117	1,144	1,175	1,22
Capital - State of Good Repair																					
Federal	2,763	106	79	111	90	173	170	160	140	165	218	206	172	167	87	84	110	126	107	132	160
State	1	0	0	0	1	0	0	0	0	0	0	0	0	0	0	0	0	0	0	0	
Local	1,232	42	50	61	89	133	95	108	58	58	95	108	25	17	50	63	11	11	45	61	5
Total Capital Sources	3,996	148	129	172	181	306	264	269	198	223	313	314	198	184	137	148	121	137	152	194	21
Total Sources	22,259	734	808	893	906	1,069	1,046	1,071	1,037	1,082	1,195	1,237	1,143	1,154	1,152	1,187	1,188	1,254	1,296	1,368	1,44
USES																					
Operating																					
Platform Salaries	4,124	128	144	150	156	162	169	176	183	190	198	206	214	222	231	240	250	260	270	281	293
Other Salaries	4,357	157	168	172	174	180	186	192	198	204	211	217	224	232	239	247	254	263	271	280	28
Fringe Benefits	6,795	114	131	144	158	174	191	210	231	254	280	308	339	373	410	451	496	545	600	660	72
Overhead	191	7	7	7	8	8	8	8	9	9	9	10	10	10	10	11	11	12	12	12	1
Non-Personal Services	3,201	109	121	125	129	133	137	141	146	151	155	160	165	171	176	182	188	194	200	206	21
Materials and supplies, incl. fuel	1,041	35	39	41	42	43	45	46	47	49	51	52	54	56	57	59	61	63	65	67	6
Capital/Facilities Expenditures	162	3	25	28	5	5	5	5	5	6	6	6	6	6	7	7	7	7	8	8	
Services of Other Departments	1,039	36	39	40	42	43	44	46	47	49	50	52	54	55	57	59	61	63	65	67	6
Debt Service	171	8	9	9	9	9	9	9	9	9	9	9	9	9	9	9	9	9	9	9	
Allocated Charges	(381)	(14)	(14)	(15)	(15)	(16)	(16)	(17)	(17)	(18)	(18)	(19)	(20)	(20)	(21)	(22)	(22)	(23)	(24)	(24)	(2
Appropriated Rev Res. & Des.	202	1	10	10	10	10	10	11	11	11	11	11	11	11	11	11	11	11	11	11	1
Repay Breda Money	7	0	0	1	1	1	1	1	1	1	0	0	0	0	0	0	0	0	0	0	
Service Plan Changes	(57)	0	0	0	0	5	5	5	5	5	5	(8)	(8)	(8)	(8)	(9)	(9)	(9)	(9)	(10)	(1
Fransfer to Unapprop. Fund Bal.	23	0	0	9	8	7	0	0	0	0	0	0	0	0	0	0	0	0	0	0	`
Total Operating Uses	20,875	586	679	720	726	764	794	833	875	919	966	1,003	1,058	1,116	1,178	1,245	1,316	1,394	1,477	1,566	1,66
Capital - State of Good Repair																					
Fleet	1,684	23	16	14	10	40	42	85	38	64	154	155	72	128	108	110	83	99	114	156	174
nfrastructure	2,239	98	80	148	169	265	222	184	159	159	159	159	126	56	29	38	38	38	38	38	38
acilities	49	7	31	10	1	0	0	0	0	0	0	0	0	0	0	0	0	0	0	0	(
Equipment	0	0	0	0	0	0	0	0	0	0	0	0	0	0	0	0	0	0	0	0	(
Other Projects	24	20	3	1	0	0	0	0	0	0	0	0	0	0	0	0	0	0	0	0	(
Total Capital Uses	3,996	148	129	172	181	306	264	269	198	223	313	314	198	184	137	148	121	137	152	194	212
Total Uses	\$24,872	\$734	\$808	\$893	\$906	\$1,069	\$1,058	\$1,102	\$1,072	\$1,142	\$1,279	\$1,318	\$1,255	\$1,299	\$1,315	\$1,392	\$1,437	\$1,530	\$1,629	\$1,760	\$1,875
Projected Surplus (Deficit) Note: Data reflects the combined to	(\$2,613) otal for the		<b>\$0</b> ipal Tra	(\$0) ansporta	<b>\$0</b> tion Age	\$0 ency, whice	(\$12) th include	(\$31) s Muni an	(\$36) d DPT.	(\$60)	(\$84)	(\$81)	(\$113)	(\$145)	(\$162)	(\$205)	(\$249)	(\$277)	(\$333)	(\$392)	(\$434

Source: MTA, 2007

# **NEW TABLE 8-8**

# MTA 30-YEAR FINANCIAL PLAN INCLUDING CENTRAL SUBWAY ALTERNATIVE 3B (YOE \$MILLIONS)

The section of the se											7-	<u> </u>			1	<u> </u>																
## PRI FRI FRI FRI FRI FRI FRI FRI FRI FRI F	CAPITAL SOURCES OF FUNDS																															Tot
See Method Metho	(Year of Expenditure Dollars in Millions) Fiscal Year	2007	2008	2009	2010	2011	2012	2013	2014	2015	2016	2017	2018	2019	2020	2021	2022	2023	2024	2025	2026	2027	2028	2029	2030	2031	2032	2033	2034	2035	2036	2007 - 20
See Methods with a proper seed of the proper seed o	FY07 & FY08 Capital Funding - Non-Central Subway Project Sources	\$172.15																														\$604.3
See	Transfer from Operations Dedicated Revenues																															\$7,263.5 \$0.0
Scheller Charles Charl	Federal Grants																															
Seeper Se	FTA: Section 5307 Urbanized Area Formula Program																														\$63.22	\$1,501.2
See																																
See																																
The contribution for co																																\$2331
will plant p																																\$0.0
well proposed programme frequency (1) well pr	Federal Surface Transportation Departm																															\$27.7
See Plane William will all angeline will all all all all all all all all all																																\$18.9
The support from property of the grown of th	Subtotal Federal Grants	\$0,00	\$8,25	\$70,21	\$95,15	\$187,29	\$222,71	\$188,55	\$234.97	\$279.92	\$236,73	\$136.43	\$164,74	\$112,10	\$101.92	\$173,30	\$122,05	\$99,14	\$68,06	\$134,59	\$141.73	\$89,11	\$106,61	\$110,51	\$114,57	\$118,79	\$123,18	\$127,75	\$132,49	\$137,43	\$142,57	\$3,980,8
The support from property of the grown of th	State Grants																															
The first specimen hard-frequene (1978)  1.		\$4.00	\$0.00	\$30.00	\$32.20	\$26.00	\$0.00	\$0.00	\$0.00	\$0.00	\$0.00	\$0.00	\$0.00	\$0.00	\$0.00	\$0.00	\$0.00	\$0.00	\$0.00	\$0.00	\$0.00	\$0.00	\$0.00	\$0.00	\$0.00	\$0.00	\$0.00	\$0.00	\$0.00	\$0.00	\$0.00	\$92.2
1 with substanting and substan	State Traffic Congestion Relief Program (TCRP)	\$0.00	\$0.00	\$9.00	\$0.00	\$0.00	\$0.00	\$0.00	\$0.00	\$0.00	\$0.00	\$0.00	\$0.00	\$0.00	\$0.00	\$0.00	\$0.00	\$0.00	\$0.00	\$0.00	\$0.00	\$0.00	\$0.00	\$0.00	\$0.00	\$0.00	\$0.00	\$0.00	\$0.00	\$0.00	\$0.00	\$9.0
1 1 1 1 1 1 1 1 1 1 1 1 1 1 1 1 1 1 1	State Infrastructure Bond Funds - Prop 1B (MTC)	\$0.00	\$0.00	\$0.00	\$0.00	\$100.00	\$0.00	\$0.00	\$0.00	\$0.00	\$0.00	\$0.00	\$0.00	\$0.00	\$0.00	\$0.00	\$0.00	\$0.00	\$0.00	\$0.00	\$0.00	\$0.00	\$0.00	\$0.00	\$0.00	\$0.00	\$0.00	\$0.00	\$0.00	\$0.00	\$0.00	\$100.0
1 Case 1 Case 1 Case 1 Case 2 Case 3	State Infrastructure Bond Funds - Prop 1B (MTA)					\$173.60																										\$368.0
See																																\$60.0
Sept 1																																\$7.14
See - Proposition - 1	Subtotal State Grants	\$4.00	\$0.00	\$68.81	\$62.00	\$305,80	\$29.80	\$29.81	\$29.81	\$29.82	\$23.67	\$23.#3	\$24.00	80.23	\$0.24	80.24	\$0.25	\$0.25	\$0.26	\$0.26	\$0.27	\$0.27	80.28	80.29	80,29	\$0.30	\$0.30	\$0.31	80.32	80.32	\$0.33	\$636.36
LaA-Maria-	Local Grants																															
	AB 664 - Bridge Tolls																															\$60.84
P. S. P. F. C. P. F. P. S. P. F. S. P. S																																\$5.6
p See Processed Seek Tar. Processed Seek Ta																																\$1.4
- Marting Mart																																
See Prince princ																																
Second Properties   Seco																																\$0.1
Seed Leaf Clarge																																\$397.61
Second Processes   Second Proc																																\$2,0\$5.95
among proposeds    100		50.00																														\$0.00
Separate Remarks Commented Propries (1900 800 800 800 800 800 800 800 800 800												*****											*****		*****					*****		
		\$0.00	50.00	\$0.00	\$0.00	\$0.00	\$0.00	50.00	\$0.00	50.00	\$0.00	\$0.00	\$0.00	\$0.00	50.00	\$0.00	\$0.00	\$0.00	50.00	\$0.00	50.00	\$0.00	\$0.00	50.00	\$0.00	50.00	\$0.00	50.00	\$0.00	50.00	\$0.00	\$0.00
Secretary Secret	Conventional Road																															\$0.00
Seal Part   Sea	Short-term financing (Line of Credit)	\$0.00	\$0.00	\$0.00	\$0.00	\$0.00	\$0.00	\$0.00	\$0.00	\$0.00	\$0.00	\$0.00	\$0.00	\$0.00	\$0.00	\$0.00	\$0.00	\$0.00	\$0.00	\$0.00	\$0.00	\$0.00	\$0.00	\$0.00	\$0.00	\$0.00	\$0.00	\$0.00	\$0.00	\$0.00	\$0.00	\$0.00
Second Review   Second Revie	Subtotal Financing Program	\$0.00	\$0.00	\$0.00	\$0.00	\$0.00	\$0.00	\$0.00	\$0.00	\$0.00	\$0.00	\$0.00	\$0.00	\$0.00	\$0.00	\$0.00	\$0.00	\$0.00	\$0.00	\$0.00	\$0.00	\$0.00	\$0.00	\$0.00	\$0.00	\$0.00	\$0.00	\$0.00	\$0.00	\$0.00	\$0.00	\$0.00
Second Review   Second Revie	New Capital Revenue																															
THIS SHAP SHAPE SH	Future Capital Revenue		\$0.00								\$180.66																					\$3,064.21
Fiscal Yeal Septembles		\$0.00	\$0.00	\$0.37	\$0.34	\$0.19	\$0.04	\$172.24	\$386.58	\$141.20	\$180.66	\$0.00	\$0.00	\$0.00	\$0.00	\$302.19	\$112.41	\$60.86	\$254.75	\$1,091.39	\$0.00	\$0.00	\$0.00	\$66.34	\$294.66	\$0.00	\$0.00	\$0.00	\$0.00	\$0.00	\$0.00	\$3,064.21
Fixed Subsey Project    Cash Subsey Project	TOTAL CAPITAL SOURCES OF FUNDS	\$176.19	\$443.69	\$335.49	\$334.62	\$727.06	\$438.95	\$558.84	\$817.48	\$676.39	\$686.16	\$375.34	\$408.18	\$399.62	\$397.32	\$735.46	\$502.82	\$486.65	\$660.68	\$1,589.37	\$486.15	\$495.03	\$510.19	\$612.01	\$835.02	\$595.83	\$610.22	\$650.54	\$664.42	\$711.25	\$714.15	\$17,635.12
Fixed Subsey Project    Cash Subsey Project	CARITAL HEER OF SUMBE																															Tota
Hast Salphay Project    S16-95   \$17.80   \$22.14   \$85.85   \$27.865   \$39.81   \$27.865   \$39.91   \$19.25   \$50.00   \$50.		1 2007	2000	2000	2040	2044	2042	2042	2044	2045	2044	2047	2040	2040	2020	2024	2422	2022	2024	2025	2020	2027	2420	2020	2020	2024	2022	2422	2024	2425	2020	
Colstand		2007	2000	2007	2010	2911	2012	2013	2014	2010	2010	2017	2010	2019	2020	2021	2022	2023	2924	2020	2020	2021	2020	2023	2030	2031	2032	2033	2034	2033	2036	2001 - 203
Program   1962		810.00	£17.00	£22.14	BCE 02	e220 pp	£210.10	#27E CE	£100.01	£122.25	en nn	en no	en no	en no	ED 00	<b>80.00</b>	en on	en nn	en m	en on	en on	<b>\$0.00</b>	<b>80.00</b>	en on	<b>80.00</b>	80.00	\$0.00	<b>80.00</b>	en no	en no	en on	\$1,273.74
He Capital Programs  For Capital Programs  F																																\$1,273,74
Figure   F				023174			0010110	0210100						******												00,00				*****		0.11213114
# Program   \$100	FY07 CIP	\$150.20	\$0.00	en nn	en nn	en nn	en nn	<b>6</b> 0 00	<b>\$</b> 0.00	en nn	en nn	\$0.00	en no	en nn	\$0.00	€n nn	en nn	en nn	en nn	en on	\$0.00	en nn	en nn	\$0.00	en nn	60 OO	en nn	\$0.00	¢n nn	en nn	<b>6</b> 0 00	\$159.2
Assistance Program    50.0   \$2.0 \cdot \c																																\$5,851.3
Filles Program    500   \$161   \$17.76   \$15.95   \$1.96   \$1.97   \$1.95   \$1.20   \$1.12   \$1.14   \$1.19   \$1.27   \$1.146   \$1.146   \$1.147   \$1.146   \$1.147   \$1.146   \$1.147   \$1.146   \$1.147   \$1.146   \$1.1	nfrastructure Program	\$0.00			\$155.65	\$247.04	\$0.00		\$433.00		\$152.05	\$147.00																				\$6,000.0
Figure   Part	acilities Program	\$0.00	\$81.61	\$57.78	\$76.34	\$59.03	\$44.61	\$8.19	\$8.44	\$8.75	\$9.06	\$13.19	\$9.52	\$9.88	\$10.20	\$10.57	\$15.90	\$11.21	\$11.48	\$11.90	\$12.27	\$34.21	\$12.08	\$12.48	\$12.84	\$13.30	\$18.92	\$14.01	\$14.48	\$14.73	\$15.06	\$632.0
S19.39 \$12.44 \$3M.85 \$24.45 \$3M.85 \$24.45 \$3M.85 \$3M.45 \$3M.85 \$3	Equipment Program	\$0.00	\$1.83	\$24.73	\$32:56	\$28.11	\$26.11	\$38.70	\$38.13	\$39.24	\$40.34	\$43.66	\$43.67	\$43.39	\$44.27	\$45.36	\$47.70	\$49.81	\$48.53	\$49.87	\$50.69	\$59.50	\$55.98	\$55.16	\$56.12	\$57.50	\$59.74	\$62.35	\$60.85	\$61.19	\$62.14	\$1,327.2
Sample Program    Sample   Sam	Future Rehabilitation & Replacement for Expansion Projects	\$0.00	\$0.00	\$0.00	\$0.00	\$0.00	\$0.00	\$0.00	\$0.00	\$0.00	\$0.00	\$0.00	\$0.00	\$0.42	\$0.87	\$1.45	\$3.09	\$8.76	\$16.66	\$23.55	\$28.53	\$31.84	\$31.84	\$31.84	\$31.84	\$31.84	\$31.84	\$31.84	\$31.84	\$31.84	\$31.84	\$401.7
incepal	Fotal Other Capital Programs	\$159.20	\$422.64	\$304.05	\$264.55	\$496.09	\$120.07	\$261.57	\$594.85	\$560.04	\$680.54	\$267.02	\$262.01	\$520.67	\$280.88	\$933.45	\$534.31	\$490.33	\$641.46	\$1,504.68	\$551.99	\$454.22	\$385.98	\$770.16	\$827.04	\$348.15	\$394.60	\$828.80	\$548.92	\$414.02	\$419.09	\$15,241.35
Intering Free Proof and Construction (1970) 1970 1970 1970 1970 1970 1970 1970 1970	Financing Program																															
Frience-of-Procept from Co-entropical Carl TECP 9.00 9.00 9.00 9.00 9.00 9.00 9.00 9.0	Principal	\$0.00	\$0.00	\$0.00	\$0.00	\$0.00	\$0.00	\$0.00	\$0.00	\$0.00	\$0.00	\$0.00	\$0.00	\$0.00	\$0.00	\$0.00	\$0.00	\$0.00	\$0.00	\$0.00	\$0.00	\$0.00	\$0.00	\$0.00	\$0.00	\$0.00	\$0:00	\$0.00	\$0.00	\$0.00	\$0.00	\$0.0
information of Cumulative TECP   50.0	Interest												\$0.00	\$0.00	\$0.00															\$0.00	\$0.00	\$0.0
nety methy short of the financing Facily Fees 10.0 \$10	Refinanced Principal from Constr/Rail Car TECP																															\$0.0
helf Instance   10,00	Reissuance of Cumulative TECP																															\$0.0
## Service Fund ## 100 \$10.0 \$	Surety																															\$0.0
## Professional Public Registration   \$9.00	Debt Issuance																															\$0.0
## Aprillar Francisco   \$10.0	Debt Service Reserve Fund																															\$0.0
\$0.00 \$0.00																																\$0.0
TAL CAPITAL USES OF FUNDS \$176.15 \$440.44 \$2327.19 \$2300.30 \$1722.65 \$436.23 \$436.23 \$436.23 \$4376.15 \$490.54 \$267.02 \$262.01 \$520.65 \$260.07 \$1200.00 \$1200.00 \$1530.33 \$461.16 \$15,961.60 \$1550.90 \$454.22 \$1385.90 \$170.16 \$6927.04 \$540.15 \$190.60 \$1280.00 \$1280.02 \$414.02 \$419.00 \$165.15 \$1000.00 \$1																																\$0.0 \$0.0
T CAPITAL CASH FLOW [ 90.03 53.25 50.30 54.24 54.41 52.72 521.62 523.32 (156.00) 55.62 5106.31 5446.17 (1521.05) 5116.44 (197.29) (131.49) (153.00) 519.22 504.69 (165.04) 540.01 512.22 (150.15) 57.50 5247.60 5215.63 (170.26) 5115.49 527.23 525.07 51.11					1000000										1200100			*******	,,,,,,,,	**********	*******				*******							\$16,515.1
	IET CAPITAL CASH FLOW	\$0.03	\$3.25	\$8.30	\$4.24	\$4.41	\$2.72	\$21.62	\$23.32	(\$16.00)	\$5.62	\$108.31	\$146.17	(\$121.05)	\$116,44	(\$197.99)	(\$31.49)	(\$3.68)	\$19.22	\$84.69	(\$65.84)	\$40.81	\$124.21	(\$158.15)	\$7.98	\$247.68	\$215.63	(\$178.26)	\$115.49	\$297.23	\$295.07	\$1,119.5

Source: AE Com April 2008

# **NEW TABLE 8-8 (CONTINUED)**

# MTA 30-YEAR FINANCIAL PLAN INCLUDING CENTRAL SUBWAY ALTERNATIVE 3B (YOE \$MILLIONS)

										7 -		<b>-</b> ΨΙ,			110	_															
OPERATING SOURCES OF FUNDS																															Total
(Year of Expenditure Dollars in Millions) Fiscal Year	2007	2008	2009	2010	2011	2012	2013	2014	2015	2016	2017	2018	2019	2020	2021	2022	2023	2024	2025	2026	2027	2028	2029	203	203	1 2032	2033	2034	2035	2036	2007 - 2036
Passenser Revenue	\$133.76	\$133.46	\$141.30	\$158.95	\$167.90	\$176.93	\$193.58	\$200.44	\$211.89	\$228.02	\$231.56	\$233.38	\$254.26	\$256.90	\$259.63	\$282.11	\$284.84	\$287.54	\$310.83	\$313.57	\$316.86	\$341.06	\$344.69	\$347.82	\$374.37	\$377.77	\$381.52	\$401.06	\$403.36	\$406.86	\$8,156.20
Parking Revenues																															
Parking Revenues	\$51.25	\$65.57	\$70.91	\$73.24	\$78.47	\$80.56	\$87.29	\$88.71	\$95.72	\$98.42	\$105.15	\$107.65	\$116.44	\$118.79	\$127.66	\$131.31	\$140.49	\$143.27	\$154.40	\$156.93	\$168.38	\$172.46	\$184.95	\$188.19	\$202.20	\$205.56	\$219.93	\$224.48	\$236.96	\$240.64	\$4,135.99
Parking Tax Revenue	\$22.29	\$24.18	\$26.15	\$27.01	\$28.94	\$29.71	\$32.19	\$32.71	\$35.30	\$36.29	\$38.77	\$39.70	\$42.94	\$43.80	\$47.07	\$48.42	\$51.81	\$52.83	\$56.94	\$57.87	\$62.09	\$63.60	\$68.20	\$69.40	\$74.56	\$75.80	\$81.10	\$82.78	\$87.38	\$88.73	\$1,528.54
Fixed	\$88.74	\$89.22	\$96.49	\$99.67	\$106.78	\$109.62	\$118.79	\$120.72	\$130.26	\$133.93	\$143.08	\$146.49	\$158.45	\$161.65	\$173.72	\$178.68	\$191.18	\$194.96	\$210.11	\$213.55	\$229.14	\$234.69	\$251.69	\$256.09	\$275.16	\$279.73	\$299.28	\$305.47	\$322.46	\$327.46	\$5,647.26
Permits	\$5.98	\$5.49	\$5.94	\$6.13	\$6.57	\$6.74	\$7.31	\$7.43	\$8.01	\$8.24	\$8.80	\$9.01	\$9.75	\$9.94	\$10.69	\$10.99	\$11.76	\$11.99	\$12.93	\$13.14	\$14.10	\$14.44	\$15.48	\$15.75	\$16.93	\$17.21	\$18.41	\$18.79	\$19.84	\$20.15	\$347.94
Parking Fees	\$5.12	\$6.68	\$7.23	\$7.47	\$8.00	\$8.21	\$8.90	\$9.04	\$9.76	\$10.03	\$10.72	\$10.98	\$11.87	\$12.11	\$13.01	\$13.39	\$1432	\$14.61	\$15.74	\$16.00	\$17.17	\$17.58	\$18.86	\$19.19	\$20.62	\$20.96	\$22.42	\$22.89	\$24.16	\$24.53	\$421.57
ther Operating Revenues																															
Rental Income	\$2.44	\$2.10	\$2.16	\$2.23	\$2.28	\$2.34	\$2.42	\$2.46	\$2.53	\$2.60	\$2.65	\$2.71	\$2.80	\$2.85	\$2.92	\$3.01	\$3.07	\$3.13	\$3.22	\$3.27	\$3.34	\$3.42	\$3.50	\$3.56	\$3.65	\$3.71	\$3.78	\$3.86	\$3.88	\$3.94	\$89.85
Advertising	\$5.21	\$8.22	\$8.71	\$9.23	\$9.79	\$10.37	\$10.99	\$11.65	\$11.99	\$12.33	\$12.56	\$12.86	\$13.26	\$13.53	\$13.86	\$14.26	\$14.55	\$14.83	\$15.24	\$15.49	\$15.85	\$16.23	\$16.60	\$16.89	\$17.30		\$17.94	\$18.31	\$18.41	\$18.70	\$412.75
Auni Feeder to BART	\$2.52	\$2.40	\$2.48	\$2.56	\$2.61	\$2.68	\$2.77	\$2.82	\$2.90	\$2.98	\$3.03	\$3.11	\$3.20	\$3.27	\$3.35	\$3.45	\$3.51	\$3.58	\$3.68	\$3.74	\$3.83	\$3.92	\$4.01	\$4.08	\$4.18		\$4.33	\$4.42	\$4.45	\$4.52	\$102.65
aratransit Revenue	\$1.36	\$1.41	\$1.46	\$1.51	\$1.54	\$1.58	\$1.63	\$1.66	\$1.71	\$1.76	\$1.79	\$1.83	\$1.89	\$1.93	\$1.97	\$2.03	\$2.07	\$2.11	\$2.17	\$2.21	\$2.26	\$2.31	\$2.36	\$2.40	\$2.46		\$2.55	\$2.61	\$2.62	\$2.66	\$60.34
roof of Payment Revenue	\$0.18	\$0.16	\$0.16	\$0.17	\$0.17	\$0.18	\$0.18	\$0.18	\$0.19	\$0.20	\$0.20	\$0.20	\$0.21	\$0.21	\$0.22	\$0.23	\$0.23	\$0.23	\$8.24	\$0.25	\$0.25	\$0.26	\$0.26	\$0.27	\$0.27		\$0.28	\$0.29	\$0.29	\$0.30	\$6.74
Aiscellaneous	\$0.27	\$0.03	\$0.03	\$0.03	\$0.03	\$0.03	\$0.03	\$0.03	\$0.03	\$0.04	\$0.04	\$0.04	\$0.04	\$0.04	\$0.04	\$0.04	\$0.04	\$0.04	\$0.04	\$0.05	\$0.05	\$0.05	\$0.05	\$0.05	\$0.05	\$0.05	\$0.05	\$0.05	\$0.05	\$0.05	\$1.45
erating Assistance																															
Fransit Operating Assistance	\$0.00	\$3.81	\$0.00	\$0.00	\$0.00	\$0.00	\$0.00	\$0.00	\$0.00	\$0.00	\$0.00	\$0.00	\$0.00	\$0.00	\$0.00	\$0.00	\$0.00	\$0.00	\$0.00	\$0.00	\$0.00	\$0.00	\$0.00	\$0.00	\$0.00	\$0.00	\$0.00	\$0.00	\$0.00	\$0.00	\$3.81
TA Grants	\$0.00	\$4.57	\$0.00	\$0.00	\$0.00	\$0.00	\$0.00	\$0.00	\$0.00	\$0.00	\$0.00	\$0.00	\$0.00	\$0.00	\$0.00	\$0.00	\$0.00	\$0.00	\$0.00	\$0.00	\$0.00	\$0.00	\$0.00	\$0.00	\$0.00		\$0.00	\$0.00	\$0.00	\$0.00	\$4.57
as Tax Adjustment	\$1.32	\$3.47	\$3.58	\$3.70	\$3.78	\$3.88	\$4.01	\$4.07	\$4.19	\$4.31	\$4.39	\$4.49	\$4.63	\$4.73	\$4.84	\$4.98	\$5.08	\$5.18	\$5.33	\$5.41	\$5.54	\$5.67	\$5.80	\$5.90	\$6.04		\$6.27	\$6.40	\$6.43	\$6.53	\$146.08
State Sales Tax	\$29.95	\$34.44	\$35.52	\$36.69	\$37.47	\$38.47	\$39.76	\$40.41	\$41.58	\$42.75	\$43.54	\$44.57	\$45.98	\$46.91	\$48.07	\$49.44	\$50.43	\$51.43	\$52.85	\$53.72	\$54.95	\$56.28	\$57.54	\$58.55	\$59.98		\$62.19	\$63.48	\$63.84	\$64.83	\$1,466.60
Prop. 42 Gas Tax Revenue	\$6.81	\$6.11	\$6.30	\$6.51	\$6.65	\$6.82	\$7.05	\$7.17	\$7.38	\$7.58	\$7.72	\$7.91	\$8.16	\$8.32	\$8.53	\$8.77	\$8.95	\$9.12	\$9.38	\$9.53	\$9.75	\$9.99	\$10.21	\$10.39	\$10.64		\$11.03	\$11.26	\$11.33	\$11.50	\$261.69
TDA Sales Tax	\$37.74	\$35.83	\$36.96	\$38.18	\$38.99	\$40.03	\$41.37	\$42.04	\$43.27	\$44.49	\$45.30	\$46.38	\$47.85	\$48.81	\$50.02	\$51.45	\$52.47	\$53.51	\$54.99	\$55.89	\$57.18	\$58.56	\$59.88	\$60.92	\$62.41		\$64.71	\$66.05	\$66.42	\$67.45	\$1,532.60
F. Transportation Authority	\$7.80	\$9.67	\$9.97	\$10.30	\$10.52	\$10.80	\$11.17	\$11.35	\$11.68	\$12.01	\$12.23	\$12.52	\$12.91	\$13.17	\$13.50	\$13.88	\$14.16	\$14.44	\$14.84	\$15.08	\$15.43	\$15.81	\$16.16	\$16.44	\$16.84		\$17.47	\$17.83	\$17.93	\$18.20	\$411.24
ART ADA	\$1.08	\$1.25	\$1.29	\$1.33	\$1.36	\$1.40	\$1.44	\$1.47	\$1.51	\$1.55	\$1.58	\$1.62	\$1.67	\$1.70	\$1.74	\$1.79	\$1.83	\$1.87	\$1.92	\$1.95	\$1.99	\$2.04	\$2.09	\$2.13	\$2.18		\$2.26	\$2.30	\$2.32	\$2.35	\$53.23
ndge Tolls	\$0.09	\$2.50	\$2.50	\$2.50	\$2.50	\$2.50	\$2.50	\$2.50	\$2.50	\$2.50	\$2.50	\$2.50	\$2.50	\$2.50	\$2.50	\$2.50	\$2.50	\$2.50	\$2.50	\$2.50	\$2.50	\$2.50	\$2.50	\$2.50	\$2.50		\$2.50	\$2.50	\$2.50	\$2.50	\$72.59
TA	\$9.34	\$18.81	\$19.40	\$20.04	\$20.47	\$21.01	\$21.72	\$22.07	\$22.71	\$23.36	\$23.78	\$24.35	\$25.12	\$25.63	\$26.26	\$27.01	\$27.55	\$28.09	\$28.87	\$29.34	\$30.02	\$30.75	\$31.44	\$31.99	\$32.77		\$33.98	\$34.68	\$34.87	\$35.41	\$794.15
arryover Funds from FY06	\$19.61	\$0.00	\$0.00	\$0.00	\$0.00	\$0.00	\$0.00	\$0.00	\$0.00	\$0.00	\$0.00	\$0.00	\$0.00	\$0.00	\$0.00	\$0.00	\$0.00	\$0.00	\$0.00	\$0.00	\$0.00	\$0.00	\$0.00	\$0.00	\$0.00		\$0.00	\$0.00	\$0.00	\$0.00	\$19.61
Separtmental Transfer Adjustment	\$19.29	\$35.26	\$36.37	\$37.57	\$38.37	\$39.39	\$40.72	\$41.38	\$42.58	\$43.78	\$44.58	\$45.65	\$47.09	\$48.04	\$49.22	\$50.63	\$51.64	\$52.66	\$54.12	\$55.01	\$56.27	\$57.64	\$58.93	\$59.96	\$61.43		\$63.69	\$65.01	\$65.37	\$66.38	\$1,490.50
eneral Fund Support	\$158.28	\$178.92	\$184.55	\$190.63	\$194.70	\$199.88	\$206.60	\$209.95	\$216.05	\$222.14	\$226.21	\$231.60	\$238.92	\$243.75	\$249.76	\$256.90	\$262.03	\$267.20	\$274.61	\$279.11	\$285.52	\$292.44	\$298.99	\$304.23	\$311.67		\$323.15	\$329.83	\$331.68	\$336.83	\$7,622.96
ate and Local Assistance	\$0.00	\$0.00	\$0.00	\$0.00	\$0.00	\$0.00	\$0.00	\$0.00	\$0.00	\$0.00	\$0.00	\$0.00	\$0.00	\$0.00	\$0.00	\$0.00	\$0.00	\$0.00	\$0.00	\$0.00	\$0.00	\$0.00	\$0.00	\$0.00	\$0.00		\$0.00	\$0.00	\$0.00	\$0.00	\$0.00
TA Sec 5307 Preventative Maintenance	\$0.00	\$0.00	\$0.00	\$0.00	\$0.00	\$0.00	\$0.00	\$0.00	\$0.00	\$0.00	\$0.00	\$0.00	\$0.00	\$0.00	\$0.00	\$0.00	\$0.00	\$0.00	\$0.00	\$0.00	\$0.00	\$0.00	\$0.00	\$0.00	\$0.00		\$0.00	\$0.00	\$0.00	\$0.00	\$0.00
terest on Capital Reserve	\$2.88	\$3.00	\$3.32	\$4.20	\$4.34	\$3.43	\$3.88	\$5.61	\$4.71	\$5.53	\$5.74	\$8.86	\$16.45	\$12.99	\$15.03	\$7.26	\$6.41	\$5.12	\$5.81	\$10.81	\$5.95	\$8.70	\$14.14	\$7.23	\$6.68	\$18.39	\$22.68	\$17.99	\$22.83	\$21.63	\$281.59
rw Operating Revenue																															\$1,473.72
ncremental Parking Tax Revenue	\$0.00	\$0.00	\$26,00	\$26.86	\$28.77	\$29.54	\$32.01	\$32.53	\$35.10	\$36.09	\$38.55	\$39.47	\$42.69	\$43.56	\$46.81	\$48.15	\$51.52	\$52.53	\$56.62	\$57.54	\$61.74	\$63.24	\$67.82	\$69.00	\$74.14		\$80.64	\$82.31	\$86.89	\$88.23	
Enhanced Parking Related Revenue	\$0.00	\$0.00	\$10.00	\$10.33	\$20.55	\$21.10	\$31.81	\$32.32	\$33.26	\$34.20	\$34.83	\$35.65	\$36.78	\$37.53	\$38.45	\$39.55	\$40.34	\$41.14	\$42.28	\$42.97	\$43.96	\$45.02	\$46.03	\$46.84	\$47.98		\$49.75	\$50.78	\$51.06	\$51.85	\$1,065.13
Other New Operating Revenue (Operating Shortfall)  OTAL OPERATING SOURCES OF FUNDS	\$613.31	\$0.00	\$7.00	\$777,84	\$0.00 \$821.53	\$0.00	\$0.00 \$910.13	\$0.00 \$930.72	\$976,82	\$0.00 \$1.015.13	\$0.00	\$0.00	\$0.00 \$1,145,86	\$1,162.67	\$0.00	\$0.00	\$0.00	\$0.00	\$0.00	\$0.00	\$0.00	\$0.00 \$1,518.66	\$0.00	\$0.00	\$0.00		\$0.00	\$0.00	\$0.00 \$1.887.32	\$0.00	\$37,611,37
JIAL OPERATING SOURCES OF FUNDS	\$013.31	\$676.55	\$738.77	\$777,04	\$821.53	\$847.20	\$910.13	\$930.72	\$976.82	\$1,015.13	\$1,049.29	\$1,073.51	\$1,145.86	\$1,102.07	\$1,288.87	\$1,250.22	\$1,292.79	\$1,313.93	\$1,389.00	\$1,414.93	\$1,464.12	\$1,518.00	\$1,582.18	\$1,599.70	\$1,087.04	\$1,723.78	\$1,791.93	\$1,835.43	\$1,887.32	\$1,912.24	\$37,811.37
PERATING USES OF FUNDS	1																														Total
Yeur of Expenditure Dollars in Millions) Fiscal Year	2007	2008	2009	2010	2011	2012	2013	2014	2015	2016	2017	2018	2019	2020	2021	2022	2023	2024	2025	2026	2027	2028	2029	203	203	1 2032	2033	2034	2035		2007 - 2036
otor Coach	\$223.78	\$214.55	\$221.90	\$230.03	\$236.91	\$244.53	\$254.97	\$260.44	\$270.04	\$279.06	\$285.13	\$293.37	\$304.31	\$312.05	\$320.87	\$331.93	\$340.26	\$348.72	\$360.47	\$368.35	\$379.24	\$391.53	\$402.42	\$411.65	\$424.11	\$433.58	\$444.97	\$456.73	\$459.93	\$469.58	\$9,975.39
olley Coach	\$130.55	\$144.27	\$150.47	\$156.71	\$162.06	\$179.40	\$186.76	\$190.95	\$198.20	\$199.47	\$198.39	\$204.19	\$211.87	\$217.39	\$224.24	\$232.05	\$238.09	\$244.24	\$252.55	\$258.14	\$265.87	\$273.89	\$281.85	\$288.48	\$297.30		\$312.11	\$320.46	<b>\$</b> 323.53	\$330.44	\$6,977.94
mand Response	\$20.25	\$20.76	\$21.42	\$22.14	\$22.63	\$23.25	\$24.04	\$24.44	\$25.17	\$25.89	\$26.38	\$27.02	\$27.89	\$28.47	\$29.18	\$30.04	\$30.65	\$31.27	\$32.16	<b>\$</b> 32.70	\$33.47	\$34.30	\$35.09	\$35.72	\$36.62		\$38.01	\$38.82	\$39.05	\$39.68	\$893.78
ght Rail Transit	\$113.06	\$118.33	\$123.48	\$132.34	\$136.83	\$145.18	\$151.23	\$154.74	\$160.83	\$171.00	\$179.94	\$185.69	\$193.02	\$198.43	\$204.86	\$212.01	\$217.64	\$223.37	\$230.97	\$236.28	\$243.55	\$250.89	\$258.27	\$265.43	\$273.52		\$287.62	\$295.36	\$298.40	\$304.96	\$6,247.19
istoric Street Car	\$6.91	\$7.34	\$7.64	\$9.88	\$10.18	\$10.52	<b>\$</b> 10.95	\$11.19	\$11.62	\$12.02	\$12.30	\$12.67	\$13.14	\$13.49	\$13.92	\$14.39	\$14.75	\$15.12	\$15.61	\$15.96	\$16.44	\$16.92	\$17.38	\$17.78	\$18.31		\$19.22	\$19.72	\$19.91	\$20.32	\$424.31
ble Car	\$35.46	\$37.29	\$38.90	\$40.55	\$41.95	\$43.39	\$45.21	\$46.24	\$48.03	\$49.70	\$50.90	\$52.45	\$54.48	\$55.92	\$57.69	\$59.73	\$61.29	\$62.88	\$65.05	\$66.50	\$68.49	\$70.59	<b>\$</b> 72.65	\$74.37	\$76.68		\$80.51	\$82.69	\$83.50	\$85.29	\$1,786.82
aintenance Pacilities	\$0.00	\$0.00	\$0.00	\$0.00	\$0.00	\$0.00	\$0.00	\$0.00	\$0.00	\$0.00	\$0.00	\$0.00	\$0.00	\$0.00	\$0.00	\$0.00	\$0.00	\$0.00	\$0.00	\$0.00	\$0.00	\$0.00	<b>\$</b> 0.00	\$0.00	\$0.00		\$0.00	\$0.00	\$0.00	\$0.00	\$0.00
whing	\$84.69	\$87.29	\$90.60	\$94.18	\$96.92	\$99.87	\$103.67	\$105.67	\$109.19	\$112.73	\$115.17	\$118.36	\$122.66	\$125.58	\$129.19	\$133.48	\$136.64	\$139.85	\$144.38	\$147.24	\$151.25	\$155.58	\$159.73	\$163.12	\$167.86		\$175.38	\$179.76	\$181.19	\$184.66	\$3,987.17
anafer to Capital	\$0.03	\$3.35	\$77.32	\$87.45	\$111.53	\$101.05	\$133.29	\$137.03	\$153.75	\$165.26	\$181.08	\$179.76	\$218.49	\$211.33	\$228.92	\$236.61	\$253.47	\$248.48	\$288.48	\$289.74	\$305.81	\$324.95	\$354.78	\$343.21	\$392.64		\$434.10	\$441.90	\$481.81	\$477.31	\$7,263.51
xed Costs/Adjustments	(\$1.43)	\$43.38	\$7.03	\$3.75	\$2.52	\$0.00	\$0.00	\$0.00	\$0.00	\$0.00	\$0.00	\$0.00	\$0.00	\$0.00	\$0.00	\$0.00	\$0.00	\$0.00	\$0.00	\$0.00	\$0.00	\$0.00	\$0.00	\$0.00	\$0.00	\$0.00	\$0.00	\$0.00	\$0.00	\$0.00	\$55.25
DTAL OPERATING USES OF FUNDS	\$613.31	\$676.55	\$738.77	\$777.84	\$821.53	\$847.28	\$910.13	\$930.72	\$976.82	\$1,015.13	\$1,849.29	\$1,073.51	\$1,145.86	\$1,162.67	\$1,208.87	\$1,250.22	\$1,292.79	\$1,313.93	\$1,389.66	\$1,414.93	\$1,464.12	\$1,518.66	\$1,582.18	\$1,599.76	\$1,687.84	\$1,723.78	\$1,791.93	\$1,835.43	\$1,887.32	\$1,912.24	\$37,611.37
ET OPERATING CASH FLOW	\$0.00	\$0.00	\$0.00	\$0.00	\$0.00	\$0.00	\$0.00	\$0.00	\$0.00	\$0.00	\$0.00	\$0.00	\$0.00	\$0.00	\$0.00	\$0.00	\$0.00	\$0.00	\$0.00	\$0.00	\$0.00	\$0.00	\$0.00	\$0.00	\$0.00	\$0.00	\$0.00	\$0.00	\$0.00	\$0.00	\$0.00
ASH BALANCES																															Total
ar of Expenditure Dollars in Milliona) Fiscal Year	2807	2008	2009	2010	2011	2012	2013	2014	2015	2016	2017	2018	2819	2020	2021	2022	2023	2024	2025	2026	2027	2028	2029	203	203	1 2032	2033	2034	2035	2036	2007 - 2036
eneral Fund Balance		1000	2009	2010	2011	2012	2013	2014	2015	2010	201/	2010	2015	1010	2021	2022	2023	2024	2025	2020	2021	2020	2027	203	, 203	1032	. 2033	2034	2033	2030	200 2000
Beginning Cash Balance	\$61.49	\$61.53	\$64.78	\$73.09	\$77.32	\$81.73	\$84.45	\$106.07	\$129.39	\$113.40	\$119.01	\$227.33	\$373.50	\$252.45	\$368.89	\$170.90	\$139.41	\$135.73	\$154.95	\$239.64	\$173.80	\$214.60	\$338.81	\$180.67	\$188.65	\$436.3	\$652.0	\$473.7	\$589.2	\$886.4	
Additions (Deletions) to Cash	\$0.03	\$3.25	\$8.30	\$4.24	\$4.41	\$2.72	\$21.62	\$23.32	(\$16.00)	\$5.62	\$108.31	\$146.17	(\$121.05)		(\$197.99)	(\$31.49)	(\$3.68)	\$19.22	\$84.69	(\$65.84)	\$40.81	\$124.21	(\$158.15)						\$297.23	\$295.07	\$1,119.99
	861.53						401.00																\$180.67							\$1,181,49	41,117.97
Ending Cash Balance	861.53	\$64.78	\$73.09	\$77.32	\$81.73	\$84.45	\$106.07	\$129.39	\$113.40	\$119.01	\$227.33	\$373.50	\$252.45	\$368.89	\$170.90	\$139.41	\$135.73	\$154.95	\$239.64	\$173.80	\$214.60	\$338.81	5180.67	5188.65	\$436.33	5651.96	8473.70	\$589.19	₹886.42	\$1,181.49	

Source: AECOM Consult, Inc. April 2008

enhancements or cost cutting measures are needed, or to alert the MTA to years in which contributions to a Contingency Fund or service enhancements may be possible. By law, the MTA must have a balanced operating budget every year.

The surplus/deficit line-annual cash balance is not an indication that the MTA has the ability to build up a capital reserve or channel surplus operating revenues into capital projects. However, the agency does have a policy of Capital Reserve Fund and a MTA Board of Directors resolution establishing a policy of designating operating surplus or one-time revenues, as deemed prudent by the MTA Executive Director, into this reserve. As of August 2006, \$15 million in remaining proceeds from the Breda lease/leaseback financing were available in the Reserve Fund. Additionally, the MTA had an undesignated cash reserve account of \$11 million at the close of FY06, which is available for appropriation. The Agency is able to carry surpluses forward into subsequent years. The FY07 budget also includes \$10 million in an operating reserve. In total, approximately \$36 million is potentially available for a Contingency Fund.

#### 8.1.4 CAPITAL AND OPERATING SHORTFALL

Based on the MTA's estimates of the capital cost for Alternative <u>3B</u>, this is the only alternative that is <u>fully funded</u>. Both Alternative 2 and 3A would have funding shortfalls based on the current funding plan. <u>3A</u>, \$424 million in local capital funding is still unidentified. The Central Subway is expected to result in a net operating surplus on a project level basis.

If the MTA identifies \$424 million in local capital funding, it estimates that it will have sufficient funds for its 20-year State of Good Repair Capital Improvement Program, which includes the capital cost of the Central Subway Project (Alternative 3A). Alternative 3B is estimated to have a lower capital cost and would therefore result in a smaller shortfall whereas Alternative 2 would result in a larger shortfall due to its higher capital cost.

Systemwide, the MTA estimates that Muni will have an-not experience-operating shortfalls-beginning in 2011 that continues through the end of the evaluation period. Although a cumulative 20 year budget deficit of \$2.6 billion is shown in Table 8-8, tThe MTA is required to have a balanced operating budget every year pursuant to the City Charter. To the extent that the MTA experiences operating shortfalls during a fiscal year, operating expenses have typically been constrained through the use of hiring freezes, salary savings (whereby budgeted positions remain unfilled) and other personnel cuts. If there is still a shortfall, the MTA limits Muni's operating and maintenance costs to the total amount of available revenues.

#### 8.1.5 ADDITIONAL REVENUE SOURCES

The MTA has identified the following sources as having potential to fill shortfalls identified in the previous section.

## **Federal Funding**

The MTA has indicated that it may seek additional Section 5309 New Starts funds for the Central Subway Project. FTA considers the amount of Section 5309 New Starts funding available when it signs a Full Funding Grant Agreement, and outside of New York City, the largest FFGA awarded has been \$750 million. The Central Subway Project's ability to secure the \$762.2 million it is currently seeking or any additional funding will depend in part upon the availability of Section 5309 New Starts resources at the time the FFGA would be signed.

# **New Non-Federal Funding**

MTC adopted Resolution 3434 on the Regional Transit Expansion Program (RTEP) of Projects, which includes the Central Subway. The RTEP is a coordinated regional approach to prioritizing investments in new rail and express/rapid bus projects. It sets forth the expansion priorities for the Bay Area. Placing the Central Subway Project in the recommended program of projects indicates a level of commitment in the region to funding the Project.

MTA staff is currently in discussion with City policy makers regarding the possibility of including the Central Subway in a large, citywide capital bond proposal planned for the ballot in FY 2009. San Francisco voters have historically supported the city's Transit First policy. Two general sales tax measures failed a public vote in 2004; however, the reauthorized Proposition K sales tax dedicated to transit was approved by 75 percent of voters in 2003 and Proposition A, which secured parking revenues for use by the MTA was passed in November 2007.

The MTA has also indicated that it may seek additional commitment of STIP funds through the SFCTA's programming function. This happened with the Transportation Congestion Relief Program and Regional Measure 2 (RM-2), which was passed in March 2004 and raised bridge tolls in the region to \$3. A portion of the new revenues is dedicated to the MTA capital and operating needs. The MTA also has real property assets that it is considering for joint development. The MTA owns two parcels of land, currently serving as bus yards, that could be developed, as well as numerous parking garages and lots located throughout the City. The MTA believes there is also potential for transit-oriented development along the Central Subway corridor itself, especially near the stations.

Although the MTA estimates that the Central Subway Project would generate a net operating savings, the Project would be eligible to receive operating funds from Proposition K sales tax revenues if its operating costs increased. Projects constructed with Proposition K funds are eligible to receive funding for the incremental additional operating costs incurred because of the Project. In addition, as a result of Proposition E, the MTA would receive a base amount of revenue from the General Fund annually, which stabilizes the annual budgeting process.

#### 8.1.6 RISK AND UNCERTAINTY

Several cost and revenue risks could influence the final financial results and will play an important role in the further refinement of the underlying assumptions. Risks can be broken down into several main categories:

#### **Cost Risks**

Both capital and operating costs are subject to inflation uncertainty related to the global markets for raw materials such as concrete and steel, energy, and labor. For example, the recent volatility of fuel prices could affect the magnitude of operating expenditures for providing existing and programmed transit services. This could greatly impact rubber-tired or diesel-fueled operations as well as electrical surcharges for operations.

There is a design and schedule risk that is inherent to any major construction work. At this stage, subsoil conditions are not known with a high level of certainty. There might also be some changes in Project scope, bid quantities or unexpected utility relocation.

The Project cost estimate includes cost contingencies. If the Project budget exceeds this built-in contingency, the MTA would have to rely on a special Contingency Fund. The MTA staff is seeking to develop a Contingency Fund in order to cover unpredicted revenue shortfalls in the Project or the operating budget.

#### **Revenue Risks**

As discussed in Section 8.1.3, the Central Subway Project must improve its receive a federal New Starts Cost Effectiveness Rating from "Medium Low" to of "Medium" from the FTA to receive a Full Funding Grant Agreement (FFGA), which is needed to and receive a significant portion of the Project's capital funding. The MTA is working to reduce the Project's capital cost as well as preparing an Action Plan to resolve

issues that the Federal Transit Administration has indicated need to be addressed. Even with a Medium rating for Costs Effectiveness, there is no assurance of New Starts funding. The New Starts program is scheduled to expire in 2009 unless it is reauthorized by Congress, and many other projects nationwide are competing

for available funds. The level of New Starts funding the MTA is seeking for the Project is unprecedented outside of New York City. Finally a New Starts FFGA does not guarantee that the annual grant for Even if the MTA receives a New Starts funding commitment form FTA, there is also a risk that New Starts funds will be appropriated by Congress in accordance with the funding schedule in the FFGA.

If operating costs for the Central Subway Project result in a net increase, the Central Subway Project would be eligible to receive operating funds from Proposition K sales tax revenues. Projects constructed with Proposition K funds are eligible to receive funding for the incremental additional operating costs incurred because of the Project.

Proposition E, approved by the San Francisco voters in 2000, created a Municipal Transportation fund that is dedicated to transit operations. All MTA revenues flow into this fund, which is separate from the City's General Fund. Proposition E provides the MTA with more control over its budget and fare policy than it previously had, and it also established a more predictable funding base; however, it also created a number of financial challenges. If the General Fund contribution increases or decreases by the same percentage as overall city revenues, there is no guarantee that the General Fund will make up future shortfalls in fare, parking, sales tax, or other revenues. The MTA must fund the future cost of existing liabilities such as workers' compensation and judgments and claims, and there are no provisions to have the General Fund cover inflation, fringe benefit increases, or cost of living allowances that represent a significant portion of the MTA's annual cost increases. Finally, there are only limited provisions for funding new activities that are required under Proposition E such as human resources functions, procurement, and service standards data collection and analysis.

#### **Finance Risks**

The MTA has indicated iIf federal capital funds are not received according to the amounts or schedule as planned, or if the federal funding stream is lengthened beyond the projected cash flow, the MTA would will pursue additional bond financing through the City and County of San Francisco and/or financing through the SFCTA. If state or local capital funds were reduced or delayed, the MTA has indicated that it would rely on a Contingency Fund and/or other local sources to be determined.

Additional finance risk lies mostly in variations in interest rates, construction costs, and ridership on the existing system that could affect the total capital cost estimate. Both long term and short term borrowing are dependent on this variable. These risks can be mitigated through staging the construction of the project, controlling the growth of service, raising fares, redefining the scope of the project, and introducing short and long term financing strategies.

#### **Effect of Sensitivity Analysis**

A downside sensitivity analysis on the MTA 20 year Financial Plan, with operating and capital revenue reduced by 5 percent and operating and capital expenditures increased by 5 percent was developed. These projections increase the 20 year budget shortfall from \$2.6 billion to \$5.0 billion. An upside sensitivity analysis on the 20 year Financial Plan with revenues increased by 5 percent and expenditures decreased by 5 percent shows the MTA with a 20 year deficit of \$0.3 billion. An uncertainty analysis using a "Monte Carlo" simulation was undertaken to assess the financial risks of the project on MTA over a 30-year period. This simulation tool provides a probability distribution of potential project financing out-comes that reflects all possible outcomes of risk variable values. The Monte Carlo simulation determined that the mean of the average annual revenue required over the 30-year period of analysis is \$134 million for a mean 30-year a total future capital revenue of \$4 billion required to sustain MTA programs. The MTA would not experience a deficit over this period.

Any year with a projected deficit would require balancing with a combination of new revenue sources, use of the reserve funds, and/or expenditure reductions, the latter in accordance with FFGA requirements.

# 9.0 EVALUATION OF ALTERNATIVES

#### 9.1 EVALUATION METHODOLOGY

The evaluation of alternatives provides local decision makers with guidance in selecting a Preferred Investment Strategy. The evaluation, as presented in this Chapter, is consistent with the Federal Transit Administration (FTA) New Starts Funding criteria. The Safe, Accountable, Flexible, Efficient Transportation Equity Act: A Legacy for Users (SAFETEA-LU), which was passed in August 2005, direct FTA to evaluate and rate candidate New Starts projects as an input to federal funding decisions and at specific milestones throughout each project's planning and development process. In May 2006, the FTA updated their guidance on policies and procedures for discretionary New Starts funding under Section 5309. These revised Section 5309 criteria reflect a comprehensive set of quantitative and qualitative measures:

- Mobility Improvements;
- Environmental Benefits;
- Operating Efficiencies;
- Cost Effectiveness;
- Transit Supportive Existing Land Use and Future Patterns;
- Other Factors (optional); and
- Local Financial Commitment.

FTA does not suggest that the local project evaluation (to determine the Preferred Investment Strategy) must be based entirely on the recommended performance measures, or that the federal government must limit its consideration of candidate projects to those same performance measures. Therefore, the evaluation includes measures based on the locally-defined goals and objectives discussed above, as well as FTA's recommended measures.

The local goals and objectives have been integrated into the FTA evaluation criteria categories. Project goals and objectives are presented in Section 1.4 of the SEIS/SEIR. For each FTA criteria, performance measures related to the FTA guidelines and local goals and objectives are evaluated. The resulting performance measures categorized by FTA New Starts criteria are presented in each section below.

#### 9.1.1 TRANSIT OPTIONS EVALUATED

The evaluation compares the Central Subway Build Alternatives against the No Project/TSM Alternative. The No Project/TSM assumes that the T-Third line and associated bus changes described in Section 2.1 of this SEIS/SEIR are in place along with major transportation network improvements identified in the Regional Transportation Plan. The two Central Subway Build Alternatives include the Enhanced EIS/EIR Alignment and the Fourth/Stockton Alignment. The Enhanced EIS/EIR alignment has a surface/subway light rail line operating on segments of Third, Harrison, Kearny, and Geary Streets as well as Fourth and Stockton Streets. The alignment crosses Market Street in a shallow subway and includes a surface platform on Third Street at King Street and four Subway stations (Moscone, Market, Union Square and Chinatown). Enhancements to the 1998 FEIS/FEIR alternative include above-ground emergency ventilation shafts, off-sidewalk station entries where feasible, and the provision of a closed barrier fare system. The Fourth/Stockton Alignment would operate exclusively on Fourth and Stockton Streets with a deep tunnel crossing under Market Street. Two design options for this alternative are being evaluated. Option A (Locally Preferred Alternative or LPA) has a double-track portal on Fourth Street between Townsend and Brannan Streets and three subway stations (Moscone, Union Square/Market Street, and Chinatown). Option B (Modified LPA) has a double-track portal on Fourth Street between Bryant and Harrison Streets, a surface platform on Fourth Street at Brannan Street, and three subway stations (Moscone, Union Square/Market Street, and Chinatown). Option B includes semi-exclusive and mixed-flow suboptions for the surface portion of the light rail operation on Fourth Street. Fourth/Stockton Alignment Options A and B also include a North Beach tunnel construction variant that would extend the tunnel to the north approximately 2,000 feet under Stockton Street and Columbus Avenue, just past Union Street, to allow for the removal of the TBM.

Detailed descriptions of the alternatives can be found in Section 2.1 of this SEIS/SEIR.

#### 9.1.2 EVALUATION FRAMEWORK

The Section 5309 New Starts criteria provide FTA with a consistent framework for evaluating major transit investments seeking federal discretionary funding under the Section 5309 New Starts program. FTA uses an analytical method in which New Start projects are analyzed against several evaluation criteria and results are displayed and reported annually.<sup>1</sup>

Updated analysis was prepared for Alternative 3B (Modified Locally Preferred Alternative) only and was included in the August 2007 New Starts Report.

This method is also used to evaluate the alternatives/transit options relative to local goals and objectives. No attempt has been made to provide an overall ranking or single index combining all measures. The community and its decision-makers can apply their own values in weighing the importance of the various measures and selecting a Preferred Investment Strategy. The evaluation completed for the SEIS/SEIR will not necessarily conform to the evaluation by FTA that compares New Start projects nationwide for purposes of recommending projects to Congress for funding.

The local evaluation is summarized by means of performance ratings assigned to the alternatives. Performance ratings were assigned to each alternative based on how well the alternative meets the objective. In some cases there is a clear distinction between alternatives, while in others no clear distinction may exist. The ratings may be adjusted in order to account for significant environmental impacts, or other criteria, which make a particular alternative significantly more or less desirable than the other.

#### 9.2 MOBILITY IMPROVEMENTS

In general, mobility is improved by a transit project if individuals can complete the trips they currently make at reduced travel times or if they can and do make more trips in response to a lowered net cost of trip making. Costs, in this context, include the value of service quality differences, such as travel time and reliability.

The Travel and Mobility Goal is to improve transit service to, from, and within the Central Subway Corridor, thereby enhancing the mobility of Corridor residents, business people, and visitors. The specific supporting objectives and performance measures applied to each of the transit options for the Travel and Mobility Goal are presented in Table 9-1.

#### 9.2.1 SUMMARY OF MOBILITY IMPROVEMENTS EVALUATION

Table 9-2 summarizes the evaluation of the alternatives with respect to achieving the Mobility Improvements criteria/objectives.

#### Alternative 1 - No Project/TSM

The No Project/TSM Alternative would not provide the same high-quality transit service to low income households and employment centers in the Central Subway corridor as would occur if the Project were implemented. It would have slower transit travel times than the Build Alternatives, as a direct exclusive transit right-of-way connection to Chinatown would not be provided. The No Project/TSM Alternative would not be compatible with the Transportation Authority's 1995 *Four Corridor Plan* because it would

TABLE 9-1
CRITERIA FOR EVALUATING MOBILITY IMPROVEMENTS

Criteria/Objective	Performance Measure
FTA Criteria	
Mobility Improvements	Hours of User Benefits
	Low Income Households Served
	Employment Near Stations
Local Criteria:	
Increase Transit Ridership	Comparison of Daily Linked Transit Trips
Improve Service Reliability	Exclusive Right-of-Way for Transit
Reduce 2030 Transit Travel Time	Travel Time Between Selected Origin-
	Destination Pairs
Enhance the Opportunity to Expand Muni's Light Rail System	Compatibility with San Francisco
	Transportation Authority's Four Corridor Plan

TABLE 9-2
SUMMARY OF MOBILITY IMPROVEMENTS EVALUATION

		Cer	ıtral Subway Alteri	natives
Performance Measures	No Project/TSM Alternative	Enhanced EIS/EIR Alignment	Fourth/Stockton Alignment Option A	Fourth/Stockton Alignment Option B
FTA Performance Measures				
Hours of Transportation User Benefits	0	•	<b>⊕</b>	<u> ••</u>
Low Income Households Served	•	•	•	•
Employment Near Stations	•	•	•	•
Local Performance Measures				
Daily Linked Transit Trips	•	•	<u>••</u>	<u> </u>
Exclusive ROW for Transit	0	•	•	•
Travel Time Between Selected Origins & Destinations	•	•	•	•
Average Operating Speed for Transit	•	•	•	•
Compatibility with SFTA's Four-Corridor Plan	O	•	•	•
●-High, ●-Medium High, ①-Medium, ①-Medium Low	v, O-Low			

not establish a rail connection to Chinatown as called for in the plan. The No Project/TSM Alternative would result in the greatest travel times for Muni passengers between Fourth and King Streets and Chinatown and transit ridership in the Corridor would be about nine percent at least 10 minutes slower than if the Central Subway was implemented. As buses would be operating on surface streets in non-exclusive right-of-way throughout the Corridor, average operating speeds of transit vehicles would be slower as they would be encountering vehicular congestion that occurs on surface streets. As a result of

these factors, the weekday transit ridership of 147,450–124,200 passengers under the No Project/TSM Alternative would be the lowest of any alternative.

#### **Alternative 2 - Enhanced EIS/EIR Alignment**

The Enhanced EIS/EIR Alignment would have in-vehicle travel time savings of 6.1–5.8 minutes from Fourth/King Streets to Third and Market Streets and 10.0 minutes from Fourth/King Streets to the Chinatown Station compared to the No Project/TSM Alternative due to the more direct route and the addition of 1.75 miles of exclusive right-of-way. The Enhanced EIS/EIR Alignment would improve service to the substantial number of low income households and employment centers along the Corridor resulting in an increase of 15,160-21,000 transit riders over the No Project/TSM Alternative to a total of 162,610-145,200 average daily transit riders, including 89,790-76,300 rail passengers. The split of service between the Third and Fourth Street corridors in the South of Market would slightly extend the market reach to low income households. The Enhanced EIS/EIR Alignment would be fully compatible with citywide and area-specific plans.

#### Alternative 3 - Fourth/Stockton Alignment Option A (LPA)

The Fourth/Stockton Alignment Option A would have the greatest travel time savings (12.4 minutes over the No Project/TSM Alternative from Fourth/King to Chinatown Station and 7.3–7.0 minutes to Market Street) and would add approximately 1.7 miles of exclusive right-of-way for transit. The Fourth/Stockton Alignment Option A would attract about 14,660–19,000 new weekday riders over the No Project/TSM Alternative, for a total average weekday ridership of 162,110–143,200, which would be slightly lower than the ridership increases achieved with the Enhanced EIS/EIR Alignment. This would include 88,840–77,600 rail passengers. This alternative would see the greatest increase in rail ridership among the alternatives. While, the Fourth/Stockton Alignment Option A would not serve quite as many low income households and employment centers as the Enhanced EIS/EIR Alignment, the benefits in travel time savings would partially offset the potential negative of a smaller service area. This alternative would be fully compatible with the *Four Corridor Plan* and other citywide and area-specific plans.

#### Alternative 3 - Fourth/Stockton Alignment Option B (Modified LPA)

The Fourth/Stockton Alignment Option B would have a travel time savings of 10.7 minutes from Fourth/King Streets to Chinatown Station and 6.0-5.6 minutes to Market Street when compared to the No Project/TSM Alternative. Similar to Option A, approximately 1.7 miles of new exclusive transit right-of-

way would be added to the Muni System and approximately 14,840-18,400 new daily transit riders would be added to the Corridor, for an average daily ridership of 162,290-142,600 passengers in the Corridor, including 99,230-76,600 rail passengers. This alternative would see the greatest increase in rail ridership among the

alternatives.—As with the other Build Alternatives, Fourth/Stockton Alignment Option B would improve transit service to the low income population along the Corridor and also enhance service to the employment centers as envisioned in citywide and area-specific plans and the *Four Corridor Plan*.

#### 9.3 ENVIRONMENTAL BENEFITS

Environmental benefits of a transit project can cover a wide variety of topics, including reduced mobile emissions, energy savings, and opportunities for transit-oriented development that can positively affect the environment. The Environmental Goal is to provide transit improvements that enhance and preserve the social and physical environment and minimize direct or indirect construction or operation impacts. The specific supporting objectives and performance measures for the Environmental Goal are presented in Table 9-3.

TABLE 9-3
CRITERIA FOR EVALUATING ENVIRONMENTAL BENEFITS

Criteria/Objective	Performance Measure
FTA Criteria	
Environmental Benefits	Change in Regional Pollutant Emissions
	Change in Regional Energy Consumption
	EPA Air Quality Designation for Region
Local Criteria	
Minimize Permanent Displacement of Homes and	Number of Partial and Full Acquisitions &
Businesses	Relocations
Minimize Impacts on Parkland/Cultural Resources	Number of Affected Sites
Minimize Visual, Noise, and Vibration Impacts	Number of Negative Impacts
Minimize Adverse Construction Impacts	Displaced Parking and business disruption
Reduction in Greenhouse Gases	Lower emissions of greenhouse gases

#### 9.3.1 SUMMARY OF ENVIRONMENTAL BENEFITS EVALUATION

Table 9-4 summarizes the evaluation of each alternative with respect to achieving the Environmental Benefits criteria/objectives. The EPA air quality designation for the region applies to present day measures and cannot be evaluated for the Project alternatives in the future.

#### Alternative 1 - No Project/TSM

The No Project/TSM Alternative would not require property acquisitions, affect parklands and cultural sites, have visual impacts, or displace parking during construction. However, it would also not reduce air pollution or contributions to greenhouse gases and would not reduce energy consumption. It would also likely result in more localized long-term traffic congestion along the Corridor.

**TABLE 9-4** SUMMARY OF ENVIRONMENTAL BENEFITS EVALUATION

		Cent	Central Subway Alternatives		
Performance Measures	No Project/TSM Alternative	Enhanced EIS/EIR Alignment	Fourth/Stockton Alignment Option A	Fourth/Stockton Alignment Option B	
FTA Performance Measures				-	
Change in Regional Air Pollutant Emissions	0	•	•	•	
Change in Greenhouse Gases	0	•	0	•	
Change in Regional Energy Consumption	•	•	0	•	
EPA Air Quality Designation	•	•	O	•	
Local Performance Measures					
		•	4		
Partial and Full Property Acquisitions	•	<u>•</u>	<u>•</u>	O	
Affected Parkland/Cultural Sites	•	•	0	•	
Visual, Noise, and Vibration	•	•	•	•	
		•	<del>*</del>	<b>⊕</b>	
Displaced Parking During Construction	•	<u>o</u>	<u>•</u>	<u>o</u>	
●-High, ●-Medium High, ●-Medium, ●-Med	ium Low, O-Low				

### **Alternative 2 - Enhanced EIS/EIR Alignment**

The Enhanced EIS/EIR would reduce emissions related to vehicular traffic and greenhouse gases, and would increase use of electric energy from renewable hydroelectric power. This would result in a small net decrease in energy consumption (-16 million BTU's annually) when compared to the No Project/TSM Alternative. Construction of the vent shafts and station entrances would result in visual changes to Union Square, but would not impact the character-defining features of the park. The subway construction would potentially impact 14 highly sensitive prehistoric archaeological sites, three highly sensitive historical archaeological sites, and three historical architectural properties. This alternative would cast minor shadows from the vent shaft on Willy "Woo Woo" Wong Playground, east of the Chinatown Station. The Enhanced EIS/EIR Alignment would require the displacement of 10 small businesses and one to two residential units in Chinatown for the station construction. The Enhanced EIS/EIR Alternative would also result in a physical take of parkland at Union Square plaza for the station entry, vent shafts, and emergency elevators, which requires Section 4(f) review and approval of a de minimis finding. This alternative would permanently displace a total of 59 off-street parking spaces in private and public garages. During the construction of the Enhanced EIS/EIR Alignment, most of the on-street parking spaces in the immediate work areas would be temporarily displaced. One building at 814828 Stockton Street in Chinatown would be demolished to build the proposed station. This building has been determined eligible for the National Register of Historic Places and is considered a contributor to

the Chinatown Historic District (the District has a total of 371 contributing buildings). An adverse effect is described for this impact to cultural resources.

#### Alternative 3 - Fourth/Stockton Alignment Option A (LPA)

The Fourth/Stockton Alignment Option A would reduce emissions related to vehicular traffic and greenhouse gases, and would increase use of electric energy from renewable hydroelectric power. The decrease in fossil fuel consumption would not be sufficient to completely offset the increased energy consumption associated with the increase in electricity used by the light rail system resulting in a slight increase in energy consumption (+243 million BTU's annually) when compared to the No Project/TSM Alternative. The double-portal entrance that would be visible along Fourth Street would affect the visual conditions of the block located between Townsend and Brannan Streets. The construction of vent shafts and station entrances would have a modest visual effect at Union Square and when viewed from Willy "Woo Woo" Wong Playground in Chinatown. Like Alternative 2, above, this alternative would cast minor shadows from the vent shaft on Willie "Woo Woo" Wong Playground.

Construction of the Fourth/Stockton Alignment Option A would potentially impact seven highly sensitive prehistoric archaeological resources, 11 highly sensitive historical archaeological sites, and three historical properties. This Alternative would displace one business to accommodate the Moscone Station construction and 10 small businesses and one to two residential units to accommodate the Chinatown station. The Fourth/Stockton Alignment Option A would result in the same physical take of parkland at Union Square plaza for the station entry, vent shafts, and emergency elevators as described for Alternative 2, which would require Section 4(f) review and approval of a de minimis finding. Removal of the building at 814-828 Stockton Street in Chinatown would have the same impacts as Alternative 2 to cultural resources. This alternative would permanently displace a total of 29 off-street parking spaces at the Union Square garage. During the construction of this Alternative, most of the on-street parking spaces in the immediate work areas would be displaced.

# Alternative 3 - Fourth/Stockton Alignment Option B (Modified LPA)

The Fourth/Stock Alignment Option B would reduce emissions related to vehicular traffic and greenhouse gases, and would increase use of electric energy from renewable hydroelectric power. This would result in the greatest decrease in energy consumption of 1.05 billion BTUs annually when compared to the No Project/TSM Alternative. The double-portal entrance on Fourth Street would be visible along the block located between Bryant and Harrison Streets under the I-80 overpass. The construction of the station Geary would modest Union entrance have visual impact at Square along

Street because it would be built into the terraced concrete edge of the plaza. The vent shafts for this alternative would be in the Ellis/O'Farrell garage, not in Union Square, further minimizing visual impacts to the plaza.

Construction of the Fourth/Stockton Alignment Option B would potentially impact seven highly sensitive prehistoric archaeological resources, 12 historic archaeological sites, and three historical properties. Removal of the building at 933-949 Stockton Street would have the same impact to the Chinatown Historic District as described for Alternatives 2 and 3A. This Alternative would displace one business to accommodate the Moscone Station construction and 8 small businesses and 17 residential units to accommodate the Chinatown station at Stockton and Washington Streets. The Fourth/Stockton Alignment Option B would also result in a physical take of parkland at Union Square plaza for the station entry and emergency elevators (but not the vent shafts), which would reduce the physical take of park property. Section 4(f) review and approval of a de minimis finding would be required. This alternative would permanently displace a total of 59 off-street parking spaces in the Union Square and Ellis/O'Farrell garages. During the construction of this Alternative, most of the on-street parking spaces in the immediate work areas would be temporarily displaced.

#### 9.4 OPERATING EFFICIENCIES

Operating efficiencies represent the extent to which the proposed transit investment would produce future resource savings for transit operators relative to existing service or existing service forecasted into the future. The specific supporting objectives and performance measures applied to each of the transit options for the Operating Efficiencies evaluation criteria are presented in Table 9-5.

TABLE 9-5
CRITERIA FOR EVALUATING OPERATING EFFICIENCIES

Criteria/Objective	Performance Measure	
FTA Criteria		
Operating Efficiencies	Operating Cost per Passenger Mile	
Local Criteria		
Maximize Transit Operating Efficiency While		
Accommodating 2030 Demand	Operating Cost per Revenue Bus Hour	
	Operating Cost per Revenue Train Hour	

#### 9.4.1 SUMMARY OF OPERATING EFFICIENCIES EVALUATION

Table 9-6 presents a comparison of the systemwide Operations Efficiencies calculations for each alternative. Table 9-7 summarizes the evaluation with respect to achieving the Operating Efficiencies criteria/objectives.

**TABLE 9-6 OPERATING EFFICIENCIES - 2030** 

		Central Subway Alternatives		
Performance Measures	No Project/TSM Alternative	Enhanced EIS/EIR Alignment	Fourth/Stockton Alignment Option A	Fourth/Stockton Alignment Option B
FTA Performance Measures				
Systemwide Operating Cost per Passenger Mile <sup>(1)</sup>	<del>\$0.57</del> <u>\$1.24</u>	<del>\$0.58</del> <u>\$1.25</u>	<del>\$0.57</del> <u>\$1.24</u>	<del>\$0.57</del> <u>\$1.24</u>
<b>Local Performance Measures</b>				
Systemwide Operating Cost per Passenger <sup>(1)</sup>	<del>\$1.82</del> <u>\$2.34</u>	<del>\$1.63</del> <u>\$2.31</u>	\$ <del>1.56</del> - <u>\$2.29</u>	<del>\$1.52</del> <u>\$2.29</u>
Bus Operating Cost per Revenue Bus Hour <sup>(2)</sup>	<del>\$254.00</del> <u>\$140.02</u>	\$209.00 \$140.34	\$209.00 <u>\$140.32</u>	\$209.00 <u>\$140.32</u>
<u>Light Rail</u> Operating Cost per <u>Revenue</u> Train Hour <sup>(2,3)</sup>	<del>\$303.00</del> <u>\$248.20</u>	\$298.00 <u>\$260.32</u>	\$305.00 <u>\$259.98</u>	\$299.00 \$259.84

Sources: 2030 base system ridership - San Francisco Model, January 2007 2008, and MTA, May 2007 AECOM Consult Inc., March 2008.

Notes:

Includes Cable Car mode. Excludes Cable Car mode Includes Historic Street Cars

**TABLE 9-7** SUMMARY OF OPERATING EFFICIENCIES

		Cen	tral Subway Alterna	atives
		Enhanced	Fourth/Stockton	Fourth/Stockton
	No Project/TSM	EIS/EIR	Alignment	Alignment
Performance Measures	Alternative	Alignment	Option A	Option B
FTA Performance Measures				
Systemwide Operating Cost per Passenger				
Mile	•	•	•	•
<b>Local Performance Measures</b>				
Systemwide Operating Cost per Passenger	•	0	•	<b>•</b> •
Bus Operating Cost per Revenue Bus Hour	<b>⊕</b>	<b>4</b> 0	•	•
Light Rail Operating Cost per Revenue Train				
Hour	<b>⊕</b> ●	••	<del>0</del> 0	•

# Alternative 1 - No Project/TSM

The No Project/TSM Alternative operating costs per passenger mile would be comparable to the Build Alternatives. The No Project/TSM Alternative would have the highest operating cost per passenger (\$1.82 \\$2.34), and but would have the highest lowest operating cost per revenue bus hour (\$254.00) \$140.02) and per revenue train hour (\$248.20) when compared to all the Build Alternatives and would have a higher operating cost per train hour (\$303.00) than the Enhanced EIS/EIR or Fourth/Stockton Option B alignments.

# **Alternative 2 - Enhanced EIS/EIR Alignment**

The Enhanced EIS/EIR Alternative would provide faster and more reliable transit service than the No Project/TSM Alternative, generally without a some loss in operating efficiency. The operating costs per passenger (\$1.63 - \$2.31) would go down, while the operating costs per revenue bus hour (\$209.00 \$140.34), and per revenue train hour (\$298.00 \$260.32) would all go down-increase when

compared to the No Project/TSM. The service would be of higher quality and capacity compared to the No Project/TSM Alternative; however, the operating cost per passenger (\$0.58-\\$1.25) would marginally increase.

#### Alternative 3 - Fourth/Stockton Alignment Option A (LPA)

The Fourth/Stockton Alignment Option A would provide some <u>systemwide</u> improvements in operational efficiency compared to both the No Project/TSM Alternative and the Enhanced EIS/EIR Alternative. The operating cost per passenger (\$1.56-\$2.29) would be lower, and the operating cost per passenger mile (\$0.57 \$1.24) about the same, and the operating cost per bus hour (\$209.00-\$140.32) would be about the same slightly lower than Alternative 2, though higher than the No Project/TSM Alternative, with no perceptible decrease in operating efficiency. This alternative would have tThe highest operating cost per revenue train hour would be \$259.98, which falls between the other two Build Alternatives.

#### Alternative 3 - Fourth/Stockton Alignment Option B (Modified LPA)

The Fourth/Stockton Alignment Option B has the greatest overall operating efficiencies are comparable to Alternative 3A for passenger and passenger mile costs and for bus operating costs per revenue bus hour. With the highest ridership, this alternative generates the lowest operating cost per passenger (\$1.52). The operating costs per passenger mile (\$0.57) and per bus hour (\$209.00) are comparable to other Build Alternatives. The This alternative has the lowest operating cost per revenue train hour (\$299.00 \$259.84) falls just below the Enhanced EIS/EIR Alignment and is lower by \$6.00 than for Option A of all the Build Alternatives.

#### 9.5 COST EFFECTIVENESS

Cost effectiveness, as applied to transportation capital projects, is defined as the extent to which an alternative returns benefits in relation to its costs in terms of incremental cost per hour of transportation system user benefits. Since the early 1980's FTA has used a cost-effectiveness index to evaluate and compare New Start transit projects. The cost-effectiveness index is an attempt to calculate the cost of attracting one new rider to transit. FTA has recently revised its cost effectiveness measure to exclude travel time savings from the calculation and to consider the user benefits. The Cost Effectiveness evaluation criteria are presented in Table 9-8.

# **TABLE 9-8**

# CRITERIA FOR EVALUATING COST EFFECTIVENESS

Criteria/Objective	Performance Measure
FTA Criteria	
Cost Effectiveness (FTA criteria)	Incremental Cost per Hour of Transportation System
	User Benefit

#### 9.5.1 SUMMARY OF COST EFFECTIVENESS EVALUATION

Table 9-9 summarizes the evaluation of each alternative with respect to achieving the Cost Effectiveness criteria/objectives. The Table 9-9 incremental costs were calculated from Operations and Maintenance (O&M) forecasts developed in 2006–2008 consistent with all of the evaluations performed for the SEIS/SEIR.<sup>2</sup>

TABLE 9-9
SUMMARY OF COST EFFECTIVENESS

		Central Subway Alternatives				
		Enhanced	Fourth/Stockton			
	No Project/TSM	EIS/EIR Alignmen		Fourth/	Stockton	
	Alternative	Alignment	Option A	Alignment Option B		
Performance Measures		FY 2007 <u>9</u>	FY 2007 <u>9</u>	FY 2007	FY 2009	
		New Starts	New Starts	New Starts	<b>New Starts</b>	
Incremental Cost per Hour of Transportation System User Benefit		<del>\$33.58</del> <u>\$30.37</u>	<del>\$22.73</del> <u>\$21.12</u>	<del>\$18.36</del>	\$20.60 \$21.24	
					<u>\$21.24</u>	

High, → Medium High, → Medium, → Medium Low, → Low

Note: An updated cost effectiveness index was calculated for Alternative 3B as part of the Fiscal Year 2009 New Starts Report submitted to FTA in September 2007.—The cost-effectiveness index for all other alternatives is based on the Fiscal Year 20072009 New Starts Report. For the Final SEIS/SEIR, the cost effectiveness index will be updated for all alternatives.

#### Alternative 1 - No Project/TSM

The cost per hour of transportation system user benefit is not applicable to the No Project/TSM Alternative.

#### **Alternative 2 - Enhanced EIS/EIR Alignment**

Alternative 2 has the highest incremental cost per hour of transportation system-user benefit (\$33.58 \$30.37) of all of the build alternatives and would be assigned a low cost effectiveness rating based on the FTA criteria. The MTA 2030 projected systemwide ridership would be higher lower in Alternative 2 than in other alternatives, but the Central Subway Corridor ridership would be higher. and the MTA revenues generated from this alternative would also be highest lowest among alternatives; however, relative operating costs per revenue bus and train hour for this alternative are also high-low, though without comparable user benefits. This alternative would generate a higher level of Central Subway

Updated Operations & Maintenance costs have been performed for Alternative 3B (Modified Locally Preferred Alternative) only and are included in the Fiscal Year 2009 New Starts Report. The Fiscal Year 2007 numbers used in Table 9.9 are to be only used for comparing one alternative against another. These are different from the numbers submitted in the Fiscal Year 2009 New Starts Report. The New Starts Report reflects the most current ridership numbers and cost effectiveness for the modified LPA (Alternative 3B) and should be used for all other circumstances. See Appendix H for updated further discussion of cost-effectiveness numbers.

ridership than <u>either Alternative 3A or 3B</u>, but would <del>generate lower ridership on the Central Subway line than under Alternative 3B and would result in the highest travel times of all Build Alternatives.</del>

### Alternative 3 - Fourth/Stockton Alignment Option A (LPA)

Alternative 3A has an incremental cost per hour of transportation system-user benefit (\$22.73 \underset \u

# Alternative 3 - Fourth/Stockton Alignment Option B (Modified LPA)

Alternative 3B has the lowest a slightly higher incremental cost per hour of transportation system-user benefit (\$18.36-\$21.24) than Alternative 3A, but would also achieveing a medium rating, but would rank above the other two Build Alternatives—with respect to the FTA cost-effectiveness criteria. This alternative achieves the second highest projected ridership of all Build Alternatives, falling just below Alternative 3A. It improves by improving travel times over the No Project/TSM Alternative and Alternative 2 and also providesing a high level of system accessibility. The resulting user benefits offset the higher systemwide costs and lower systemwide revenues projected for Alternative 3B. These factors give Alternative 3B the best overall performance in operating efficiencies (refer to Table 9-6).

#### 9.6 TRANSIT SUPPORTIVE EXISTING LAND USE AND FUTURE PATTERNS

It is difficult to evaluate land use in quantitative terms due to the subjective nature of the topic. The issue is how well (or how poorly) a transportation alternative reinforces local land use policies. For instance, if a given alternative provides improved accessibility to areas where the City wants to stimulate growth, it would support the City's land use policy. On the other hand, if it would intrude upon established neighborhoods or planned developments or worsen traffic congestion, it would not support the City's land use policy.

The Transit Supportive Land Use Goal is to ensure compatibility with City land use plans and policies and transportation improvements so that transit ridership can be maximized, the number of auto trips reduced, and opportunities for transit-oriented development pursued. The specific supporting objectives and performance measures used to evaluate the Transit Supportive Land Use Goal are presented in Table 9-10.

# 9.6.1 TRANSIT SUPPORTIVE LAND USE EVALUATION

Table 9-11 summarizes the evaluation of achieving the Transit Supportive Land Use and Future Patterns criteria/objectives.

#### Alternative 1 - No Project/TSM

While the land use conditions in the Study Area are very favorable to a high level of transit use, the No Project/TSM Alternative would not be as supportive of citywide and area-specific plans nor would it provide the same opportunities for economic revitalization centered on transit stations that would be

TABLE 9-10

CRITERIA FOR EVALUATING TRANSIT SUPPORTIVE LAND USE AND FUTURE PATTERNS

Criteria/Objective	Performance Measure
FTA Criteria	
Transit Supportive Land Use and Future Patterns	Existing Land Use
	Transit Supportive Plans and Policies
	Performance and Impacts of Policies
	Other Land Use Considerations
Local Criteria	
Support the Coordination of Land Use and Transportation	Review Citywide and Area-specific Land Use Plans Related
Planning	to the Corridor
Support Revitalization Opportunities along the Central	Acres of Vacant or Underutilized Land Adjacent to Transit
Subway Corridor Adjacent to Transit Stops	Stops/Stations
Project Serves Major Activity Centers in the Corridor	Number of Centers Having Access to Transit

TABLE 9-11
SUMMARY OF TRANSIT SUPPORTIVE LAND USE AND FUTURE PATTERNS

		Central Subway Alternatives		
Performance Measures	No Project/TSM Alternative	Enhanced EIS/EIR Alignment	Fourth/Stockton Alignment Option A	Fourth/Stockton Alignment Option B
FTA Performance Measures				•
Existing Land Use	•	•	•	•
Transit Supportive Plans and Policies	•	•	•	•
Performance and Impacts of Policies	•	•	•	•
Other Land Use Considerations	•	•	•	•
Local Performance Measures				
Compatible with City and Area Plans	O	•	•	•
Support Revitalization Opportunities along the Central Subway Corridor Adjacent to Transit Stops/Stations	O	•	•	•
Project Serves Major Activity Centers	•	•	•	•

afforded by the Build Alternatives. The No Project/TSM Alternative would serve major activity centers in the Corridor, but light rail service on its own reserved right-of-way would provide higher quality and more reliable service.

#### **Alternative 2 - Enhanced EIS/EIR Alignment**

The Enhanced EIS/EIR Alignment would be fully supportive of citywide and area plans and would accommodate the growth anticipated in the Corridor with enhanced transit service. This Alternative would encourage revitalization in the Central Subway Corridor by providing more reliable and direct transit service to most of the major activity centers in the Corridor from the four stations proposed along the alignment. Transit-oriented development opportunities would be made available by MTA at the Chinatown Station.

# Alternative 3 - Fourth/Stockton Alignment Option A (LPA)

The affects of the Fourth/Stockton Alignment Option B on transit supportive land use would be the same as those for Fourth/Stockton Alignment Option A, except that this alternative includes an additional surface station at Fourth and Brannan Streets, which enhances access to the transit system along the Fourth Street Corridor and has been supported in concept by the Citywide Section (long-range planning division) San Francisco Planning Department.

#### 9.7 OTHER FACTORS

Other Factors is an optional criterion defined by FTA that focuses on local evaluation factors, rather than the FTA-defined evaluation criteria that are applied to all transit operators in the United States. The measures that are applied to each of the transit options for the "other factors" evaluation criteria are presented in Table 9-12. For the evaluation of alternatives, this criterion group includes local goals and objectives that cannot be easily categorized into FTA Section 5309 New Starts criteria.

#### 9.7.1 OTHER LOCAL EVALUATION FACTORS

Table 9-13 summarizes the evaluation of each alternative with respect to achieving the Other Factors criteria/objectives.

#### Alternative 1 - No Project/TSM

The No Project/TSM Alternative would provide the slowest travel times from Fourth and King Streets to Market Street and Chinatown. The No Project/TSM Alternative would maintain the current on-street parking supply and would do nothing to relieve the impact of the heavily congested traffic that slows bus transit operations on the surface streets. While the No Project/TSM Alternative would not be as supportive of citywide and area-wide land use plans, it does have some community support as a low-cost alternative to a light rail investment in the Corridor.

TABLE 9-12
CRITERIA FOR EVALUATING OTHER FACTORS

Criteria/Objective	Performance Measure
Local Criteria	
Improve Access to Downtown Employment Centers and	Comparison of Travel Time from Fourth/King to
Chinatown (Equity Goal)	Market/Third/Fourth and Stockton/Washington
Maintain Adequate Auto & Truck Access along the Central	Curb Parking Supply and on-street loading zones on or
Subway Corridor (Economic Revitalization Goal)	near Third/Fourth Streets and Stockton Street
Enhance Urban Design/Streetscape Improvements along Third	New Areas for Landscape Treatments in the Third and
and Fourth Streets in South of Market (Economic Revitalization	Fourth Street commercial areas
Goal)	
Gain Community Support for Preferred Investment Strategy	Not quantifiable
(Community Acceptance Goal)	
Gain City Commissions, Mayor and Board of Supervisors	Not quantifiable
Support for Preferred Investment Strategy (Community	
Acceptance Goal)	
Gain Support from Appropriate Regional (MTC), State, and	Not quantifiable
Federal Agencies (Community Acceptance Goal)	

TABLE 9-13
SUMMARY OF OTHER LOCAL EVALUATION FACTORS

		Central Subway Alternatives			
Performance Measures	No Project/TSM Alternative	Enhanced EIS/EIR Alignment	Fourth/Stockton Alignment Option A	Fourth/Stockton Alignment Option B	
Travel Time from Fourth/King to Market/Third/Fourth	•	<b>4</b>	•	<u> </u>	
Travel Time from Fourth/King to Stockton/Washington	•	•	•	•	
Parking supply and on-street loading zones on or near Third/Fourth Streets and Stockton Street	•	O	•	0	
Community Acceptance and Political Support	•	•	•	•	

#### **Alternative 2 - Enhanced EIS/EIR Alignment**

The Enhanced EIS/EIR Alignment would reduce travel times from Fourth and King Streets to Market Street and Chinatown, but not to the same degree as would the Fourth/Stockton Alignment because surface alignments for the Enhanced EIS/EIR would use both Third and Fourth Streets and therefore would not be as direct. The Enhanced EIS/EIR would displace 111 on-street parking spaces along the Corridor and 59 off-street spaces at the Hearst and Union Square garages.

The Enhanced EIS/EIR Alignment would be compatible with citywide and area-specific plans and has generated some community acceptance and political support, however, comments received at the public

meetings suggest that the Fourth/Stockton Alignment Options A or B would have a greater degree of community support because of elimination of surface disruption along Third Street.

#### Alternative 3 - Fourth/Stockton Alignment Option A (LPA)

The Fourth/Stockton Alignment Option A would have the greatest travel time savings of any of the alternatives because travel is more direct on Fourth Street when compared to the Enhanced EIS/EIR Alignment and it has one fewer station than the Fourth/Stockton Alignment Option B. The Fourth/Stockton Alignment Option A would result in a net loss of 29 on-street parking spaces along the Central Subway Corridor and 29 off-street spaces at the Union Square garage. In terms of the community acceptance and political support objective, the Fourth/Stockton Alignment Option A would be superior to the No Project/TSM Alternative and the Enhanced EIS/EIR because it would provide shorter, more direct service into the Union Square retail area and Chinatown.

#### Alternative 3 - Fourth/Stockton Alignment Option B (Modified LPA)

The Fourth/Stockton Alignment Option B would have a greater travel time savings than the Enhanced EIS/EIR Alignment but slightly higher than the Fourth/Stockton Option A because it has one more station. The Fourth/Stockton Alignment Option B would result in a net loss of 82 on-street parking spaces along the Central Subway Corridor (79 with mixed-flow operations) and 59 off-street spaces at the Ellis/O'Farrell and Union Square garages. In terms of the community acceptance and political support objective, the Fourth/Stockton Alignment Option B likely have the greatest public support of the Build Alternatives as it provides the highest level of ridership, and—the greatest level of accessibility by improving the direct connections between Visitacion Valley and Chinatown, and minimizes the impact on park lands. This alternative also offers cost savings not afforded by the Fourth/Stockton Alignment Option A.

#### 9.8 LOCAL FINANCIAL COMMITMENT

This section discusses the financial feasibility of the alternatives and design options. Local financial commitment measures the local agency's contribution to the cost of constructing, operating and maintaining the Project, the stability and reliability of its capital financing plan, and the stability and reliability of its operating financing plan. The Financial Goal is to implement transit improvements that provide for the efficient use of limited financial resources. The specific supporting objectives and performance measures are presented in Table 9-14.

TABLE 9-14
CRITERIA FOR EVALUATING LOCAL FINANCIAL COMMITMENT

Criteria/Objective	Performance Measure
FTA Criteria	
Local Financial Commitment	Stability and Reliability of Capital Financing Plan
	Stability and Reliability of Operating Financing Plan
	Local Share of Project Costs
Local Criteria	
Develop Financial Plan to Cover Total Capital Costs	Capital Costs Compared with Available and Projected
_	Capital Funds
Develop Financial Plan to Cover Total Annual	Annual Operating & Maintenance Costs Compared with
Operating & Maintenance Costs (Systemwide)	Available and Projected Local Funding

#### 9.8.1 LOCAL FINANCIAL COMMITMENT EVALUATION

Table 9-15 summarizes the evaluation of each alternative with respect to achieving the Local Financial Commitment criteria/objectives.

#### **Alternative 1 - No Project/TSM**

Under the No Project/TSM Alternative, there would be no further capital investment in rail. Bus service would be added as required in the future to respond to increased demand. Operating costs under this alternative would be higher than for all Build Alternatives.

TABLE 9-15
SUMMARY OF LOCAL FINANCIAL COMMITMENT

		Central Subway Alternatives		
Performance Measures	No Project/TSM Alternative	Enhanced EIS/EIR Alignment	Fourth/Stockton Alignment Option A	Fourth/Stockton Alignment Option B
FTA Performance Measures		1 mgmment	Option II	option 2
Stability and Reliability of Capital Financing Plan		•	•	•
Stability and Reliability of Operating Financing Plan	O	•	0	•
Local Share to Project Costs		•	•	•
Capital Costs Compared to Funding		•	0	<b>→</b> •
Operating Costs Compared to Funding	0	•	•	•

#### **Alternative 2 - Enhanced EIS/EIR Alignment**

A total of \$1.19 billion in combined federal, state, and local funds have been identified for implementation of the Project. The Enhanced EIS/EIR is projected to cost \$1.31 billion (see Table 8-1) in 2007 dollars (\$1.64 billion year of expenditure), so funding would fall short of the costs to implement.

Other funding sources would need to be identified to address funding shortfalls (including the 2030 Year of Expenditure escalation) and to implement this alternative. The local contribution to the full funding plan would be 36 percent, as for all Build Alternatives. The Central Subway is expected to result in a net operating surplus on a project-level with the operating cost per passenger mile comparable among all alternatives.

#### Alternative 3 - Fourth/Stockton Alignment Option A (LPA)

The capital cost of the Fourth/Stockton Alignment Option A is \$1.13 billion in 2007 dollars (\$1.41 billion year of expenditure), which falls below the total funds needed for the Project. Additional funds would be needed to cover the escalation costs in order to implement the Project (see Chapter 8.0, Financial Feasibility, for a more detailed discussion of the Project cost escalation factors). See operating cost discussion under Enhanced EIS/EIR Alignment.

#### Alternative 3 - Fourth/Stockton Alignment Option B (Modified LPA)

The capital cost of the Fourth/Stockton Alignment Option B is the lowest of all Build Alternatives at \$1.01 billion in 2007 dollars (\$1.24 billion year of expenditure). Funding for this alternative would fall just short of the funds required to implement the Project. Additional funds would need to be secured to address escalation costs for implementation of the Project (see Chapter 8.0, Financial Feasibility, for a more detailed discussion of the Project cost escalation factors). This alternative is the only alternative that is fully funded. See operating cost discussion under Enhanced EIS/EIR Alignment.

#### **New Starts Evaluation Process Update**

The Section 5309 "New Starts" program is the Federal government's primary program for providing financial support to locally-planned, implemented, and operated fixed guideway transit major capital investments. The New Starts evaluation process is used in conjunction with the evaluation process under the National Environmental Policy Act, for which this Environmental Impact Statement is being prepared. This section describes how FTA evaluates projects for its New Starts funding recommendations. The Central Subway project is seeking New Starts funding and, therefore, will be subject to this evaluation and rating process.

Each year FTA submits its Annual Report on New Starts to Congress as a companion document to the annual budget submitted by the President. The report provides recommendations for the allocation of New Starts funds under Section 5309 of Title 49 of the United States Code. As required by the Safe, Accountable, Flexible, Efficient Transportation Equity Act: A Legacy for Users (SAFETEA-LU), FTA uses the following project justification criteria to evaluate New Starts projects: mobility improvements; environmental benefits; cost effectiveness; operating efficiencies; transit-supportive existing land use; policies and future patterns; and other factors. FTA must also consider the local financial commitment for the proposed project. In total, the criteria are intended to measure the overall merits of the project and the sponsor's ability to build and operate it.

FTA reviews the project justification and local financial commitment criteria for each candidate project and assigns a rating for each criterion. For some of the project justification criteria, the proposed project is compared against a New Starts "baseline alternative." The New Starts baseline alternative consists of improvements to the transit system that are relatively low in cost and represent the "best that can be done" to improve transit without major capital investment in new guideway infrastructure. As such, it is usually different than the baseline (represented by the no-build condition) against which environmental impacts are measured in the NEPA document.

A candidate project is given an overall rating of "High," "Medium-High," "Medium," "Medium-Low" or "Low", based on ratings assigned by FTA to each of the project justification and local financial commitment criteria described above. These ratings are important, as FTA considers them in its decision to recommend projects for New Starts funding. Specifically, FTA will not recommend funding for projects which are rated "Medium-Low" or "Low." It is important to note, moreover, that a "High," "Medium-High" or "Medium" rating does not automatically translate into a funding recommendation, although the potential for receiving New Starts funding is much greater.

9.0: EVALUATION OF ALTERNATIVES -OTHER FACTORS

Project evaluation is an on-going process. FTA evaluation and rating occurs annually in support of budget recommendations presented in the Annual Report on New Starts and when projects request FTA approval to enter into preliminary engineering or final design. Consequently, as proposed New Starts projects proceed through the project development process, information concerning costs, benefits, and

impacts is refined and the ratings are updated to reflect new information.

CURRENT RATINGS FOR THE CENTRAL SUBWAY PROJECT

Overall Rating: Medium-High

**PROJECT JUSTIFICATION** 

Rating: Medium-High

MOBILITY IMPROVEMENTS

Rating: Medium-High

In its evaluation of the mobility improvements that would be realized by implementation of a proposed project, FTA reviews the following measures:

User benefits per project passenger mile

Number of current Low Income Households that would be served by the proposed New Starts investment.

Number of low income households and jobs served by the proposed New Starts project

User benefits essentially represent all the travel time savings to transit riders in the forecast year that result from the New Starts project as compared to not building the project (the baseline alternative). They include reductions in walk times, wait times, transfers, and, most importantly, in-vehicle times. In order to rate projects in comparison to other proposed New Starts, this measure is normalized by the annual passenger miles traveled on the New Starts project in the forecast year. The number of low income households and jobs served measure reflects the absolute number of low income households (defined as below the poverty level) and jobs located within ½ mile of the "boarding points," or stations, associated with the proposed project. The total number of low income households and jobs located within these ½ mile zones is then divided by the total number of stations to determine both the average number of lowincome households and average number of jobs per station.

Table 9-2 presents the mobility improvement measures for the Central Subway project.

**ENVIRONMENTAL BENEFITS** 

Rating: Medium-Low

In its evaluation of environmental benefits that would be realized through the implementation of a proposed project, FTA considers the current air quality designation by EPA. This measure is defined for each of the transportation-related pollutants (ozone, CO, and PM-10) as the current air quality designation by EPA for the metropolitan region in which the proposed project is located, indicating the severity of the metropolitan area's noncompliance with the health-based EPA standard (NAAQS) for the pollutant, or its compliance with that standard. New Starts project sponsors also submit information to FTA on the forecast reductions in emissions resulting from the New Starts project for each transportation-related pollutant. FTA has found that information submitted in support of the environmental benefits criterion does not distinguish with any meaning the merits of competing New Starts projects. While FTA reports the information submitted by project sponsors on environmental benefits to Congress and other stakeholders, it does not formally incorporate this measure in its evaluation of New Starts projects.

<u>Table 9-4 presents the information used to determine the environmental benefits rating for the Central Subway project.</u>

**OPERATING EFFICIENCIES** 

Rating: Medium-High

FTA measures this criterion by evaluating the change in systemwide operating costs per passenger mile in the forecast year, comparing the Section 5309 New Start investment to the baseline alternative. FTA assigns a rating of "medium" to all projects that have information submitted for this measure. Like the environmental benefits measure, FTA has found that information submitted in support of the operating efficiencies criterion does not distinguish with any meaning the merits of competing New Starts projects. While FTA reports the information submitted by project sponsors on operating efficiencies to Congress and other stakeholders, it does not formally incorporate this measure into its evaluation.

COST EFFECTIVENESS

Rating: Medium

Significant among the project justification criteria is cost effectiveness, which is the annualized capital and operating cost per hour of user benefits for the forecast year. It captures the additional costs of the

9.0: EVALUATION OF ALTERNATIVES -OTHER FACTORS

New Starts project compared to the transportation benefits to transit riders. User benefits are defined

identical to the measure used in the mobility improvements criterion.

New Starts projects must be rated "Medium" for cost effectiveness, in addition to receiving an overall

"Medium" rating, in order to be considered by the Federal Transit Administration for New Starts funding.

TRANSIT SUPPORTIVE LAND USE

Rating: High

This criterion addresses the extent that transit-oriented development is likely to occur in the New Start

project's corridor.

LOCAL FINANCIAL COMMITMENT

Rating: Medium

Proposed New Starts projects must be supported by evidence of stable and dependable financing sources

to construct, operate and maintain the transit system. The measures FTA uses to evaluate local financial

commitment are:

**Local Share** 

Rating: High

FTA examines the proposed share of total project costs from sources other than Section 5309 New Starts,

including Federal formula and flexible funds, the local match required by federal law, and any additional

capital funding.

Strength of Capital Financing Plan

Rating: Medium

FTA looks at the stability and reliability of the proposed capital financing plan, including the current

capital condition of the project sponsor, the level of commitment of capital funds to the project, the

financial capacity of the project sponsor to withstand cost overruns or funding shortfalls, and the

reliability of the capital cost estimates and planning assumptions.

Strength of Operating Financing Plan

Rating: Medium

FTA looks at the ability of the sponsoring agency to fund operation and maintenance of the entire system (including existing service) as planned, once the guideway project is built. This includes: an examination of the current operating condition of the project sponsor; the level of commitment of operating funds for the transit system; the financial capacity of the project sponsor to operate and maintain all proposed, existing and planned transit services; and the reliability of the operating cost estimates and planning assumptions.

The quantitative measures listed below represent some of what FTA relies on in rating a project's local financial commitment. The data listed below are for the Central Subway Project.

Measure (in Year of Expenditure Dollars)	Cost
Total Capital Cost	\$1,289,750,000
Proposed Federal Section 5309 New Starts Share of Capital Costs	<u>\$762,200,000</u>
Proposed Local Sources of Capital Funding	\$527,550,000
Estimated Annual Incremental Operating Costs in the Forecast Year (2030)	\$11,221,000

Additional information on the financial plan for this project can be found in Chapter 8.0 of this document.

### **SECTION 4(f)**

10.0: Section 4(f)

PAGE LEFT INTENTIONALLY BLANK

# CENTRAL SUBWAY THIRD STREET LIGHT RAIL PHASE 2

**SECTION 4(F) REPORT** 

OCTOBER 2007 SEPTEMBER 2008

#### Prepared for:

FEDERAL TRANSIT ADMINISTRATION Region IX 201 Mission Street, Suite 1650 San Francisco, CA 94105

SAN FRANCISCO PLANNING DEPARTMENT City and County of San Francisco Major Environmental Analysis 1650 Mission Street, 4<sup>th</sup> Floor San Francisco, CA 94102

#### Prepared by:

San Francisco Municipal Transportation Agency and PB/Wong Joint Venture 821 Howard Street San Francisco, CA 94103

#### PAGE LEFT INTENTIONALLY BLANK

#### TABLE OF CONTENTS

1.0	BACKGROUND INFORMATION	
1.1	Section 4(f)	10-7
1.2	Purpose and Need	10-9
1.3	Project Description	10-11
1.4	Build Alternatives	10-12
1.4	.1 Alternative 2 - Enhanced FEIS/FEIR Alignment	10-12
1.4		
1.4	.3 Alternative 3 – Fourth/Stockton Alignment Option B (Modified LPA)	10-15
1.4	.4 North Beach Tunnel Construction Variant	10-16
1.5	Other Project Alternatives	10-16
1.5	.1 Alternative 1 No Project/TSM	10-16
2.0	SECTION 4(f) RESOURCES	10-17
2.1	Park Resources	10-18
2.1	.1 Union Square	10-18
2.1.	.2 Willie "Woo Woo" Wong Playground	10-21
2.1.	$\mathcal{U}$	
2.2	Historic Resources	10-25
3.0	IMPACTS TO SECTION 4(f) RESOURCES	10-28
3.1	Union Square	
3.1.		
3.1.	1 1	
3.1.	1	
3.1.		
3.1.	The state of the s	
3.1.	1 1	
	Willy "Woo Woo" Wong Playground	
3.2.	1	
3.2.	1 1	
3.2.	1	
3.2		
3.2		
	Washington Square Park	
3.3	The state of the s	
3.3	· · · · · · · · · · · · · · · · · · ·	
3.3.		
	Historic Resources	
4.0	AVOIDANCE ALTERNATIVES	
	Evaluation of Avoidance Alternatives	
	1 Location Alternatives	
4.1.	· · · · · · · · · · · · · · · · · · ·	
5.0	MEASURES TO MINIMIZE HARM TO SECTION 4(f) RESOURCES	
5.1	Union Square	
5.2	Willie "Woo Woo" Wong Playground	
5.3	Washington Square Park	
5.4	Historic Resources	
6.0	COORDINATION AND DETERMINATION	
7.0	REFERENCES	10-50

#### LIST OF FIGURES

Figure 10.1. Logation of Section 4(f) Duklic Darks and Ducingt Alternatives	10.10
Figure 10-1 Location of Section 4(f) Public Parks and Project Alternatives	
Figure 10-2 Alternatives 2, 3A, and 3B	
Figure 10-3 Union Square Looking West From Maiden Lane	
Figure 10-4 Union Square Schematic Plan	
Figure 10-5 Union Square Seating Area for Outdoor Cafe	
Figure 10-6 Willie "Woo Woo" Wong Playground Looking North	
Figure 10-7 Plaque on the Wall of Pagoda/Hang Ah Alley	10-23
Figure 10-8 Willie "Woo Woo" Wong Playground Schematic Plan	10-24
Figure 10-9 Washington Square Park Schematic Plan	10-25
Figure 10-10 Plan Drawing of Union Square Station for Proposed Alternative 2	10-30
Figure 10-11 Plan Drawing of Union Square Station for Proposed Alternative 3 Option A	10-33
Figure 10-12 Union Square looking East, Potential Site of Future Station	
Figure 10-13 Plan Drawing of Union Square Station for Proposed Alternative 3 Option B	
Figure 10-14 Plan Drawing of Chinatown Station for Proposed Alternatives 2	
Figure 10-15 Shadow Analysis for Willie "Woo Woo" Wong Playground	
Figure 10-16 Washington Square Looking Northeast across Columbus Avenue	
LIST OF TABLES	
Table 10-1 Permitted Events at Project Area Parks in 2006	10-21
Table 10-2 Historic Districts in the APE Crossed by Alternative Alignments	
Table 10-3 Historic Architectural Resources within the APE in addition to those evaluated in	
Corbett et al. (1997)	10-23
Table 10-4 Section 4(f) Properties	
Table 10-5 Summary of Impacts by Build Alternative	
Table 10-6 Evaluation of Avoidance Alternatives	
Table 10-0 Evaluation of Avoidance Attendances	10-40

#### **APPENDICES**

Appendix A Communication and Correspondence with San Francisco Recreation and Parks Department

#### **ACRONYMS**

APE	Area of Potential Effect
BRT	Bus Rapid Transit
CEQA	California Environmental Quality Act
CRHR	California Register of Historic Places
EIR	Environmental Impact Report
EIS	Environmental Impact Statement
FTA	Federal Transit Administration
MTA	Municipal Transportation Agency
Muni	San Francisco Municipal Railway
NEPA	National Environmental Preservation Act
NHPA	National Historic Preservation Act
NRHP	National Register of Historic Places
RTP	Regional Transportation Plan
SEIR	Supplemental Environmental Impact Report
SEIS	Supplemental Environmental Impact Statement
SEM	Sequential Excavation Method
SHPO	State Historic Preservation Office
SXM	Special Excavation Method
TBM	Tunnel Boring Machine
TSM	Transportation Systems Management

#### 1.0 BACKGROUND INFORMATION

#### **1.1 SECTION 4(f)**

Section 4(f) is a portion of a Federal Law enacted as part of the Department of Transportation (DOT) Act of 1966 and set forth in Title 49 United States Code (U.S.C.), Section 1653(f). The provisions of Section 4(f) apply only to agencies within the U.S. DOT. Any proposed transportation project that affects a Section 4(f) resource must include a Section 4(f) assessment.

The intent of Section 4(f) is to determine that there is no feasible and prudent alternative to the use of Section 4(f) land or resources and to take all measures to avoid or minimize harm to public parks or recreation areas, wildlife and waterfowl refuges and significant historic sites. Per Section 4(f), a transportation project that involves the use of Section 4(f) resources will only be approved if there is no prudent or feasible alternative to using those resources and if the Project includes all possible planning to minimize harm. To determine that there is no feasible and prudent alternative to the use of Section 4(f) land, an evaluation must be undertaken that addresses location and design of alternatives that would avoid these properties. Supporting information must demonstrate that such alternatives would result in unique problems or unusual factors such as costs, social, economic, or environmental impacts, or community disruption of an extraordinary magnitude.

A Section 4(f) resource "use" occurs when land is permanently incorporated into a transportation facility or when the Project causes an adverse impact to the enjoyment or use of a Section 4(f) resource. There are different types of use defined under the Section 4(f) statute, which vary according to permanence and significance of impact. Use occurs when there is a physical take of a 4(f) property as part of a transportation Project, or when a transportation agency acquires a permanent or temporary easement of the property. A "constructive use" of a property can also occur when a Project does not physically incorporate the resource, but is close enough to substantially impair and significantly impact activities, features, or attributes that qualify a resource for protection under Section 4(f). Substantial impairment occurs only when the protected activities, features or attributes of the resource are substantially diminished.

Section 4(f) applies to historic sites that are listed or considered eligible for listing on the National Register of Historic Places, and to publicly owned parks and recreation sites. Section 4(f) is related to Section 106 of the National Historic Preservation Act (NHPA) of 1966 in that Section 106 must also be considered during Section 4(f) evaluation. Section 4(f) takes into account only those cultural resources that are determined significant through the Section 106 process. Whereas Section 106 requires consideration be given to the effects of a Project on cultural resources, Section 4(f) requires that a special

effort be made to avoid the use of these significant historic resources. Section 4(f) does not apply to archeological sites where the transportation agency (Federal Transit Administration in this case), after consultation with the State Historic Preservation Office (SHPO) and the American Council on Historic Preservation determines that the archeological resource is important chiefly because of what can be learned by data recovery and has minimal value for preservation in place. Under Section 4(f) all possible planning must be made to minimize harm to public parks, wildlife refuges and historic sites caused by the Project.

Section 4(f) compliance involves three distinct steps: 1) identifying Section 4(f) resources that could be impacted by the Project; 2) developing alternatives to avoid impacts to resources; and 3) the Section 4(f) evaluation. Significance is determined through consultation with the federal, state or local official who has jurisdiction over the property. After significance is determined, the way in which the alternatives affect 4(f) resources are analyzed, including whether the alternatives use Section 4(f) properties, whether they are prudent and feasible, and to what extent the alternatives harm the resource. If more than one alternative uses a Section 4(f) resource, the alternative which is prudent and feasible and that has the least overall impact on the resource—including all practicable mitigation measures—must be considered. The analysis must consider the effects of the impact after mitigation, the severity and location of the use, and the probability that the remainder of the property will continue to serve the same functions as before the Project. If and when a Section 4(f) property is used for a Project, documentation must be prepared that shows there would be unique problems or unusual factors involved by alternatives not using Section 4(f) resources or that the monetary costs and social, economic, and environmental impacts resulting from such alternatives would be substantial.

In 2005, the first substantive revision to Section 4(f) occurred under Section 6009(a) of the Safe, Accountable, Flexible, Efficient Transportation Equity Act: A Legacy for Users (SAFETEA-LU). The act was created to simplify the process and approval of Projects that have only de minimis, or minor, impacts on Section 4(f) properties. Under the new provisions, once the U.S. Department of Transportation determines that a transportation use of Section 4(f) property results in a de minimis impact, analysis of avoidance alternatives are not required and the Section 4(f) evaluation process is considered complete for that particular resource. "De minimis" impacts are those that would not adversely affect the activities, features and attributes of the Section 4(f) resource. Concurrence must be obtained from officials with jurisdiction over the park, recreation area, or wildlife or waterfowl refuge or from the applicable State Historic Preservation Office (SHPO) or tribal historic preservation officer.

The proposed Central Subway Project involves the following parkland/recreational and historic resources:

- Union Square (Park and parking garage)
- Willie "Woo Woo" Wong Playground (formerly Chinese Playground)
- Washington Square (Park)
- Historic resources (including individual properties and historic districts) adjacent to stations and tunnel portals along the Project alternative corridors

These park/recreation resources in relationship to the Project alternatives are shown in Figure 10-1 and are described in Chapter 4.3.3 of the SEIS/SEIR. Historic Properties within the Area of Potential Effect are described in Section 4.4.3 of the SEIS/SEIR.

This Section 4(f) evaluation includes a description of each Section 4(f) resource that may be impacted by the Central Subway alternatives. The description of each resource includes: information on the location and history, physical features and uses of the park/recreation property; impacts on the property from alternatives; alternatives evaluated to avoid using the resource; identification of measures to minimize harm to the resources; and coordination with the agency having jurisdiction over the resource.

The Section 4(f) report is a separate chapter of the SEIS/SEIR available for public review and comment. This report will also be has been reviewed by the San Francisco Planning Department-Major Environmental Analysis, the San Francisco Historic Preservation Officer, San Francisco Recreation and Parks Department, the State Historic Preservation Officer (SHPO), the Federal Transit Administration (FTA) and the Department of Interior before the Final SEIS/SEIR and the Record of Decision (ROD) are were issued on the Project.

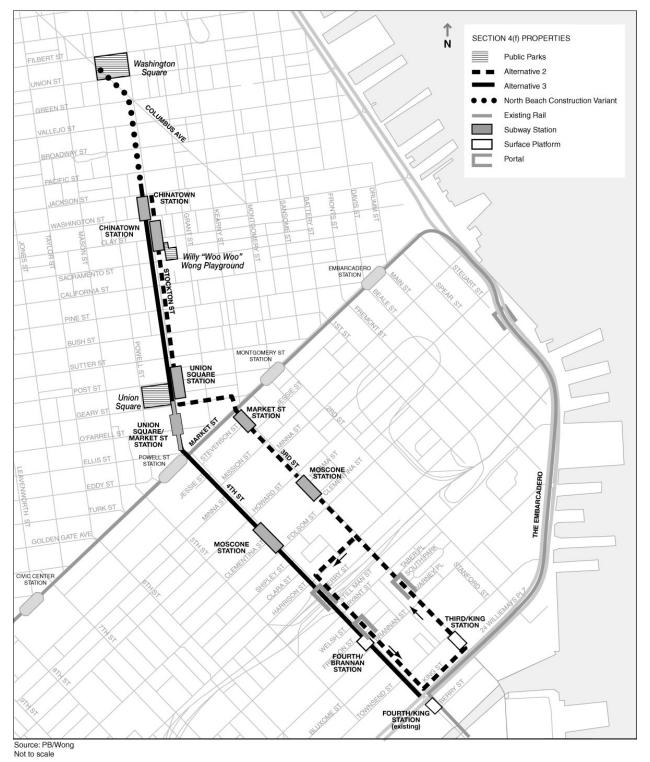
#### 1.2 PURPOSE AND NEED

The Purpose and Need for the Central Subway Project is described in Section 1.0 of the SEIS/SEIR and is briefly summarized here:

The Federal Transit Administration makes major transit funding decisions through a process designed to aid in the selection of transit solutions for the region. Through this process, FTA identifies transit investments that:

- Achieve transit service and mobility goals while minimizing social, economic, and environmental impacts;
- Increase transit use and reduce travel time at a reasonable cost;

FIGURE 10-1 SECTION 4(f) PROPERTIES



- Link public transportation investments with land use planning and community revitalization;
- Have strong public and political support and compatibility with local, regional, and state planning initiatives; and
- Enhance and preserve the environment, particularly in terms of reduced air and noise pollution and congestion relief.

As the Project sponsor, the Municipal Transportation Agency's (MTA) objective for the proposed Central Subway Project is to address current and anticipated future (2030) mobility deficiencies in the transit system serving communities in the northeastern part of San Francisco and connecting to communities in the southeastern part of the City. The Project is intended to serve as a key infrastructure improvement to help ease congestion in the Project Corridor; improve transit service to the large transit dependent population that resides along the Corridor; serve mobility needs for the new jobs that are expected to be created in the Study Area; support economic and physical revitalization and improve Muni service reliability in the Project Corridor. Inadequate connectivity between corridor transit lines and other transit services, projected increases in 2030 transit and auto travel demand and transit travel times in the corridor, integration of transportation improvements with community revitalization, and air quality issues are other needs that the Project addresses.

Muni identified seven principal goals to guide the evaluation of the alternatives: 1) Improve Travel and Mobility; 2) Equity by Improved Access to Downtown and Chinatown; 3) Economic Revitalization; 4) Transit Supportive Land Use; 5) Environmental Protection; 6) Financial Feasibility and 7) Community Acceptance.

#### 1.3 PROJECT DESCRIPTION

The proposed Central Subway Project is the second phase of the San Francisco Municipal Transportation Agency's (MTA) Third Street Light Rail Project. The San Francisco Planning Commission certified a joint Final FEIS/FEIR on December 3, 1998 and the FTA issued a Record of Decision (ROD) for the Project in 1999. The Supplemental EIS/EIR is evaluating potential changes to the Central Subway Project alignments since the FEIS/FEIR was certified including: the number and location of stations, the use of off-street station entries rather than station entries located within congested sidewalks, the provision for ventilation shafts, the use of a barrier type fare collection system, and the use of deep tunneling construction methods. The Phase 2 Central Subway Project would extend the existing T-Third line (Phase 1- Initial Operating Segment, IOS) from its current terminus at Fourth and King Streets to

Stockton and Clay or Washington Streets in Chinatown, with a possible tunnel extension for removing construction equipment under Stockton Street to Union Street and Columbus Avenue in North Beach.

The Draft Supplemental Environmental Impact Statement/Supplemental Environmental Impact Report (SEIS/SEIR) updates the FEIS/FEIR that was approved in 1998. The 1998 FEIS/FEIR analyzed the entire Third Street Light Rail Project, including the Phase 1 T-Third Initial Operating Segment (IOS) and the Phase 2 Central Subway Project. This Draft SEIS/SEIR updates the evaluation for the Phase 2 Central Subway Project Alternative 2 - Enhanced EIS/EIR Alignment, modified since its inclusion in the 1998 FEIS/FEIR and includes analysis of two additional build options – the Alternative 3 – Fourth/Stockton Alignment Option A Locally Preferred Alternative (LPA), and the Option B Modified LPA. Analysis of Alternative 1 - No Project/TSM (Transportation Systems Management) is also included in the SEIS/SEIR. Further discussion on the differences between the original and enhanced alternatives is described in Section 1.5.1.

The 1998 FEIS/FEIR did not include a separate Section 4(f) evaluation because it was determined that the original proposed alignment did not propose use of any Section 4(f) property as station entrance locations; but instead the original project proposed stations would have been accessed from public sidewalks and tunnel ventilation shafts would have been located in the street right-of-way. While the Project did include information on existing parkland and historic resources, these resources did not need to be evaluated as Section 4(f) properties.

Because City fire code requires that ventilation shafts be located adjacent to the tunnels and not at the pavement surface of streets and because locating stations and station access in the heavily used sidewalk space would be disruptive to pedestrian flows, changes were made to the station designs. Because these changes would potentially affect Section 4(f) resources, the Phase 2 Central Subway Project Draft SEIS/SEIR includes a Section 4(f) evaluation.

#### 1.4 BUILD ALTERNATIVES

Build alternatives being evaluated as part of the Project include the following:

#### 1.4.1 ALTERNATIVE 2 - ENHANCED EIS/EIR ALIGNMENT

The Alternative 2 - Enhanced EIS/EIR Alignment is the same alignment along Third, Fourth, Harrison, Kearny, Geary, and Stockton Streets, as presented in the 1998 FEIS/FEIR, with a shallow subway crossing at Market Street. The Enhanced FEIS/FEIR alignment would extend the T-Third line north of King Street on Third and Fourth Streets traveling north along King Street to Third Street where it would proceed in subway northbound under Market Street. The line would continue east under Geary Street and

then northbound under Stockton Street. The line would terminate in Chinatown at Stockton and Jackson Streets. The line would follow the same alignment southbound from Chinatown until the intersection of Third and Harrison Streets, where it would turn right on Harrison Street and left on Fourth Street before continuing to the King Street Station along Fourth Street.

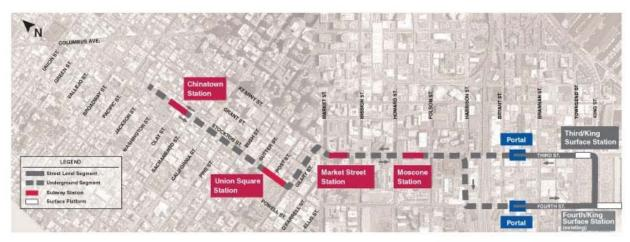
The Enhanced EIS/EIR Alignment incorporates design changes to the 1998 FEIS/FEIR alternative to meet current fire codes and new Muni fare collection policy. To meet current fire codes, above-ground emergency ventilation shafts would be located in off-street right-of-way locations rather than the in-street ventilation system as originally planned. Station entries have been moved off crowded sidewalks to private or public property and combined wherever possible with vent shafts to address public concerns about pedestrian access and space constraints. The Enhanced EIS/EIR Alternative includes one surface platform station at King Street across from the Giants Ballpark and four subway stations at Moscone Center, Market Street, Union Square and Chinatown.

The Moscone Station would be located under Third Street with the station entrance located in the Tehama Pedestrian Way and vent shafts located in the northeast corner of the Moscone Garage. At the Union Square Station, two ventilation shafts would be integrated into the far eastern terraced edge of the Union Square plaza, and the main subway station entry would be located on the east side of the plaza in the middle of a stairway near an existing café. Two elevators would be located north of the station entrance and would be accessible from the sidewalk on Stockton Street. In Chinatown, the station would be located beneath Stockton Street between Sacramento and Washington Streets. Emergency ventilation shafts and the station entrance and elevators would be located between Clay and Sacramento Streets on the east side of Stockton Street on private property that Muni would acquire. The main station entry would be from Stockton Street; however, a second optional entry could be located on the east side of the station located adjacent to Hang Ah Alley, west of Willie "Woo Woo" Wong Playground; both properties are under the jurisdiction of the San Francisco Recreation and Parks Department (see Figure 10-2 for the Alternatives 2, 3A and 3B alignments).

## 1.4.2 ALTERNATIVE 3 – FOURTH/STOCKTON ALIGNMENT OPTION A (LOCALLY PREFERRED ALTERNATIVE-LPA)

Alternative 3 Option A would follow the same alignment beginning at Fourth Street and King Streets, continuing on and under Fourth Street (but not Third Street) and under Market Street in a deep tunnel, and continuing under Stockton Street before terminating in Chinatown. In Alternative 3A, the subway portal would be located on Fourth Street between Townsend and Brannan Streets. The trains would operate in semi-exclusive right-of-way for a block and a half south of the portal. This option would include three

FIGURE 10-2
CENTRAL SUBWAY BUILD ALTERNATIVES



**ALTERNATIVE 2: Enhanced EIS/EIR Alignment** 



ALTERNATIVE 3 (Ontion A LPA): Fourth/Stockton Alignment



ALTERNATIVE 3 (Option B Modified LPA): Fourth/Stockton Alignment

Source: PB/Wong Not to scale subway stations: a Moscone Station on Fourth Street between Folsom and Howard Streets, a combined Union Square/Market Street Station on Stockton Street between Market and Geary Streets, and a Chinatown Station on Stockton Street between Sacramento and Clay Streets (same location as Alternative 2 above). The Moscone Station would be located under Fourth Street (not Third Street) with stairs and elevators in a property purchased by Muni on the west side of the street near Clementina Street. Union Square/Market Street Station, would be the same as described above for Alternative 2.

The ventilation shafts for Alternative 3A would be integrated into the Stockton Street side of the Union Square plaza terrace, which would also accommodate the main station entrance. As with Alternative 2, the Chinatown station ventilation shafts would be combined with the station entrance and located on private property, along the east side of Stockton Street, that Muni would acquire. This station location would be west of the Willie "Woo Woo" Wong Playground and Hang Ah/ Pagoda Alleys (refer to Figure 10-2 for the Fourth/Stockton Alternative 3A). The Alternative 3A also includes the provision for the North Beach Tunnel Construction Variant described below in Section 1.4.4 that would have a temporary construction portal for extracting the TBM from the tunnel adjacent to Washington Square park, in the center lanes of Columbus Avenue.

#### 1.4.3 ALTERNATIVE 3 – FOURTH/STOCKTON ALIGNMENT OPTION B (MODIFIED LPA)

Generally this alignment would be the same as Alternative 3A described above; however, for park properties there are some substantial differences. In the Fourth/Stockton Alignment Option B, the subway portal would be located under the I-80 Freeway on Fourth Street between Bryant and Harrison Streets (refer to Figure 10-2). Three subway stations would be included in the alternative: a Moscone Station under Fourth Street between Folsom and Howard Streets; a combined Union Square/Market Station under Stockton Street and centered at O'Farrell Street, with Union Square and Market Street subsurface pedestrian walkways and street access; and a Chinatown Station beneath Stockton between Clay and Jackson Streets. A surface station would be located on Fourth Street, north of Brannan, and would be reconfigured to accommodate rail with two-way traffic between Bryant and Townsend Streets. South of the portal, the northbound and southbound trains could operate on the surface in either semiexclusive or mixed-flow traffic for three and a half blocks. The Moscone Station would be the same as that described above for Alternative 3A, but the Union Square/Market Street Station would be different than the Fourth/Stockton Alignment Option A above. The Union Square station entrance would be integrated into the southeast corner of the terraced plaza of Union Square park, accessible from Geary Street rather than from Stockton Street, and the elevators to the concourse level of the station would be on the eastern edge of the plaza, accessible via Stockton Street. Ventilation shafts for Alternative 3B would be integrated into the Ellis/O'Farrell Garage rather then along the eastern edge of Union Square for Alternatives 2 and 3A (refer to Figure 10-2 for the Fourth/Stockton Alignment Option B alignment). For the Chinatown Station, the ventilation shafts would be combined with the station entrance on private property that would be acquired by Muni, on the west side of Stockton Street at Washington Street. This station would be on a different parcel than that used for the Chinatown subway station entrance for Alternatives 2 and 3A, and would not be near Willie "Woo Woo" Wong Playground or Hang Ah Alley. The Fourth/Stockton Alignment Option B also includes the provision for the North Beach Tunnel Construction Variant with a temporary construction portal at Washington Square park in the middle of Columbus Avenue, the same as described for Alternative 3A.

#### 1.4.4 NORTH BEACH TUNNEL CONSTRUCTION VARIANT

The North Beach Tunnel Construction Variant would extend the Central Subway tunnel approximately 2,000 feet north of the Chinatown Station. This construction variant would be part of both Alternatives 3A and 3B. The tunnel would extend north under Stockton Street and would terminate under Columbus Avenue between Union and Filbert Streets across from Washington Square park, where a temporary construction shaft would be built in the center two lanes of Columbus Avenue. The tunnel extension and shaft would allow the extraction of the Tunnel Boring Machines (TBMs) and could be used to deliver finish materials to the Chinatown Station site. The shaft would be about 35 to 60 feet wide by 30 feet long and would temporarily occupy two traffic lanes. Following excavation, one half of the footprint would be decked over permanently. The remainder would be temporarily decked so the cover could be removed for construction activities. After TBM extraction and material delivery, the shaft would be permanently decked over, leaving no surface impacts.

Shaft construction would be expected to last about six months. If the shaft was used for materials deliveries, those would be done on an irregular basis over a two to three year period. Between deliveries the shaft would be decked over for use as a roadway. Delivery of construction materials could include track and systems equipment. At the conclusion of the construction period, the TBM would be extracted during the course of a week and the shaft would be decked over permanently.

#### 1.5 OTHER PROJECT ALTERNATIVES

#### 1.5.1 ALTERNATIVE 1 - NO PROJECT/TSM

The No Project/TSM Alternative would not involve the construction of a Central Subway light rail line through the proposed Project Corridor but would include the following elements:

• Programmed Projects in the approved and financially constrained Regional Transportation Plan (RTP);

- Operation of the T-Third line (Third Street Light Rail IOS) which opened in April 2007, as an extension of the Castro Shuttle to Visitacion Valley;
- Extension of the N-Judah from the Caltrain Terminal at King and Fourth Streets to a turnaround loop at 18th, Illinois, and 19th Streets, to provide additional service to the University of California San Francisco and Mission Bay development;
- Extension of the 45-Union/Stockton trolley bus service from the Caltrain Terminal through Mission Bay and Potrero Hill to a new terminus at Third and 20th Streets and;
- In conjunction with the 45-Union/Stockton extension through Mission Bay, the rerouting of the 22-Fillmore trolley bus line along 16th, Third, and Mission Rock Streets to a terminus in Mission Bay.

The No Project/TSM Alternative is used for comparison to determine the impacts of the build alternatives in the Supplemental EIS/EIR, but it is not analyzed as part of the Section 4(f) evaluation because it would not affect Section 4(f) properties.

#### 2.0 SECTION 4(f) RESOURCES

This section describes the Section 4(f) resources that would potentially be affected by the Project Alternatives. All Section 4(f) resources are grouped as either park and recreation resources or significant historic resources and are described from the southern end of the Project Corridor to the northern end. The Central Subway Area of Potential Effect (APE) boundaries were determined through evaluation of the Project Corridor during the Section 106 process. The Project APE boundaries generally follow the proposed Alternatives alignments and extend approximately one parcel away from the alignment in each direction except for in areas where there are no buildings; in those cases, the boundaries generally extend one block-length away from the alignment. The APE around station entries and tunnel portals included adjacent properties and a second row of buildings. The APE maps and detailed descriptions of significant historic architectural properties are incorporated by reference from Sections 4.4 and 5.4 of the Draft SEIR/SEIS and from the separate technical report "Historic Architectural Evaluation Report for the Central Subway" by Garcia and Associates, April 2007. The APE maps are included as Appendix C of the SEIS/SEIR.

#### 2.1 PARK/RECREATIONAL RESOURCES

#### 2.1.1 UNION SQUARE

Union Square is a 2.6-acre park located between Stockton, Powell, Post, and Geary Streets (see Figure 10-3). The park is an important open space and public plaza for residents and San Francisco visitors. The Union Square neighborhood is one of the main cultural and retail centers of the City and Union Square plaza serves as the focal point for the district. The park is under the San Francisco Recreation and Park Department's jurisdiction.

Union Square park serves as the heart of the Kearny-Market-Mason-Sutter Conservation District, and the park is a designated California State Landmark No. 623 (CHL 1996: 220). Union Square has been determined eligible for the National Register of Historic Places and has been proposed for designation as a San Francisco Landmark, but it has not been listed in either the California Register of Historical Resources or the local register. However, the San Francisco *Planning Code* describes the park as "an integral part of the District that ranks with the finest open spaces in the country" and explains how the Kearny-Market-Mason-Sutter Conservation District "is further defined by the location of Union Square in its heart. This square is, in many ways, the premiere open space in the City, as well as a primary public forum" (Article 11, Appendix E, Section 5).

The park dates from 1847. In 1850, Colonel John Geary transferred the title of the land to the City "with the stipulation it be held in perpetuity for the park purposes" (Hupman 40). The park was named during the Civil War for pro-Union rallies held there. In the middle-to-late 1870s, it became a formally landscaped City park. Prior to that, the park was used for a variety of purposes ranging from industrial fairs and musical events to public meetings. Buildings across from the park on the east side of Stockton Street were burned down in 1906 after the earthquake, and by 1913 the street was lined with commercial structures (Hupman 40).

According to the San Francisco Beautiful, Landmarks Preservation Advisory Board Nomination Form quoted in the Planning Department's Negative Declaration prepared for the Union Square Park Project in 1998, "the Square is significant because of its relationship to surrounding buildings and the urban setting, its history as one of San Francisco's first public squares, and the successful integration of an underground garage, which was the first of its kind in the world."

\_

Copies of the primary-source materials are available for review in the Project case file (File No. 98.257E) Union Square Improvement Project, 1998, at the San Francisco Planning Department.





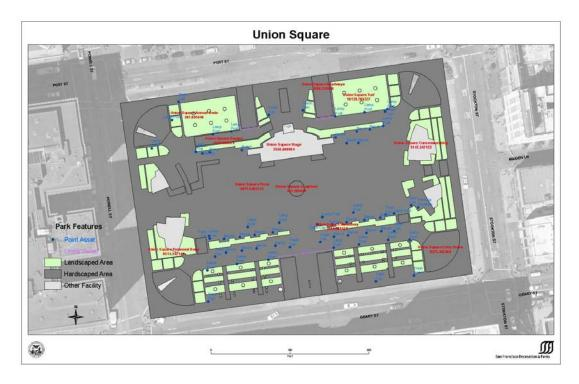
Source: PB/Wong, 2007

The underground garage was built in 1938 by the Union Square Garage Commission which was formed to build an underground garage at the site. Today, Union Square is elevated above street level to cover a 985-vehicle underground parking garage administered by the MTA.

In 2002, Union Square was renovated with private and public funds. Royston Hanamoto Alley and Abey was one of several firms that developed the Union Square Master Plan. Patri Merker and Michael Fotheringham were the two firms that won the international design competition and completed the park's redesign and renovation (Nelson 2006). The redesign transformed the area from an open grassy landscape to a completely redesigned hard-surface plaza with landscaped terraces above the historic underground parking garage (see Figure 10-4). The plaza is elevated above surface level at certain locations because of the parking garage and natural topography. Union Square contains terraced plazas and sitting areas as well as an area for staging outdoor exhibits and performances. The park has a fountain, memorial statue, a café with outdoor seating and a theater ticket office (see Figure 10-5).

The park is accessible from all corners and there are mid-block entries as well. The plaza is fully ADA accessible. Events on the plaza include occasional musical and dance performances. During the holiday season, a Christmas tree is displayed in the plaza. The Union Square Association estimates that

FIGURE 10-4
UNION SQUARE PARK SCHEMATIC PLAN



Source: San Francisco Recreation and Parks

FIGURE 10-5 UNION SQUARE SEATING AREA FOR OUTDOOR CAFÉ, LOOKING NORTH



Source: PB/Wong, 2007

approximately five events, including art shows and filming, occur at the park per week.<sup>2</sup> According to the Recreation and Parks Permits and Reservations Department records, approximately 79 permitted events were held at Union Square in 2006 (see Table 10-1).<sup>3</sup>

TABLE 10-1
PERMITTED EVENTS AT PROJECT AREA PARKS IN 2006

	Commercial	Non-Commercial	Art	
Location	<b>Events</b>	Events	Shows	Filming
Union Square	25	54	103	10
Washington Square	1	10	27	4
Willie "Woo Woo"				
Wong Playground	0	4	-	-
(Source: San Francisco Recreation and Parks Department, 2007)				

Park usage figures for Union Square (or any of the City parks) are not maintained by any official agency or organization. However, the MJM Management Group has developed park usage estimates for Union Square.<sup>4</sup> According to MJM, the park receives 10,000 to 15,000 visitors per day in the summer months. In the winter months, the estimate is 8,000 to 10,000 visitors per day. MJM claims these visitor estimates do not include special events at the park, which, if added, would make the attendance figures higher. For example, the Christmas tree-lighting event at the park usually includes nearly 6,000 people.

#### 2.1.2 WILLIE "WOO WOO" WONG PLAYGROUND

Willie "Woo Woo" Wong Playground (formerly "Chinese Playground") is a publicly owned park under the jurisdiction of the San Francisco Recreation and Parks Department. The park is one of the few open spaces in the highly developed, dense urban fabric of the Chinatown neighborhood and is the only open space in the Project Corridor on Stockton Street north of Union Square. The park has cultural significance, which is reflected in its namesake, Willie "Woo Woo" Wong, who was a local Chinese-American sports legend.

The park is located at 850 Sacramento Street in Chinatown at the intersection of Waverly and Sacramento Streets, east of a row of buildings along Stockton Street. The 35,724 square foot multi-level park was built in 1927 and includes a clubhouse with a recreation/meeting area with ping pong tables, a kitchen, and an office, as well as basketball, tennis and volleyball courts, a multi-use paved playfield and

Retrieved December 7, 2006 from http://www.unionsquaresf.net. The Union Square Association is a private association of local businesses and merchants who plan and promote events in Union Square.

Examples of recent permitted events at the three parks include a DVD Tour Mobile, a Star Wars promotion, a private conference reception, a Leukemia Society Walk-a-Thon, rallies for the AIDS Foundation, Falun Gong, and A.N.S.W.E.R. anti-war protesters, a San Francisco Women's Nike Marathon Expo, the City of Hope 5K Walk and a Cable Car Bell Ringing Contest.

The MJM Management group is a private company that oversees operation and events for Union Square Park.

children's and tots' play areas (see Figure 10-6). According to a plaque on the wall of Hang Ah Alley (see Figure 10-7), the park's club house was demolished in 1977 and new facilities and the club house were constructed in 1980 under the direction of the Chinatown Better Parks and Recreation Committee (see Figure 10-8). Pagoda Alley is under the jurisdiction of the San Francisco Department of Public Works and serves pedestrian access to the businesses on the alley. Hang Ah Alley is under the jurisdiction of the San Francisco Recreation and Parks Department and provides pedestrian access to Willie "Woo Woo" Wong playground.

#### 2.1.3 WASHINGTON SQUARE

Washington Square park is a 2.26 acre publicly-owned park that was built in 1900. The park is under the Recreation and Park Department's jurisdiction.

Washington Square is located off Columbus Avenue and is bordered by Stockton, Filbert and Union Streets in the North Beach neighborhood of the City. Strolling paths, small gathering areas, grassy open space, public seating, historic sculptures, restrooms and a children's playground are features of the park. Washington Square park is one of San Francisco's three original parks and is located in a place that has served as a village green and civic space since 1850. The park has a number of mature trees that lend to the historic character of the park landscape. The park was designated as a local landmark in 1999, requiring it to undergo specific reviews for any future potential changes to the park. The square was designed by William Eddy (see Figure 10-9).

Across from Washington Square park is the small, triangular Marini Plaza. Marini Plaza was originally part of Washington Square park, but was severed from it in the 1870s after the construction of Columbus Avenue which cut through the southwest corner of Washington Square. The 2,730 square foot Marini Plaza is bounded by Columbus Avenue and Union and Powell Streets. Since 1905 it has served as a visual garden and break from the urban fabric, featuring trees, sculpture and a pond (San Francisco 2005).

Between 2003 and 2004, renovations were made to Washington Square park where root expansion had made certain paths uneven and unstable. The pathways were repaved using pervious concrete, and the southeast corner entrance was reconfigured to protect established Stone Pine trees (San Francisco 2005).

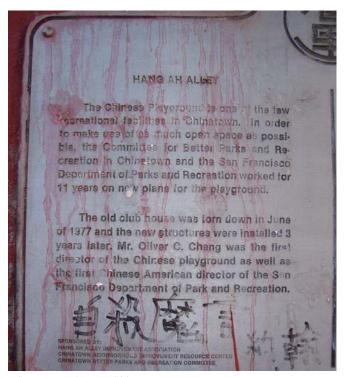
The park is used by local Tai Chi practitioners on mornings, and all-day and evening by local residents for activities including sitting in the sun, playing catch and walking their dogs. The park has a children's play area that includes swings and climbing bars, and a restroom on the east side along Columbus Avenue. There are several mature trees in the park, as well as paved pathways and benches.

FIGURE 10-6
WILLIE "WOO WOO" WONG PLAYGROUND LOOKING NORTH



Source: PB/Wong, 2007

FIGURE 10-7
PLAQUE ON THE WALL OF PAGODA/HANG AH ALLEY



Source: PB/Wong, 2007

FIGURE 10-8
WILLIE "WOO WOO" WONG PLAYGROUND SCHEMATIC PLAN
Chinese Playground



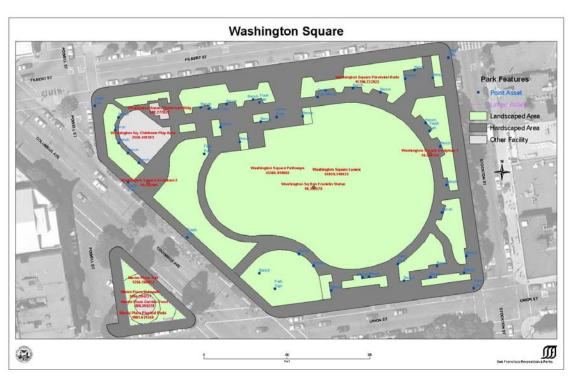


FIGURE 10-9
WASHINGTON SQUARE PARK SCHEMATIC PLAN

Source: San Francisco Recreation and Parks

#### 2.2 HISTORIC RESOURCES

Section 4.4.3 of the SEIS/SEIR describes the historic resources identified in the Area of Potential Effect (APE) for the Central Subway Project and is incorporated by reference into this Section 4(f) Report. The following Table 10-2 summarizes the Historic Districts in the APE by Alternative.

There are eight existing or proposed historic districts of local or national importance and one local conservation district that would be crossed by the Central Subway alternatives (see Table 10-2). A historic district is a group of buildings that share a common history, visual character-defining features or development that meet the criteria for listing on the National Register of Historic Places. Historic districts include a cohesive collection of buildings that represent a particular period or architectural style that serves to characterize a neighborhood. Locally established conservation districts are groupings of buildings based on their architectural quality and contribution to the built urban environment.

There are 376 properties located within the APE, including buildings, structures (e.g., Lotta's Fountain), and linear features (e.g., street lights, Stockton Tunnel). Of the 376 properties, 161 of the properties and

TABLE 10-2
HISTORIC DISTRICTS IN THE APE CROSSED BY ALTERNATIVE ALIGNMENTS

District	Enhanced EIS/EIR Alignment	Fourth/Stockton Alternative 3A	Fourth/Stockton Alternative 3B	Reference
South End Historic District	X			San Francisco Planning Code, Article 10, 1990
Rincon Point/South Beach Industrial District	X			CRHR 1998
South Park Historic District	X			Newly Proposed by Garcia and Associates
Kearny-Market-Mason-Sutter Conservation District	X	X	X	San Francisco <i>Planning</i> <i>Code</i> , Section 1103.1 of Article 11
Lower Nob Hill Apartment Hotel District	X	X	X	NRHP listed 1991
Chinatown Historic District	X	X	X	CRHR, 1998
North Beach Historic District <sup>1</sup>		X	X	Bloomfield 1982
Washington Square Historic District <sup>1</sup>		X	X	Bloomfield 1982
Powell Street Shops Historic District		X	X	Bloomfield 1982
1 Proposed districts; not presently on an	y city, state, or feder	al lists.		

eight historic districts were included in the Study Area previously evaluated by Corbett et al. in 1997 for the Central Subway segment of the Third Street Light Rail Project.

The Central Subway Historic Architectural Evaluation Report (as summarized in this SEIS/SEIR) has updated the findings of the Corbett et al. (1997) study by conducting evaluations on those additional properties included in the 1997 study that have become historic (45 years of age) in the intervening years ("newly historic") and eliminating from further study those previously evaluated properties that were demolished between 1997 and 2006. It was also necessary to reevaluate properties in close proximity to the proposed station locations that were previously assigned a NRHP code of 4S (might become eligible for a separate listing in the National Register when more historical or architectural research is performed on the property) or 4D (might become eligible as contributor to a fully documented district when more historical or architectural research is performed on the district), so an explicit determination could be made about eligibility. As a result, 218 additional properties have been identified and categorized within the APE (see Table 10-3).

TABLE 10-3
HISTORIC ARCHITECTURAL RESOURCES WITHIN THE APE IN ADDITION TO THOSE EVALUATED IN CORBETT ET AL. (1997)

Item No.	NRHP Evaluation	Results
1	Properties previously listed on the NRHP	49
2	Properties previously determined to be ineligible	10
3	Properties not evaluated (less than 45 years of age, moved, altered, or other)	51
4	Properties demolished and replaced after 1997	4
5	"Newly historic" properties determined to be eligible in this study	42
6	"Newly historic" properties determined to be ineligible	62
	Total	218

The remaining 218 properties in the APE of the Central Subway Project are the main focus of the SEIS/SEIR and this Section 4(f) Report. A review of the *Directory of Historic Properties in the Historic Property Data File for San Francisco* (OHP 2006) revealed 59 properties out of the 218 have been evaluated prior to the start of this SEIS/SEIR. Of those, 49 properties were evaluated as eligible for the NRHP; nine properties were evaluated as ineligible for the NRHP; and one property was determined to be eligible for local listing only.

Another 55 properties have been eliminated from consideration because they have been identified as being less than 45 years of age and do not appear to possess exceptional significance to qualify them as eligible for the NRHP/CRHR. These include 42 buildings and nine vacant parcels or parking lots that did not require evaluation and another four properties that have been demolished since the previous study. After eliminating these 114 properties from further review; 104 properties of the 218 properties required further evaluation for historic significance for the SEIS/SEIR. It was determined that 42 of the properties appear eligible for listing on the NRHP and the remaining 62 properties appear to be ineligible. Of particular relevance to this Section 4(f) evaluation are the two historic districts (KMMS and Chinatown Districts) that include the character-defining features of Union Square (in KMMS) and the building at 814-828 Stockton Street and the building at 933-949 Stockton Street (Chinatown) proposed as alternative station locations for the Central Subway Project.

#### 3.0 IMPACTS TO SECTION 4(f) RESOURCES

Section 4(f) parks affected by the Central Subway Project are briefly summarized in Table 10-4.

TABLE 10-4
SECTION 4(f) PARK PROPERTIES

Property	Type	Size	Ownership	Function/Activities	
Union Square	Park/plaza	2.6 acres (112,256 square feet)	City (under Recreation and Parks jurisdiction)	Open space; public space; a primary public forum; seating areas and outdoor exhibits and performances, café with outdoor seating, ticket office (theater and tourist attractions)	
Willie "Woo Woo" Wong Playground and Hang Ah Alley	Park	35,724 square feet	City (under Recreation and Parks jurisdiction)	Public playground in highly urbanized area; clubhouse; basketball, tennis and volleyball courts; playfield; children and tots' areas	
Washington Square	Park	2.26 acres (95,762 square feet)	City (under Recreation and Parks jurisdiction)	Village green and civic plaza; strolling paths; gathering areas; greensward; seating; restrooms; children's playground	
Source: PB/Wong, 2007					

Union Square is the only Section 4(f) resource proposed for actual physical 'take' by the Project for a stairway/escalator and elevator entry to the subway station below Stockton Street and for ventilation shafts. The other two parks (Willie "Woo Woo" Wong and Washington Square) would have potential indirect "constructive use" because of adjacent construction-related activities that would last 5.5 to 6 years. Potential Project impacts to Section 4(f) resources are described in this section.

Of the historic properties evaluated during both phases of work, 36 properties in the previous study and 34 identified during the current study were determined to have some potential for temporary, construction-related indirect impacts from vibration or visual impacts from the presence of construction equipment within the Historic District under either the Enhanced EIR/EIS Alternative 2, Alternative 3A, or Alternative 3B alignments. Mitigation measures have been described to reduce potential vibration effects to less-than-significant or minor adverse effects. Some of these properties are within the listed or proposed historic districts and others are located outside established district boundaries. The station alternatives in Chinatown would have direct impacts to the Chinatown Historic District related to the demolition of the character-defining building at either 814-818 Stockton Street or at 935-949 Stockton Street. The removal of either of these buildings would result in a visual break in an otherwise contiguous

block of historic buildings that would adversely affect the District. (There are 371 contributory buildings in the Chinatown Historic District.)

# 3.1 UNION SQUARE

## 3.1.1 ALTERNATIVE 2 - CONSTRUCTION IMPACTS

Construction for Alternative 2 would be expected to last an estimated 66 months (5.5 years) and work on the Union Square Station would last for about 36 months. (See also, Section 6.0 Central Subway Construction Methods in the SEIS/SEIR.) During that time, access to Union Square plaza and park uses would be maintained. Access to the Union Square parking garage on Geary Street would not be obstructed. Pedestrian access along the west sidewalk on Stockton Street between Geary and Post Street would be closed for the entire duration of the station construction. Pedestrian access along the other three sides of the plaza would not be affected.

Noise, dust, and vibration would temporarily affect the recreational enjoyment of the eastern portion of Union Square until the <u>initial</u> station excavation is decked over and construction activities can occur below the surface. It would take approximately two months for the <u>station to be excavated and excavation to be-decked over</u>.

The decked cut and cover excavation of the subway station at Union Square would require the closure of two lanes (out of four) on Stockton Street for the duration of station construction, approximately 6636 months. Spoils generated from excavation of Union Square Station and the guideway tunnels north of Union Square would be hauled to surface streets for off-site disposal. Overall construction at Union Square for Alternative 2 is 6648 months. No portion of the park would be used as a construction staging area.

#### 3.1.2 ALTERNATIVE 2 – OPERATION IMPACTS

Approximately 1,517 square feet of Union Square (1.35 percent of the total plaza area) would require a long-term encroachment permit from the Department of Recreation and Parks to MTA for the station entrance escalator, elevators and emergency ventilation shafts under Alternative 2 (see Figure 10-10). The station entrance would be located in the center of the stairway to the upper plaza, along the eastern edge of the square, near an outdoor seating area for a café. The café and outdoor seating would remain in operation.

The stairway provides access to the plaza from Stockton Street. Two ventilation shafts would be integrated into the terraced planters on the eastern side of the plaza south of the elevators. The ventilation shafts would be approximately 11 feet high and would use approximately 763 square feet of the plaza

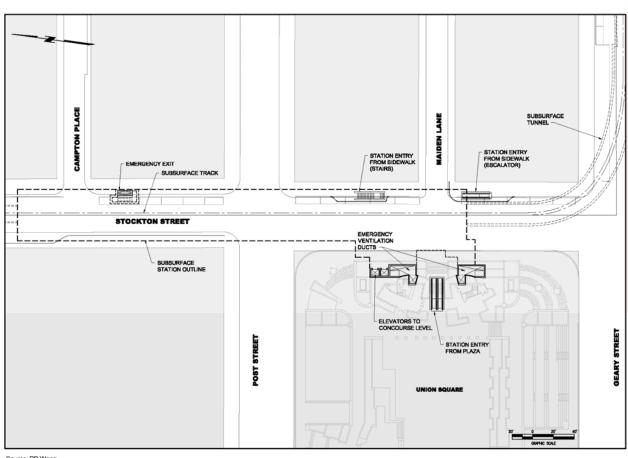


FIGURE 10-10
PLAN DRAWING OF UNION SQUARE STATION FOR PROPOSED ALTERNATIVE 2

Source: PB Wong Not to Scale

terraced edge on the east side of the park. A reduction in both hard-surface and landscaped planters would occur. Elevators would be located to the northeast of the station entrance escalator off Stockton Street. The elevators would replace approximately 303 square feet of the landscaped terrace on the eastern side of the plaza.

The mid-block entrance stairs on the eastern side of the plaza would remain operational and accessible despite the placement of the station entrance escalator and stairs (451 square feet) at that location. The other park entrances would remain accessible as well. The station would displace 29 (of the 985) parking spaces in the Union Square garage below the plaza. MTA manages the Union Square garage on behalf of the Recreation and Parks Department and the revenue the City receives from parking fees is returned to the Recreation and Parks Department and is partially used to repay the revenue bonds for the Union Square renovation Project. Loss of revenue would not be expected to effect the debt service payment on the revenue bond as revenues exceed the debt service obligation. Transit access to Union Square would

be improved with the subway station, and increased foot traffic on the Stockton Street sidewalks on the east side of Union Square would be likely due to the introduction of the new subway station.

Visual impacts are discussed in Section 5.5 of the SEIS/SEIR and it was concluded that the proposed changes to Union Square would not significantly detract from the dominant design features of the park or surrounding landscape or result in adverse visual impacts to the park. Nor would the proposed physical changes to the park substantially change the character-defining features of the KMMS Historic District. Union Square park was substantially changed in 1998 with the renovation of the Plaza. Because of the location and scale of the proposed elevators and ventilation shafts in the plaza terraces on the east side of the park, there would be no shadow impacts from Central Subway structures on Union Square.

Project-related changes to Union Square would not cause an adverse change to the historic integrity of Union Square or to the Kearny-Market-Mason-Sutter Conservation District, particularly since Union Square's significance is derived more from its function as an open space and public square rather than its design or any specific physical attributes (San Francisco 1998). The open space and recreational function would remain in tact and would not be significantly affected by the station entrance or the additional foot traffic induced by its location.

Despite the use of a limited portion (about 1.35 percent) of park property for the Central Subway station facilities, the impacts on the park are considered de minimis under Section 4(f). The San Francisco Parks and Recreation Department will need to concur with this finding.

## 3.1.3 ALTERNATIVE 3 OPTION A - CONSTRUCTION IMPACTS

Temporary construction impacts to Union Square plaza would occur under Alternative 3 Option A the same as those discussed above for Alternative 2, however some differences related to the underground station location and construction methods would further reduce impacts and duration of construction.

Noise, dust, and vibration may temporarily affect the use of the eastern portion of the park until the excavation is decked over and construction activities occur below the surface. It is expected that it would take approximately two months for the excavation to be decked over. During that time, construction impacts would temporarily interfere with the use, enjoyment and recreational function of Union Square.

Access to Union Square under Alternative 3 Option A would be affected in several ways:

• The sidewalk on the western side of Stockton Street along the Square would be closed for the duration of station construction (6654 months).

- Pedestrian access along both sidewalks on Stockton Street between Geary Boulevard and Market Street would require protective cover for about 18 months.
- The cut and cover sections of Union Square/Market Street Station would require two lanes of Stockton Street to be closed to traffic for the duration of construction.
- A 7,600 square foot staging area for the Union Square station would be required on Stockton Street adjacent to Union Square.
- Construction of the North and South Cavern Access Shafts would require the temporary use of at least two lanes of Stockton Street to accommodate a crane and trucks for muck hauling.
- After construction of the shaft, intermittent use of Stockton Street would be needed for removal of the microtunneling machines.

Spoils generated from the excavation of the station would be hauled to the surface through off-street shafts at the Union Square Station before being hauled off site for permanent disposal. Spoils removal, excavation, and ground support for the guideway tunnels and stations would require approximately 20 months. The structural works would require approximately 24 months. The entire duration of construction for this alternative would be 66 months.

# 3.1.4 ALTERNATIVE 3 OPTION A – OPERATION IMPACTS

The Union Square/Market Street Station entrance escalator would be located in the middle of the stairway on the eastern edge of the Union Square plaza along Stockton Street in Alternative 3 Option A (see Figure 10-11), the same as where the station entrance would be located in Alternative 2. However, in Alternative 3 Option A, the elevators to the station's upper concourse would be accessed from the plaza level and would be located directly south of the escalator. Two 11 feet tall ventilation shafts would flank the entrance escalator and, as in Alternative 2, would be integrated into the terraced landscaping on the eastern edge of the plaza. The ventilation shafts would be the same height as the existing structures they would be placed in front of and would not rise above the plaza because of their location on the terrace grade. The same as Alternative 2, Alternative 3 Option A would require approximately 1,525 square feet of plaza property (1.36 percent of the total plaza area) for use under a long-term encroachment permit from the Department of Recreation and Parks. Although there are slight design modifications between the two alternatives, the designs are similar enough that Alternative 3 Option A would have the same operational impacts as Alternative 2.

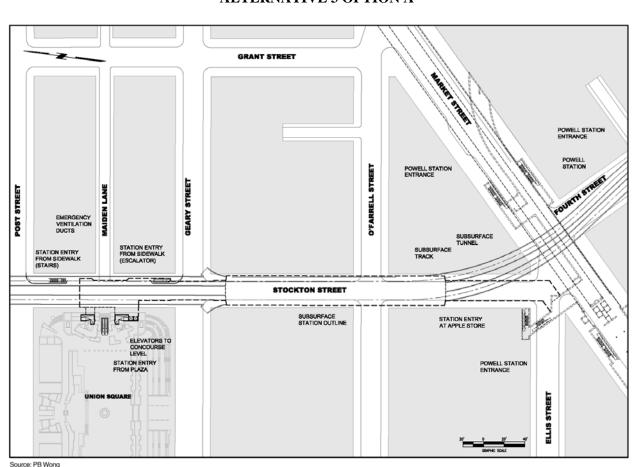


FIGURE 10-11
PLAN DRAWING OF UNION SQUARE STATION FOR PROPOSED ALTERNATIVE 3 OPTION A

Despite the limited use of the park for the Central Subway facilities, the impacts on the park are considered de minimis under Section 4(f). The San Francisco Parks and Recreation Department will need to concur with this finding.

# 3.1.5 ALTERNATIVE 3 OPTION B – CONSTRUCTION IMPACTS

Noise, dust, and vibration would temporarily affect the use and enjoyment of the eastern portion of Union Square until the excavation is decked over and construction activities occur below the surface, which would be expected to occur within six months. The relocation of utilities ahead of station construction would be required on Stockton Street between Post Street and Market Street and would generate noise and dust as well and would last approximately six months.

Access to Union Square would be affected in several ways during construction:

Not to Scale

- The sidewalk on the northern side of Geary Street adjacent to Union Square would be closed for the duration of station construction.
- The relocation of utilities ahead of station construction would be required on Stockton Street between
   Post Street and Market Street and would disrupt traffic near Union Square for 6 months.
- To accommodate traffic flow, curb parking on Stockton Street across from Union Square would be eliminated during utility work.
- Traffic operations would be affected by the cut-and-cover sections of the station, which would require
  two lanes of Stockton Street to be closed to traffic for the installation of shoring and construction of
  the main platform box decking.
- Pedestrian access along both sidewalks of Stockton Street between Geary and Market Street just south of Union Square would require protective cover for the entire 12-month duration of shoring installation.

Spoils generated from the station excavation would be hauled to the surface through off-street shafts at Ellis Street and at Union Square before being hauled off-site for permanent disposal. Excavation and ground support for guideway tunnels and stations would require approximately 18 months. The overall construction duration for the alternative is 5260 months.

# 3.1.6 ALTERNATIVE 3 OPTION B – OPERATION IMPACTS

Approximately 1,690 square feet (1.51 percent of the total plaza area) of the southeast corner of Union Square along Geary Street would be used for the subway station entrance in Alternative 3 Option B and would require a long-term encroachment permit from the Department of Recreation and Parks for physical use of the park (see Figures 9-12 and 9-13). The station entrance would replace a portion of terraced concrete seating (about 1,378 square feet) along the southeastern corner of the park, as well as landscaping. A palm tree planted in the affected plaza corner would be moved several feet to the south to allow room for the station entrance.

All entrances to the plaza would remain operational. Thirty-four parking spaces (of a total 985 spaces) in the garage below would be removed for station facilities. As previously noted, this would not be expected to impact the debt service repayment on the revenue bond for the Union Square renovation Project. Public access to the plaza itself and to the proposed Retail Historic Shopping District would be enhanced for public transit users because of the subway station location. Overall, the reduction in parking spaces would not be a significant impact on Union Square accessibility.

FIGURE 10-12
UNION SQUARE LOOKING EAST, POTENTIAL SITE OF FUTURE STATION



Source: PB/Wong, 2007

Union Square could experience increased foot traffic from subway users needing to cross the plaza to gain access from the north or northwest sides of Union Square or to exit onto streets on those sides of the plaza. There would not be as much increased foot traffic for Alternative 3B as under Alternatives 2 or 3A, because subway riders using the station entrance would not be required to enter the plaza to access the station.

The landscaping and design of the plaza would be altered by the possible introduction of a protective canopy and stair/escalator on the southeast corner of the park but this would not detract from the dominant visual features and landscape character of the plaza and would not result in adverse visual impacts. The canopy design would blend with the design features of the existing café and ticket booth. No new shadows would be created by the new station entrance.

An elevator to the platform level would be located to the northeast of the station entrance off Stockton Street. The elevator would replace approximately 303 square feet of the landscaped terrace on the eastern edge of the plaza. Vent shafts for this alternative would be located in the Ellis/O'Farrell garage rather than the eastern edge of Union Square, further minimizing use of the park.

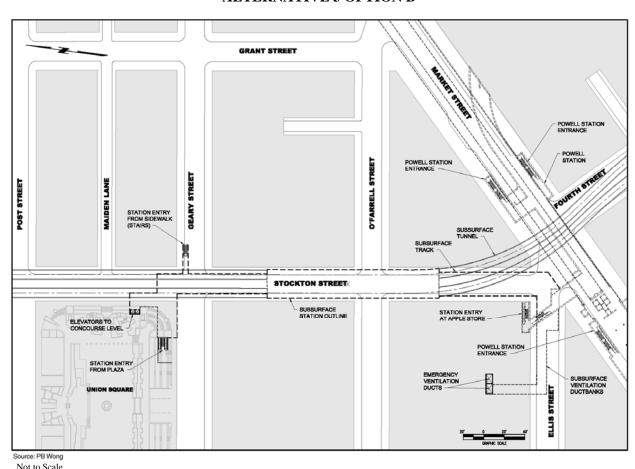


FIGURE 10-13
PLAN DRAWING OF UNION SQUARE STATION FOR PROPOSED ALTERNATIVE 3 OPTION B

Changes to Union Square would not cause a substantial adverse change to the character-defining features of the Kearny-Market-Mason-Sutter Conservation District, particularly since Union Square's significance is derived from its function as an open space and public plaza rather than its design. The recreational function of Union Square would not be substantially impacted and the park's appearance and activities would not be negatively affected. Despite the use of the park for station entry, the impacts are considered de minimis under Section 4(f). The San Francisco Parks and Recreation Department will need to has concurred with this finding (see Appendix J).

# 3.2 WILLY "WOO WOO" WONG PLAYGROUND

## 3.2.1 ALTERNATIVE 2 – CONSTRUCTION IMPACTS

The Chinatown Station would be mined using Sequential Excavation Method (SEM) methods and all station work would be installed from the surface through the off-street shaft on the parcel adjacent to

Hang Ah Alley and Willie "Woo Woo" Wong Playground. Spoils from the station, crossover cavern and tail track tunnel excavation would be removed from the Chinatown Station shaft on Stockton Street for approximately 10 months. Excavation, ground support, and structural work would require approximately 6636 months.

No portion of Hang Ah Alley or Willie "Woo Woo" Wong Playground would be used for construction staging, and all staging would be located on the private parcel that is being acquired for the station entrance. The north elevation wall of the demolished building would be left in tact or a sound wall would be constructed to minimize noise and dust effects on the adjacent alley and playground. Construction activity would not alter or hinder access to the park from Pagoda and Hang Ah Alleys or from Sacramento Street. These construction-related impacts would be temporary, lasting approximately 36 months, and would not significantly impact the recreational function or enjoyment of the alley or park. No constructive use of park property would result from the temporary construction activities.

#### 3.2.2 ALTERNATIVE 2 – OPERATION IMPACTS

There would be no direct use of the Willy "Woo Woo" Wong Playground under Alternative 2 because the subway station entrance would not physically encroach on the playground or on Hang Ah or Pagoda Alleys (see Figure 10-14).

An optional station entry is proposed to open onto Hang Ah Alley. Access to the park from Hang Ah or Pagoda Alleys or from Sacramento Street would not be affected by the Project. Additional foot traffic around the park could result from the location of a subway entrance adjacent to the alleyway and park.

The existing building would be replaced by a new building that would be similar in height to the existing building. The new Central Subway station would be designed to be less than 40 feet tall to meet Prop K requirements and to avoid or minimize shadows cast on the park. The ventilation shafts would rise 10 feet above the station roofline and would be placed on the roof to minimize shadows to the playground. Both the building and the ventilation shafts would cast some shadows on the playground tennis courts, however, this would be minor in comparison to the adjacent four-story buildings that already cast shadows on the park.<sup>5</sup>

The vent shaft shadows would not substantially affect the use and enjoyment of the park (see Figure 10-15). Existing shadows would increase by 3 percent in March, 1 percent in June, 4 percent in September,

-

<sup>&</sup>lt;sup>5</sup> The Muni facility would require only one story. However, for the purpose of this analysis it is assumed that a 40-foot high building would be constructed on the site. The maximum allowable height for this property is 65-feet, but Muni would restrict the building height on the site to 40 feet to avoid casting shadows on the park.

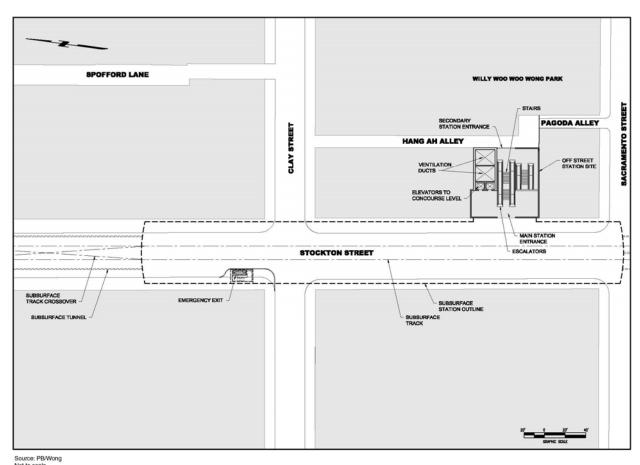


FIGURE 10-14
PLAN DRAWING OF CHINATOWN STATION FOR PROPOSED ALTERNATIVE 2

and 3 percent in December. The park's recreational uses would not be substantially affected. These impacts would not constitute a "constructive use" of the park for Section 4(f) and would meet the definition of "de minimis".

#### 3.2.3 ALTERNATIVE 3 OPTION A – CONSTRUCTION IMPACTS

The proposed station entrance building footprint would be the same as under Alternative 2, but construction impacts under Alternative 3 Option A would be different because of different construction methods.

The Chinatown Station would be a SEM-mined excavation similar to the method used in Alternative 2. All construction activities for the alternative would be conducted from the off-street shaft. The off-street portion of the station access/head house shaft would be partially decked over and used as a staging area. A crane would be required for station and shaft excavation and construction. Temporary (one to two

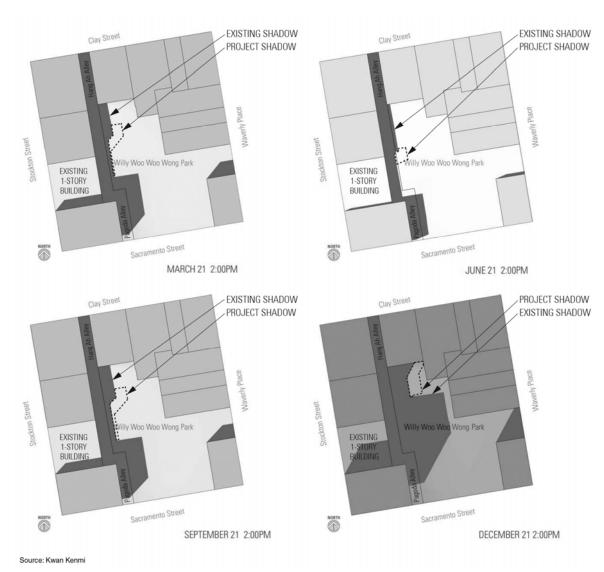


FIGURE 10-15: SHADOW ANALYSIS - WILLIE "WOO WOO" WONG PLAYGROUND

weeks) use of a higher capacity crane would be required to hoist the TBMs if they are retrieved through the Chinatown access shaft. Spoils generated from the station would be hauled to the surface through offstreet shafts at each of the station locations for approximately 6 months and would be hauled off site for permanent disposal. Curb parking on Stockton Street would be used to accommodate trucks. Construction of the Chinatown Station and tail track tunnel would require approximately 6636 months. The structural work would require approximately 24 months.

The <u>north east</u> elevation wall of the demolished building would be left in tact or a temporary noise barrier would be constructed during the subway station construction to minimize noise and dust effects on the

adjacent alleyway and playground. Construction activity would not alter or hinder access to the park. Construction impacts would be temporary and would not significantly impact the recreational function of the park.

#### 3.2.4 ALTERNATIVE 3 OPTION A - OPERATIONAL IMPACTS

The operational impacts of this alternative would be the same as for Alternative 2 despite the slightly different configuration of the escalators, ventilation and elevator shafts under the two alternatives. As designed, a secondary station entrance would open to Hang Ah Alley, but would not encroach on the playground property. The same as Alternative 2 above, the new Central subway station would be designed to be less than 40 feet tall and the ventilation shafts would rise 10 feet above the development roofline. Both the building and the ventilation shafts would cause some minor shadows to fall on the playground tennis courts during some times of the year. As shadows already currently fall on the tennis courts from taller buildings along the eastern side of Stockton Street, the shadows from the vent shafts would not substantially impair the use and enjoyment of the park or alley way. Additional foot traffic on sidewalks and the alley way near the park could result from the optional location of a secondary subway entrance adjacent to the alley. The recreational function of the park would not be disrupted, and the activities and appearance of the park would not be affected. These impacts would not constitute a 'constructive use' of the park for Section 4(f) and would meet the definition of "de minimis."

## 3.2.5 ALTERNATIVE 3 OPTION B – CONSTRUCTION AND OPERATION IMPACTS

The Alternative 3 Option B station entrance would be on the west side of Stockton Street at Washington Street, and would not require the use of the parcel adjacent to the Willie "Woo Woo" Wong Playground and Hang Ah Alley; therefore, no operational or construction impacts to the Park or alley (Hang Ah Alley) would occur under this alternative.

## 3.3 WASHINGTON SQUARE PARK

## 3.3.1 ALTERNATIVE 2 - CONSTRUCTION AND OPERATION IMPACTS

Alternative 2 does not include the North Beach Construction Variant for TBM retrieval and would not have any impacts on Washington Square park.

## 3.3.2 ALTERNATIVES 3 OPTION A AND 3 OPTION B – CONSTRUCTION IMPACTS

The proposed construction of the TBM retrieval shaft, which would occur in the middle lanes of Columbus Avenue, is expected to last six months. During construction of the shaft, traffic operations would be temporarily altered and increased traffic congestion on Columbus Avenue would occur. The

<sup>6</sup> See above footnote.

construction would affect vehicle and transit access to the park from the southwestern side of Washington Square, but the park would be accessible via the other three sides of the Park. A construction method involving vertically-oriented shoring relative to the curb line would allow sidewalks adjacent to the park to remain passable during construction, and pedestrian access would remain possible during construction of the shaft. The shoring would be inclined to avoid potential impacts to tree roots along the Columbus Avenue side of the Park. The shaft would be decked over permanently after the TBM extraction. The duration of the TBM extraction would be approximately five days for each of the two TBMs.

Spoils generated from the excavation of the TBM retrieval shaft would be hauled to the surface at the shaft location for approximately 6 months before being hauled off site for permanent disposal. The TBM retrieval shaft would not be used for tunnel construction or tunnel spoils removal, but the shaft could be used periodically for night time delivery of materials to the tunnels. If the shaft were to be used for material delivery, materials could be delivered on an irregular basis over a two to three year period for several days at a time. Between deliveries the shaft would be decked over for use as a roadway. Materials delivery could include track and systems equipment. Construction deliveries would require cordoning off an area at the shaft about 40 feet by 100 feet and would cause traffic disruptions (see Figure 10-16).

Temporary increases in dust, vibration and noise levels could occur during construction of the shaft and during excavation spoils removal and materials delivery. During these times use and enjoyment of the west side of the Park would be temporarily impacted, but because of their temporary nature would be considered "de minimis".

#### 3.3.3 ALTERNATIVES 3 OPTION A AND OPTION B – OPERATION IMPACTS

The tunnel under Columbus Avenue would not be used for the Central Subway during operation of the Project. Neither the appearance nor the activities and recreational uses of the Park would be affected during operation of the Central Subway.

#### 3.4 HISTORIC RESOURCES

Demolition of one of the two properties in Chinatown for a station entry and vent shaft (814-828 Stockton Street or 933-949 Stockton Street) would adversely affect the character-defining features of the two-block area of the Chinatown Historic District. (There are a total of 371 contributing buildings within the Chinatown Historic District.) Where known historic resources or resources appearing to be eligible for the National Register of Historic Places are affected, SHPO concurrence is required has concurred.

A summary of impacts on 4(f) resources by alternative is shown in Table 10-5.




FIGURE 10-16
WASHINGTON SQUARE LOOKING NORTHEAST ACROSS COLUMBUS AVENUE

Source: PB/Wong, 2007

# 4.0 AVOIDANCE ALTERNATIVES

Section 4(f) requires that an alternatives analysis be developed if a Project proposes to use a Section 4(f) resource. The alternatives analysis must show that the alternatives considered to avoid the use of 4(f) resources are not feasible and prudent and would result in unique problems or unusual factors such as costs or community disruption of an extraordinary magnitude. To determine that there is no feasible and prudent alternative to the use of a Section 4(f) property, an evaluation has been undertaken that addresses location alternatives and design shifts that would avoid the use of the Section 4(f) resource. Supporting information demonstrates that such alternatives would result in unique problems or unusual factors.

The discussion of avoidance alternatives focuses on Union Square, a parkland resource that would constitute a physical take for the Project and Chinatown where removal of an existing building to develop a station would potentially adversely affect the character-defining features of the Chinatown Historic District.—Concurrence from the SHPO of "de minimis" effects has been requested.

While temporary construction-related impacts to Willie "Woo Woo" Wong playground and Washington Square park are discussed, a physical take of either park for the purpose of the Project would not occur

TABLE 10-5
SUMMARY OF IMPACTS BY BUILD ALTERNATIVE

Potential Resource	Potential Impact	Alternative 2 Enhanced FEIS/FEIR	Alternative 3 Option A	Alternative 3 Option B
Union Square (112,256 square feet)	Between 1,517-1,690 square feet used for station entrance. Temporary dust, vibration and noise impacts associated with construction; access restricted on east side only; recreational function temporarily diminished.	(de minimis) % "take" 1.35%	(de minimis) % "take" 1.36%	(de minimis) % "take" 1.51%
Willie "Woo Woo" Wong Playground and Hang Ah Alley	Shadows falling on tennis courts during certain hours of the day. Temporary dust, vibration and noise impacts associated with construction; use and enjoyment the of park temporarily diminished.	Less-than- significant (de minimis)  Minimized with wall between station and Park during construction	Less-than- significant (de minimis)  Minimized with wall between station and Park during construction	None
Washington Square	Temporary dust, vibration and noise impacts associated with construction.	None	Less-than- significant (de minimis)	Less-than- significant (de minimis)
Chinatown Historic District	Demolition of building for station at 814-828 Stockton Street or 933-949 Stockton Street.	Potentially Adverse	Potentially Adverse	Potentially Adverse
Source: PB/Wong,	, 2006			

and measures to minimize construction impacts have been included in the Project. Therefore, avoidance alternatives for those properties are not described. If impacts to a resource have been determined "de minimis," the Section 4(f) evaluation process is considered complete for that resource once concurrence is obtained from officials with jurisdiction over the Park, recreation area, and from the SHPO [concurrence is needed]. The evaluation of avoidance alternatives would not be necessary for the Central Subway Project, if the impacts were determined "de minimis."

The following avoidance alternatives include those that avoid a physical take of the Union Square Section 4(f) resource with a new alignment location or through design modifications. These avoidance alternatives would be deleted from this section of the Final SEIS/SEIR if concurrence for "de minimis" impacts occurs between Draft and Final SEIS/SEIR. The Recreation and Parks Commission concurred with the de minimis finding on February 21, 2008 (see Appendix J), therefore the following avoidance alternatives are not applicable.

## 4.1 EVALUATION OF AVOIDANCE ALTERNATIVES

#### 4.1.1 LOCATION ALTERNATIVES

#### 1998 Final FEIS/FEIR Preferred Alternative

In the 1998 Final FEIS/FEIR preferred alternative, the Union Square station entrances were located on the sidewalks on Stockton Street adjacent to Union Square rather than on any portion of the Park itself. The design was determined not prudent because it would not provide adequate space for pedestrians and did not include ventilation structures that would meet the Fire code. The preferred alternative was also reviewed with the Union Square Association and the Union Square Merchants Association, and at public meetings. A workshop held in October 2003 with Muni staff and Central Subway Project team members, Parking and Traffic Department and San Francisco Planning Department evaluated the preferred alternative. Results from the workshop were published in the March 2004 Working Paper: Station Location and Access Recommendations – Union Square Station. In addition to the sidewalk, pedestrian and ventilation issues identified, the report also concluded that the entrance escalators that faced away from Union Square would negatively affect way-finding for transit users.

#### **Union Square Station Entries North of the Park on Stockton**

Another station entrance alternative considered at the October 2003 workshop was locating the station entrance on Stockton Street north of Union Square near the entrance to the Hyatt Hotel. The alternative was rejected as not practicable or feasible and the report concluded that the alternative would be too costly because of the right-of-way that would have to be purchased from the hotel for the entrance location.

## Alternative 1 - No Project/TSM Alternative

Although the No Build alternative would avoid Section 4(f) resources, the No Project/TSM Alternative does not meet the Project purpose and need and cannot be considered an avoidance alternative for Section 4(f) purposes because it is not feasible and prudent. The alternative would not significantly improve transit service to, from, or within the Corridor; nor would it enhance mobility in the Central Subway Corridor. The alternative would not bring transit service to the level and quality of service available in other sections of the City, nor would it support economic revitalization and development initiatives in the corridor. The No Project/TSM alternative would not maximize transit ridership or reduce the number of auto trips in the corridor and would therefore not support Muni's Transit-first Land Use Goal.

#### **Eliminate the Union Square Station**

Elimination of the Union Square Station would avoid impacts to Union Square but would not meet the transit accessibility goals for the retail district of the City or the future transit connection goals of the adopted *Four Corridors Plan*.

#### 4.1.2 DESIGN ALTERNATIVES

#### **Alternative 3 Option B**

MTA staff met with Recreation and Parks Department staff and representatives of the Union Square Merchants Association to discuss designs for a station access in Union Square and consensus was reached on the two design options for the escalator, vents shafts and elevator location to minimize impacts to the Park while providing improved transit access.

As discussed previously in the report, the station location and design of Alternative 3 Option B would not be as disruptive on the recreational uses of Union Square as would the station location proposed under Alternatives 2 and 3 Option A. Alternative 3B would locate the two vent shafts in the Ellis/O'Farrell garage rather than on the eastern edge of Union Square, thus minimizing the extent of the use of the Park to only one station entry escalator/stair located on the Geary Street corner and elevators on the Stockton Street sidewalk. Further suggestions for the Union Square Station design by the Recreation and Parks staff included: reducing or eliminating the protective canopy over the escalator; reducing the size of the Muni sign; and, reducing the scale of the retaining wall leading to the top of Union Square for Alternative 3B. Because it was determined that Alternative 3 Option B would have the least impacts ("de minimis") on Union Square, Alternative 3 Option B would be a prudent and feasible design alternative for the use of the Park. Design alternatives would— are not be required if— because impacts are determined to be "de minimis."

# Elevator Access to Station and Ventilation Shafts Routed to Sutter/Stockton Garage

The October 2003 Workshop members looked at an alternative that would use elevators for access to the station rather than escalators because they would be less expensive and require less space. The elevators would require a 115-foot long vertical cut-and-cover box compared to 213 feet required for the escalators. Glass elevators were considered because they could provide visibility and ease safety concerns. Ventilation would be provided at the city-owned Sutter/Stockton parking garage. Although the combination of the design variations would eliminate the use of Union Square, the additional tunneling that would be required to construct the ventilation shafts and connect them to the Sutter/Stockton parking garage was found to be prohibitively expensive, and the elevators are viewed as problematic because they

could not provide adequate or efficient access for the volume of transit users to the station. The design alternative would not be feasible or prudent.

# 5.0 MEASURES TO MINIMIZE HARM TO SECTION 4(f) RESOURCES

The Secretary of Transportation may approve a Project that involves the use of Section 4(f) resources only if there is no feasible or prudent alternative to using those resources and if the Project includes all possible planning to minimize harm to the park or historic site resulting from use. This section describes potential measures that could be used to minimize harm to the affected resource. Measures to minimize harm to Section 4(f) resources will be <u>finalized-included</u> in the Final SEIS/SEIR and will be included in the Mitigation and Monitoring Plan and in construction specifications and plans for the project.

Although it was found that impacts would not substantially diminish the recreational uses or activities of the parks, measures to minimize indirect impacts to Willie "Woo Woo" Wong Playground and Washington Square Park are also discussed in this section.

## 5.1 UNION SQUARE

Before either Alternative 2 or Alternative 3 Option A or Option B is selected as the preferred alternative, and before issuance of the Final SEIS/SEIR and Record of Decision, Conditions of approval will need to:

a) Support a finding that use can be minimized by planning to reduce potential harm, including: minimizing the footprint of the entrance and all ventilation shafts and elevators to the greatest extent possible to minimize the physical take of Union Square; ensuring the subway entrance is located where disruptions to the Park are minimized to the greatest extent possible, as agreed on by Recreation and Park Department Commission or Department Director; ensuring station design is visually integrated with existing Park design features; minimize light and glare with direction shading of security lights; minimize noise, dust and vibration impacts to users of the park (particularly patrons of the outdoor café during construction); relocate and enhance outdoor seating or design an alternative location for café seating area effected by construction activity; and ensuring that subway access points in the plaza are regularly maintained around the station entry by MTA to keep them free of litter and graffiti in perpetuity.

Measures to minimize harm associated with construction impacts would include: using temporary construction barriers along sidewalks to control noise and dust; controlling dust and particulate matter by spraying water or the use dust palliatives in construction areas and covering dump truck loads with canvas or tarps; ensuring access to the park is maintained during construction; ensuring no part of the Park is used as a staging area for construction purposes ensuring Park access is maintained and proper signage is posted to alert park users about construction and any necessary re-routing.

Table 10-6 summarizes the evaluation of avoidance alternatives.

## 5.2 WILLIE "WOO WOO" WONG PLAYGROUND

Measures to minimize harm to the playground and Hang Ah Alley under Alternatives 2 and 3 Option A could include ensuring that activities in the Park are not disrupted by its proximity to the subway station entrance, including making it difficult to use the Park as a shortcut to the station entrance. Shadow impacts would be minimized by maintaining a building height less than 40 feet, and locating the vent shaft to the west of the playground. Shadow impacts caused by the ventilation structures could be minimized through their design, location and orientation.

Measures to minimize harm to Willie "Woo Woo" Wong Playground and Hang Ah Alley during construction for both alternatives could include controlling dust, noise and vibration during construction with temporary construction walls and muffling construction equipment. Excessive idling of non-electric construction equipment could be avoided to minimize temporary increases in pollutant emissions. Construction crews could spray water or use dust palliatives in construction areas to control dust and particulate matter (PM 10 and PM 2.5). Air quality impacts could also be minimized by covering dump truck loads with canvas or tarps and washing truck tires. Air quality would be monitored in the playground during construction to make sure that established air quality standards are maintained. Construction would be halted if violations of air quality standards are exceeded. Monitoring reports would be provided quarterly to the City. Access to the Park would be maintained during construction.

Impacts from operation would be minimized by MTA providing trash and litter pickup in the Hang Ah Alley and providing regular security checks to monitor unauthorized use of the alley. Elimination of the second station entry on the alley side could be considered, if necessary.

#### 5.3 WASHINGTON SQUARE PARK

For Alternatives 3 Option A and Option B, measures to minimize harm to Washington Square park could include controlling noise and vibration during construction with temporary construction walls and muffling construction equipment. Pollutant emissions from work trucks would be reduced with the use of electric equipment when possible. Excessive idling of non-electric construction equipment could be avoided to minimize temporary increases in pollutant emissions. Construction crews could spray water or use dust palliatives in construction areas to control dust and particulate matter. Air quality impacts could also be minimized by covering dump truck loads with canvas or tarps and washing truck tires. Access to the park would be maintained during construction. Tree root damage could be avoided through a technique using vertically-orienting shoring relative to the curb line. A certified arborist would be present during excavation to ensure that no tree roots for historic trees in Washington Square park are impacted.

TABLE 10-6
EVALUATION OF AVOIDANCE ALTERNATIVES

Current Name (Historic Name) Union Square  Construction Impacts	Historic Designation California State Landmark No. 623	Potential Effects Used for station entrance and vent shafts in garage	Potential Feasible and Prudent Alternatives Eliminate the vent shaft at this location and locate in Ellis/O'Farrell garage Alternative 3B entry on Geary Street.	Planning to Minimize Effects  Design to minimize scale of entry and retaining walls and use of Plaza area.  Maximize visual compatibility with park features.
Union Square	California State Landmark No. 623	Air quality, vibration and noise impacts associated with construction. Access restricted temporarily. Recreational function on east side temporarily diminished.	Use south end of station at Market Street for excavation of spoils.	Off-haul during non-peak hours and screen construction site from public use area
Willie "Woo Woo" Wong Playground	N/A	Air quality, vibration and noise impacts associated with construction. Diminished use and enjoyment of Hang Ah Alley.	Alternative 3B station location at Washington Street and Stockton Street	Screen construction area from park; minimize idling of equipment
Washington Square	Local landmark	Air quality, vibration and noise impacts associated with construction. Access limited temporarily on the Columbus Avenue side of Park.	Consider relocation of Relocate excavation shaft to the North or South of park along Columbus Avenue	Minimize noise and dust impacts with buffer walls; off-haul during non-peak hours
Chinatown Historic District  Source: PB/Wong, 2006	Historic District	Demolition of existing character-defining feature.	Retain as much as possible of existing building exterior for station.	Incorporate character-defining architectural features into station design. Fully document historic information on buildings and display in station.

The arborist would have the authority to stop construction if roots are observed. The shoring would be inclined at an angle to minimize potential impacts to tree roots near the park. Locating the shaft in a slightly different location on Columbus Avenue than the existing location would be possible if the area was found to be less harmful to tree and root systems.

#### 5.4 HISTORIC RESOURCES

Station design for Alternatives 2, 3A, and 3B in Chinatown will require design review and input by an architectural historian to include character-defining features compatible with adjacent buildings or using a portion of the existing building façade for the station to minimize contrasts with existing building materials, design features, and historic character of the Chinatown Historic District. Because there are 371 contributing buildings in the Chinatown Historic District and Grant Street, not Stockton Street, is the primary street that defines Chinatown's historic character, removal of one building for the Chinatown station may be considered de minimis for Section 4(f) because neither of these buildings on Stockton Street are significant historic resources. Concurrence with this finding by the SHPO and City Historic Preservation Officer has been requested.

# 6.0 COORDINATION AND DETERMINATION

Potential impacts on publicly owned parks and historic sites were identified based on Project design plans, field visits and findings from the Section 106 process detailed further in Section 5.4. Properties identified as potential Section 4(f) resources were analyzed to determine whether they were indeed Section 4(f) resources and whether Project impacts would meet the criteria of a use according to Section 4(f) regulations. Impacts to Park properties as a result of the Project were discussed in meetings and correspondence with the San Francisco Recreation and Parks Department, which has jurisdiction over Union Square, Willie "Woo Woo" Wong Playground and Hang Ah Alley, and Washington Square park and with Gordon Lau School officials regarding the Gordon Lau School playground on Washington Street. The discussions included use of the parks, the significance of the parks and potential impacts to the parks.

Impacts to historic resources were evaluated as part of the Section 106 process. Findings from the Section 106 consolidation process with the SHPO are summarized for the historic resources. Detailed measures to minimize harm to historic resources will be developed during are part of the Final Section 106 Memorandum of Agreement (Appendix C) and SEIS/SEIR phase.

As described in *Chapter 3.0 Impacts to Section 4(f) Resources*, Union Square is the only park property that would have a physical take for the Project. For a de minimis finding, the officials with jurisdiction

over a park or recreation area must also provide written concurrence that the Project will not adversely affect the activities, features and attributes that qualify the property for protection under Section 4(f).

On July 12, 2007, MTA submitted to the San Francisco Recreation and Parks Department a letter requesting concurrence for the de minimis finding for impacts to the Union Square Section 4(f) resource. A copy of this correspondence is included at the end of this section. A "de minimis" resolution was passed by the Recreation and Parks Commission for Alternative 3B on February 21, 2008 (see Appendix J).

FTA's rule establishing procedures for determining that the use of a Section 4(f) property has a deminimis impact on the property is found at 23 CFR Parts 771 and 774. In accordance with the provisions of 23 CFR Part 774.7(b), FTA has determined there is sufficient supporting documentation to demonstrate that the impacts to Section 4(f) property, after avoidance, minimization, mitigation, or enhancement measures are taken into account, are de minimis as defined in Part 774.17 and the coordination required in Part 774.5(b) has been completed.

# 7.0 REFERENCES

Aviles, Marcello. 2006. Personal communication of December 8, 2006. Employee of MJM Group, San Francisco, California.

Central Subway Project Team, et. al. Working Paper: Station Access Recommendations – Union Square Station. March, 2004. San Francisco, California.

Fagan, Kevin (Friday, July 26, 2002). *A Square is Born*. Retrieved September 22, 2006, from http://www.sfgate.com/cgi-bin/article.cgi?file=/c/a/2002/07/26/BA82511.DTL.

Hupman, Jan and David Chavez. Archaeological Resources Investigations for the Third Street Light Rail Project – San Francisco, California. Prepared for ICF Kaiser Engineers, Inc. October 1997.

LaForte, Daniel, 2006. Personal communication of November 6, 2006. Park Planner, San Francisco Recreation and Parks Department, San Francisco, California.

Lee, Sandy. Personal communication of January 12, 2007. Principal Recreation Supervisor, San Francisco Recreation and Parks Permits and Reservations, San Francisco, California.

Nelson, Doug, 2006. Personal communication of December 7, 2006. Designer, Royston Hanamoto Alley and Abey, San Francisco, California.

San Francisco Planning Department. *Negative Declaration: Union Square Park Project (File No. 98.257E)*. San Francisco, California, 1998.

San Francisco Beautiful, Landmarks Preservation Advisory Board Nomination Form, April 1995. San Francisco Planning Department.

San Francisco Planning Department. *City and County of San Francisco Municipal Code Planning Code*. Codified through Ordinance 289-06, File No. 061261, Approved December 12, 2006. (Supplement No. 3, Update 2). Retrieved October 2006 from http://www.sfgov.org/site/planning\_index.asp.

San Francisco Recreation and Park Department. *Project Status Report: Union Square as of November 30, 2003.* Retrieved October, 2006 from

http://www.sfgov.org/site/uploadedfiles/recpark/Capital\_Improvement\_Division\_New/capital\_plan\_pages /districts/UnionSquare.pdf.

San Francisco Recreation and Park Department. *Project Status Report: Washington Square and Marini Park as of November 30, 2005.* Retrieved October, 2006 from

 $http://www.sfgov.org/site/uploadedfiles/recpark/Capital\_Improvement\_Division\_New/capital\_plan\_pages/districts/WashingtonSquare.pdf.$ 

Union Square Association. *Union Square*. Retrieved December 7, 2006, from http://www.unionsquaresf.net.

Wong, Samson. (2006). *Playground Renamed after 'Woo Woo'*. Retrieved November 17, 2006, from http://news.asianweek.com/news/.

# 11.0 COORDINATION AND CONSULTATION

#### 11.1 NOTICE OF PREPARATION

A combined Notice of Preparation (NOP) and Notice of Scoping Meeting was mailed in June 2005. In September 2006, a revised Notice of Preparation was mailed. A revised NOP was sent out because a number of property owners did not receive the June 2005 notice and the Project description had changed. To ensure that the NOP was received by the appropriate recipients, the notice was mailed to the following:

- All residents within the 300-foot boundary of the proposed Project alignment, including the North Beach construction variant;
- All property owners within the 300-foot alignment, including the North Beach construction variant as listed with the San Francisco Assessor's Office;
- The citywide Central Subway mailing list; and
- The San Francisco Department of Planning's Standard Environmental Impact Report mailing list.

A Public Scoping meeting was held in June 2005 and public meetings were held again in October 2006 to inform the public of the Project changes and learn about issues of concern. Tables 11-1 and 11-2 summarize comments received the 2005 during public scoping and in response to the 2006 second NOP.

TABLE 11-1
SUMMARY OF PUBLIC COMMENTS RECEIVED DURING THE 2005 SCOPING PROCESS

Public Comment	Action		
Construction will cause negative impacts to buildings in	Parking, noise, vibration, air quality, and utility access will be		
the vicinity of the portal between Townsend and Brannan.	addressed in the SEIS/SEIR.		
Need extra entries near the Union Square/Market Street	Patronage forecasts show that proposed access facilities are adequate		
Station.	to meet 2030 demand and code requirements.		
Add pedestrian tunnel between the Powell Street Station	Opening a pedestrian connection between Powell Street Station and		
and Mission Street, as well as between Union Square and	Mission Street will be addressed, but direct connection from Union		
Mission Street.	Square to Mission Street is not feasible.		
Move the portal to under the I-80 freeway. Add a station	Both suggestions will be evaluated in the Fourth/Stockton Alignment		
between Brannan and Bryant Streets.	Option B (Modified LPA).		
Construction staging area under the freeway is	The SEIS/SEIR will look at construction impacts in the vicinity of		
problematic because it adds impacts to Stillman Street for	the proposed staging area under the freeway.		
businesses currently suffering from the Caltrans I-80			
Freeway seismic upgrade construction project.			
Extend the subway to North Beach.	Service beyond the Chinatown Station in the vicinity of Washington		
	Street will be considered as part of a future project, not part of the		
	current Central Subway Project. The SEIS/SEIR will evaluate a		
	tunnel extension from the Chinatown terminus to the vicinity of		
	Washington Square on Columbus Avenue to facilitate construction.		

# **TABLE 11-1 (CONT.)**

# SUMMARY OF PUBLIC COMMENTS RECEIVED DURING THE 2005 SCOPING PROCESS

Public Comment	Action
Delete further evaluation of Moscone Station on Fourth	Various Moscone Station location options were evaluated during
Street between Harrison and Folsom Streets because it	preparation of the SEIS/SEIR. The document analyzes the Moscone
would not be convenient to Yerba Buena businesses or	location on Fourth Street between Folsom and Howard Street
Moscone Convention Center. Move Moscone Station to a	(Alternative 3).
new location on Fourth Street between Mission and	
Howard Streets.	
Add an entrance to the Moscone Station at the northwest	Moscone entries at Fourth and Howard Streets will be further
corner of Fourth and Howard Streets.	evaluated
Change name of Moscone Station to Yerba Buena.	The name change will be considered by Muni.
Connect Powell and Montgomery BART/Muni Metro	This change is not feasible or within the Project budget.
Stations with a pedestrian passageway	
Time construction to limit impact on businesses.	The construction effort will respect the holiday moratorium and permit restrictions.
Maintain sub-basement storage that many property	Sub-basement storage areas will be identified and maintained to the
owners have along Stockton Street.	extent possible.
Ensure the feasibility of a future Geary Subway	A Geary Subway connection will not be precluded by the Central
connection to the Central Subway.	Subway.
Concern about property owners receipt of the Notification	Muni has ensured that property owners along the EIS/EIR and
of Preparation (NOP) of the SEIS/SEIR and the Scoping	Fourth Street alignments received an NOP.
Meeting.	
Concern about lack of access to 601 Fourth Street garage	Local access issues at proposed portal locations will be addressed in
next to the portal between Townsend and Brannan Street.	the SEIS/SEIR.
Concern about removal of a loading zone in front of the	Local access issues at proposed portal locations will be addressed in
601 Fourth Street building next to the portal between	the SEIS/SEIR. This evaluation will include ADA impacts.
Townsend and Brannan Street. Where will disabled	
residents/visitors access the building?	
Consider escalators operating at all times in <i>both</i>	Elevators and escalators will be built to code. Bi-directional
directions—better for riders with limited mobility.	operation of escalators will be evaluated.
Evaluate a cross platform transfer between the	A cross platform transfer between subways does not appear feasible
BART/Muni Metro Market Street Subway at Powell	but the two subways will be connected at Powell Station.
Street and the Central Subway.	-
Chinatown Station will add to pedestrian congestion and	Access to the Chinatown Station is proposed off-street, not in
will require relocation of residents and businesses.	existing or expanded sidewalks. Any relocations required by the
	acquisition of property for station entries will be addressed in the
	SEIS/SEIR and will adhere to adopted relocation regulations.
What are the construction risks to existing buildings and	All construction impacts will be evaluated in the SEIS/SEIR
their foundations?	-
What about loss of parking during construction and after	Construction and operational impacts on parking will be described in
the project is built?	the SEIS/SEIR.
Consider reducing the number of traffic lanes on Fourth	The Fourth/Stockton Alignment assumes a reduction in the number
Street to accommodate pedestrian flow.	of traffic lanes on Fourth Street south of the portal, limiting the
_	number of lanes that pedestrians must cross and creating refuge areas
	at additional intersections.
Need to compare the proposed project to existing	The Central Subway Alternatives (Enhanced EIS/EIR and
conditions with respect to transit and vehicular trip time,	Fourth/Stockton Alignment Options A and B) will be compared to
patronage, and capital and operating costs.	the existing transportation conditions and to a No Project/TSM
	Alternative for future (2030) conditions.
Vibration from trains will cause harm to building	Vibration during operation of Central Subway project alternatives
structure.	will be evaluated in the SEIS/SEIR.

# **TABLE 11-1 (CONT.)**

# SUMMARY OF PUBLIC COMMENTS RECEIVED DURING THE 2005 SCOPING PROCESS

Public Comment	Action
Acquisition of property to accommodate station entries and vent shaft will have negative impacts at the proposed portal locations.	The Central Subway Alternatives (Enhanced EIS/EIR and Fourth/Stockton Alignment Options A and B) do not propose acquisition of property at the portals for vent shafts. Property acquisition would be associated with off-street subway station access only. Relocations at subway stations will be addressed in the SEIS/SEIR.
Fire and Life Safety access on the east side of Fourth Street, near the Brannan Street portal location, would be severely limited.	Fire and Life Safety access will be evaluated in the SEIS/SEIR and will meet all code requirements.
The Fourth/Stockton Alignment portal between Townsend and Brannan Streets will require the removal of street trees.	Impacts of the proposed project on street trees will be addressed in the SEIS/SEIR.
The acquisition of a 601 Fourth Street condo unit may be proposed to provide secondary access to the building's garage. This could negatively affect condo owners who bought particular units to avoid the noise and vibration associated with the existing garage entry.	Acquisition of building units to provide secondary garage access is not currently proposed; if considered, its impact would have to be evaluated and mitigated if negative.
Move portal location on Fourth Street a block further south.	It may be possible to move the portal to the north a few blocks. It is not technically feasible to move the portal a block south.
Will commercial property owners be compensated for loss of business?	The City compensates businesses for physical damage but not for loss of commercial activity, which is a result of many factors.
What about loss of sunlight at the portals.	There is no loss of sunlight associated with the portals. They are low wall-like structures in the middle of the street.
Will the subway be vulnerable to earthquake activity?	Seismic activity will be addressed in the SEIS/SEIR and the Project construction will meet all applicable seismic codes.
Purpose and Need statement needs to justify spending funds for the project. No need to go past Market Street.	The Central Subway is Phase 2 of a project approved in 1999 to extend light rail service from Visitacion Valley to Chinatown. It is not a new stand alone project. Phase 1, 5.4-miles of surface rail, opened for revenue service in April 2007. The Purpose and Need for the project has not changed since the Third Street Light Rail Final EIS/FEIR was published in 1998.
Consider Bus Rapid Transit (BRT) as an Alternative.	Muni evaluated the need for a Transit Systems Management (TSM) low cost alternative, including BRT. The Third Street FEIS/FEIR had a TSM alternative with increased bus service, but not in a separate BRT right-of-way. BRT is not feasible in the congested and narrow Stockton corridor. Since two-thirds of the entire project has been built, the No Project was considered to be equivalent to a TSM Alternative.
Analyze Proof-of-Payment (POP) fare collection for all alternatives.	POP fare collection was originally assumed for subway stations, but Muni has since issued a policy directive that requires fare gates for the Project.

# TABLE 11-2 SUMMARY OF PUBLIC COMMENTS RECEIVED DURING THE 2006 NOP PROCESS

Public Comment	Action
Question need for surface platform at Fourth and Brannan Streets. Prefer Fourth and Bryant Streets.	Ridership projections will evaluate the demand for a surface platform on Fourth Street. There are more safety and security concerns associated with the Fourth/Bryant location due to the I-80 off-ramps and elevated freeway structure at that intersection.
Concern about Project cost. Wait until funds are available to build the project and extend service to North Beach.	Project funding will be addressed in the SEIS/SEIR. A full funding plan is required for the project to move into final design and construction. The extension of rail service to North Beach is not included in the MTA long range plan and will not be evaluated in the SEIS/SEIR. The document will evaluate the impacts of extending construction tunnels from the Chinatown Station to Columbus Avenue at Filbert Street, where a temporary construction shaft would be located. The shaft would be used for extraction of Tunnel Boring Machines and would be permanently decked over after construction was completed.
Concern about diminished capacity for trucks to make left turns onto Stillman Street if the portal is located under I-80 and has only one 14-foot easterly southbound lane. Added there would also be a problem for buses entering and exiting Stillman Street to the proposed Transbay Terminal bus parking and storage facility, east of Fourth Street.	The SEIS/SEIR will evaluate traffic and circulation impacts of two portal locations. Entrance to and exit from the proposed Transbay Terminal bus facility east of Fourth Street will be addressed.
There are still access issues for residents of the building at 601 Fourth Street on the Fourth/Stockton Alignment (Option B) including the elimination of a loading zone on the east side of Fourth Street and the loss of access to Bluxome Street.	Meetings will be held with residents of 601 Fourth Street and other residents/business owners as requested to discuss access issues.
Fourth/Stockton Alignment Option B, with two-way traffic on Fourth Street, changes the pattern of entries and exits to the garage at 601 Fourth Street. The new surface operation on Fourth Street would eliminate direct access to the King Street freeway on-ramps.	The SEIS/SEIR will evaluate traffic and circulation impacts of each alternative and how local and freeway access is affected.
The semi-exclusive operation of trains in Fourth/Stockton Alignment Option B will result in the removal of mature trees near the 601 Fourth Street building.	No removal of trees is required for the Fourth/Stockton Alignment Option B.
Concern about vibration effects to the 100-year old 601 Fourth Street building during construction and operation of Option B.	Vibration impacts of construction equipment and light rail operation will be analyzed in the SEIS/SEIR.
Concern about noise during construction and operation of Option B.	Noise impacts of construction equipment and light rail operation will be analyzed in the SEIS/SEIR.
Concern about the loss of the loading zone on Fourth Street near Brannan Street next to the 601 Fourth Street building.	The SEIS/SEIR will evaluate the impacts on loading zones and other access issues.
The project needs to get an encroachment permit from Caltrans to do work on state right-of-way, such as the staging area or portal below the I-80 Freeway at Fourth and Bryant Streets.	The SEIS/SEIR will identify and secure all permits that are required for completion of the project.
An archaeological record search and cultural resource report must be done for any ground disturbing activities required within state right-of-way.	The SEIS/SEIR will include an archaeological record search and report as background for the cultural resources impact assessment. Copies will be sent to Caltrans.

TABLE 11-2
SUMMARY OF PUBLIC COMMENTS RECEIVED DURING THE 2006 NOP PROCESS

Public Comment	Action
The SEIS/SEIR needs to include a detailed transit analysis	The engineering team will evaluate the capacity constraints, access
of the number of riders transferring between the Central	needs, and emergency access requirements at the Central Subway
Subway and BART lines, the number of people entering	Union Square/Market Street Station and the BART/Muni Metro
Powell Street Station to access the Union/Square Market	Powell Street Station and will coordinate with BART during design
Street Station, and the location of access points between	development. Estimates of passenger activity at each station will be
the two stations.	included in the SEIS/SEIR.

# 11.2 PUBLIC INVOLVEMENT PROGRAM

The Central Subway Outreach Team is primarily responsible for the following major outreach components:

- Creating and maintaining a public information database;
- Developing and distributing informational and marketing materials that are available in English,
   Chinese, and Spanish;
- Scheduling and coordinating community meetings and public presentations to existing stakeholders and all requests by interested parties;
- Coordinate Coordinating all meetings for the Community Advisory Group; and
- Facilitating all logistics for any presentation or event related to the Central Subway and as requested by SFMTA staff.

Over the past several years, many public meetings have been held to solicit input to the Project. Table 11-3 lists the Project meetings. In October 2006, a series of community meetings were held along the alignment to update the public on the new Fourth/Stockton Alignment as the Central Subway Locally Preferred Alternative (LPA). (Refer Table 11-2 for a summary of the comments from those meetings.) These community meetings were anchored by the Community Advisory Group (CAG) meeting held on November 1, 2006. The Community Advisory Group (CAG), a body of neighborhood representatives, has met since the planning process to provide public comments, discuss technical findings and make recommendations on the Project.

Since the mailing of the NOP, the Central Subway team has held over a dozen community meetings in addition to the stakeholder meetings conducted by the executive team members and staff.

TABLE 11-3

COMMUNITY OUTREACH PRESENTATIONS & BRIEFINGS

munity Advisory Group Meeting atown CDC Board of Directors (subcommittee) 02-18-200 atown CDC Board of Directors 02-25-200 a Buena Alliance (Board Meeting) 02-26-200 cict 3 Townhall Meeting 02-28-200 cle Advisory Committee 03-17-200 kton Street Commercial Corridor Task Force 03-18-200 cet Street Association 03-29-200 atown Economic Development Group Board of Directors 03-30-200 cese American Association of Commerce 04-01-200 on Square Association, Public Affairs Committee 04-06-200 cese Chamber of Commerce , Board of Directors 04-13-200 cese Chamber of Community Meeting 04-29-200 on Square Association, Public Affairs Committee 05-04-200 on Square Station Community Meeting 05-04-200 on Square Station Community Meeting	777 Broadway, Community Room 704 Fifth & Mission Garage, Minor Miracle Room 704 Jean Parker Elementary School, 850 Broadway
atown CDC Board of Directors  Da Buena Alliance (Board Meeting)  Dict 3 Townhall Meeting  Cle Advisory Committee  Construct Commercial Corridor Task Force  District Association  Directors  District Association  Directors  District Association of Commerce  District Association of Commerce  District Association of Committee  District Association of Committee  District Association of Commerce  District Association of Committee  Distric	777 Broadway, Community Room 704 Fifth & Mission Garage, Minor Miracle Room 704 Jean Parker Elementary School, 850 Broadway
pa Buena Alliance (Board Meeting)  cict 3 Townhall Meeting  cle Advisory Committee  dict 3 Townhall Meeting  cle Advisory Committee  dict 3 Townhall Meeting  cle Advisory Committee  dict Street Commercial Corridor Task Force  dict Street Association  or 3-18-200  dictory Economic Development Group Board of Directors  dictory Economic Devel	DO4 Fifth & Mission Garage, Minor Miracle Room DO4 Jean Parker Elementary School, 850 Broadway
cict 3 Townhall Meeting  cle Advisory Committee  district 3 Townhall Meeting  cle Advisory Committee  district 3 Townhall Meeting  cle Advisory Committee  district 3 Townhall Meeting  or 3-17-200  district 3 Townhall Meeting  or 3-17-200  or Street Commercial Corridor Task Force  or 3-18-200  or Street Association  or 3-29-200  or Square Association of Commerce  or Square Association of Committee  or Square Association, Public Affairs Committee  or 3-18-200  or Square Association of Commerce  or Square Association, Public Affairs Committee  or 3-18-200  or Square Association, Public Affairs Committee  or 3-18-200  or Square Association, Public Affairs Committee  or 5-04-200  or Square Association, Public Affairs Committee  or 5-04-200  or Square Association, Public Affairs Committee	Jean Parker Elementary School, 850 Broadway
cle Advisory Committee 03-17-200 kton Street Commercial Corridor Task Force 03-18-200 ket Street Association 03-29-200 katown Economic Development Group Board of Directors 03-30-200 keese American Association of Commerce 04-01-200 keese American Citizen Alliance 04-06-200 keese Chamber of Commerce , Board of Directors 04-13-200 keese Chamber of Commerce , Board of Directors 04-13-200 keese Chamber of Community Meeting 04-29-200 keese Chamber of Community Meeting 04-20-200 keese Chamber of Community Meeting 04-2	
kton Street Commercial Corridor Task Force  ket Street Association  O3-29-200  atown Economic Development Group Board of Directors  esee American Association of Commerce  O4-01-200  on Square Association, Public Affairs Committee  O4-06-200  esee American Citizen Alliance  O4-07-200  esee Chamber of Commerce, Board of Directors  other Community Meeting  on Square Association, Public Affairs Committee  O4-29-200  on Square Association, Public Affairs Committee  O5-04-200	
ket Street Association 03-29-200 latown Economic Development Group Board of Directors 03-30-200 lesse American Association of Commerce 04-01-200 lesse American Citizen Alliance 04-07-200 lesse Chamber of Commerce, Board of Directors 04-13-200 latown Station Community Meeting 04-29-200 lon Square Association, Public Affairs Committee 05-04-200 lon Square Association, Public Affairs Committee 05-04-200	City Hall, Room 408
latown Economic Development Group Board of Directors  103-30-200 lesse American Association of Commerce 104-01-200 lesse American Citizen Alliance 104-07-200 lesse Chamber of Commerce, Board of Directors 104-13-200 latown Station Community Meeting 105-04-200 lesse Chamber of Community Meeting 105-	004 1524 Powell Street, Second Floor
tese American Association of Commerce  on Square Association, Public Affairs Committee	One California Street
on Square Association, Public Affairs Committee 04-06-200 lesse American Citizen Alliance 04-07-200 lesse Chamber of Commerce , Board of Directors 04-13-200 latown Station Community Meeting 04-29-200 on Square Association, Public Affairs Committee 05-04-200	O04 Holiday Inn, Pearl Room
lese American Citizen Alliance 04-07-200 lese Chamber of Commerce, Board of Directors 04-13-200 latown Station Community Meeting 04-29-200 on Square Association, Public Affairs Committee 05-04-200	778 Clay Street
usese Chamber of Commerce , Board of Directors 04-13-200 atown Station Community Meeting 04-29-200 on Square Association, Public Affairs Committee 05-04-200	OO4 Grand Hyatt Union Square, Tiburon Room
atown Station Community Meeting 04-29-200 on Square Association, Public Affairs Committee 05-04-200	1044 Stockton Street
on Square Association, Public Affairs Committee 05-04-200	730 Sacramento Street
	OO4 Gordon J. Lau Elementary School, Multipurpose Room
on Squara Station Community Macting	004 323 Geary
on Square Station Community Meeting 03-04-200	004 Renaissance Parc 55 Hotel
munity Advisory Group Meeting 05-17-200	OO4 Gordon J. Lau Elementary School, Multipurpose Room
ket Street Station Meeting 05-25-200	004, 6:30pm San Francisco Chamber of Commerce, 235 Montgomery Street
nn Solutions Staff Meeting 06-08-200	
cone Station Community Meeting 06-15-200	004, 6:30pm Pacific Energy Center, 851 Howard Street
on Square Association Board Meeting 06-17-200	DO4 Location is specified
munity Advisory Group Meeting 06-21-200	O04, 6:30pm San Francisco Chamber of Commerce, 235 Montgomery
Francisco Chamber of Commerce 06-30-200	235 Montgomery Street, Conference Board Room
als and Construction Community Meeting 08-17-200	004, 6:30pm Pacific Energy Center, 851 Howard Street
th Street Alignment Meeting 12-14-200	004, 6:30pm Pacific Energy Center, 851 Howard Street
munity Advisory Group Meeting 01-06-200	O05, 6:30pm Yerba Buena Center for the Arts, 701 Mission Street
eum Parc Homeowners Association 03-16-200	Harrison Street between Third & Fourth
ba Buena Alliance 03-21-200	
TA Citizens Advisory Committee 03-23-200	
	005, 6:30pm Pacific Energy Center, 851 Howard Street
TA Plans & Programs Committee 04-12-200	
IA Advisory Committee 04-20-200	
pa Buena Alliance 04-28-200	005 Marriott Hotel, Pacific Room
ue MUNI 04-29-200	
	T
A Board of Directors 05-24-200	DOS Location not specified DOS, 6:30pm Parc 55 Hotel, 55 Cyril Magnin (Fifth Street at Market) DOS City Hall

TABLE 11-3

COMMUNITY OUTREACH PRESENTATIONS & BRIEFINGS

Group/Organization	Date	Location
Union Square Association	05-26-2005	312 Sutter Street
BART Staff Meeting	05-27-2005	Location not specified
Public Scoping Meeting	06-21-2005	
Union Square Association, Public Affairs Committee	08-08-2006	Stockton/Ellis Street Garage, Conference Room
SPUR/ Transit Advocates	08-23-2006	SFMTA Offices
Chinatown Community Development Center, Board of Directors	09-20-2006	777 Broadway
Transit Advocates Monthly Update	09-27-2006	SFMTA Offices
Chinese Chamber of Commerce, Board of Directors	10-10-2006	730 Sacramento
North Beach Community Pre-meeting	10-11-2006	Clay Street at Montgomery
SFMTA Press Briefing for Central Subway	10-12-2006	City Hall
Chinatown Community Meeting	10-17-2006	Gordon J. Lau Elementary School, Multipurpose Room
North Beach Community Meeting	10-19-2006	Jean Parker Elementary School, 850 Broadway
Union Square/Downtown Community Meeting	10-24-2006	SPUR, 312 Sutter
South of Market Community Meeting	10-26-2006	Salvation Army, Yerba Buena Corps, 360 Fourth Street
Community Advisory Group Meeting	11-01-2006	SFMTA Offices, 2 <sup>nd</sup> Floor Atrium
Chinese Chamber of Commerce General Meeting	11-14-2006	730 Sacramento
Renew SF Community Meeting	11-15-2006	North Beach Athletic Club
Transbay Coordinating Meeting	11-27-2006	SFMTA Offices
Bayview Rotary Presentation	12-06-2006	Location not specified
San Francisco County Transportation Authority (SFCTA) Outreach Update	12-06-2006	SFCTA Offices, 100 Van Ness
SF Transit Effectiveness Open House (Richmond District)	12-09-2006	Richmond/Outer Geary Senior Center
SF Transit Effectiveness Open House (Civic Center)	12-11-2006	Bill Graham Civic Auditorium
Transportation Authority Plans & Programs Committee	12-12-2006	City Hall
SF Transit Effectiveness Open House (Bayview)	12-12-2006	
San Francisco Planning & Urban Research Association - Executive Meeting	02-02-2007	SPUR, 312 Sutter
San Francisco Planning & Urban Research Association - Executive Meeting	02-09-2007	SPUR, 312 Sutter
Meeting with Supervisor Peskin	02-12-2007	City Hall
Rescue MUNI General Meeting & Project Briefing	02-13-2007	SPUR, 312 Sutter
Signature/Petition Drive Press Conference	02-15-2007	Organized by the Chinese Chamber of Commerce
601 Fourth Street Homeowners Project Update	02-20-2007	601 Fourth Street
Asian Heritage Street Celebration	05-1-2007	Folsom Street near Fourth Street
S.F. Arts Commission Civic Design Committee	05-21-2007	25 Van Ness Avenue, Suite 70
S. F. Arts Commission Visual Arts Committee	06-11-2007	25 Van Ness Avenue, Suite 70
<u>SPUR</u>	06-20-2007	312 Sutter Street, 5th Fl
Market Street Association, Board of Directors	06-25-2007	SMWM Offices, 989 Market, 3rd Fl
Metropolitan Transportation Commission	06-27-2007	MTC Offices

TABLE 11-3

COMMUNITY OUTREACH PRESENTATIONS & BRIEFINGS

Group/Organization	Date	Location
<u>Transportation Forum with Mayor Newsom</u>	06-30-2007	Jean Parker Elementary School
		840 Broadway at Powell Street
Sierra Club Executive Board	<u>07-16-2007</u>	<u>SPUR</u>
		312 Sutter Street, Suite 500
Senior Action Network, Pedestrian Safety Committee	<u>07-18-2007</u>	965 Mission Street
Mayor's Pedestrian Safety Advisory Council	<u>07-23-2007</u>	City Hall, Room 408
Women's Transportation Seminar	<u>7-26-2007</u>	Atrium, 101 California
Building Owners & Managers Association – Gov't & Public Affairs Committee	08-01-2007	233 Sansome Street, 8th Floor
SF Chamber of Commerce-Public Policy Forum	08-09-2007	235 Montgomery, 12th Fl
Chinatown Station Location Site Meeting	08-09-2007	City Hall
Bayview District Advisory Council Meeting	08-10-2007	Bayview Police Station
		201 Williams St.
S.F. Recreation & Park Commission	08-16-2007	City Hall, Room 416
Central Subway Community Advisory Group Meeting	08-22-2007	SFMTA, One S. Van Ness Ave., 3rd Floor
<u>District 3 Democratic Club Transportation Forum</u>	09-10-2007	Bocce Café
		478 Green Street at Grant
North Beach Chamber of Commerce, Board of Directors Meeting	<u>09-11-2007</u>	Citibank Building, 580 Green St, Mezzanine
<u>Telegraph Hill Dwellers</u>	<u>09-11-2007</u>	<u>TBD</u>
S.F. Convention & Visitors Bureau Executive Staff	<u>09-14-2007</u>	Central Subway Project Office
SF Immigration Rights Summit	<u>09-15-2007</u>	Bill Graham Civic Center Auditorium
<u>Live Chinese Radio Interview with Nat Ford</u>	<u>09-18-2007</u>	
SFMTA Board of Directors Meeting	<u>09-18-2007</u>	City Hall, Room 400
Autumn Moon Festival	<u>09-23-2007</u>	Booth is in Chinatown
RENEWSF Board of Directors	10-04-2007	Central Subway Project Office
(Revitalize and Energize the Northeast and Waterfront of San Francisco)		
Mary Peters, US DOT Secretary Project Briefing	<u>10-16-2007</u>	<u>TBA</u>
<u>Transportation Authority, Plans &amp; Programs Committee</u>	<u>10-16-2007</u>	City Hall, Room 263
SF Landmarks Preservation Advisory Board	<u>10-17-2007</u>	City Hall, Room 400
Environmental Document Release Press Conference	10-17-2007	Four Seas Restaurant
		731 Grant Avenue
SOMA/Union Square/Downtown Community Meeting	10-30-2007	Pacific Energy Center
		851 Howard Street
Yerba Buena Alliance (Community Meeting)	11-01-2007	UCB Extension
		965 Third Street
SF Planning Commission	<u>11-01-2007</u>	City Hall, Room 400
Chinatown Families Economic Self-Sufficiency Coalition	11-02-2007	17 Walter Lum Place (the alleyway facing Portsmouth Square).

TABLE 11-3

COMMUNITY OUTREACH PRESENTATIONS & BRIEFINGS

Group/Organization	Date	Location
SF Landmarks Preservation Advisory Board	11-07-2007	City Hall, Room 400
Chinatown Station Site Workshop	11-07-2007	City Hall
Chinatown/North Beach Community Meeting	11-08-2007	Gordon J. Lau Elementary School
		950 Clay Street
Central Subway Community Advisory Group Meeting	11-13-2007	SFMTA Office
		One South Van Ness, 3rd Main Conference
SF Convention & Visitors Bureau Board of Directors Meeting	11-14-2007	Firehouse, At Fort Mason
		Entrance at Marina Blvd & Buchanan Street
SF Planning Commission Meeting	<u>11-15-2007</u>	City Hall, Room 400
Senator Boxer's Aide Project Visit	11-16-2007	
Chinese Consolidated Benevolent Association	12-01-2007	843 Stockton Street
Chinatown Presbyterian Church	12-02-2007	
Central Subway Art Program Presentation	12-12-2007	Chinese Cultural Foundation

## 11.3 COMMUNITY ADVISORY GROUP

The MTA established a Community Advisory Group (CAG) early in the planning process to provide input to the identification and selection of design options for the Third Street Light Rail Project and to help select the options to carry forward for environmental review. The CAG is composed of a broad cross-section of stakeholder groups from the six primary neighborhoods in the Third Street Corridor: Visitacion Valley, Bayview Hunters Point, Potrero Hill, South of Market, and Chinatown/Downtown. The CAG has meet six times since December of 2003 to discuss the Central Subway phase of the project.

Members of the CAG are listed below:

#### **Visitacion Valley**

Samson Wong – Visitacion Valley Baptist Church Fran Martin – Visitacion Valley Planning Alliance

#### **Bayview Hunters Point**

Dorris M. Vincent - Bayview Hunters Point Project Area Committee, SFMTA Citizens Advisory Committee Pauline Peele – Residents of the Southeast Sector (ROSES)

#### **Potrero Hill**

Janet Carpinelli — Dogpatch Neighborhood Association Dick Millet — Potrero Boosters

#### South of Market

Diane Wong – Campus Planning, UCSF Mission Bay Chi-Hsin Shao – Yerba Buena Alliance Michael Kwok – Planning for Elders Peter Hartman – Museum PARC Charles Segalas – South Park Improvement Association

#### Chinatown

Rose Pak – Chinese Chamber of Commerce Tan Chow – Chinatown Community Development Center Peter Ho – Chinatown TRIP David Chiu – Grassroots Enterprise

# **Union Square/Downtown**

<u>Lynn Valente-Carolyn Diamond</u> – Market Street Association Linda Mjellem – Union Square Association Leigh Ann Baughman – Union Square Business Association

#### **North Beach**

Wells Whitney – RENEW SF
Joan Woods – Friends of Washington Square

#### At-Large

Norman Rolfe - San Francisco Tomorrow Art Michel – San Francisco Planning & Urban Research Andy Thornley – San Francisco Bicycle Coalition Jackie Sachs – San Francisco Transportation Authority CAC

## 11.4 AGENCY CONSULTATION

While preparing this SEIS/SEIR, FTA and the City consulted with the State Historic Preservation Officer for cultural resources, Section 106 analysis (see Appendix F) and with the San Francisco Recreation and Parks Department for Impacts to City parks and Section 4(f) consultation. In addition, as described in the Section 11.5, several agencies were consulted during the development of the environmental documents. Agencies and City departments actively consulted included: Caltrans, the San Francisco Transportation Authority, the San Francisco Redevelopment Agency, the Department of Parking and Traffic, BART, and the Department of Public Works. A list of persons and agencies consulted is provided below.

## 11.5 PERSONS AND ORGANIZATIONS CONSULTED (SEIS/SEIR DISTRIBUTION)

#### 11.5.1 DRAFT SEIS/SEIR RECIPIENTS

The following agencies, organizations, and individuals received copies of the SEIS/SEIR.

## AGENCIES AND ORGANIZATIONS

Northwest Information Center Attn: Leigh Jordan, Coordinator Sonoma State University 1303 Maurice Avenue Rohnert Park, CA 94928

Office of Historic Preservation

<u>Attn</u>: Milford Wayne Donaldson FAIA, SHPO
California Department of Parks and Recreation
P.O. Box 942896
Sacramento, CA 94296-0001

Association of Bay Area Governments Attn: Suzan Ryder P.O. Box 2050 Oakland, CA 94604-2050

Bay Area Air Quality Management District Attn: Joseph Steinberger 939 Ellis Street San Francisco, CA 94109

Board of Supervisors (12 copies) City Hall, Room 244 1 Dr. Carlton B. Goodlett Place San Francisco, CA 94102-4689 State Office of Intergovernmental Management (15 copies) State Clearinghouse 1400 Tenth Street, Room 121 P.O. Box 3044 Sacramento, CA 95812-3044

California Department of Transportation Attn: Tim Sable, IGR CEQA Branch Office of Transportation Planning - B P.O. Box 23660 Oakland, CA 94623-0660

Regional Water Quality Control Board Attn: Judy Huang
San Francisco Bay Region
1515 Clay St., Suite 1400
Oakland, CA 94612

Bay Area Rapid Transit District (BART) (2 copies) Attn: Val Menotti & Marianne Payne 300 Lakeside Dr., 16<sup>th</sup> Floor Oakland, CA 94612

Major Environmental Analysis (3 copies) Attn: VirnaLiza Byrd 1650 Mission St., Ste. 400 San Francisco, CA 94103 Metropolitan Transportation Commission

Attn: Craig Goldblatt 101 8th Street Oakland, CA 94607

San Francisco Architectural Heritage

Attn: Executive Director 2007 Franklin Street San Francisco, CA 94109

Recreation & Park Department McLaren Lodge, Golden Gate Park

Attn: Daniel LaForte 501 Stanyan St.

San Francisco, CA 94117

Svetlana Karasyova, Park Planner

San Francisco Recreation and Park Department

McLaren Lodge 501 Stanyan Street

San Francisco, CA 94117-1898

City and County of San Francisco Planning Dept.

Attn: Janice Shambray (10 copies)

1650 Mission St., Ste. 400 San Francisco, CA 94103

Federal Transit Administration (5 copies)

201 Mission Street, Room 1650 San Francisco, CA 94105

San Francisco Department of Public Works

Bureau of Street Use and Mapping

Attn: Barbara Moy

875 Stevenson Street, Room 465

San Francisco, CA 94103

San Francisco Fire Department

Attn: Barbara Schultheis, Fire Marshall

698 Second Street, Room 109 San Francisco, CA 94107-2015 Mr. Alan Zahradnik

Director of Planning and Policy Analysis

Golden Gate Bridge, Highway and Transportation

District

1011 Andersen Drive San Rafael, CA 94901

MTA

Traffic Engineering Division (3 copies)

Attn: Bond M. Yee, Tony Young, Jarad Mirabdal

1 South Van Ness Avenue, 7<sup>th</sup> Floor

San Francisco, CA 94103

Bill Mitchell, Captain

Bureau of Fire Prevention & Investigation

1660 Mission Street, 2<sup>nd</sup> Floor San Francisco, CA 94103

AIA

San Francisco Chapter Attn: Bob Jacobvitz 130 Sutter Street

San Francisco, CA 94104

San Francisco Planning Commission (8 copies)

1650 Mission St., Ste. 400 San Francisco, CA 94103

Attn: Linda Avery, Commission Secretary

Dwight S. Alexander – President Christina Olague – Vice President

Michael J. Antonini

M. Sue Lee William L. Lee Kathrin Moore Hisashi Sugaya

Georgia Brittan

San Franciscans for Reasonable Growth

460 Duncan Street

San Francisco, CA 94131

**DKS** Associates

1956 Webster Street, #300

Oakland, CA 94612

Recreation & Parks Commission (8 copies)
McLaren Lodge, Golden Gate Park
501 Stanyan Street

San Francisco, CA 94117

MTA
Service Planning Division
Attn: Peter Straus
1 South Van Ness Avenue, 7<sup>th</sup> Floor

San Francisco, CA 94103

James W. Haas, Chairman Civic Pride! 555 Montgomery Street, Suite 850 San Francisco, CA 9411094111

Chinatown Resource Center 1525 Grant Avenue San Francisco, CA 94133

Yerba Buena Consortium <u>Attn</u>: John Elberling 182 Howard Street, #519 San Francisco, CA 94105

San Francisco Chamber of Commerce 235 Montgomery Street, 12th Floor San Francisco, CA 94104-2902

San Francisco Planning & Urban Research Association <a href="Attn"><u>Attn</u>: Gabriel Metcalf</a>, Executive Director 312 Sutter Street

San Francisco, CA 94108

San Francisco Group Sierra Club 85 2nd Street, Floor 2 San Francisco, CA 94105-3441

San Francisco Bay Guardian Attn: Gabe Roth, City Editor 135 Mississippi Street

San Francisco, CA 94107-2536

Ms. Tawanna M. Glover (10 copies)

Office of Human and Natural Resources, TPE-30 Federal Transit Administration, Room 9413

400 7<sup>th</sup> Street, SW Washington, DC 20590

Mary Anne Miller San Francisco Tomorrow 1239 42nd Avenue San Francisco, CA 94122

San Francisco Architectural Heritage Attn: Executive Director 2007 Franklin Street
San Francisco, CA 94109

San Francisco Tomorrow

<u>Attn</u>: Jane Morrison, President
44 Woodland Ave.
San Francisco, CA 94117

Tenants and Owners Development Corp. Attn: John Elberling 230 - Fourth Street San Francisco, CA 94103

Leland S. Meyerzone KPOO - FM P.O. Box 6149 San Francisco, CA 94101

San Francisco Business Times 275 Battery Street, Suite 940 San Francisco, CA 94111

Associated Press
Attn: Bill Shiffman
303 2nd Street, #680 North
San Francisco, CA 94107-1366

Patrick Hoge City Hall Bureau San Francisco Chronicle 901 Mission Street San Francisco, CA 94103 The Sun Reporter 1791 Bancroft Avenue

San Francisco, CA 94124-2644

Institute of Government Studies 109 Moses Hall University of California

Berkeley, CA 94720

Government Information Services (3 Copies) San Francisco Main Library, Civic Center

100 Larkin Street

San Francisco, CA 94102

Government Publications Department San Francisco State University Library

1630 Holloway Avenue San Francisco, CA 94132

Landmarks Preservation Advisory Board (6 copies)

Attn: Sonya Banks

1650 Mission Street, Suite 400 San Francisco, CA 94103

M. Bridget Maley

Architectural Resources Group Pier 9, The Embarcadero San Francisco, CA 94111

Courtney Damkroger-Hansen SF Landmarks Preservation

Advisory Board 2626 Hyde Street

San Francisco, CA 94109

Chinatown Library 1135 Powell Street

San Francisco, CA 94108

North Beach Library 2000 Mason Street

San Francisco, CA 94133

Chan Norman Inc. 1817 Leimert Blvd. Oakland, CA 94602 San Francisco Chronicle 901 Mission Street San Francisco, CA 94103

San Francisco Examiner
<a href="Attn: Attn:">Attn:</a> Melanie Carroll
450 Mission St., 5th Fl.
San Francisco, CA 94105

Stanford University Libraries

Jonsson Library of Government Documents

State & Local Documents Division

Stanford, CA 94305

Hastings College of the Law - Library

200 McAllister Street

San Francisco, CA 94102-4978

Johanna Street Carey & Co., Inc. 460 Bush Street

San Francisco, CA 94108

Karl Hasz

SF Landmarks Preservation

**Advisory Board** 

300 Brannan St., Suite 501 San Francisco, CA 94107

Main Library 100 Larkin Street

San Francisco, CA 94102

Mission Bay Library 960 4th Street

San Francisco, Ca 94158

Lori Wider

Sheppard, Mullin, Richter, & Hampton, LLC

4 Embarcadero Center San Francisco, CA 94111

Hoy-Sun Ning Yung Benevolent

41 Waverly Place

San Francisco, CA 94108

Fran Martin

Visitacion Valley Planning Alliance

186 Arleta Avenue

San Francisco, CA 94134

Dorris M. Vincent

Bayview Hunters Point Project Area Committee (BVHP

PAC)

1661 Palou Avenue

San Francisco, CA 94124

Janet Carpinelli

Dogpatch Neighborhood Association

934 Minnesota Street San Francisco, CA 94107

Diane Wong

Campus Planning, UCSF Mission Bay

3333 California Street, Suite 11

San Francisco, CA 94118

Michael Kwok

Planning for Elders

980 Howard Street, Apt. 406

San Francisco, CA 94103

Chi-Hsin Shao

Yerba Buena Alliance c/o CHS Consulting

130 Sutter Street, Suite 468

San Francisco, CA 94104

Linda Mjellem

Union Square Association

323 Geary Street, Suite 408

San Francisco, CA 94102

Peter Ho

Chinatown Transportation Research and Improvement

Project (TRIP)

1525 Grant Avenue

San Francisco, CA 94133

Wing Woo (10 copies)

Chinatown Community Development Center (CCDC)

1525 Grant Avenue

San Francisco, CA 94133

Samson Wong

Visitacion Valley Baptist Church

61 Leland Avenue

San Francisco, CA 94134

Pauline Peele

Residents of the Southeast Sector (ROSES)

1578 Innes Street

San Francisco, CA 94124

Dick Millet

Potrero Boosters

250 Connecticut Street #5

San Francisco, CA 94107

Peter Hartman

Museum PARC, Yerba Buena resident

300 Third Street, #310

San Francisco, CA 94107

Charles Segalas

South Park Improvement Association

3 Los Conejos

Orinda, CA 94563

Leigh Ann Baughman

Union Square Business Association

323 Geary Street, Suite 703

San Francisco, CA 94102

Lynn Valente

Market Street Association

870 Market Street,

San Francisco, CA 94102

Rose Pak

Chinese Chamber of Commerce

730 Sacramento Street

San Francisco, CA 94108

Art Michel

San Francisco Planning & Urban Research

(SPUR)

1520 6th Avenue

San Francisco, CA 94122

Norman Rolfe

San Francisco Tomorrow 2233 Larkin Street

San Francisco, CA 94109-1960

Andy Thornley

San Francisco Bicycle Coalition 955 Market Street, Suite 1550 San Francisco, CA 94103 Jackie Sachs

San Francisco County Transportation Authority –

Citizen Advisory Committee 2698 California Street #404 San Francisco, CA 94115

Dir. Office of Environmental Policy & Compliance

U.S.Department of Interior Main Interior Building, MS 2340

1849 C Street, NW Washington, DC 20240

# **INDIVIDUALS**

M. Chan

120 Trenton St., No. 9 San Francisco, CA 94133

Mrs. G. Bland Platt 362 Ewing Terrace

San Francisco, CA 94118

Lily Chan

3134 Geary Blvd.

San Francisco, CA 94118

Alan Martinez

149 Ninth Street, Suite 330 San Francisco, CA 94103

Larry Chin 3517 Scott St. San Francisco, CA

June Fraps 378 Chestnut St

San Francisco, CA 94133

A. Nuovo 13 Fox Ct.

Novato, CA 94945

Morava Khan

946 Stockton St., # 17F

San Francisco, CA 94108

Debbie Hagan

946 Stockton St., #16I San Francisco, CA 94108 Sue Hestor

Attorney at Law

870 Market Street, Room 1128 San Francisco, CA 94102

Ina Dearman
217 Upper Terrace

San Francisco, CA 94117

Robert W. Cherny 1462 – 9<sup>th</sup> Avenue

San Francisco, CA 94122

Mark Scott

358 Frederick St. # 3 San Francisco, CA 94117

Steven Lee 761 Jackson St. San Francisco, CA

Sean Hedgpeth 1071 Pacific Ave.

San Francisco, CA 94133

Edward Mason 1086 Church St.

San Francisco, CA 94114

Bernard Stalder 950 Stockton Str.

San Francisco, CA 94108

Christopher Grubbs 601 4<sup>th</sup> St., #112 0San Francisco, CA

David Chiu, Esq. 1635 Clay Street Apt. 1 San Francisco, CA 94109 Conoco Phillips Company 600 North Dairy Ashford P.O. Box 2197 Houston, TX 77252-2197

Conoco Phillips Gas Station 266 Fourth Street San Francisco, CA 94103 - 3120

#### 11.5.2 DRAFT SEIS/SEIR RECIPIENTS NOTICE OF AVAILABILITY

A Notice of Availability was mailed to the following agencies, organizations, and individuals.

San Francisco Municipal Railway (MUNI)
<a href="https://doi.org/10.10/10.15"><u>Attn</u>: Steve Nickerson, Principal Administrative Analyst</a>
875 Stevenson Street, Room 260
San Francisco, CA 94103

California Integrated Waste Management Board Attn: Reinhard Hohlwein

Sue O'Leary – CEQA Permitting & Inspection Branch, MS#15 1001 "I" Street – P.O. Box 4025 Sacramento, CA 95812-4025

Department of Building Inspection <u>Attn</u>: Isam Hasenin - Director 1660 Mission Street San Francisco, CA 94103

Mayor's Office of Community Development Attn: Fred Blackwell, Director 1 South Van Ness, 5<sup>th</sup> Floor San Francisco, CA 94103

Jesse Blout Mayor's Office of Economic Development City Hall, Room 448 1 Dr. Carlton B. Goodlett Place San Francisco, CA 94102-4689

California Department of Fish and Game Central Coast Region Habitat Conservation Post Office Box 47 Yountville, CA 94599 San Francisco Real Estate Department Attn: Steve Legnitto, Director of Property 25 Van Ness Avenue, 4th floor San Francisco, CA 94102

Dennis Baker, Chief of Operations City of Daly City Wastewater Treatment Plant 153 Lake Merced Blvd. Daly City, CA 94015

Police Department
Planning Division Hall of Justice
Attn: Capt. Albert Pardini
850 Bryant Street, Room 500
San Francisco, CA 94103

Bureau of Energy Conservation Hetch Hetchy Water & Power Attn: John Deakin, Director 1155 Market Street, 4th Floor San Francisco, CA 94103

Public Utilities Commission <u>Attn</u>: Susan Leal, Director 1155 Market Street San Francisco, CA 94102

U.S. Fish and Wildlife Service 2800 Cottage Way, Room W-2605 Sacramento, CA 95825-1846 Damon Raike & Co. <u>Attn</u>: Frank Fudem 201 California Street San Francisco, CA 94111

Richard Mayer NRG Energy Center 410 Jessie Street, Suite 702 San Francisco, CA 94103

Bruce White 3207 Shelter Cove Avenue Davis, CA 95616

Bay Area Council 200 Pine Street, Suite 300 San Francisco, CA 94104-2702

Peter Bosselman Environmental Simulation Laboratory 119 Wurster Hall University of California Berkeley, CA 94720

Morgan, Lewis & Bockius Attn: Susan R. Diamond One Market Plaza San Francisco, Ca 94105

Jeffer Mangels Butler & Marmaro, LLP David Cincotta Two Embarcadero Center, 5<sup>th</sup> Floor San Francisco, CA 94111

Ruben Santiago P.O. Box 56631 Hayward, CA 94545

Environmental Science Associates, Inc. 225 Bush St., Suite 1700 San Francisco, CA 94104-4207 Gibson, Dunn & Crutcher Attn: Mary Murphy
One Montgomery St.
San Francisco, CA 94104-4505

John Bardis Sunset Action Committee 1501 Lincoln Way, #503 San Francisco, CA 94122

Alice Suet Yee Barkley Of Counsel Luce Forward, Attorneys at Law 121 Spear Street Suite 200 San Francisco, CA 94105

Michael Dyett Dyett & Bhatia 755 Sansome Street, #400 San Francisco, CA 94111

Chicago Title
<a href="Attn">Attn</a>: Carol Lester
<a href="Sa8 Market Street">388 Market Street</a>, 13th Floor
<a href="San Francisco">San Francisco</a>, CA 94111

Cahill Contractors, Inc.

<u>Attn</u>: Jay Cahill
425 California Street, Suite 2300
San Francisco, CA 94104

Coalition for San Francisco Neigborhoods P.O. Box 320098 San Francisco, CA 94132 - 0098

Cushman & Wakefield of California, Inc. Attn: John Vaughan

1 Maritime Plaza, Suite 900
San Francisco, CA 94111

EIP Associates 353 Sacramento Street, Suite 1000 San Francisco, CA 94111 Ferella Braun & Martel, LLP Attn: Steven L. Vettel Russ Building 235 Montgomery St. San Francisco, CA 94104

Morrison & Foerster, LLP Attorneys at Law 425 Market Street San Francisco, CA 94105-2482

Goldfarb & Lipman <u>Attn</u>: Richard A. Judd 1300 Clay Street, 9<sup>th</sup> Floor City Center Plaza Oakland, CA 94612-1455

Gruen, Gruen & Associates 564 Howard Street San Francisco, CA 94105

Kaplan/McLaughlin/Diaz <u>Attn</u>: Jan Vargo 222 Vallejo Street San Francisco, CA 94111

Larry Mansbach Mansbach Associates 582 Market Street, Suite 217 San Francisco, CA 94104

Cliff Miller 89 Walnut Avenue Corte Madera, CA 94925-1028

Robert Meyers Associates 120 Montgomery Street, Suite 2290 San Francisco, CA 94104

Pacific Exchange
Attn: Dale Carleson
301 Pine Street
San Francisco, CA 94104

Philip Fukuda TRI Commercial 1 California Street, Suite 1200 San Francisco, CA 94111

Vincent Marsh Historic Preservation Consultant Marsh and Associates 2134 Green Street, No. 3 San Francisco, CA 94123-4761

Greenwood Press, Inc.

<u>Attn</u>: Gerry Katz
P.O. Box 5007
Westport, Conn 06881-5007

Melvin Washington Bayview Merchants Association, Inc. P.O. Box 24505 San Francisco, CA 94124

Howard Levy, Director Legal Assistance to the Elderly 100 McAllister Street, #412 San Francisco, CA 94102

Sally Maxwell Maxwell & Associates 1522 Grand View Drive Berkeley, CA 94705

Milton Meyer & Co.

Attn: James C. DeVoy
One California Street
San Francisco, CA 94111

National Lawyers Guild <u>Attn</u>: Regina Sneed 558 Capp Street San Francisco, CA 94110

Page & Turnbull 724 Pine Street San Francisco, CA 94109 Patri Merker Architects
<a href="https://example.com/Attn">Attn</a>: Marie Zeller

400 Second Street, Suite 400 San Francisco, CA 94107

San Francisco Building & Construction

150 Executive Park Blvd., Suite 4700 San Francisco, CA 94134-3341

David P. Rhoades & Associates

364 Bush Street

San Francisco, CA 94104-2805

Turnstone Consulting
Attn: Barbara W. Sahm
330 Townsend Street, Suite 216

San Francisco, CA 94107

Albert Schreck Montgomery Capital Corp. 244 California St., Suite 700

San Francisco, CA 94111

San Francisco Convention & Visitors Bureau

Attn: Dale Hess, Executive Director

201 - 3rd Street, Suite 900 San Francisco, CA 94103

John Sanger, Esq.

1 Embarcadero Center, 12th Floor

San Francisco, CA 94111

Sedway Group

505 Montgomery Street, #600 San Francisco, CA 94111-2552

Skidmore, Owings & Merrill, LLP

Attn: John Kriken

444 Market Street, Suite 2400 San Francisco, CA 94111

Pillsbury, Winthrop LLP

Attn: Environmental and Landuse Section

50 Fremont Street

San Francisco, CA 94105

Ann Doherty

Coblentz, Patch, Duffy and Bass 1 Ferry Building, Suite 200 San Francisco, CA 94111

Reuben and Junius, LLP One Bush Street, Suite 600 San Francisco, CA 94104

Jason Henderson

Department of Geography of S.F. State

1600 Holloway Ave.

HSS279

San Francisco, CA 94132

San Francisco Beautiful

Attn: Dee Dee Workman, Exec. Director

41 Sutter Street, #709 San Francisco, CA 94104

San Francisco Labor Council

Attn: Walter Johnson 1188 Franklin Street, #203 San Francisco, CA 94109

Ramsay/Bass Interest

Attn: Peter Bass

3756 Grant Avenue, Suite 301

Oakland, CA 94610

Shartsis Freise & Ginsburg

Attn: Dave Kremer

One Maritime Plaza, 18th Floor

San Francisco, CA 94111

Solem & Associates

Attn: Jim Ross, Director of Public Affairs

and Political Campaigns

550 Kearny Street

San Francisco, CA 94108

Square One Productions
Attn: Hartmut Gerdes
1736 Stockton Street, Studio 7
San Francisco, CA 94133

Joel Ventresca 1278 - 44th Avenue San Francisco, CA 94122

Stephen Weicker 899 Pine Street, #1610 San Francisco, CA 94108

Farella, Braun & Martel, LLP Howard M. Wexler, Esq. 235 Montgomery Street, 30th Floor San Francisco, CA 94104

David C. Levy, Esq. Morrison & Foerster, LLP 425 Market Street San Francisco, CA 94105-2482

Paul Kollerer/Tom Balestri Cahill Construction Services 1599 Custer Avenue San Francisco, CA 94124-1414

Diane Wong UCSF Campus Planning 3333 California Street, Suite 11 San Francisco, CA 94143-0286

Brett Gladstone Gladstone & Associates 177 Post Street, Penthouse San Francisco, CA 94108

Robert Passmore 1388 Sutter Street, Ste. 805 San Francisco, CA 94109 Robert S. Tandler 3490 California Street San Francisco, CA 94118-1837

Jon Twichell Associates 70 Hermosa Avenue Oakland, CA 94618

Calvin Welch Council of Community Housing Organizations 405 Schrader San Francisco, CA 94117

Eunice Willette 1323 Gilman Avenue San Francisco, CA 94124

Randy Zebell, President Yerba Buena Chapter California Native Plant Society 2471 15<sup>th</sup> Avenue San Francisco, CA 94116

Andrew Tuft Singer Associates 140 Second Street, 2<sup>nd</sup> Floor San Francisco, CA 94105

Jayni Allsep EDAW 150 Chestnut Street San Francisco, CA 94111

William Rostov Communities for a Better Environment 1611 Telegraph Avenue, Suite 450 Oakland, CA 94612

Jason Henderson Department of Geography S.F. State 1600 Holloway Avenue HSS279 San Francisco, CA 94132 California Heritage Council PO Box 475046

San Francisco, CA 94147

Western Neighborhoods Project PO Box 460936 San Francisco, CA 94146-0936

Victorian Alliance CA Heritage Winchell T. Hayward 208 Willard North San Francisco, CA 94118

Lucinda Woodward State Office of Historic Preservation Local Gov and Info Management Unit PO Box 942896 Sacramento, CA 94296-0001

Gerald D. Adams San Francisco Chronicle 901 Mission St. San Francisco, CA 94103

F. Joseph Butler Architect 1048 Union St. #19 San Francisco, CA 94133

Charles Chase, Executive Director San Francisco Architectural Heritage 2007 Franklin St. San Francisco, CA 94109

Courtney S. Clarkson Pacific Heights Residents Assn. 3109 Sacramento Street San Francisco, CA 94115

Patrick McGrew MCGREW ARCHITECTS 674 South Grenfall Rd. Palm Springs, CA 92264

Carey & Co Inc. 460 Bush Street San Francisco, CA 94108 James Chappell, Executive Director San Francisco Planning & Urban Research Association 312 Sutter Street Suite 500 San Francisco, CA 94108

The Art Deco Society of California 100 Bush Street, Suite 511 San Francisco, CA 94104

Dorice Murphy Eureka Valley Trails & Art Network 175 Yukon Street San Francisco, CA 94114

Gerald D. Adams San Francisco Towers 1661 Pine St. #1028 San Francisco, CA 94109

Shirley Albright Landmarks Council of California 306 Arguello Blvd Apt 101 San Francisco, CA 94118

Nancy Shanahan Telegraph Hill Dwellers 224 Filbert Street San Francisco, CA 94133

Fort Point and Presidio Historical Association PO Box 29163 San Francisco, CA 94129

J G Turnbull Page & Turnbull Inc. 724 Pine Street San Francisco, CA 94108

Vincent Marsh 2134 Green Street #3 San Francisco, CA 94123-4761

Alice Suet Yee Barkley Luce Forward Attorneys at Law 121 Spear St. Ste 200 San Francisco, CA 94105

Tim Kellev

2912 Diamond St. #330

San Francisco, CA 94115

David P. Cincotta

Jeffers, Margels, Butler & Mamaro, LLP

2 Embarcadero Ctr, 5th Floor San Francisco, CA 94118

**Toby Levine** 

1366 Guerrero Street San Francisco, CA 94110

Edaw Inc. Dan Cohen 150 Chestnut St.

San Francisco, CA 94111

Sue Hestor Attorney at Law 870 Market St. #1128 San Francisco, CA 94102

Matthew Franklin, Director Mayor's Office of Housing

Interoffice #24

Sonya Banks

LPAB Recording Secretary Planning Department Interoffice #29

SF Pub Library Gov. Info. Cntr

Interoffice #41

DO NOT SEND CATEX'S

Laurence Kornfield

Department of Building Inspection

Interoffice #19

Jim Bourgart

300 Third Street #406 San Francisco, CA 94107

Clifford Kane 300 3rd Street

San Francisco, CA 94107

Stewart Morton 468 Filbert St.

San Francisco, CA 94133-3024

Joseph B. Pecora 882 Grove Street

San Francisco, CA 94117

Debra Stein **GCA Strategies** 

655 Montgomery Street Ste 1700 San Francisco, CA 94111

The Lurie Company Arnie Hollander

555 California St. Ste 1500 San Francisco, CA 94104

Katalin Koda 426 Ivy Street

San Francisco, CA 94102

Mary Miles

Coalition for Adequate Review

364 Page St. #36

San Francisco, CA 94102

Mark Luellin

Preservation Coordinator Planning Department Interoffice #29

SF Pub Library Gov. Info. Cntr

Interoffice #41

Tom Faherty

601 4th Street #223

San Francisco, CA 94107

Bill Graziano 1432 Palou

San Francisco, CA 94124

Mark Weisman 6122 Lawton Oakland, CA 94618

Joe Brennan
151 Third Street

San Francisco, CA 94107

Blake Grenier 601 4th Street #119 San Francisco 94107

Erv Koenig 3825 Hopyard Rd Pleasanton, CA 94588

Linda Mjellem 323 Geary # 408

San Francisco, CA 94102

Michael Jak

255 Steiner Street #603 San Francisco, CA 94117

Todd Zucher 638 4th Street

San Francisco, CA 94107

Joe Tam

1552 Grant Ave

San Francisco, CA 94133

John Chan 733 Pacific Street

San Francisco, CA 94133

Mitchell Bonner 645 Bush Street #108 San Francisco, CA 94108

Wendy Yu

1034 Sutter Street # 8 San Francisco, CA 94109

Harry B. Newhall, President

Speedway Printing 475 4th Street

San Francisco, CA 94107

Peter Hartman 300 3rd Street

San Francisco, CA 94107

Paul Bignardi 212 Mt. Vernon Ave San Francisco, CA 94112

Richard Mhynarik 436 Alvarado

San Francisco, CA 94114

Bradford Townsend 3825 Hopyard Rd Pleasanton, CA 94588

Bruce Barnes 169 Stillman Street San Francisco, CA 94107

Gerald Cauthen 15 Bowles Place Oakland, CA 94610

Paul Rickenbaker 638 4th Street

San Francisco CA 94107

Sid Burger 474 Bryant Street

San Francisco, CA 94107

Eric P. Scott

2010 Ocean Ave. Ste C San Francisco, CA 94127

Frank Vallecillo 1978 35th Ave

San Francisco, CA 94116

Jonathan Leong 946 Stockton, 14 D San Francisco, CA 94108

Anndo E. Davis 601 4th Street #221 San Francisco, CA 94107 Paul Segal 601 4th Street

San Francisco, CA 94107

Christine Koncal 601 4th Street # 328 San Francisco, CA 94107

Christopher Grubbs 601 4th Street #112 San Francisco, CA 94107

Wendy Earl 601 4th Street, Penthouse 1

San Francisco, CA 94107

Jonathan D. Harris 601 4th Street #229 San Francisco, CA 94107

Tim Chan, Senior Planner SF BART 300 Lakeside Dr. 16th Floor Oakland, CA 94612

D. Medl 601 4th Street #214 San Francisco, CA 94107

George Sun 601 4th Street #202 San Francisco, CA 94107

Melinda DiJospeh 601 4th Street # 322 San Francisco, CA 94107

Jim Omu 601 4th Street # 123C San Francisco, CA 94107

Bhta Gun 601 4th Street # 119 San Francisco, CA 94107

Dewi Tjandra 601 4th Street # 107 San Francisco, CA 94107 Henry M. Su 601 4th Street #106 San Francisco, CA 94107

Tom Donald 601 4th Street #320 San Francisco, CA 94107

Mark Scott 358 Frederick Street #3 San Francisco, CA 94117

Christine Broderick 601 4th Street #111 San Francisco, CA 94107

Timothy C. Sable Calif. Dept. of Tran. 111 Grand Ave P.O. Box 23660 Oakland, CA 94612

Christopher Acutly 601 4th Street #325 San Francisco, CA 94107

James Gemfield & Tom Jahety 601 4th Street # 223 San Francisco, CA 94107

Evan Williams & Sara Morishray 601 4th Street PH 3 San Francisco, CA 94107

Marc Pearl 601 4th Street # 220 San Francisco, CA 94107

Storm Cattahi 601 4th Street # 120 San Francisco, CA 94107

Christine Brodrick 601 4th Street #111 San Francisco, CA 94107

Gerald Day 601 4th Street # 104 San Francisco, CA 94107 Alicia Johnson 601 4th Street # 103 San Francisco, CA 94107

Max A. Lim
601 4th Street

San Francisco, CA 94107

J.L. Gomez

601 4th Street # 329 San Francisco, CA 94107

Kenneth Thomas & Kenneth Harris 601 4th Street # 309 San Francisco, CA 94107

J. Yen

601 4th Street # 108 San Francisco, CA 94107

C. Nutley

601 4th Street #325 San Francisco, CA 94107

Tricia C. Yamagata 601 4th Street # 305 San Francisco, CA 94107

Boniface's Passerby 601 4th Street #226 San Francisco, CA 94107

Occupant 370 Third Street

San Francisco, CA 94107-1250

Occupant 255 Third Street

San Francisco, CA 94103-3123

Occupant

790-798 Market Street

San Francisco, CA 94102 - 2514

Occupant
2 Stockton Street

San Francisco, CA 94108-5830

Lioni Nishikawa & Jason Paul

601 4th Street # 101 San Francisco, CA 94107

Jerry Mast Mont & Shawn Gate

601 4th Street # 313 San Francisco, CA 94107

Maryanne Barnacle 601 4th Street # 102 San Francisco, CA 94107

Steve Corrigan 601 4th Street # 303 San Francisco, CA 94107

Wendy Earl 601 4th Street

San Francisco, CA 94107

Penny Parker 601 4th Street #308 San Francisco, CA 94107

Rita and Evan Dipstick 601 4th Street # 227 San Francisco, CA 94107

Jesse Disarm 601 4th Street # 225 San Francisco, CA 94107

Occupant 425 Fourth Street

San Francisco, CA 94107-1208

Occupant Hearst Garage 45 Third Street

San Francisco, CA 94103-3105

Occupant

44 Stockton Street

San Francisco, CA 94108-5830

Occupant

1455 Stockton Street

San Francisco, CA 94133-3816

#### 11.5.3 FINAL SEIS/SEIR RECIPIENTS

The following agencies, organizations, and individuals, as well as the preparers of the document, received copies of the Final SEIS/SEIR.

# **Board of Supervisors, Commissions, and Boards**

Board of Supervisors Landmarks Preservation Advisory Board

City Hall, Room 2441 Sonya Banks

Dr. Carlton B. Goodlett Place1650 Mission St., Ste 400San Francisco, CA 94102San Francisco, CA 94103

Recreation & Parks Commission San Francisco Planning Commission

<u>Daniel LaForte</u> <u>Linda Avery</u>

McLaren Lodge, Golden Gate ParkCommission Secretary501 Stanyan Street1650 Mission St., Ste 400San Francisco, CA 94117San Francisco, CA 94103

# **Public Agencies**

Bay Area Rapid Transit District (BART)
Val Menotti & Marianne Payne

California Department of Fish and Game
Central Coast Region Habitat Conservation

300 Lakeside Dr., 16th Floor P.O. Box 47

Oakland, CA 94612 Yountville, CA 94599

Recreation & Park Department California Department of Transportation

<u>Daniel Laforte</u> <u>Timothy C.Sable</u>

McLaren Lodge, Golden Gate Park111 Grand Ave501 Stanyan StreetP.O. Box 23660San Francisco, CA 94117Oakland, CA 94612

Chinatown Library Dir. Office of Environmental Policy &

1135 Powell Street Compliance

San Francisco, CA 94108

U.S. Department of Interior

Main Interior Publishing MS 2246

Main Interior Building, MS 2340

1849 C Street,

NW Washington, DC 20240

<u>DPW</u> <u>Federal Transit Administration</u>

Will Kwan AlexSmith

CCSF Bureau of Architecture201 Mission Street, Room 165030 Van Ness, 4th FloorSan Francisco, CA 94105

San Francisco, CA 94103

Golden Gate Bridge Highway and Government Information Services

<u>Transportation District</u> <u>San Francisco Main Library,</u>

Mr. Alan ZahradnikCivic CenterDirector of Planning and Policy Analysis100 Larkin Street

1011 Andersen Drive San Francisco, CA 94102

San Rafael, CA 94901

Government Publications Department

San Francisco State University Library 1630 Holloway Avenue

San Francisco, CA 94132

Hasting College of the Law-Library

200 McAllister Street San Francisco, CA 94102

Institute of Government StudiesMain LibraryUniversity of California100 Larkin Street

109 Moses Hall San Francisco, CA 94102

Berkeley, CA 94720

<u>San Francisco Planning Department</u> <u>Metropolitan Transportation Commission</u>

Major Environmental AnalysisCraig GoldblattVirna Liza Byrd101 8th Street1650 Mission St., Ste 400Oakland, CA 94607

San Francisco, CA 94103

Mission Bay LibrarySFMTA960 4th StreetBond M.Yee

San Francisco, CA 94158 Traffic Engineering Division

1 South Van Ness Avenue, 7th Floor

San Francisco, CA 94103

North Beach Library Office of Historic Preservation

2000 Mason StreetMilford Wayne Donaldson, FAIA, SHPOSan Francisco, CA 94133California Department of Parks and Recreation

P.O.Box 942896

Sacramento, CA 94296

Joe Ossi U.S. EPA-Region 9

Office of Planning and Environment Carol Sax

TPE30, Room E45-33675 Hawthorne StreetFederal Transit AdministrationSan Francisco, CA 94105

1200 New Jersey Avenue, SE Washington DC, 20590

wasnington DC, 20590

San Francisco Redevelopment AgencySFCTA-CACAmy NechesBrian Larkin

<u>Yerba Buena Center</u> <u>100 Van Ness Avenue, 26th Floor</u>

One South Van Ness Ave, 5th Floor San Francisco, CA 94102

San Francisco, CA 94102

SFMTA SFMTA

Roberta Boomer Sophia Simplicaino

1 South Van Ness Avenue, 7th Floor 1 South Van Ness Avenue, 7th Floor

San Francisco, CA 94102 San Francisco, CA 94102

SFMTA CAC Stanford University Libraries

<u>Frank Markowitz</u> <u>Jonsson Library of Government Documents</u>

1 South Van Ness Avenue, 7th Floor State & Local Document Division

San Francisco, CA 94102 Stanford, CA 94305

<u>State Office of Historic Preservation</u> <u>State Office of Intergovernmental Management</u>

<u>Lucinda Woodward</u> <u>State Clearinghouse</u>

Local Gov and Info Management Unit 1400 Tenth Street, Room 121

<u>P.O. Box 942896</u> <u>P.O. Box 3044</u>

Sacramento, CA 94296 Sacramento, CA 95812

<u>Transbay Joint Powers Authority</u> <u>Alex Melkonians</u> Joyce Oishi Caltrans District 4

201 Mission Street, Suite 2750111 Grand AvenueSan Francisco, CA 94105Oakland, CA 94612

Nidal Tuquan Moses Stites

Caltrans District 4 California Public Utilites Commission

111 Grand Avenue505 Van Ness AvenueOakland, CA 94612San Francisco, CA 94102

Arun Metha

California Public Utilites Commission

505 Van Ness Avenue San Francisco, CA 94102

#### **Commenters on the Draft SEIS/SEIR**

Chinatown Community Development Center Chinatown Community Development Center

Gordon Chin, Executive Director

1525 Grant Avenue

<u>Cindy Wu</u> (CCDC)

Community Planning Manager

1525 Grant Avenue

San Francisco, CA 94133 San Francisco, CA 94133

<u>Chinatown Families Economic Self-</u>
<u>Chinatown TRIP</u>

SufficiencyHarvey Louie, PresidentHomer Teng838 Grant Avenue, Suite 414777 Stockton Street, Suite 104San Francisco, CA 94108

San Francisco, CA 94108

Chinese Chamber of Commerce Chinese Culture Center

Sidney Chan & Wayne Hu Sabina Chen

730 Sacramento Street
San Francisco, CA 94108
750 Kearny Street, 3rd Floor
San Francisco, CA 94108

Community Tenants AssociationCYCYuk Gui Zhong & Anna ChangSarah Wan1525 Grant Avenue1038 Post Street

San Francisco, CA 94133 San Francisco, CA 94108

Donaldina Cameron House EPA, Region IX Doreen Der-McCloud Nova Blazej

**Executive Director** 75 Hawthorne Street 920 Sacramento Street San Francisco, CA 94105

Landmarks Preservation Advisory Board Metropolitan Transportation Commission

Bridget Maley, President Steve Heminger, Executive Director 1650 Mission St., Ste 400 101 Eighth Street San Francisco, CA 94103 Oakland, CA 94607

Pillsbury Winthrop LLPJ. Ping Yuen Residents Improvement Association

Gregg Miller, Jr Guang Wu Chen, President 50 Fremont Street 799 Pacific Avenue

San Francisco, CA 94133 San Francisco, CA 94105

Presbyterian Church in Chinatown Presbyterian Church in Chinatown

David Mote, Mary Wong Leong Cynthia Joe, Member 925 Stockton Street 1526 Funston Avenue San Francisco, CA 94108 San Francisco, CA 94122

**RENEW SF RENEW SF** 

Wells Whitney, Chair of the Board Claudine Cheng, Treasurer 1308 Montgomery Street 101 Lombard, Ste 305 E San Francisco, CA 94133 San Francisco, CA 94111

Saints Peter and Paul Salesian School **SFMTA** Lisa Harris, Principal Peter Straus Russ Gumina, Director Service Planning

Father John Itzaina, Pastor 1 South Van Ness, 7th Floor 660 Filbert Street San Francisco, CA 94103

San Francisco, CA 94133

San Francisco, CA 94108

State Clearing House Telegraph Hill Dwellers

Terry Roberts, Director VedicaPuri P.O. Box 3044 P.O. Box 330159

Sacramento, CA 95812 San Francisco, CA 94133

TJPA Tenants and Owners Development Corp.

John Elberling Robert Beck, Senior Program Manager 201 Mission Street 230 Fourth Street

San Francisco, CA 94103 San Francisco, CA 94105

Daniel Faessler Gerald Cauthen 409 8th Ave 900 Paramount Road

San Francisco, CA 94118 Oakland, CA 94610

**Howard Wong** Jeanne Ouock 128 Varenness Street 59 Temescal Terrace San Francisco, CA 94133 San Francisco, CA 94118 <u>Joan Wood</u> <u>P.O. Box 330214</u>

San Francisco, CA 94133

Larry Chin

770 Stockton Street San Francisco, CA 94123

Mark Scott

358 Frederick St. #3 San Francisco, CA 94117

Michael Wiebracht

735 El Camino Real, #205 Burlingame, CA 94010

Peter Hartman

300 Third Street, No. 310 San Francisco, CA 94107

John Tsang

Hop-Sun Yung Benevolent Association

41 Waverly Place

San Francisco, CA 94108

June Fraps 378 Chestnut St

San Francisco, CA 94133

Lee Goodin

600 Chestnut Street # 408 San Francisco, CA 94133

Mary E. Gilpatrick

946 Stockton Street Apt. 9A San Francisco, CA 94108

Moraya Khan

946 Stockton Street., # 17F San Francisco, CA 94108

Ron Lee

819 Stockton Street, 2nd Floor San Francisco, CA 94108

# **Other Interested Parties**

District 3 Democratic ClubEdaw Inc.Arthur ChangTammy ChanP.O. Box 26709150 Chestnut StreetSan Francisco, CA 94126San Francisco, CA 94111

Friends of Washington SquareLevine & Baker LLPJune OsterbergRichard E. Levine

722 Filbert Street1 Maritime Plaza, Suite 400San Francisco, CA 94133San Francisco, CA 94111

<u>Madison Marquette</u> <u>San Francisco Architectural Heritage</u>

Tory HillExecutive Director909 Montgomery Street Ste 2002007 Franklin StreetSan Francisco, CA 94133San Francisco, CA 94109

San Francisco Chamber of Commerce San Francisco Convention & Visitors Bureau

235 Montgomery Street
San Francisco, CA 94104
Dale Hess, Executive Director
201 3rd Street, Suite 900
San Francisco, CA 94103

San Francisco Planning & Urban Research San Francisco Tomorrow

Association Jane Morrison, President

Gabriel Metcalf, Executive Director 44 Woodland Ave

312 Sutter Street San Francisco, CA 94117 San Francisco, CA 94108

Speedway Printing Telegraph Hill Dwellers

Harry B. Newhall, President Nan Roth

475 4th Street 1436 Kearny Street

San Francisco, CA 94107 San Francisco, CA 94133

<u>Telegraph Hill Dwellers</u> <u>Telegraph Hill-Friends of Washington Square</u>

Nancy Shanahan June Fraps

<u>224 Filbert Street</u> <u>378 Chestnut Street</u>

San Francisco, CA 94133 San Francisco, CA 94133

Deborah HaganDoris Lininbach946 Stockton Street # 16D155 St. Germain Ave.San Francisco, CA 94108San Francisco, CA 94114

Gary Larssen Greg Justice

 241 Cherry Way
 170 La Rue Road # 361

 Hayward, CA 94541
 Davis, CA 95616

Howard Chabner Linda Chapman

 1930 Fell Street
 630 Mason Street #301

 San Francisco, CA 94117
 San Francisco, CA 94108

Pat Buchovich Virginia Toy

235 Montgomery Street950 Stockton Street, # 398San Francisco, CA 94104San Francisco, CA 94108

# **Public Hearing Speakers**

Jonathan Leong Adopt-an-Alleyway

946 Stockton Street #14D Inna Chen

San Francisco, CA 94108 1525 Grant Avenue

San Francisco, CA 94108

Chinatown Community Development Center Visitacion Valley Parent Association

Cindy Wu Bonnie Shiu

1525 Grant Avenue17 Walter U. Lum PlaceSan Francisco, CA 94133San Francisco, CA 94108

Chinese Affirmative Action Donaldina Cameron House

Ronnie RhoeDoreen Der-McLeod17 Walter Lum Place920 Sacramento StreetSan Francisco, CA 94108San Francisco, CA 94108

North Beach Merchants Association Ping Yuen Resident Improvement Association

Tony GantnerGuang Wu-Chen235 Chestnut Street799 Pacific Ave

San Francisco, CA 94133 San Francisco, CA 94133

Presbyterian Church in Chinatown San Francisco Chinese Progressive Association

<u>David Lee</u> <u>Leon Chow</u>

925 Stockton Street1042 Grant Ave, 5th FloorSan Francisco, CA 94108San Francisco, CA 94133

San Francisco Planning and Urban Research South of Market Community Action Network

Association April Vernanocin
Stephen Taber 965 Mission St # 220
312 Sutter Street, Suite 500 San Francisco, CA 94103

San Francisco, CA 94108

<u>Visitacion Valley Agents Alliance</u> <u>Visitacion Valley Community Development</u>

Marlene TranCorporationSan Francisco, CAKen Nim

1099 Sunnydale Avenue San Francisco, CA 94134

Ellman, Burke, Hoffman & Johnson San Francisco Planning & Urban Research

James Andrew(SPUR)601 California Street, 19th FloorArt MichelSan Francisco, CA 941081520 6th Avenue

San Francisco, CA 94122

Market Street Association South Park Improvement Association

Carolyn DiamondCharles Segalas870 Market Street, Suite 4563 Los ConejosSan Francisco, CA 94102Orinda, CA 94563

Yerba Buena Alliance Grassroots Enterprise

Chi-Hsin Shao 1 David Chiu

30 Sutter Street, Suite 4681635 Clay Street Apt. 1San Francisco, CA 94104San Francisco, CA 94109

Campus Planning,Potrero BoostersUCSF Mission BayDick Millet

<u>Diane Wong</u>
3333 California Street, Suite 11

250 Connecticut Street #5
San Francisco, CA 94107

San Francisco, CA 94118

Bayview Hunters Point Project Area Visitacion Valley Planning Alliance

Committee (BVHP PAC)Fran MartinDorris M.Vincent186 Arleta Avenue1661 Palou AvenueSan Francisco, CA 94134

San Francisco, CA 94124

San Francisco County Transportation Authority Union Square Business Association

- Citizen Advisory CommitteeLeigh Ann BaughmanJackie Sachs323 Geary Street, Suite 7032698 California Street #404San Francisco, CA 94102

San Francisco, CA 94115

Union Square AssociationPlanning for EldersLinda MjellemMichael Kwok

323 Geary Street, Suite 408980 Howard Street, Apt. 406San Francisco, CA 94102San Francisco, CA 94103

San Francisco Tomorrow Residents of the Southeast Sector (ROSES)

Norman Rolfe
2233 Larkin Street

Pauline Peele
1578 Innes Street

San Francisco, CA 94109 San Francisco, CA 94124

Museum PARC, Yerba Buena Resident Chinese Chamber of Commerce

<u>Peter Hartman</u> <u>Rose Pak</u>

300 Third Street, #310730 Sacramento StreetSan Francisco, CA 94107San Francisco, CA 94108

Visitacion Valley Baptist ChurchRENEW SFSamson WongWells Whitney

61 Leland Avenue1308 Montgomery StreetSan Francisco, CA 94134San Francisco, CA 94133

# 11.5.4 OTHER NOTIFICATION

Two public meetings will be held to review findings of the SEIS/SEIR. Notification of these meetings was mailed to property owners and tenants within 300 feet of the Central Subway Corridor and to the general Central Subway mailing list.

# **APPENDICES**

- A. LIST OF PREPARERS
- B. NOTICE OF PREPARATION
- C. PROGRAMMATIC AGREEMENT WITH STATE HISTORIC PRESERVATION OFFICE (SHPO)

  2008 MEMORANDUM OF AGREEMENT
- D. FTA LETTER TRANSMITTING APE 2007 MAPS
  SHPO LETTER APPROVING APE 2007MAPS
  SHPO LETTER OF CONCURRENCE WITH FINDINGS OF EFFECT
- E. TRANSPORTATION BACKUP
- F. HISTORICAL ARCHITECTURAL RESOURCES
- G. HAZARDOUS MATERIALS BACKGROUND
- H. 2009 NEW STARTS COST EFFECTIVENESS
- I. MITIGATION MONITORING AND REPORTING PROGRAM
- J. <u>SECTION 4(F) "DE MINIMIS" CONCURRENCE LETTERS FROM RECREATION AND PARKS DEPARTMENT</u>
- K. SHADOW ANALYSIS, ALTERNATIVE 3B, CHINATOWN STATION

		A control of the cont
		MONTALA LA CONTRACTOR DE CONTR

# APPENDIX A LIST OF PREPARERS

# A. LIST OF PREPARERS

# FEDERAL TRANSIT ADMINISTRATION (FTA) REGION IX

201 Mission Street, Room 1650 San Francisco, CA 94105

> Ray Sukys Donna Turchie Renee Marler James Barr Alex Smith

# SAN FRANCISCO MUNICIPAL TRANSPORTATION AGENCY (MTA)

One South Van Ness Avenue San Francisco, CA 94103

John Funghi, Senior Project Program Manager Albert Hoe, Project Engineer
Bill Neilson, Project Engineer
David Greenaway, Environmental Liaison
Dan Rosen, Transit Analysis

#### CITY AND COUNTY OF SAN FRANCISCO PLANNING DEPARTMENT

Major Environmental Analysis (MEA) 1650 Mission St., Suite 400 San Francisco, CA 94102

> Paul Maltzer, Environmental Review Officer Joan A. Kugler, EIS/EIR Management and Oversight Bill Wycko, Transportation Randall Dean, Archaeology

Neighborhood Planning 1650 Mission St., Suite 400 San Francisco, CA 94103

> Tim Frye, Historic Architecture Ericka Jackson, Jim Miller, Sue Exline; SEIR Reviewers

# CITY ATTORNEYS OFFICE

City Hall, Room 235 1 Dr. Carlton B. Goodlett Place San Francisco, CA 94102

> Susan Cleveland-Knowles, Deputy City Attorney Audrey Williams Pearson, Deputy City Attorney

# SAN FRANCISCO DEPARTMENT OF PARKING AND TRAFFIC

One South Van Ness Avenue San Francisco, CA 94102

> Javad Mirabdal, Traffic Analysis Tony Young, Traffic Analysis Kevin Keck, Traffic Analysis Dustin White, Bicycle Analysis

#### SAN FRANCISCO RECREATION AND PARKS DEPARTMENT

McLaren Lodge 501 Stanyan Street San Francisco, CA 94117

Daniel LaForte, Park Planner

#### EIS/EIR CONSULTANTS

**EnviroTrans Solutions, Inc.** 1333 Broadway, Suite 300

Oakland, CA 94612

Rebecca Kohlstrand, SEIS/SEIR Manager

# **PB/WONG TEAM**

303 Second Street, 700 North San Francisco, CA 94107

Gary Griggs, Project Manager

Cliff Wong, Project Engineer

Sue Olive, Alternatives, Purpose and Need; Alternatives;

Community Resources

Marilyn Duffey, Environmental Lead, Visual Resources

Matt Fowler, Alternatives, Engineering, Construction Methods

Joe O'Carroll, Construction Costs

Mitch Fong, Geology, Hydrology

Steven Wolfe and Kevin Keller, Noise and Vibration

Ivy Edmonds-Hess, Air Quality, Energy

Tara Cok, Section 4(f)

Liz Fowler, Socioeconomics

Rob Malone, Land Use

Joe Castiglione, Travel Demand Forecasting

Jackie Mancuso, Graphics

Robert Jensen Mona Tamari, Architectural Simulations

Susan MacKenzie, Document Control

Terry Seaborn, Word Processing

Harriet Dietz, Outreach

Nia Crowder, Outreach

Betty Chau, Outreach

Robert Jansen, Architecture

# **LCW CONSULTING**

3990 20<sup>th</sup> Street San Francisco, CA 94114

> Luba Wyznyckyj, Traffic Analysis Jose Farran, Traffic and Travel Demand

# **GEOMATRIX**

2101 Webster Street Oakland, CA 94612

Peggy Peischl, Hazardous Materials

# **GARCIA AND ASSOCIATES**

2601 Mission Street, Suite 600 San Francisco, CA 94110

> Carole Denardo, Historic Properties Joe Drennan, Biology Carole Garcia

# SONOMA STATE UNIVERSITY, ANTHROPOLIGICAL STUDIES CENTER

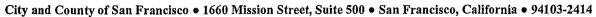
1801 E. Cotati Avenue Rohnert Park, CA 94928

> Adrian Praetzellis, Archaeology Michele Meyers

# APPENDIX B NOTICE OF PREPARATION

•
est () verskerste verst
TO PERSON NOW AND

# PLANNING DEPARTMENT





MAIN NUMBER (415) 558-6378 DIRECTOR'S OFFICE PHONE: 558-6411

4TH FLOOR FAX: 558-6426 ZONING ADMINISTRATOR PHONE: 558-6350

> 5TH FLOOR FAX: 558-6409

PLANNING INFORMATION PHONE: 558-6377

MAJOR ENVIRONMENTAL FAX: 558-599

COMMISSION CALENDAR INFO: 558-6422

INTERNET WEB SITE WWW.SFGOV.ORG/PLANNING

September 20, 2006

To: Responsible Agencies, Trustee Agencies, and Interested Parties

Important Please Read: This revised Notice of Preparation (NOP) is similar to a previous combined NOP and Notice of Scoping Meeting sent out in June 2005. The Scoping Meeting regarding the proposed project was held on June 21, 2005. This revised NOP is being sent out because: (1) a number of property owners said that they did not receive the June 2005 combined notice and (2) because the project description has changed (see below). Issuing this revised NOP with the current project description to the property owners, tenants and other interested persons, assures that everyone has received the required notice regarding preparation of a Supplemental EIS/EIR and is acquainted with the current description of the proposed project. Please be aware that the proposed project may affect your property. There will NOT be a second Scoping Meeting; however, there will be a series of five community meetings to describe the changes to the proposed project. (Dates and locations for these meetings are listed on the back of the notice). If you have comments on the content and/or scope of the proposed Draft Supplemental Environmental Impact Report, please send a written letter to Paul Maltzer, the Environmental Review Officer at the address above. The revised NOP is below.

# RE: CASE NO. 96.281E – CENTRAL SUBWAY, PHASE 2 OF THE THIRD STREET LIGHT RAIL PROJECT: NOTICE OF PREPARATION OF A SUPPLEMENTAL ENVIRONMENTAL IMPACT REPORT

A Notice of Preparation (NOP) of a Supplemental Environmental Impact Report (SEIR) for the above-referenced project, described below, has been issued by the Planning Department. Information regarding the environmental process for this project is available by contacting **Joan A.** Kugler, whom you may reach at (415) 575-6925 or at the above address. For questions about the Central Subway Project, sponsored by the San Francisco Municipal Transportation Agency (SFMTA), contact **John Funghi** at (415) 701-4299.

Project Description: The proposed project is the second phase of SFMTA's Third Street Light Rail Project. The Planning Commission certified both phases of the project in a joint FEIS/FEIR on December 3, 1998. In response to public input during and subsequent to the 2005 public scoping process, SFMTA has created an additional alternative, the Fourth/Stockton Alignment Option B. As part of the SEIR, SFMTA will be evaluating potential changes to the 1998 FEIS/FEIR Alternative including: changes to the number and location of subway stations, the use of off-street station entries, the provision for ventilation shafts, and the use of a barrier type fare collection system. SFMTA is also proposing two options for a Fourth/Stockton Alignment running exclusively on Fourth Street, south of Market. It would operate on the surface of Fourth Street, from King Street north, to a double track portal between Townsend and Brannan Streets (Option A) or between Bryant and Harrison Streets (Option B) where it would go underground and operate in both directions along Fourth Street (south of Market) and Stockton Street (north of Market) to a terminus in the vicinity of Stockton and Jackson Streets in Chinatown. The depth of the tunnel at subway stations would range from approximately 60 feet to 100 feet. The new alignment would reduce transit trip time, surface traffic and parking impacts along Third Street, along with construction impacts and duration when compared to the 1998 FEIS/FEIR project.

Under the Fourth/Stockton Alignment, the number of subway stations would be reduced from four to three and the surface station at Third/King Streets would be eliminated. Option B would add an additional surface station on Fourth between Bryant and Brannan Streets. In both options, the Moscone Station would be located between Howard and Folsom, with entrances to the north in the sidewalks and to the south in property that would be acquired and made available for Transit Oriented Development. The Market Street and Union Square subway stations would be combined at one location on Stockton between Geary and Ellis Streets, with connections to the

north in the Union Square plaza and connections to the south using the Powell Station entrances to the BART/Muni Market Street Subway. The station in Chinatown would be located in the vicinity of Stockton and Clay Streets in Option A and in the vicinity of Stockton and Washington Streets in Option B, with proposed offstreet entrances in property to be acquired by SFMTA. The Chinatown Station and Moscone Station subway entries would also accommodate above ground vent shaft structures that are necessary for emergency ventilation. For the Union Square/Market Street Station, these vent shafts would be integrated into the east terrace of Union Square in Option A and in the Ellis/O'Farrell Garage in Option B. The Fourth/Stockton Alignment would include a construction variant to extend the running tunnels another 2,000 feet north of the Chinatown Station to facilitate construction and provide for a future extension to North Beach. Other proposed changes include the use of Tunnel Boring Machine technology to reduce surface impacts and construction time, and the introduction of a barrier type fare collection system now required by SFMTA in subway operations. The SEIR will also update the project operating plan, including car requirements.

These Project Changes May Have A Significant Effect On The Environment. The Planning Department has determined that a Supplemental EIR (SEIR) must be prepared for the proposed project prior to any final decision regarding whether to approve project changes. This determination is based upon the criteria of the Guidelines of the State Secretary for Resources, Sections 15063 (Initial Study), 15064 (Determining Significant Effect), and 15065 (Mandatory Findings of Significance). The Federal Transit Administration has also determined that a Supplemental Environmental Impact Statement (SEIS) must be prepared and a joint document will be issued. The purpose of the SEIS/SEIR is to provide information about potential significant physical environmental effects of the revised project that were not previously presented, to update the environmental setting as required, to identify possible ways to minimize the significant project effects, and to describe and analyze possible alternatives to the proposed project. Preparation of an NOP or environmental document does not indicate a decision by the City to approve or to disapprove the project changes. However, prior to making any such decision, the decision makers must review and consider the information contained in the environmental document.

Probable Project Environmental Impacts: The revised project would need to be analyzed for potential land use, air quality, noise, transportation, biology, hydrology, visual, geology, hazardous materials, cultural resources, and construction impacts. The Fourth/Stockton Street Alignment Options A and B and the North Beach construction tunnel variant would affect buildings not previously evaluated for historic, land use, noise, vibration, visual and construction impacts. The proposed acquisition of property to accommodate Central Subway station entries and ventilation shafts outside the public right-of-way could have visual, neighborhood, land use, noise, vibration, cultural resources, and construction impacts. At Chinatown and Moscone Stations the acquisition of property would require business and residential relocation and create opportunities for Transit Oriented Development. At the Union Square/Market Street Station the provision of an entry in Union Square would require an analysis (Section 4(f) federal evaluation) of the impact of the project on a public park.

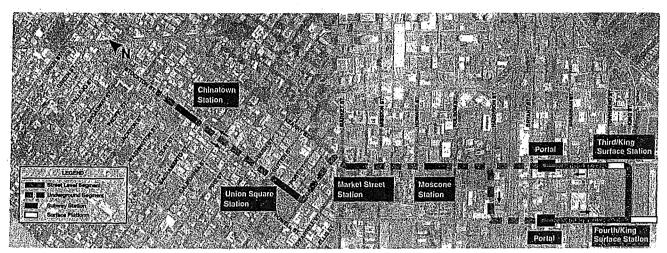
The SEIS/SEIR will analyze the proposed project changes described above relative to the original Central Subway project cleared in the 1998 Final EIS/EIR. The original FEIS/FEIR project included a shallow subway crossing above the Muni/BART tunnels at Third and Market Streets, and single-track portals between Brannan and Bryant Streets on Third and Fourth Streets. The SEIS/SEIR will also evaluate a No Project Alternative, which would include the newly completed Third Street Light Rail Initial Operating Segment and associated bus changes.

Written comments on the scope and content of the future Supplemental EIS/EIR should be sent to Paul Maltzer, Environmental Review Officer, San Francisco Planning Department, 1660 Mission Street, Suite 500, San Francisco, CA 94103. Comments are due to Mr. Maltzer by November 10, 2006.

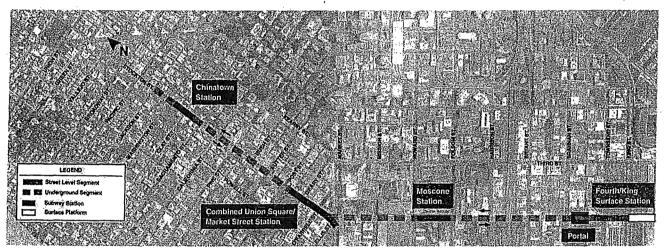
Documents relating to the proposed project are available for review, by appointment, at the Planning Department's Major Environmental Analysis office, 30 Van Ness Avenue, Suite 4150. Please call Joan A. Kugler at (415) 575-6925 for an appointment. Documents can also be viewed at the SFMTA Web Site: <a href="https://www.sfmta.com/central">www.sfmta.com/central</a>.

If you have questions concerning environmental review of the proposed project or would like to be placed on the environmental mailing list, please contact Joan A. Kugler at (415) 575-6925 or in writing at the address above.

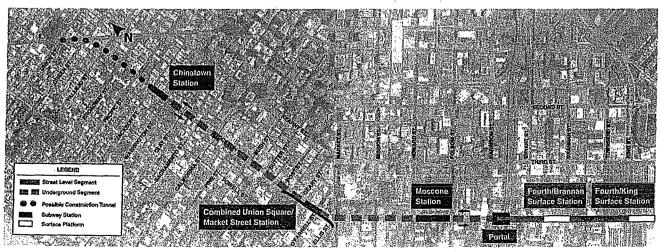
# **Central Subway Alignments**



1998 FEIS/FEIR Alignment



Proposed Fourth/Stockton Alignment (Option A LPA)



Proposed Fourth/Stockton Alignment (Option B Modified LPA)

# **Upcoming Central Subway Meetings**

# **CHINATOWN MEETING**

Tuesday, October 17, 2006 (6:30 - 8:30 pm)

Gordon J. Lau Elementary School
Multipurpose Room
950 Clay Street (between Stockton and Powell)

# UNION SQUARE/DOWNTOWN MEETING

Tuesday, October 24, 2006 (6:30 - 8:30 pm)

**SPUR** 

312 Sutter Street, 5th Floor (between Stockton and Grant)

#### NORTH BEACH MEETING

Thursday, October 19, 2006 (6:30 - 8:30 pm)

Jean Parker Elementary School Multipurpose Room 840 Broadway (between Powell and Mason)

# SOUTH OF MARKET MEETING

Thursday, October 26, 2006 (6:30 - 8:30 pm)

Salvation Army, Yerba Buena Corps

360 Fourth Street (between Harrison and Folsom)

# CENTRAL SUBWAY COMMUNITY ADVISORY GROUP MEETING

Wednesday, November 1, 2006 (6:30 - 8:30 pm)

SF Municipal Transportation Agency 1 South Van Ness, 3<sup>rd</sup> Floor Main Conference Room (corner of Market Street)



PRESORTED FIRST-CLASS MAIL U.S. POSTAGE PAID SAN FRANCISCO, CA PERMIT NO. 925

#### **HOW TO REACH US**

### PLANNING DEPARTMENT FOR ENVIRONMENTAL QUESTIONS:

Joan A. Kugler
Planning Department

1660 Mission Street, Suite 500 San Francisco, CA 94103

Phone: (415) 575-6925

Email: jakugler-planning@sbcglobal.net

# SFMTA FOR PROJECT DESIGN QUESTIONS:

John Funghi

Municipal Transportation Agency 1 South Van Ness, 3rd Floor

San Francisco, CA 94103

Phone: (415) 701-4299

Email: central.subway@sfmta.com

Website: www.sfmta.com/central Project Info: (415) 701-4371





#### PLANNING DEPARTMENT

City and County of San Francisco • 1660 Mission Street, Suite 500 • San Francisco, California • 94103-2414

MAIN NUMBER (415) 558-6378 DIRECTOR'S OFFICE PHONE: 558-6411 4TH FLOOR FAX: 558-6426 ZONING ADMINISTRATOR
• PHONE: 558-6350

5TH FLOOR
FAX: 558-6409

PLANNING INFORMATION PHONE: 558-6377 MAJOR ENVIRONMENTAL FAX: 558-5991 COMMISSION CALENDAR INFO: 558-6422 INTERNET WEB SITE WWW.SFGOV.ORG/PLANNING

June 3, 2005

To Responsible Agencies, Trustee Agencies, and Interested Parties:

RE: CASE NO. 96.281E – CENTRAL SUBWAY PHASE 2 OF THE THIRD STREET LIGHT RAIL PROJECT NOTICE OF PREPARATION OF A SUPPLEMENTAL ENVIRONMENTAL IMPACT REPORT AND NOTICE OF PUBLIC SCOPING MEETING

A Notice of Preparation (NOP) of a Supplemental Environmental Impact Report (SEIR) and a Notice of Public Scoping Meeting for the above-referenced project, described below, has been issued by the Planning Department. The NOP/Notice of Public Scoping Meeting is either attached or is available upon request from **Joan A. Kugler**, whom you may reach at (415) 558-5983 or at the above address. The NOP/Notice of Public Scoping Meetings will also be available on-line at <a href="https://www.sfmuni.com/central">www.sfmuni.com/central</a>, by approximately June 7. For questions about the Central Subway Project, sponsored by the San Francisco Municipal Railway, contact John Thomas at (415) 554-0719

Project Description: The proposed project is the second phase of Muni's Third Street Light Rail Project. The Planning Commission certified both phases of the project in a joint FEIS/FEIR on December 3, 1998. In response to public input, Muni is evaluating potential changes to the rail alignment between Fourth/King Streets and Stockton/Geary Streets, the number and location of subway stations, the use of off-street station entries, the provision for ventilation shafts, the use of a barrier type fare collection system, and the use of deep tunneling construction methods. Rather than operating on both Third and Fourth Streets south of Market Street, Muni is proposing a new alignment exclusively on Fourth Street. It would operate on the surface of Fourth Street, from King Street north, to a double track portal between Townsend and Brannan Streets where it would go underground and operate in both directions along Fourth Street (south of Market) and Stockton Street (north of Market) to a terminus in the vicinity of Stockton and Clay Streets in Chinatown. The depth of the tunnel at subway stations ranges from approximately 60 feet to 100 feet. The new alignment would reduce transit trip time, surface traffic and parking impacts along Third Street, construction duration and overall project cost when compared to the original EIS/EIR project.

The number of subway stations would be reduced from four to three and the surface station at Third/King Streets would be eliminated. The Moscone Station is proposed on Fourth Streets at several possible locations. The Base Case would be located between Howard and Folsom, with an entrance to the north in a public plaza and to the south in property that would be acquired and made available for Transit Oriented Development. One option would locate the station between Folsom and Harrison Streets. Another option would add an additional subway station on Fourth between Bryant and Brannan in combination with the Base Case Moscone Station location. The Market Street and Union Square subway stations would be combined at one location on Stockton between Geary and O'Farrell Streets, with connections to the north in the Union Square plaza and connections to the south using the Powell Street Station entrances to the BART/Muni Market Street Subway. The station in Chinatown would be located in the vicinity of Stockton/Clay Streets, with proposed off-street entrances in property to be acquired by Muni. The Chinatown and Moscone subway entries would also accommodate aboveground vent shaft structures that are necessary for emergency ventilation. At Union Square these vent shafts would be integrated into the east terrace of the square. Other proposed changes include the use of Tunnel Boring Machine technology to reduce surface impacts and construction time, and the introduction of a barrier type fare collection system now

required by Muni in subway operations. The SEIR will also update the project operating plan, including car requirements.

These Project Changes May Have A Significant Effect On The Environment. The Planning Department has determined that a Supplemental EIR (SEIR) must be prepared for the proposed project prior to any final decision regarding whether to approve project changes. This determination is based upon the criteria of the Guidelines of the State Secretary for Resources, Sections 15063 (Initial Study), 15064 (Determining Significant Effect), and 15065 (Mandatory Findings of Significance). The Federal Transit Administration has also determined that a Supplemental Environmental Impact Statement (SEIS) must be prepared and a joint document will be issued. The purpose of the SEIS/SEIR is to provide information that was not previously provided about potential significant physical environmental effects of the revised project, to update the environmental setting as required, to identify possible ways to minimize the significant project effects, and to describe and analyze possible alternatives to the proposed project. Preparation of an NOP or environmental document does not indicate a decision by the City to approve or to disapprove the project changes. However, prior to making any such decision, the decision makers must review and consider the information contained in the environmental document.

Probable Project Environmental Impacts: The revised project would need to be analyzed for potential land use, air quality, noise, traffic, visual, geology, hazardous materials, historical resources, and construction impacts. The Fourth/Stockton Street alignment, with a double track portal between Townsend and Brannan Streets, would affect buildings not previously evaluated for historic, land use, noise, vibration, visual and construction impacts. The proposed acquisition of property to accommodate Central Subway station entries and ventilation shafts outside the public right-of-way would have visual, neighborhood, land use, noise, vibration, and construction impacts. At Chinatown and Moscone Stations the acquisition of property would require business and residential relocation and create opportunities for transit oriented development. At the Union Square/Market Street Station the provision of an entry in Union Square would require an analysis (Section 4(f) federal evaluation) of the impact of the project on a public park.

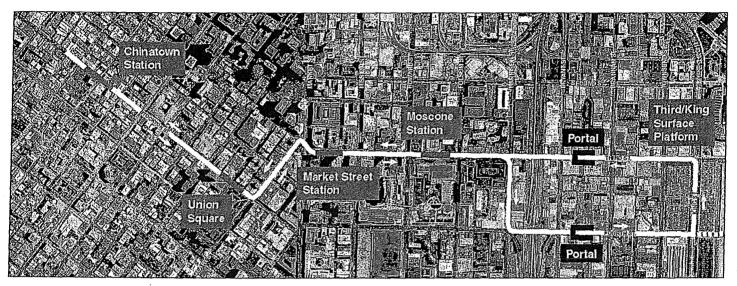
The SEIS/SEIR will analyze the proposed project changes described above relative to the original Central Subway project cleared in the 1998 Final EIS/EIR. The original FEIS/FEIR project included a shallow subway crossing above the Muni/BART tunnels at Third and Market Streets, and single-track portals between Brannan and Bryant Streets on Third and Fourth Streets. The SEIS/SEIR will also evaluate a No Project Alternative, which would include the newly completed Third Street Light Rail Initial Operating Segment and associated bus changes.

The Planning Department will hold one (1) **PUBLIC SCOPING MEETING**, at the time and location indicated in the NOP/Notice of Public Scoping Meeting. The purpose of this meeting is to receive oral comments to assist the Planning Department in reviewing the scope and content of the environmental impact analysis and information to be contained in the SEIR for the project. Written comments will also be accepted at this meeting and until the close of business on **July 13, 2005**. Written comments should be sent to Paul Maltzer, San Francisco Planning Department, 1660 Mission Street, Suite 500, San Francisco, CA 94103.


Documents relating to the proposed project are available for review, by appointment, at the Planning Department's Major Environmental Analysis office, 30 Van Ness Avenue, Suite 4150. Please call Joan A. Kugler at (415) 558-5983. Documents can also be viewed at Muni's Web Site: <a href="www.sfmuni.com/central">www.sfmuni.com/central</a>.

If you work for an agency that is a responsible or a trustee agency, we need to know the views of your agency as to the scope and content of the environmental information that is relevant to your agency's statutory responsibilities in connection with the proposed project. Your agency may need to use the SEIR when considering a permit or other approval for this project. We will also need the name of the contact person for you agency. If you have questions concerning environmental review of the proposed project, please contact Joan A. Kugler at (415) 558-5983.

# **Central Subway Alignment Options**



Original EIS/EIR Third/Fourth Street Alignment



Proposed Fourth/Stockton Street Alignment

# Notice of Public Scoping Meeting for the Central Subway Supplemental Environmental Impact Report

Date: June 21, 2005

Time: 6:30 PM to 8:30 PM

Place: PG&E Pacific Energy Center, 851 Howard Street (between Fourth and Fifth Streets)

The Planning Department of the City and County of San Francisco and the Municipal Railway are hosting a Public Scoping Meeting for the Central Subway Project. The purpose of the meeting is to solicit public input on the potential environmental effects of proposed project changes described in the attached Notice of Preparation. The meeting will satisfy criteria of the State of California Public Resources code 21083.9 and the California Environmental Quality Act (CEQA) Guidelines Section 15206.

Note: The meeting facilities are wheelchair accessible. Individuals who will need special assistance, such as listening enhancements or sign language interpreters, should request those services by calling 415-554-1803 (for relay assistance, call California Relay service) 72 hours prior to the public workshop.



PRESORTED FIRST-CLASS MAIL U.S. POSTAGE PAID

> San Francisco, CA Permit No. 4

#### **HOWTO REACH US**

PLANNING DEPARTMENT FOR ENVIRONMENTAL QUESTIONS:

Joan A. Kugler Planning Department 1660 Mission Street, Suite 500 San Francisco, CA 94103 Phone: 415-558-5983

Planning Department Email: joan.kugler@sfgov.org

**MUNI FOR PROJECT DESIGN QUESTIONS:** 

John Thomas Muni Third Street Light Rail 1145 Market Street, 5th Floor San Francisco, CA 94103 Phone: 415-554-0719

Project Email: central.subway@sfmta.com

Muni Web Page: http://www.sfmuni.com/central Muni Third Street Project Hotline: (415) 703-6655



# APPENDIX C PROGRAMMATIC AGREEMENT WITH STATE HISTORIC PRESERVATION OFFICE (SHPO) 2008 MEMORANDUM OF AGREEMENT

#### **PEFFICE OF HISTORIC PRESERVATION**

ARTMENT OF PARKS AND RECREATION

JOX 942896 ACRAMENTO 94296-0001 J16) 653-6624 AX: (916) 653-9824



\* 79913

October 9, 1998

REPLY TO:

FTA980703A

Robert Hom, Director
Office of Planning and Program Development
Federal Transit Administration
Region IX
201 Mission Street
SAN FRANCISCO CA 94105-1839

Re: MUNI Third Street Light Rail EIS/EIR Finding of No Adverse Effect Report, San Francisco, San Francisco County.

Dear Mr. Hom:

Thank you for submitting to our office your October 8, 1998 letter and supporting documentation regarding the Finding of No Adverse Effect (FONAE) documentation for the proposed extension of the San Francisco Municipal Railway (MUNI) Third Street Light Rail project in San Francisco, San Francisco County. The project will involve the construction an Initial Operating Segment (ISO) - Phase I consisting of a construction of a surface light rail system, and a potential New Central Subway - Phase II which will be a 1.75 mile subsurface tunnel that will begin north of King Street and extend to a terminus at Stockton and Clay Streets. The entire extension, if constructed, will serve the area running south from the downtown area to the Bayview-Hunters Point community. The Draft Environmental Impact Statement/Draft Environmental Impact Report (DEIS/DEIR) considered three alternatives for the MUNI light rail project. The San Francisco Public Transportation Commission (Commission) selected the bi-directional design option over the Fourth Street Bridge as the Locally Preferred Alternative for the Initial Operating Segment (IOS) - Phase I portion of the project. The Fourth Street Bridge has been determined, by consensus, to be eligible for inclusion on the National Register of Historic Places (NRHP). This eliminated from consideration the use of the Third Street Bridge as a directional alternative for the proposed project.

In accordance with 36 CFR 800, regulations implementing Section 106 of the National Historic Preservation Act, we have reviewed the DEIS/DEIR for information regarding the effects of the IOS - Phase I/New Central Subway - Phase II project on the 4<sup>th</sup> Street Bridge and on potential archaeological properties that may be affected as a result of a the potential New Central Subway. Funding for the second phase of the project, and its feasibility as a viable alternative, have not been established at this time. However, the I

effect the New Central Subway could have on historic resources prompts us to request your consideration of the development of a programmatic agreement (PA), in consultation with our office, that would outline the process and procedures by which any potential historic properties would be treated in the event of their discovery. We have reviewed an initial draft of the PA and request that the following language be inserted into the text:

# PROGRAMMATIC AGREEMENT AMONG THE FEDERAL TRANSIT ADMINISTRATION THE CALIFORNIA HISTORIC PRESERVATION OFFICER AND

THE ADVISORY COUNCIL ON HISTORIC PRESERVATION FOR THE CONSTRUCTION OF THE THIRD STREET LIGHT RAIL/ NEW CENTRAL SUBWAY SAN FRANCISCO, CALIFORNIA

WHEREAS, the Federal Transit Administration (FTA) has determined that construction of the of the Third Street Light Rail Project [Initial Operating Segment (IOS) – Phase I/New Central Subway (NCS) – Phase II] (Undertaking) may have an effect on the 4<sup>th</sup> Street Bridge and may have an effect on archeological properties potentially eligible for inclusion on the National Register of Historic Places (NRHP), and has consulted with the California State Historic Preservation Officer (SHPO) and the Advisory Council on Historic Preservation (Council) pursuant to 36 CFR 800.13 of the regulations implementing Section 106 of the National Historic Preservation Act (NHPA) (16 U.S.C. 470f); and

WHEREAS, the consulting parties to this Programmatic Agreement (PA) agree that although construction of the IOS-Phase I of the Undertaking will have an effect on the 4<sup>th</sup> Street Bridge, this effect will not be adverse; and

WHEREAS, the signatories agree that any archeological resources found during construction that are determined eligible for inclusion in the NRHP are likely to be important primarily for their data recovery potential and would be difficult to preserve in place; and

WHEREAS, upon full execution of this PA, the San Francisco Municipal Railway (MUNI), which has participated in this consultation and has been invited to concur in this PA, will administer the Undertaking under the authority of FTA; and

WHEREAS, the San Francisco Planning Department has participated in this consultation and has been invited to concur in the PA;

NOW, THEREFORE, the FTA, the SHPO, and the Council agree that upon FTA's decision to proceed with either phase of the Undertaking, the FTA shall ensure that the following stipulations are implemented as indicated below, in order to take into account the effects of the Undertaking on historic properties.

#### **Stipulations**

FTA shall ensure that the following stipulations are carried out:

The following stipulation applies only to the IOS phase of the Undertaking, if implemented:

I. IOS

The only historic property affected by the IOS phase of the Undertaking is the Fourth Street Bridge. The signatories agree that the proposed design of the IOS will not adversely affect the Bridge and that no further actions that would

take this effect into account are necessary.

The following stipulations apply only to the NCS phase of the Undertaking, if implemented:

#### II. Research Design Treatment Plan and Implementation

- 1. A comprehensive archival Research Design-Treatment Plan (RD-TP) shall be developed by a consultant retained by MUNI. Based on information described in the Final Environmental Impact Statement/Environmental Impact Report (FEIS/FEIR) 1998, and information in the Archeological Resources Investigation for the Third Street Light Rail Project, October 1997, by Jan M. Hupman and David Chavez, two recorded archaeological sites (CA-SFr-114 and CA-SFr-2) and seven sections of the New Central Subway require pre-construction subsurface testing. The RD-TP shall describe the specific field methodologies and testing locations within the Area of Potential Effect (APE) in accordance with Treatment of Archaeological Properties: A Handbook (ACHP 1990) and Archaeology and Historic Preservation: the Secretary of the Interior's Standards and Guidelines (48FR 44716-44742).
- a. Supplemental archival research will be completed by MUNI's consultant in order to obtain adequate information for the development of the historic context and prediction of potentially historic archaeological properties that may be present within the APE of the NCS. This supplemental research will augment and complete the historic context and type of property information that was developed in those documents. The archival research will include, at a minimum, block and parcel-specific research using documents such as the U.S. Census, historic maps, city directories, and tax and real estate records.
- b. The RD-TP describes the specific field methodologies to be utilized, including procedures to be followed if prehistoric archaeological resources are encountered. The RD-TP shall meet the Secretary of the Interior's Standards and Guidelines for Archaeology and Historic Preservation (48 FR 44716-44740), take into account the Council's publication, *Treatment of Archaeological Properties: A Handbook* (Advisory Council on Historic Preservation 1980) as well as standards and guidelines established by the SHPO.
- c. Upon completion in draft form, MUNI will submit the RD-TP to all other parties to this PA for a fifteen (15) working day review period. MUNI will incorporate any comments received during this review period into the final RD-TP. If any party fails to submit their comments within fifteen (15) working days or receipt, MUNI shall assume that party's concurrence with the draft RD-TP.
- Archaeological monitoring during Construction of the New Central Subway shall be conducted for four locations:
  - On Stockton Street, between Washington and Clay Streets and between Clay and Sacramento Streets, where unidentified circa 1850 wood-framed structures once stood;
  - Third Street, between market and Mission Streets, where Happy Valley 49er Camp remains could be present;
     and
  - The crossover, between Third and Fourth Streets, immediately south of Harrison Street, where features, deposits, and artifacts associated with post-1850s commercial and residential use of the area may exist.
- 3. All activities regarding history and archaeology that are carried out pursuant to this section of the PA shall be carried out by or under the direct supervision of a person or persons who meet or exceed the "Secretary of the Interior's Professional Qualifications Standards" in these disciplines.
- 4. If at any time during implementation of the RD-TP or of the NCS, archaeological resources are encountered, which MUNI or its consultant, in consultation with the San Francisco Planning department, determines do not possess enough integrity to qualify for inclusion in the NRHP, FTA will promptly notify the SHPO of its determination and at its discretion, may terminate any further consideration of such resources.
- 5. If at any time during implementation of the NCS archaeological remains are encountered which MUNI and the San Francisco Planning department determine possess integrity, MUNI will evaluate the remains using the

NRHP Criteria of Eligibility established in the RD-TP. The identification, evaluation and treatment phases will be integrated into a single operation consistent with the RD-TP. When archaeological deposits are determined eligible, MUNI will notify FTA and SHPO of the determination and then proceed with treatment I accordance with the RD-TP. All archaeological material appropriate for curation as determined by MUNI and its consultant, in consultation with the SHPO, shall be placed with and appropriate local repository, if feasible.

G: Upon completion of field investigations, comprehensive technical reports resulting from implementation of the RD-TP and from the treatment of resources not specifically addressed in the RD-TP (if any are encountered) shall be prepared that integrate the important archaeological data recovered through excavation with the information gathered through archival research, and address relevant research considerations. MUNI shall ensure that all technical reports prepared pursuant to this PA are provided to the consulting parties and shall ensure that all such reports meet the published standards of the California Office of Historic Preservation, specifically Preservation Planning Bulletin Number 4(a), "Archaeological Resources Management Reports (ARMR): Recommended Contents and Format" (December 1989). Reports will be submitted in draft form by MUNI to FTA, the San Francisco Planning Department and the SHPO for a review period not to exceed fifteen (15) working days. Any comments received during this time frame will be incorporated into final reports by MUNI or its consultant. MUNI or its consultant will ensure that all reports are responsive to the "Secretary of the Interior's Standards and Guidelines for Archaeological Documentation" (48 FR 44734-37) and to relevant SHPO publications. Upon completion, copies of all final reports will be provided to the SHPO, the Council, FTA, and others identified in the RD-TP.

#### III. Confidentiality

Confidentiality regarding the nature and location of any archaeological sites in this PA shall be maintained on a "need to know" basis limited to appropriate personnel and consultants of the FTA, MUNI, the San Francisco Planning Department, the SHPO and the Council involved in the planning, reviewing and implementing of this PA consistent with Section 304 of the NHPA.

The following stipulations apply to both phases of the Undertaking, if implemented:

#### IV. Amendment or Addendum to this Agreement

Any party to the PA may request that it be amended or recommend an addendum, whereupon the parties shall consult to consider such amendment or addendum. Any amendment or addendum shall be executed in the same manner as the original PA.

#### V. Dispute Resolution

Unless otherwise specified in this PA, should any party object within thirty (30) days to actions pursuant to this PA, FTA shall consult with the objecting party to resolve the objection. If FTA determines that the objections cannot be resolved, FTA shall forward all documentation relevant to the dispute to the Council. Within thirty (30) days after receipt of all pertinent documentation, the Council will either:

- a) provide the FTA with recommendations, which FTA will take into account in reaching a final decision regarding the dispute; or
- b) Notify the FTA that it will comment pursuant to 36 CFR 800.6(b), and proceed to comment. Any Council comment provided in response to such a request will be taken into account by FTA in accordance with 36 CFR 800.6(c)(2) with reference to the subject of the dispute.

Any recommendation or comments provided by the Council will be understood to pertain only to the subject of the dispute; FTA's responsibility to carry out all actions under the PA that are not the subject of the dispute will remain unchanged.

#### VI. Public Objection

At any time during the implementation of the measures stipulated in this PA, should an objection to any such measure or its manner or implementation be raised by a member of the public, FTA shall take the objection into account and consult as needed with the objecting party, the SHPO and the Council to resolve the objection.

#### VII. Termination of this Programmatic Agreement

- (A) If the FTA determines that it cannot implement the terms of this PA or if the SHPO or the Council determines that the PA is not being properly implemented, the FTA, the SHPO or the Council may propose to the other consulting parties that this Programmatic Agreement be terminated.
- (B) The party proposing to terminate this PA shall notify all consulting parties to this explaining the reasons for termination and affording them at least 30 calendar days, but not more than 60 calendar days, to consult and seek alternatives to termination.
- (C) Should such consultation fail and the PA be terminated, the FTA shall either:
  - (1) Consult in accordance with Section 106 o the NHPA to develop a new PA; or
  - (2) Request the comments of the Council in accordance with Section 106 of the NHPA.

Execution of this Programmatic Agreement and implementation of its terms evidence that the FTA has afforded the Council an opportunity to comment on the Undertaking, and on the Undertaking's effects on historic properties, and that the FTA has taken into account the effects of the Undertaking on historic properties.

Please insert the aforementioned text into the body of your PA and re-submit to our office for review and/or signature.

Thank you again for seeking our comments on your project. If you have any questions, please contact staff historian Clarence Caesar at (916) 653-8902.

Sincerely,

Daniel Abeyta, Acting

State Historic Preservation Officer

#### PROGRAMMATIC AGREEMENT

## Pursuant to Section 106 of the National Historic Preservation Act of 1966

The following Programmatic Agreement has been reviewed and tentatively agreed to by the Federal Transit Administration and the California State Historic Preservation Officer, two of the parties that will sign the document, and the San Francisco Municipal Railway and the San Francisco Planning Department. Subsequent review and agreement will be requested from the Advisory Council on Historic Preservation, the third signatory of the document. The Programmatic Agreement, which is presently being circulated for signature by all parties, will be signed prior to the Record of Decision for this project.

# PROGRAMMATIC AGREEMENT AMONG THE FEDERAL TRANSIT ADMINISTRATION, THE CALIFORNIA STATE HISTORIC PRESERVATION OFFICER, AND

THE ADVISORY COUNCIL ON HISTORIC PRESERVATION
FOR THE CONSTRUCTION OF THE THIRD STREET LIGHT RAIL/
NEW CENTRAL SUBWAY PROJECT
SAN FRANCISCO, CALIFORNIA

WHEREAS, the Federal Transit Administration (FTA) has determined that construction of the Third Street Light Rail Project [Initial Operating Segment (IOS)- Phase I and the New Central Subway (NCS)- Phase II] (Undertaking) may have an effect on the 4<sup>th</sup> Street Bridge and may have an effect on archaeological properties potentially eligible for inclusion on the National Register of Historic Places (NRHP), and has consulted with the California State Historic Preservation Officer (SHPO) and the Advisory Council on Historic Preservation (Council) pursuant to 36 CFR Part 800.13 of the regulations implementing Section 106 of the National Historic Preservation Act (NHPA)(16 U.S.C. 470f); and

WHEREAS, the consulting parties to this Programmatic Agreement (PA) agree that construction of the IOS-Phase I of the Undertaking will not have an adverse effect on the historic character of the 4<sup>th</sup> Street Bridge; and

WHEREAS, the signatories agree that any archaeological resources found during construction of the Undertaking that are determined eligible by SHPO for inclusion in the NRHP are likely to be important primarily for their data recovery potential and would be difficult to preserve in place; and

WHEREAS, upon full execution of this PA, the San Francisco Municipal Railway (MUNI), which has participated in this consultation, will administer the Undertaking under the authority of FTA; and

WHEREAS, the San Francisco Planning Department has participated in this consultation in the PA, and whereas, MUNI and the San Francisco Planning Department have concurred in the terms and conditions of this PA;

NOW, THEREFORE, the FTA, the SHPO, and the Council agree that upon FTA's decision to proceed with either Phase of the Undertaking, the FTA shall ensure that the following stipulations are implemented, as indicated below, in order to take into account the effects of the Undertaking on historic properties.

#### **Stipulations**

FTA shall ensure that the following stipulations are carried out:

The following stipulation applies only to the IOS Phase of the Undertaking, if implemented;

#### I. Initial Operating Segment-IOS

The only historic property affected by the IOS Phase of the Undertaking is the Fourth Street Bridge. The signatories agree that the proposed design of the IOS will not adversely affect the Bridge and that no further actions that would take this effect into account are necessary.

Third Street Light Rail Project

Programmatic Agreement

November, 1998

The following stipulations apply only to the New Central Subway (NCS) Phase of the Undertaking, if implemented:

- II. Research Design-Treatment Plan and Implementation
- 1. A comprehensive archival Research Design-Treatment Plan (RD-TP) shall be developed by a consultant retained by MUNI. Based on information described in the Final Environmental Impact Statement/Environmental Impact Report (FEIS/ FEIR) 1998, and information in the Archaeological Resources Investigation for the Third Street Light Rail Project, October 1997, by Jan M. Hupman and David Chavez, two recorded archaeological sites (CA-SFr-114 and CA-SFr-2) and seven sections of the New Central Subway require pre-construction subsurface testing for archaeological remnants. The RD-TP shall describe the specific field methodologies and testing locations within the Area of Potential Effect (APE) in accordance with Treatment of Archaeological Properties: A Handbook (ACHP 1990) and Archaeology and Historic Preservation: the Secretary of the Interior's Standards and Guidelines, (48 FR 44716-44742).
  - a. Supplemental archival research will be completed by MUNI's consultant in order to obtain adequate information for the development of the historic context and prediction of potentially historic archaeological properties that may be present within the APE of the NCS. This supplemental research will augment and complete the historic context and type of property information that was developed in these documents. The archival research will include, at a minimum, block and parcel-specific research using documents such as the U.S. Census, historic maps, City directories, and tax and real estate records.
  - b. The RD-TP will describe the specific field methodologies to be utilized, including procedures to be followed if prehistoric archaeological resources are encountered. The RD-TP shall meet the Secretary of the Interior's Standards and Guidelines for Archaeology and Historic Preservation (48 FR 44716-44740), take into account the Council's publication, Treatment of Archaeological Properties: A Handbook (Advisory Council on Historic Preservation 1980) as well as standards and guidelines established by the SHPO.
  - c. Upon completion in draft form, MUNI will submit the RD-TP to all other parties to this PA for a fifteen (15) working day review period. MUNI will incorporate any comments received during this review period into the final RD-TP. In any party fails to submit their comments within fifteen (15) working days or receipt, MUNI shall assume that party's concurrence with the draft RD-TP.
- Archaeological Monitoring during construction of the New Central Subway shall be conducted for four locations:
  - On Stockton Street, between Washington and Clay Streets, where unidentified circa 1850 wood-framed structures once stood;
- On Stockton Street, between Clay and Sacramento Streets, where unidentified circa 1850 wood-framed structures once stood;
- Third Street, between Market and Mission Streets, where Happy Valley 49er Camp remains could be present; and
- The crossover, between Third and Fourth Streets, immediately south of Harrison Street, where features, deposits, and artifacts associated with post-1850s commercial and residential use of the area may exist.

Third Street Light Rail Project Programmatic Agreement November, 1998

- All activities regarding history and archaeology that are carried out pursuant to this section of the PA shall be carried out by or under the direct supervision of a person or persons who meet or exceed the "Secretary of Interior's Professional Qualification Standards" in these disciplines.
- 4. If at any time during implementation of the RD-TP or of the NCS, archaeological resources are encountered, which MUNI or its consultant, in consultation with the San Francisco Planning Department, determines do not possess enough integrity to qualify for inclusion in the NRHP, FTA will promptly notify the SHPO of its determination and at its discretion, may terminate any further consideration of such resources.
- 5. If at any time during implementation of the NCS archaeological remains are encountered which MUNI and the San Francisco Planning Department determine possess integrity, MUNI will evaluate the remains using the NRHP Criteria of Eligibility established in the RD-TP. The identification, evaluation and treatment Phases will be integrated into a single operation consistent with the RD-TP. When archaeological deposits are determined eligible, MUNI will notify FTA and the SHPO of the determination and then proceed with treatment in accordance with the RD-TP. All archaeological material appropriate for curation as determined by MUNI and its consultant, in consultation with the SHPO, shall be placed with an appropriate local repository, if feasible.
- 6. Upon completion of field investigations, comprehensive technical reports resulting from implementation of the RD-TP and from the treatment of resources not specifically addressed in the RD-TP (if any are encountered) shall be prepared that integrate the important archaeological data recovered through excavation with the information gathered through archival research, and address relevant research considerations. MUNI shall ensure that all technical reports prepared pursuant to this PA are provided to the consulting parties and shall ensure that all technical reports prepared pursuant to this PA are provided to the consulting parties and shall ensure that all such reports meet the published standards of the California Office of Historic Preservation, specifically Preservation Planning Bulletin Number 4(a), "Archaeological Resources Management Reports (ARMR): Recommended Contents and Format" (October 1989). Reports will be submitted in draft form by MUNI to FTA, the San Francisco Planning Department, and the SHPO for a review period not to exceed fifteen (15) working days. Any comments received during this time frame will be incorporated into final reports by MUNI or its consultant. MUNI or its consultant will ensure that all reports are responsive to the "Secretary of the Interior's Standards and Guidelines for Archaeological Documentation" (48 FR 44734-37) and to relevant SHPO guidelines. Upon completion, copies of all final reports will be provided to the SHPO, the Council, FTA, and others identified in the RD-TP.

#### III. Confidentiality

Confidentiality regarding the nature and location of any archaeological sites in this PA shall be maintained on a "need to know" basis limited to appropriate personnel and consultants of the FTA, MUNI, the San Francisco Planning Department, the SHPO and the Council involved in the planning, reviewing and implementing of this PA consistent with Section 304 of the NHPA.

The following stipulations apply to both Phases of the Undertaking, if implemented:

#### IV. Amendment or Addendum to this Agreement

Any party to the PA may request that it be amended or recommend an addendum, whereupon the parties shall consult to consider such amendment or addendum. Any amendment or addendum shall be executed in the same manner at the original PA.

#### V. Dispute Resolution

Unless otherwise specified in this PA, should any party object within thirty (30) days to actions pursuant to this PA, FTA shall consult with the objecting party to resolve the objection. If FTA determines that the objections cannot be resolved, FTA shall forward all documentation relevant to the dispute to the Council. Within thirty (30) days after receipt of all pertinent documentation, the Council will either:

a) provide FTA with recommendations, which FTA will take into account in reaching a final decision regarding the dispute; or

b) notify FTA that it will comment pursuant to 36 CFR Part 800.6(b), and proceed to comment. Any Council comment provided in response to such a request will be taken into account by FTA in accordance with 36 CFR Part 800.6(c)(2) with reference to the subject dispute.

Any recommendation or comments provided by the Council will be understood to pertain only to the subject of the dispute; FTA's responsibility to carry out all actions under the PA that are not the subject of the dispute will remain unchanged.

#### VI. Public Objection

At any time during the implementation of the measures stipulated in this PA, should an objection to any such measure or its manner or implementation be raised by a member of the public, FTA shall take the objection into account and consult as needed with the objecting party, the SHPO and the Council to resolve the objection.

#### VII. Termination of this Programmatic Agreement

- a) If the FTA determines that it cannot implement the terms of this PA or if the SHPO or the Council determines that the PA is not being properly implemented, the FTA, the SHPO or the Council may propose to the other consulting parties that this Programmatic Agreement be terminated.
- b) The party proposing to terminate this PA shall notify all consulting parties to this explaining the reasons for termination and affording them at least 30 calendar days, but not more than 60 calendar days, to consult and seek alternatives to termination.
- c) Should such consultation fail and the PA be terminated, the FTA shall either:
  - 1). Consult in accordance with Section 106 of the NHPA to develop a new PA; or
  - 2). Request the comments of the Council in accordance with Section 106 of the NHPA.

Execution of this Programmatic Agreement and implementation of its terms evidence that the FTA has afforded the Council an opportunity to comment on the Undertaking, and on the Undertaking's effects on historic properties, and that the FTA has taken into account the effects of the Undertaking on historic properties.

Third Street Light Rail Project Programmatic Agreement
November, 1998

#### **MEMORANDUM OF AGREEMENT**

between the

# U.S. DEPARTMENT OF TRANSPORTATION FEDERAL TRANSIT ADMINISTRATION

and the

#### CALIFORNIA STATE HISTORIC PRESERVATION OFFICER

and the

#### CITY AND COUNTY OF SAN FRANCISCO MUNICIPAL TRANSPORTATION AGENCY

regarding the

#### CENTRAL SUBWAY/THIRD STREET LIGHT RAIL PHASE 2, IN THE CITY AND COUNTY OF SAN FRANCISCO, CALIFORNIA

WHEREAS, A Programmatic Agreement among the Federal Transit Administration, the California Historic Preservation Officer and the Advisory Council on Historic Preservation for the construction of the Third Street Light Rail/New Central Subway was included as part of the Record of Decision for the 1998 Final EIS/EIR; and

WHEREAS, The Federal Transit Administration (FTA) plans to assist the San Francisco Municipal Transportation Agency (SFMTA) to implement the Central Subway, Phase 2 of the Third Street Light Rail (undertaking) pursuant to the New Starts Funds process under Section 5309 of Title 49 of the United States Code, and the Safe, Accountable, Flexible, Efficient Transportation Equity Act: A Legacy for Users (SAFETEA-LU); and

**WHEREAS**, 36 CFR 800 et seq. requires that federal agencies take into account the effects of their projects on historic properties; and

WHEREAS, The undertaking consists of the construction of an underground subway, one surface station and three subway station facilities, to connect the existing T-Third light rail system at Fourth and King Streets with the Bay Area Rapid Transit District (BART) at Market Street and under Stockton Street into Chinatown; and

WHEREAS, FTA and SFMTA have thoroughly considered alternatives to the Undertaking, including a No-Build Alternative (Alternative 1) and three Build Alternatives (2, 3A, and 3B) that have been analyzed in the Draft and Final Supplemental Environmental Impact Statement/Environmental Impact Report (SEIS/SEIR); and

**WHEREAS,** On February 19, 2008, the SFMTA Board of Directors selected Alternative 3B as the Locally Preferred Alternative; and

**WHEREAS,** FTA has defined the undertaking's Area of Potential Effects (APE) as described in Attachment A; and

WHEREAS, FTA has determined that the undertaking may have an adverse effect on the historic properties described in Attachment B, several of which are listed in and others eligible for listing in the National Register of Historic Places, as well as additional archaeological properties as yet unidentified, and has consulted with the California Historic Preservation Officer (SHPO) pursuant to 36 CFR 800 of the regulations implementing Section 106 of the National Historic Preservation Act (16 U.S.C. § 470f). One historic architectural resource (814-828 Stockton Street for Alternative 3A or 933-949 Stockton Street for Alternative 3B- the Locally Preferred Alternative), identified as a contributor to the NRHP-eligible Chinatown Historic District, would be demolished, constituting an adverse effect to historic properties; and

**WHEREAS**, Upon full execution of this MOA, SFMTA will administer the undertaking with the guidance and approval of FTA; and

**WHEREAS**, SFMTA and the San Francisco Planning Department Major Environmental Analysis section (SF-MEA) have participated in this consultation and have been invited to sign this MOA as concurring parties; and

**WHEREAS**, SF- MEA has consulted with the San Francisco Architectural Heritage Commission, the San Francisco Landmarks Preservation Advisory Board, and the Chinatown Community Development Center regarding the effects of the undertaking on historic properties; and

WHEREAS, In accordance with 36 CFR 800.6(a)(1), FTA has notified the Advisory Council on Historic Preservation (ACHP) of its adverse effect determination with specified documentation and has invited the ACHP to participate in the consultation pursuant to 36 CFR 800.6(a)(1)(iii). The ACHP has declined to participate.

**NOW, THEREFORE**, FTA, the SHPO and SFMTA agree that the Undertaking shall be implemented in accordance with the following stipulations in order to take into account the adverse effect of the Undertaking on historic properties and further agree that these Stipulations shall govern the Undertaking and all of its parts until this MOA expires or is terminated.

#### **STIPULATIONS**

FTA shall ensure that the following measures are carried out:

#### I. ADMINISTRATIVE PROVISIONS

#### A. STANDARDS

- **1. Definitions.** The definitions provided at 36 CFR 800.16 are applicable throughout this MOA.
- 2. **Professional Qualifications**. All activities regarding history, historic preservation, historic architecture, architectural history, historical archaeology, and prehistoric archaeology that are performed pursuant to this MOA will be carried out by or under the direction of persons meeting, at a minimum, the Secretary of the Interior's Professional Qualification Standards (48 FR 44738-9) in the appropriate discipline.
- 3. **Documentation Standards**. Written documentation of activities regarding history, historic preservation, historic architecture, architectural history, historical archaeology, and prehistoric archaeology that are carried out pursuant to this MOA will conform to the Secretary of the Interior's Standards and Guidelines for Archeology and Historic Preservation (48 FR 44716-44740) as well as to the applicable standards and guidelines established by the ACHP and the California Office of Historic Preservation.
- 4. Archaeological Curation and Curation Standards. Records and archaeological materials resulting from all archaeological investigations and other treatments that are carried out pursuant to this MOA will be curated in accordance with Curation of Federally-Owned and Administered Archeological Collections (36 CFR 79).

#### II. TREATMENT OF HISTORIC PROPERTIES

FTA shall ensure that the adverse effects of the Undertaking on archaeological resources and historic buildings and structures are resolved by implementing the Mitigation Measures and Historic Properties Treatment Plan (HPTP) specified in the Final Supplemental Environmental Impact Statement/Environmental Impact Report (SEIS/SEIR) and included as Attachment C to this MOA. FTA or SFMTA will not authorize the execution of any Undertaking activity that may affect (36 CFR Section 800.16(i)) historic properties in the Area of Potential Effects (APE) prior to the completion of

the processes that the HPTP in Attachment C of this MOA prescribes. Future changes to the HPTP would not require an amendment to this MOA.

#### III. NATIVE AMERICAN CONSULTATION

FTA or designee shall ensure that all State and federal laws and regulations regarding Native American concerns are strictly enforced. Prior to construction, FTA or its designee shall initiate consultation with a representative of the Native American group having traditional authority over the APE. The goal of this consultation will be to come to agreement on protocols to be followed if prehistoric resources are discovered. A consultant from this Native American group shall be solicited and, if possible, engaged to monitor all testing and excavation on prehistoric archaeological sites. Though there is no federally recognized tribe whose traditional territory includes San Francisco, the area was traditionally Ohlone. The practice for projects in San Francisco is to contact an individual who is listed as Ohlone on the State of California Native American Heritage Commission's contact list.

#### IV. TREATMENT OF HUMAN REMAINS

The MOA parties agree that the treatment of human remains and associated or unassociated funerary objects discovered during any project activity shall comply with applicable State (Section 7050.5(b) of the California Health and Safety Code) and Federal laws. This shall include immediate notification to the Coroner of the City and County of San Francisco if human remains are discovered. In the event the Coroner determines that the human remains are Native American, the Coroner shall notify the California State Native American Heritage Commission, which shall appoint a Most Likely Descendant (MLD) (Pub. Res. Code Sec. 5097.98). The archeological consultant, FTA or its designee, and the MLD shall make all reasonable efforts to develop an agreement for the treatment of, with appropriate dignity, human remains and associated or unassociated funerary objects (CEQA Guidelines. Sec. 15064.5(d)). The agreement should take into consideration the appropriate excavation, removal, recordation, analysis, custodianship, curation, and final disposition of the human remains and associated or unassociated funerary objects.

#### V. CONFIDENTIALITY

The MOA parties acknowledge that the historic properties covered by this MOA are subject to the provisions of Section 304 of the National Historic Preservation Act of 1966 and Section 6254.10 of the California Government code (Public Records Act), relating to the disclosure of archaeological site information and, having so acknowledged, will ensure that

all actions and documentation prescribed by this MOA are consistent with said sections.

#### VI. POST REVIEW DISCOVERIES

If previously unidentified historic properties are discovered or unanticipated effects on known historic properties are found, FTA shall implement the Post-Review Discovery Plan described in Appendix C.

#### VII. MONITORING AND REPORTING

FTA or designee shall provide all parties to this MOA a summary report detailing work undertaken pursuant to its terms annually on the anniversary of the execution of this MOA until it expires or is terminated. This report shall include any scheduling changes proposed, any problems encountered, and any disputes and objections received in FTA's efforts to carry out the terms of this MOA.

#### VIII. DISPUTE RESOLUTION

Should any signatory or concurring party to this MOA object at any time to any actions proposed or the manner in which the terms of this MOA are implemented, FTA shall consult with such party to resolve the objection. If FTA determines that such objection cannot be resolved, FTA will:

A. Forward all documentation relevant to the dispute, including FTA's proposed resolution, to the ACHP. The ACHP shall provide FTA with its advice on the resolution of the objection within thirty (30) days of receiving adequate documentation. Prior to reaching a final decision on the dispute, FTA shall prepare a written response that takes into account any timely advice or comments regarding the dispute from the ACHP, signatories and concurring parties, and provide them with a copy of this written response. FTA will then proceed according to its final decision.

B. If the ACHP does not provide its advice regarding the dispute within the thirty (30) day time period, FTA may make a final decision on the dispute and proceed accordingly. Prior to reaching such a final decision, FTA shall prepare a written response that takes into account any timely comments regarding the dispute from the signatories and concurring parties to the MOA, and provide them and the ACHP with a copy of such written response.

C. FTA's responsibility to carry out all other actions subject to the terms of this MOA that are not the subject of the dispute remain unchanged.

#### IX. AMENDMENTS

Any signatory party to this MOA may propose that this MOA be amended, whereupon all signatory parties shall consult for no more than thirty (30) days to consider such amendment. The amendment will be effective on the date a copy signed by all of the original signatories is filed with the ACHP. If the signatories cannot agree to appropriate terms to amend the MOA, any signatory may terminate the agreement in accordance with Stipulation X below. Potential changes to the HPTP described in Appendix C would not require an amendment to this MOA.

#### X. TERMINATION

If any signatory to this MOA determines that its terms will not or cannot be carried out, that party shall immediately consult with the other parties to attempt to develop an amendment per Stipulation IX, above. If within thirty (30) days (or another time period agreed to by all signatories) an amendment cannot be reached, any signatory may terminate the MOA upon written notification to the other signatories.

Once the MOA is terminated, and prior to work continuing on the undertaking, FTA must either (a) execute an MOA pursuant to 36 CFR 800.6 or (b) request, take into account, and respond to the comments of the ACHP under 36 CFR 800.7. FTA shall notify the signatories as to the course of action it will pursue.

Execution of this MOA by the FTA and SHPO and implementation of its terms evidence that FTA has taken into account the effects of this undertaking on historic properties and afforded the ACHP an opportunity to comment.

#### XI. ANTI-DEFICIENCY ACT

FTA's obligations under this MOA are subject to the availability of appropriated funds, and the stipulations of this MOA are subject to the provisions of the Anti-Deficiency Act. FTA will make reasonable and good faith efforts to secure the necessary funds to implement this MOA in its entirety. If compliance with the Anti-Deficiency Act alters or impairs FTA's ability to implement the stipulations of this agreement, FTA will consult in accordance with the amendment and termination procedures found at Stipulations IX and X of this agreement.

#### XII. BUDGET AND FISCAL PROVISIONS

SFMTA's obligations under this MOA are subject to the budget and fiscal provisions of the Charter of the City and County of San Francisco. SFMTA will make reasonable and good faith efforts to secure the necessary funds to implement this MOA in its entirety. If compliance with the Charter alters or impairs SFMTA's ability to implement the stipulations of this agreement, SFMTA will consult in accordance with the amendment and termination procedures found at Stipulations IX and X of this agreement.

#### XIII. EFFECTIVE DATE AND DURATION

This MOA will take effect on the date that it has been executed by FTA, SFMTA and the SHPO. Execution of this MOA and filing with the ACHP in accordance with 36 CFR 800.6(b)(1)(iv), and subsequent implementation of its terms, shall evidence, pursuant to 36 CFR 800.6(c), that FTA intends this MOA as the vehicle by which adverse effects of the Undertaking are to be resolved, and shall further evidence that FTA has afforded the ACHP an opportunity to comment on the Undertaking and its effect on historic properties, and that SFMTA has taken into account the effect of the Undertaking on historic properties. This MOA will be null and void if its terms are not carried out within fifteen (15) years from the date of execution.

SIGNATORIES:	
FEDERAL TRANSIT ADMINISTRATION	
Date	
Leslie T. Rogers Regional Administrator	
CALIFORNIA STATE HISTORIC PRESERVATIO	ON OFFICER
Date	
Milford Wayne Donaldson, FAIA  State Historic Preservation Officer	
CITY AND COUNTY OF SAN FRANCISCO	
San Francisco Municipal Transportation Agency	<b>Approved as to Form:</b> Dennis J. Herrera, City Attorney
Date	
Nathaniel P. Ford, Sr.	Robin M. Reitzes
Chief Executive Officer/CEO	Deputy City Attorney

#### **ATTACHMENTS**

ATTACHMENT A: HPSR (including APE maps) HPSR available for review at Planning Department (APE maps in Appendix D)

ATTACHMENT B: Finding of Adverse Effect Findings of Effect available for review at Planning Department

ATTACHMENT C: Historic Properties Treatment Plan

ATTACHMENT D: SHPO's letter concurring with FTA's evaluations of historic properties within the APE (11/5/07) and SHPO's letter concurring with FTA's Finding of Adverse Effect (7/9/08) 11/5/07 letter in Appendix F

### .ATTACHMENT A: HPSR (including APE maps)

### **ATTACHMENT B: Finding of Adverse Effect**

#### **ATTACHMENT C: Historic Properties Treatment Plan**

This Historic Properties Treatment Plan (HPTP) is summarized from the Central Subway Final Supplemental Environmental Impact Statement/Environmental Impact Report describing mitigation measures for potential adverse impacts to historic buildings and structures and to archaeological resources within the Area of Potential Effects (APE) for the Undertaking.

This HPTP includes provision for: post-review discovery of previously unknown archaeological resources during construction; implementation of an archaeological monitoring program; implementation of a program-level archaeological research design and treatment plan; implementation of an archaeological testing program; implementation of an archaeological data recovery program; and preparation of a Final Archaeological Resources Report at the conclusion of construction of the Central Subway Undertaking.

#### I. MITIGATION MEASURES FOR EFFECTS ON BUILDINGS AND STRUCTURES

OHP has concurred with FTA that the APE contains 97 buildings and structures that are either individually eligible to be included in the NRHP or are eligible as contributors to a historic district. NRHP-eligible and listed historic properties adjacent to the tunnel portal and station area may be affected by vibration and visual impacts. One historic architectural resource (814-828 Stockton Street for Alternative 3A or 933-949 Stockton Street for Alternative 3B- the Locally Preferred Alternative), identified as a contributor to the NRHP-eligible Chinatown Historic District, would be demolished, constituting an adverse effect to historic properties. Demolition and removal of the proposed building would also create a visual break in the cohesive grouping of related historic buildings and visually impact NRHP-eligible properties on the adjacent block.

#### A. Mitigation Measures for Vibration Impacts

The potential effects of vibration on historic properties within the APE—such as ground settlement caused by construction-related activities—was addressed through consultation with a noise and vibration specialist. The following mitigation measures will be carried out to minimize the potential for vibration impacts to historic properties during construction and to avoid having an adverse impact on certain properties:

- Potential effects of vibration during construction will be reduced by pre-drilling for pile installation in areas that would employ secant piles with ground-supporting walls in the cut-and-cover technology.
- Vibration monitoring will be specified in construction documents to ensure that historic properties do not sustain damage during construction. A good faith plan to ensure that vibration impacts to historic buildings would be mitigated will include a provision that the construction contractor will be responsible for the protection of vibration-sensitive historic building structures that are within 200 feet of any construction activity. The maximum peak particle vibration (PPV) velocity level, in any direction, at any of these structures should not exceed 0.12 inches/second for any length of time. An independent Environmental Compliance Monitor (ECM) will be retained to monitor construction to make sure that environmental conditions are met. The ECM will be required to perform periodic vibration monitoring at the closest structure to any construction activities using approved seismographs. If at any time the construction activity exceeds this level, that activity will immediately be halted until such time as an alternative construction method can be used that would result in lower vibration levels.
- The ECM will conduct a training program at the start of construction to educate the
  construction contractor and consultants about the sensitivity of historic properties
  to construction-related vibration. In addition, the ECM will retain the services of a
  City-approved preservation architect or architectural historian to monitor
  construction effects to historic properties in the APE.

According to the Noise and Vibration Impact Analysis in the project SEIS/SEIR, vibration caused by the operation of passenger trains on the Central Subway will not impact adjacent historic properties.

#### B. Mitigation Measures for other Vibration-related Construction Impacts

To ensure that the historic Triangular Street Lights and the Washington Street streetlights are not impacted by vibration and construction equipment, SFMTA will implement a mitigation plan that will include the following: The contractor will ensure that vibration-sensitive historic street lights within 50 feet of any construction activity are protected; the plan will include temporary removal and storage of glass globes during construction in a specific area and installation of construction barriers adjacent to the light poles.

#### C. Mitigation Measures for Visual Impacts

As most of the undertaking consists of underground facilities, visual impacts will primarily be limited to the duration of construction. These impacts will be addressed during the construction and design phase. Prior to construction, the design for each of the stations will be reviewed for compliance with the Secretary of the Interior's Standards based on their compatibility with the character-defining features of each of the districts. New building designs will reinforce the established character of the historic district and visual continuity of the streetscape.

D. Mitigation Measures for Demolition of Contributing Elements to a NRHP-eligible District

Contributing elements to an NRHP-eligible district located within the APE will be demolished. Mitigation measures are presented below:

Construction of the Chinatown Station would result in the complete or partial demolition of a contributing property in the Chinatown Historic District (one of 371 contributing buildings in the Chinatown District). The following mitigation measures will be carried out:

- Partial preservation through rehabilitation, in compliance with the Secretary of the Interior's Standards, and reuse of the building as the Chinatown Station.
- Historic American Buildings Survey/Historic American Engineering Record (HABS/HAER) documentation will be prepared. The level of documentation will conform to HABS/HAER standards as determined through consultation with the City Landmarks Board and SHPO.
- The expertise of an architectural historian will be employed in the development phase of the station to develop a design that is culturally appropriate to the setting and to the Chinatown community, representatives of which will be consulted regarding the design.
- Salvaged architectural features from the demolished building will be used in an
  educational exhibit inside the new station or utilized for the repair and
  rehabilitation of other historic buildings. The architectural elements will be
  disassembled in a manner that minimizes damage.
- In consultation with the City Landmarks Board and SHPO, SFMTA will design and construct a permanent interpretive display for public use on the entire route. The

display may be placed within the subway cars or on the walls of the subway stations. This display would include information about the demolished buildings as well as historic information about the buildings, historic districts, neighborhoods, important individuals, and businesses surrounding the alignments through which the Central Subway will pass. Before preparing the display, a historian will undertake contextual research to elucidate the role of the building in the events and for which it is significant. The historian or other qualified individual will conduct oral history interviews to gather data to enhance the display.

#### II. MITIGATION MEASURES FOR EFFECTS ON ARCHAEOLOGICAL SITES

Effects on archaeological resources within the APE may include direct construction impacts on known archaeological sites that are currently deeply buried and effects on as yet undiscovered sites that may be inadvertently exposed during the construction process. Potential effects on archaeological resources of each undertaking alternative are summarized below:

No known prehistoric archaeological resources will be affected by this Undertaking.
However, geoarchaeological analysis has identified six locations of moderate or
high sensitivity for prehistoric archaeological remains. One recorded historical
archaeological site, CA-SFR-137H, is within the horizontal APE and will be
impacted by construction. In addition, geoarchaeological and historical analysis has
identified 13 to 15 locations that have moderate or high sensitivity for historic-era
archaeological resources.

Additional prehistoric and historic archaeological resources recorded nearby may extend into the project APE. These resources may be historic properties. Identification and evaluation of archaeological resources will be deferred until construction has begun because of the potential for buried deposits in this urban environment.

#### A. Mitigation Measures for Effects on Archaeological Resources

**Prehistoric Archaeological Properties.** Construction impacts will not affect any known prehistoric resources. However, geoarchaeological and historical analysis, described in detail in the Historic Context and Archaeological Survey Report (ASC 2007), identified at least six locations of prehistoric archaeological sensitivity in the proposed alignment. As no test investigations have been undertaken, there is no solid evidence confirming that subsurface prehistoric cultural deposits are present at these locations. The Post Review

Discovery Plan, outlined below, will be implemented if subsurface prehistoric archaeological resources are uncovered during construction.

Historic-era Archaeological Properties. One known historical archaeological resource may be affected by project activities within this alternative. CA-SFR-137H consists of the buried remains of a historic city block (bounded by Fourth, Fifth, Harrison, and Bryant streets, and intermediate streets). The location will be used for a construction yard. Resources include the archaeological remains of residential and commercial buildings, 1906 earthquake/fire debris, intact ground surfaces, and hollow-filled features from the 1870s. The site is eligible to the NRHP under Criterion D.

The block-by-block historic overview, developed in the HCASR to predict areas of potential historical archaeological sensitivity, identified at least 15 locations at which archaeological resources may be encountered.

The Post Review Discovery Plan, outlined below, will be implemented if subsurface historic-era archaeological resources are uncovered during construction.

#### **Mitigation Measures for Archaeological Resources**

Based on a reasonable presumption that archeological resources may be present within the APE, the following measures shall be undertaken to mitigate the project's potential adverse effects on important, buried archaeological properties:

- SFMTA shall retain the services of a qualified archeological consultant having expertise in California prehistoric and urban historical archeology.
- The archeological consultant shall undertake an archaeological testing program
  as specified herein. In addition, the consultant shall be available to conduct an
  archaeological monitoring and/or data recovery program if required pursuant to
  this measure.
- An Archaeological Monitoring Plan (AMP), described below, shall be prepared and implemented. The document shall specify that areas of moderate and high archaeological sensitivity will be monitored by a qualified archaeologist;
- Post-review discoveries shall be treated according to the Post-Review Discovery Plan, below;
- A Program Level Archaeological Research Design and Treatment Plan (ARDTP)
  and the other documents described below, shall be prepared and implemented;
- The archaeological consultant's work shall be conducted in accordance with this
  measure at the direction of FTA's and SFMTA's designee—the Environmental
  Review Officer (ERO) of the City and County of San Francisco. All plans and

- reports prepared by the consultant as specified herein shall be submitted first and directly to the ERO for review and comment, and shall be considered draft reports subject to revision until final approval by the ERO.
- Archaeological monitoring and/or data recovery programs required by this measure could suspend construction for up to a maximum of four weeks. At the direction of the ERO (in consultation with SFMTA), the suspension of construction can be extended beyond four weeks only if such a suspension is the only feasible means to reduce to a less-than-significant level potential effects on a significant archaeological resource.

SFMTA or the ERO as the FTA designee will implement these principles by implementing the following actions to identify, evaluate, and treat important archaeological properties.

#### Post-Review Discovery Plan

Previously unknown archaeological resources discovered during project construction will be treated according to the requirements of 36 CFR 800.13. The following actions will be taken to ensure that post-review discoveries will be treated appropriately:

- FTA or its designee will ensure that archaeological resources discovered during construction that may constitute historic properties will be protected in place until they can be evaluated with regard to their eligibility to NRHP;
- Construction may continue around the resources during the evaluation process to the degree that the resources' values are not affected;
- FTA or its designee shall inform SHPO and ACHP of the discovery within 48 hours;
- Resources shall be evaluated by applying the NRHP Criteria for Evaluation at 36 CFR 60.4 and, if prehistoric, in consultation with an Ohlone Native American representative;
- The evaluation process shall employ and be guided by the program level Archaeological Research Design and Treatment Plan described below;
- FTA shall consider such resources eligible for NRHP for the purposes of Section 106 compliance until a formal evaluation has been completed;
- FTA or its designee shall consult with SHPO concerning the appropriate treatment strategy for resources determined to be historic properties including, as appropriate, archaeological data recovery, the creation of technical and popular reports, and other public outreach products;
- FTA or its designee shall provide SHPO and ACHP with a report on the treatment of NRHP-eligible resources;
- Human remains will be treated according to the protocol described above, the consultation with the appropriate Ohlone Native American representative as

required under this MOA, and the ACHP's 2007 Policy Statement Regarding Treatment of Burial Sites, Human Remains, and Funerary Objects.

#### Prepare and Implement an Archaeological Monitoring Program

Monitoring during construction by an archaeologist will be carried out within project sections identified as moderately or highly sensitive for prehistoric and/or historical archaeological deposits, as identified in the HCASR and through pre-construction exploration, and as determined through consultation with a qualified archaeologist. Identified resources will be evaluated and treated in accordance with the requirements of this MOA.

An Archaeological Monitoring Plan (AMP) shall be prepared that will establish policies (including an artifact collection policy), protocols (including a protocol to follow when archaeological remains are discovered), schedules, and reporting requirements that will govern the monitoring program. The archaeologist, FTA, and ERO shall meet and consult on the scope of the AMP reasonably prior to the commencement of any project-related soils disturbing activities. The plan shall take into account the results of consultation with the appropriate Native American group reported in the ARDTP.

The ERO, in consultation with the archeological consultant, shall determine which project activities shall be archeologically monitored. In most cases, soils-disturbing activities—such as demolition, foundation removal, excavation, grading, utilities installation, foundation work, driving of piles (foundation, shoring, etc.), site remediation, etc.—will require archeological monitoring because of the risk these activities pose to potential archaeological resources and to their depositional context.

#### The AMP shall contain the following provisions:

- The archeological consultant shall advise SFMTA and the Construction Management team to advise all project contractors to be on the alert for evidence of the presence of the expected resource(s), of how to identify the evidence of the expected resource(s), and of the appropriate protocol in the event of apparent discovery of an archeological resource;
- The archeological monitor(s) shall be present on the project site according to a schedule agreed upon by the archeological consultant and the ERO until the ERO has, in consultation with the project archeological consultant, determined that project construction activities could have no effects on significant archeological deposits;

- The archeological monitor shall record and be authorized to collect soil samples and artifactual/ecofactual material as warranted for analysis;
- If an intact archeological deposit is encountered, all soils-disturbing activities in the vicinity of the deposit shall cease. The archeological monitor shall be empowered to temporarily redirect demolition/excavation/pile driving/construction activities and equipment until the deposit is evaluated. If in the case of pile driving activity (foundation, shoring, etc.), the archeological monitor has cause to believe that the pile driving activity may affect an archeological resource, the pile driving activity shall be terminated until an appropriate evaluation of the resource has been made in consultation with the ERO. The archeological consultant shall immediately notify the ERO of the encountered archeological deposit. The archeological consultant shall make a reasonable effort to assess the identity, integrity, and significance of the encountered archeological deposit, and present the findings of this assessment to the ERO;
- Whether or not significant archeological resources are encountered, the archeological consultant shall submit written reports of the findings of the monitoring program to the ERO and to FTA.

Resources discovered in this way shall be treated according to the Post-Review Discovery Plan, described above.

# <u>Prepare and Implement a Program Level Archaeological Research Design and Treatment Plan (ARDTP)</u>

FTA or designee shall retain a qualified archaeologist to create a program level ARDTP. The purpose of this document is to establish the methodological and theoretical groundwork for archaeological investigations that will be carried out under this MOA. The ARDTP will the first product to be created after the approval of this MOA and before the initiation of project ground-disturbing activities. Using data from the Historic Context and Archaeological Survey Report (ASC 2007) and other sources as necessary, the ARDTP will present an overall strategy for the identification, evaluation, and treatment of archaeological properties. Portions of the document may be taken verbatim from the HSCASR.

#### The ARDTP shall present:

The project's regulatory context;

- Archaeological overviews, context statements, and property types for prehistoric and historical archaeology that can be used by investigations carried out under this MOA;
- Archaeological research issues and data requirements to be used in assessing sites' research potential;
- Criteria for evaluation as well as techniques to assist in evaluation, such as archaeological data thresholds;
- Field, analysis, and laboratory methods that will be employed;
- Identification of an archaeological collections facility that is willing to curate materials discovered and developed as the result of the implementation of this MOA;
- Structure of the various reports defined in this MOA;
- Strategies to disseminate the results to professional and public audiences;
- Products to be developed for public engagement and outreach;
- Results of consultation with the appropriate Native American group required under this MOA; and
- Sequence and timing of the various programs described below as well as coordination of these programs with the overall project construction schedule;
- Recommendations for next steps.

The ERO shall provide a draft to the SHPO, who shall be given the opportunity to comment.

#### Prepare and Implement an Archaeological Testing Program.

The purpose of the archeological testing program will be to determine the presence or absence of archeological resources and to evaluate whether any archaeological resource encountered constitutes a historic property. FTA and SFMTA shall direct a qualified archaeologist to prepare an Archaeological Testing Plan (ATP) that will formulate and guide the archaeological testing program. The Plan shall be submitted to the ERO for review and approval.

Using the HSCSR and the ARDTP, the ATP shall identify the property types of the expected archeological resource(s) that potentially could be adversely affected by the proposed Project, the testing methods to be used, and the locations recommended for testing. The plan shall take into account the results of consultation with the appropriate Native American group reported in the ARDTP. The feasibility and scope of the testing program shall be determined through consultation among FTA, SFMTA, the ERO, and the

consulting archaeologist. The program will be conducted once a final alignment has been identified.

The goal of testing shall be to determine the presence or absence of cultural deposits, site boundaries (within the APE), and the potential for project impacts to resources. If archaeological deposits are discovered, the program may be expanded to determine site structure and content, integrity, and potential NRHP eligibility. ATPs may be developed to intensively investigate individual locations—such as a broad expose at a proposed station site—or several locations project-wide (such as the use of trenching and/or Geoprobe to confirm the existence of archaeologically sensitive paleosols).

Despite high potential for archaeological resources within the project APE, it is not certain that resources will be affected or where this may occur. Engineering and other logistical concerns constrain most forms of pre-construction archaeological testing. However, limited subsurface testing using a push sampling device—such as a Geoprobe—may be feasible for determining whether archaeological deposits are present within the horizontal and vertical APE in certain especially sensitive locations identified in the HCASR. A field program of geoarchaeological exploration, conducted in conjunction with project-related geotechnical investigations as described in the HCASR, may help refine subsurface sensitivity assessments and rule out unproductive geologic units.

At the completion of the archeological testing program, the archeological consultant shall submit a written report of the findings to the ERO. If, based on the archeological testing program, the archeological consultant finds that significant archaeological resources may be present, the ERO in consultation with the archeologist shall determine what additional measures are warranted. Additional measures that may be undertaken include archaeological testing, evaluation, data recovery, or archaeological monitoring.

If the ERO determines that a significant archaeological resource is present and that the resource could be adversely affected by the undertaking, at the discretion of FTA either: (1) The undertaking shall be re-designed so as to avoid or minimize any adverse effect on the significant archeological resource; or (2) a data recovery program shall be implemented, unless the ERO determines that the archaeological property is of greater interpretive than research significance and that interpretive use of the property is feasible.

## Prepare and Implement an Archaeological Data Recovery Program

If important archaeological resources are discovered that will be disturbed by project activities, an archaeological data recovery program shall be conducted in accord with an Archaeological Data Recovery Plan (ADRP). The purpose of the ADRP is to describe how the important values contained in an archaeological property that is to be subjected to data recovery will be extracted, analyzed, and documented. An ADRP will be prepared for each archaeological site subjected to data recovery. The archeological consultant, FTA, and ERO shall consult on the scope of the ADRP prior to preparation of a draft ADRP. FTA shall submit a draft ADRP to the ERO, who will give the SHPO the opportunity to comment on its provisions.

The ADRP shall identify how the proposed data recovery program will preserve the significant information and other values the site is expected to contain. That is, the ADRP will identify what scientific/historical research questions are applicable to the expected resource, what data classes the resource is expected to possess, and how the expected data classes would address the applicable research issues. Data recovery, in general, should be limited to the portions of the historical property that could be adversely affected by the proposed project. Destructive data recovery methods shall not be applied to portions of the archaeological resources if nondestructive methods are practical. The Plan shall take into account the results of consultation with the appropriate Native American group reported in the ARDTP.

The ADRP shall include the following elements:

- Field Methods and Procedures. Descriptions of proposed field strategies, procedures, and operations;
- Native American coordination;
- Cataloguing and Laboratory Analysis. Description of selected cataloguing system and artifact analysis procedures;
- Discard and Deaccession Policy. Description of and rationale for field and post-field artifact discard and deaccession policies;
- Interpretive Program. Consideration of an on-site/off-site public interpretive program during the course of the archeological data recovery program;
- Security Measures. Recommended security measures to protect the archeological resource from vandalism, looting, and non-intentionally damaging activities;
- Final Report. Description of proposed report format and distribution of results;
- Curation. Description of the procedures and recommendations for the curation of any recovered artifacts and records having potential research value, identification of

an appropriate curation facility, and a summary of the accession policies of the curation facility.

## Prepare Final Archaeological Resources Report

The archeological consultant shall submit a Draft Final Archeological Resources Report (FARR) to the ERO that evaluates the significance of any discovered archeological resource and describes the archeological and historical research methods employed in the archeological testing/monitoring/data recovery program(s) undertaken. Information that may put at risk any archeological resource shall be provided in a separate removable insert within the final report.

Once approved by the ERO, copies of the FARR shall be distributed as follows: SHPO shall receive one (1) copy. Northwest Information Center (NWIC) of the California Historical Resources Information System shall receive one (1) copy and the ERO shall receive a copy of the transmittal of the FARR to the NWIC. The Major Environmental Analysis division of the San Francisco Planning Department shall receive three copies of the FARR (one copy will be in PDF OCR converted searchable text format), along with copies of any formal site recordation forms (CA DPR 523 series) and/or documentation for nomination to the National Register of Historic Places. In instances of high public interest in or the high interpretive value of the resource, the ERO may require a different final report content, format, and distribution than that presented above. FTA or designee shall submit a draft FARR to the ERO and the SHPO and to ACHP, who shall be given the opportunity to comment.

**ATTACHMENT D:** SHPO's letter concurring with FTA's evaluations of historic properties within the APE (11/5/07) and SHPO's letter concurring with FTA's Finding of Adverse Effect (7/9/08)

## APPENDIX D FTA LETTER TRANSMITTING APE 2007 MAPS SHPO LETTER APPROVING APE 2007 MAPS SHPO LETTER OF CONCURRENCE WITH FINDINGS OF EFFECT



## RECEIVED

U.S. Department

FEB 02 2007

of TransportationCITY & COUNTY OF S.F. Federal Transit

Administration

PLANNING DEPARTMENT

Administration

REGION IX Arizona, California, Hawall, Nevada, Guem American Samoa, Northern Mariana Islanda 201 Mission Street Suite 1650 Sen Francisco, CA 94105-1839 415-744-3133 416-744-2726 (fax)

JAN 2 9 2007

Milford Wayne Donaldson, FAIA
Office of Historic Preservation
California Department of Parks and Recreation
1416 9<sup>th</sup> Street, Room 1442-7
P.O. Box 942896
Sacramento CA 94296-0001

Re: APE maps for MUNI Central Subway

### Dear Mr. Donaldson:

The Federal Transit Administration (FTA) is submitting this revised APE for your review and approval as part of the Section 106 consultation process. Recall, in 1997, FTA sent a letter to the Office of Historic Preservation transmitting maps showing the proposed Area of Potential Effect (APE) for the Third Street Light Rail project in San Francisco. The project included two phases: the Initial Operating Segment (IOS) funded with local funds and a later phase (not yet funded) referred to as the Central Subway.

A Final EIS/EIR for the two phase project was approved by FTA and the City of San Francisco Planning Commission and Municipal Transportation Agency (MTA) Commission in 1998. A Programmatic Agreement for the project was signed by the Advisory Council on Historic Preservation, the California State Historic Preservation Officer, the Federal Transit Administration, and the San Francisco Public Transportation Department in early 1999. (copy attached)

The IOS Phase 1 has been constructed from Visitation Valley along Bayshore Boulevard and Third Street to Fourth and Townsend Streets near the Caltrain Depot. The Phase 2 Central Subway project would extend the light rail project from the current terminus at Fourth and King Streets, primarily via subway, to a terminus in Chinatown on Stockton between Washington and Jackson Streets. The Supplemental EIS/EIR being prepared for this phase of the project will evaluate three alternatives to the approved project that was evaluated in the 1998 EIS/EIR, now referred to as the Base Case.

- No-Project/TSM: Projects programmed in the financially constrained long range plan including the Third Street Light Rail Initial operating Segment, with associated bus improvements.
- Enhanced EIS/EIR Alignment: The Phase 2 Build Alternative presented in the 1998
  EIS/EIR with a shallow subway crossing of Market Street (Base Case), plus aboveground emergency ventilation shafts, off-sidewalk station entries where feasible, and
  the provision of a closed barrier fare system.

3. Fourth/Stockton Alignment: The Phase 2 Build Alternative with an alignment exclusively on Fourth and Stockton Streets and a deep subway crossing of Market Street, including two design options that assume variants of portal and station locations, and a possible tunnel extension to Columbus Street north of Union Street for extraction of tunneling equipment during construction.

These alternatives are further described and illustrated in the attached newsletter that was used for informational meetings. The key differences between the alternatives for the Central Subway phase of the project, and what was analyzed in the 1998 environmental document, are: the depth of the subway under Market Street, the addition of above-ground emergency ventilation shafts in lieu of the in-street pavement grids, station access located off sidewalks on property to be acquired by MUNI, a double subway under Fourth Street rather than a single subway under Third Street and Fourth Streets, and a possible extension of the tunnel to Columbus Street just north of Union Street to extract the construction equipment in a less constrained location than Chinatown.

The original APE for the Central Subway portion of the Third Street Light Rail project has been modified to include these changes to the project features. The revised APE has been approved by the San Francisco Planning Department, Office of Historic Preservation and Major Environmental Analysis cultural resource specialists.

Please contact Donna Turchie at (415) 744-2737 or Carole Denardo of Garcia and Associates at (805) 350-3134 if you have any questions, or if you need further information.

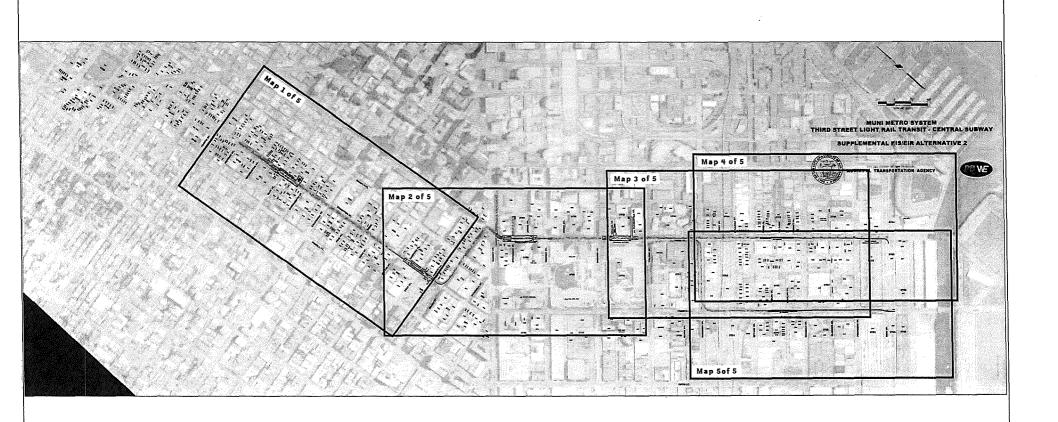
Sincerely,

Leslie T. Rogers

Regional Administrator

Enclosures

cc: Joan Kugler, San Francisco Department of City Planning, MEA



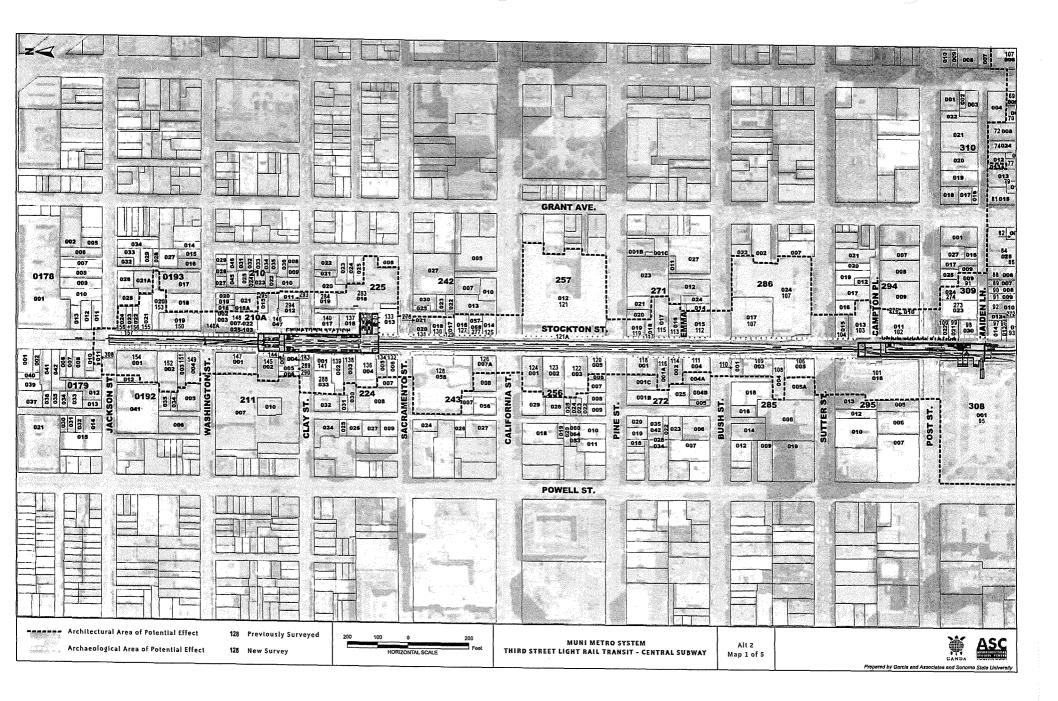
MUNI METRO SYSTEM
THIRD STREET LIGHT RAIL TRANSIT - CENTRAL SUBWAY

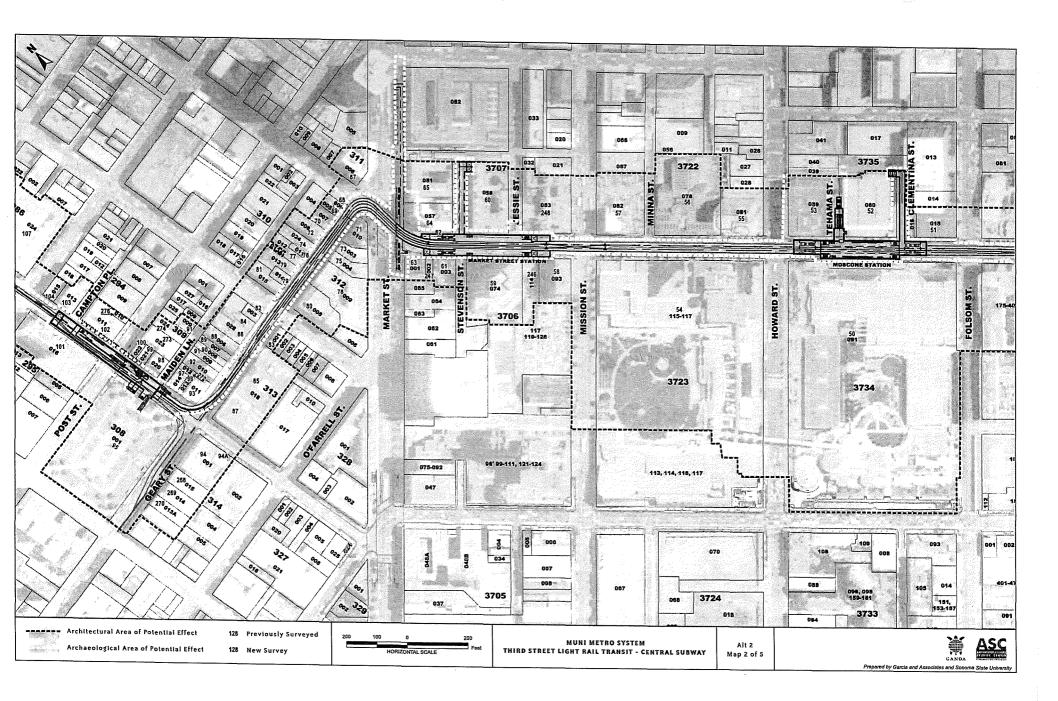
Alternative 2 Area of Potential Effects (APE) Archaeology and Arcitectural APE Alternative 2 - Index Map

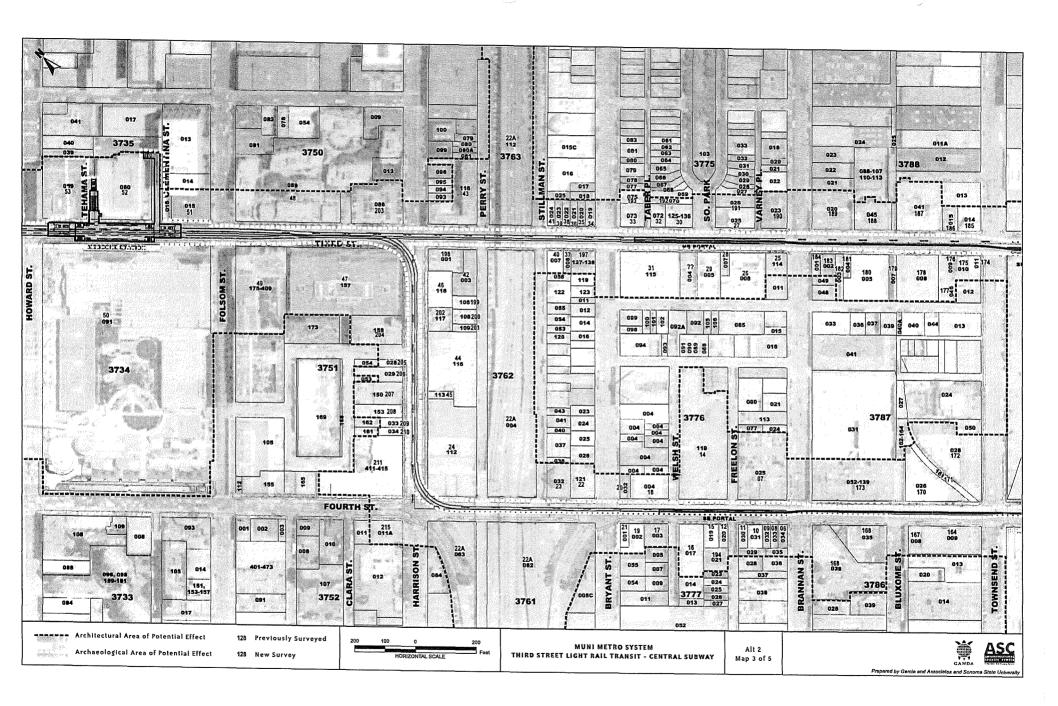


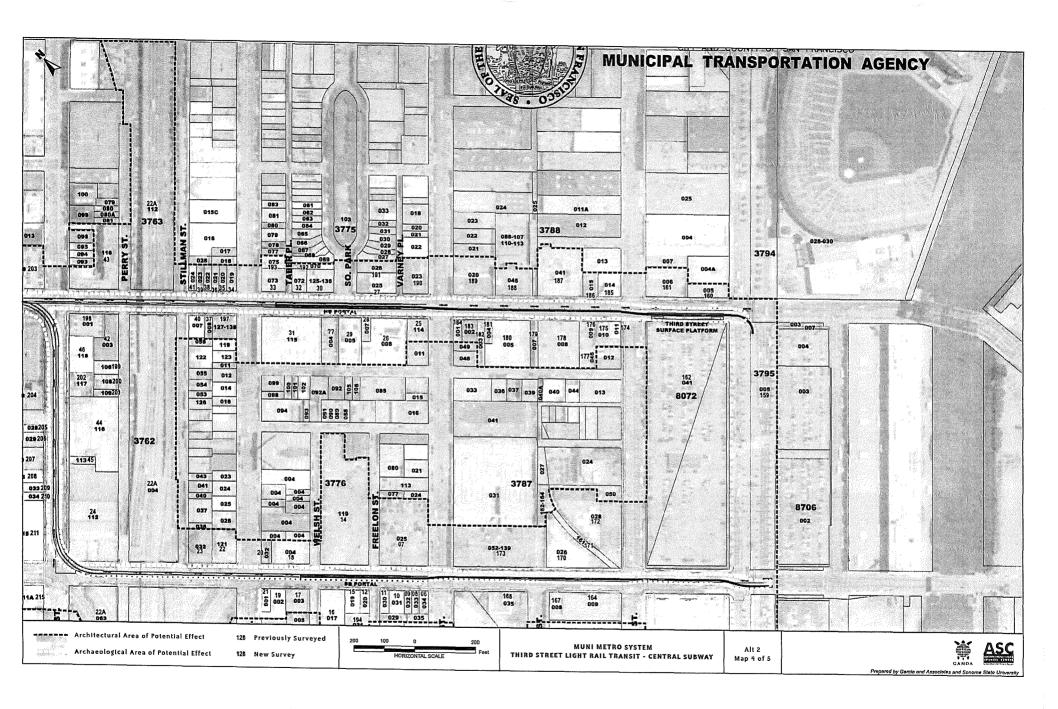


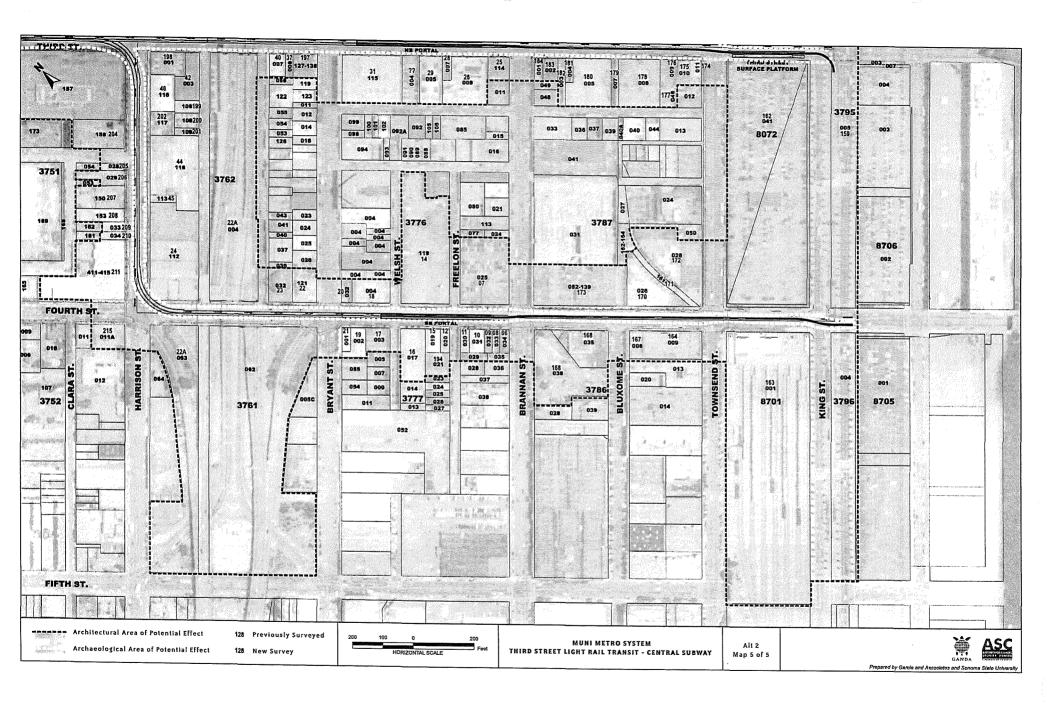
Prepared by Garcia and Associates and Sonoma State University

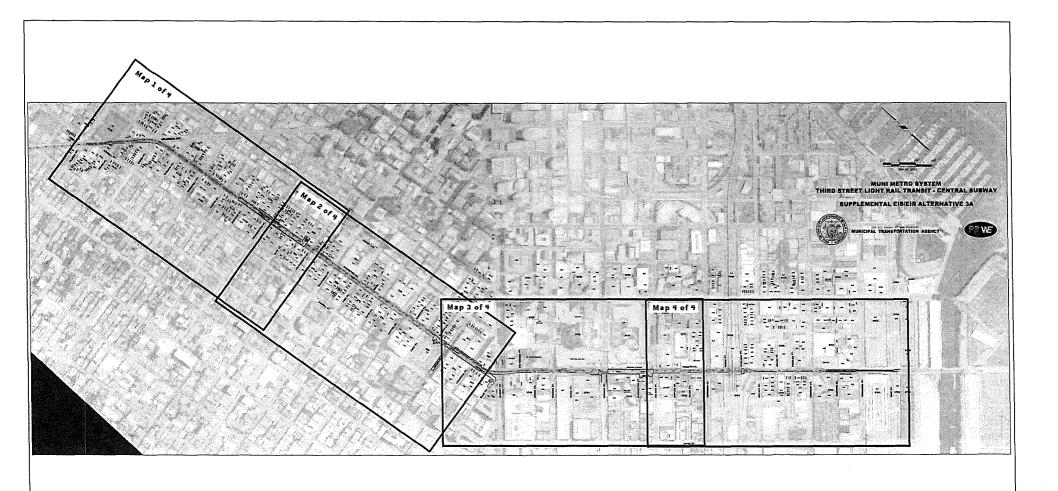












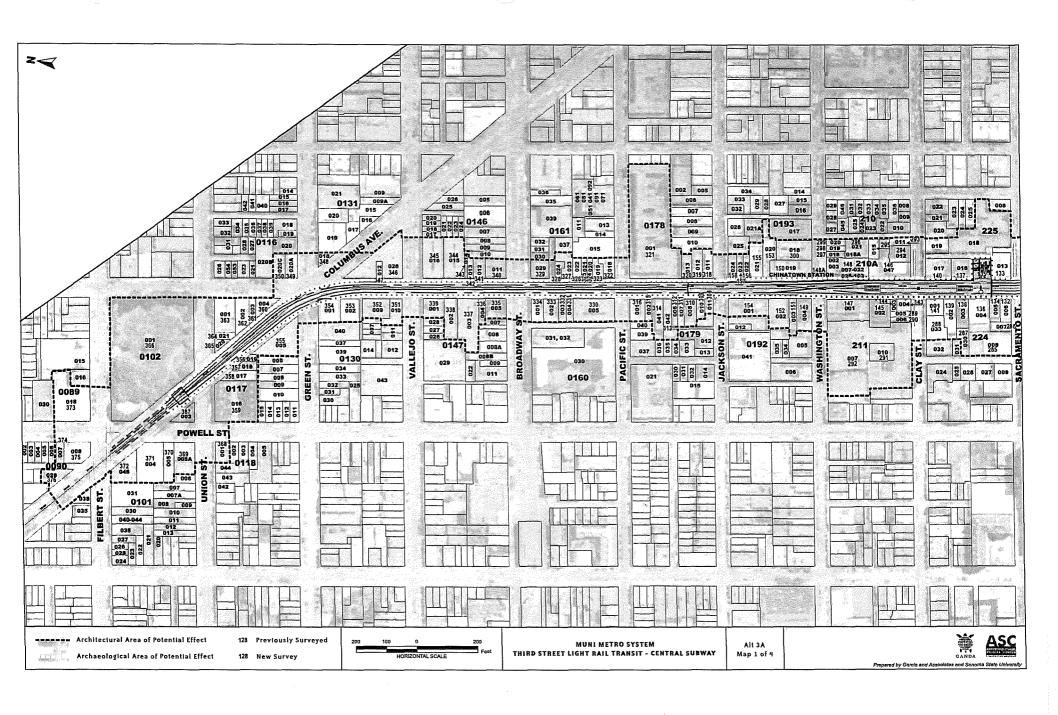
MUNI METRO SYSTEM
THIRD STREET LIGHT RAIL TRANSIT - CENTRAL SUBWAY

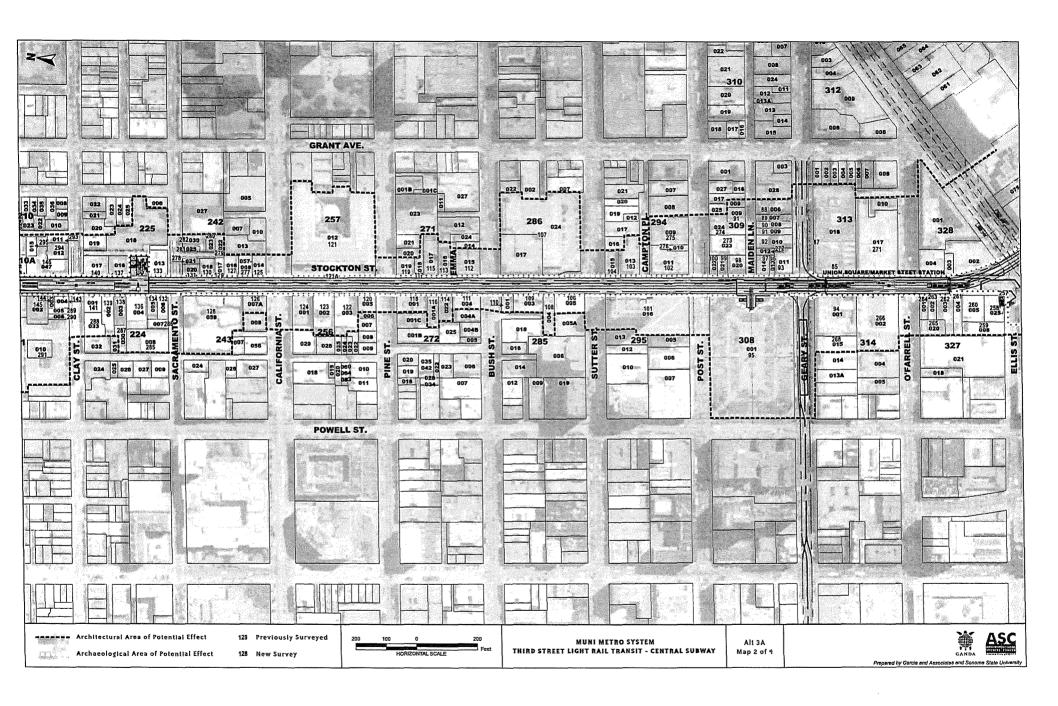
Alternative 3A Area of Potential Effects (APE) Archaeology and Arcitectural APE Alternative 3A - Index Map

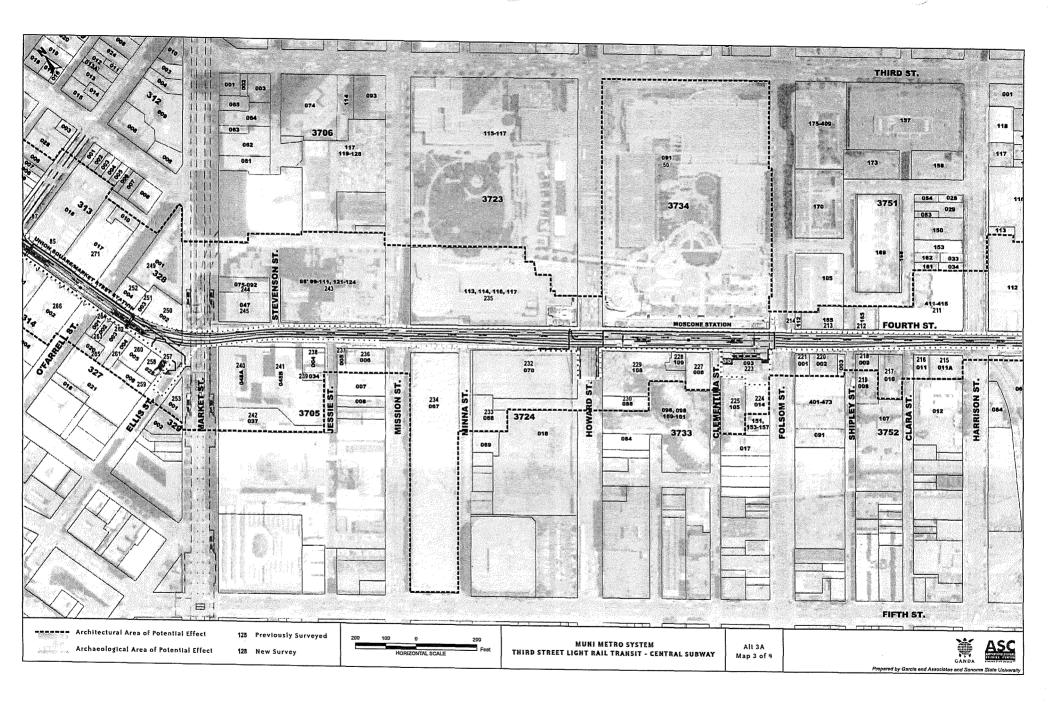


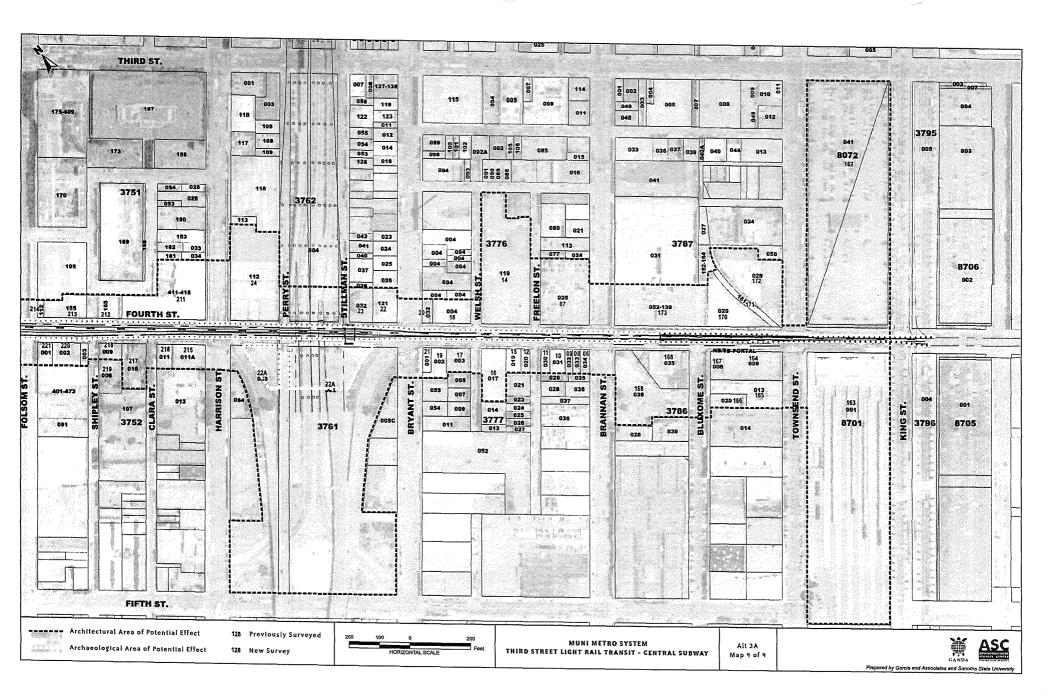


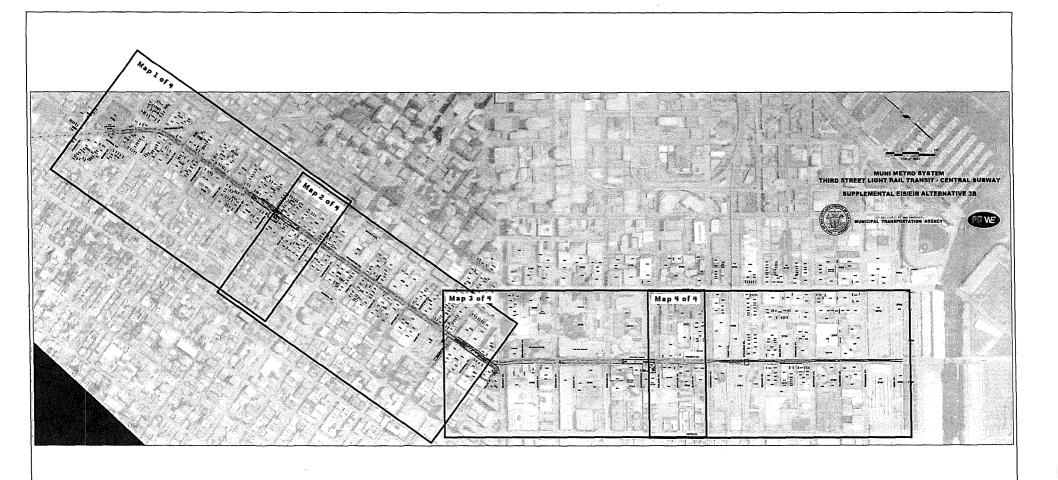
Prepared by Garcia and Associates and Sonoma State University











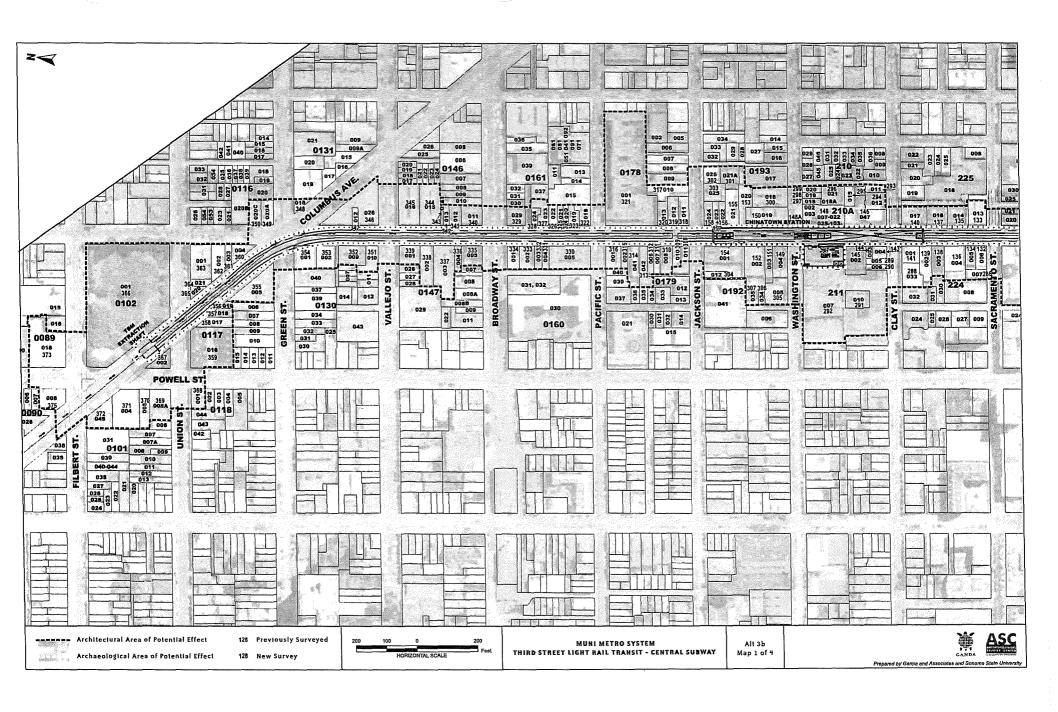
MUNI METRO SYSTEM
THIRD STREET LIGHT RAIL TRANSIT - CENTRAL SUBWAY

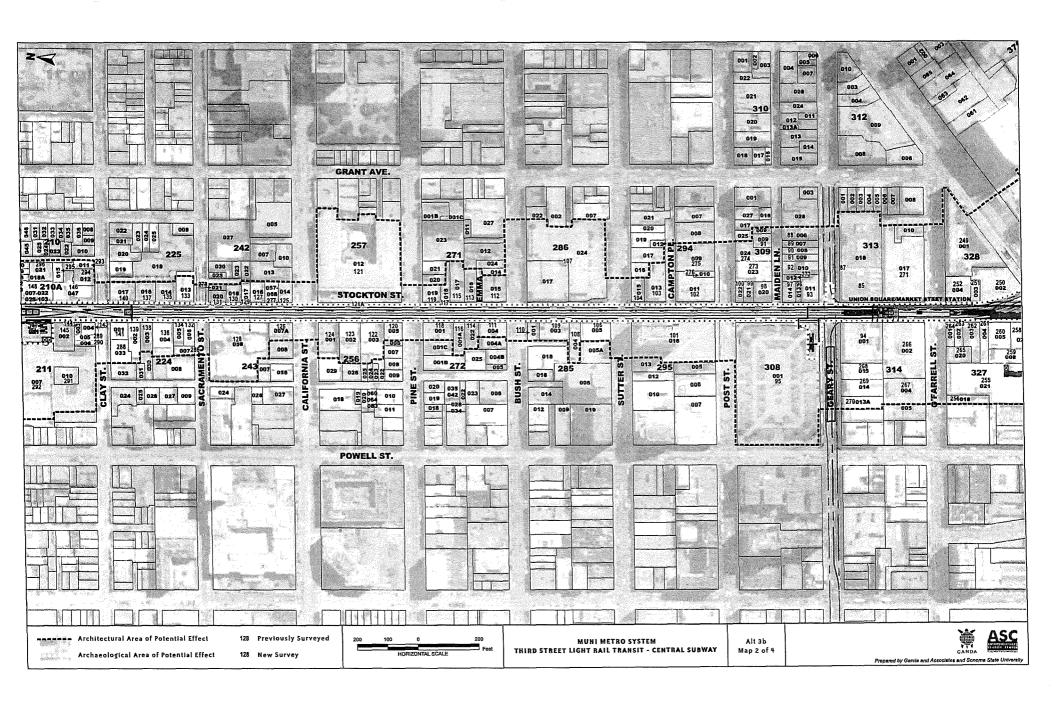
Alternative 3B Area of Potential Effects (APE) Archaeology and Arcitectural APE Alternative 3B - Index Map

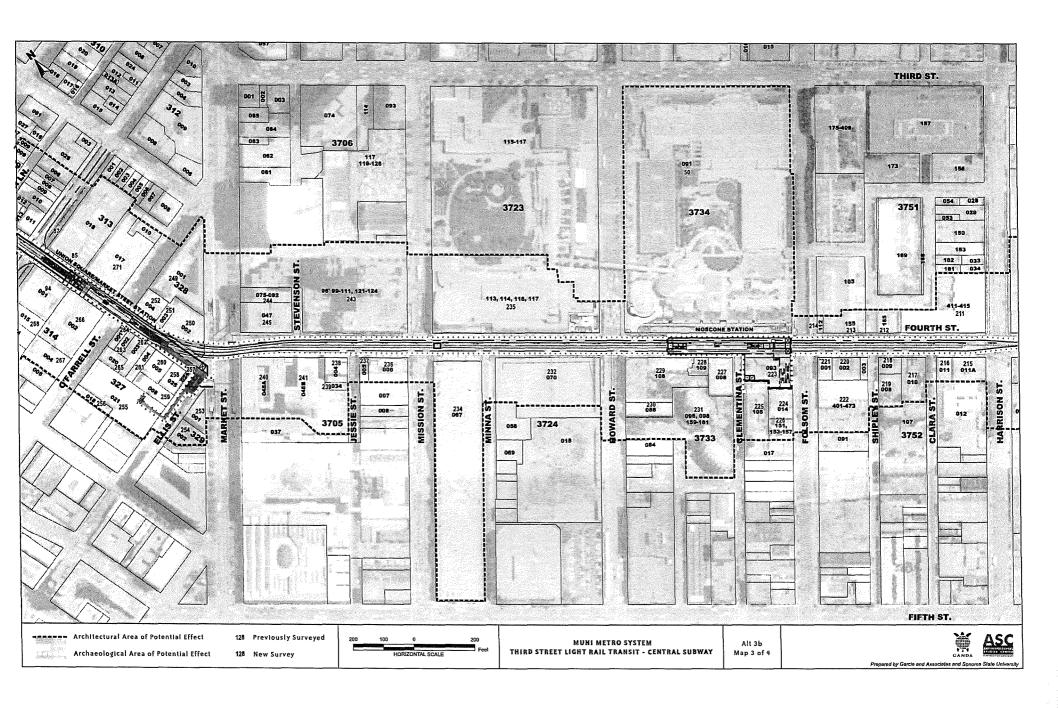


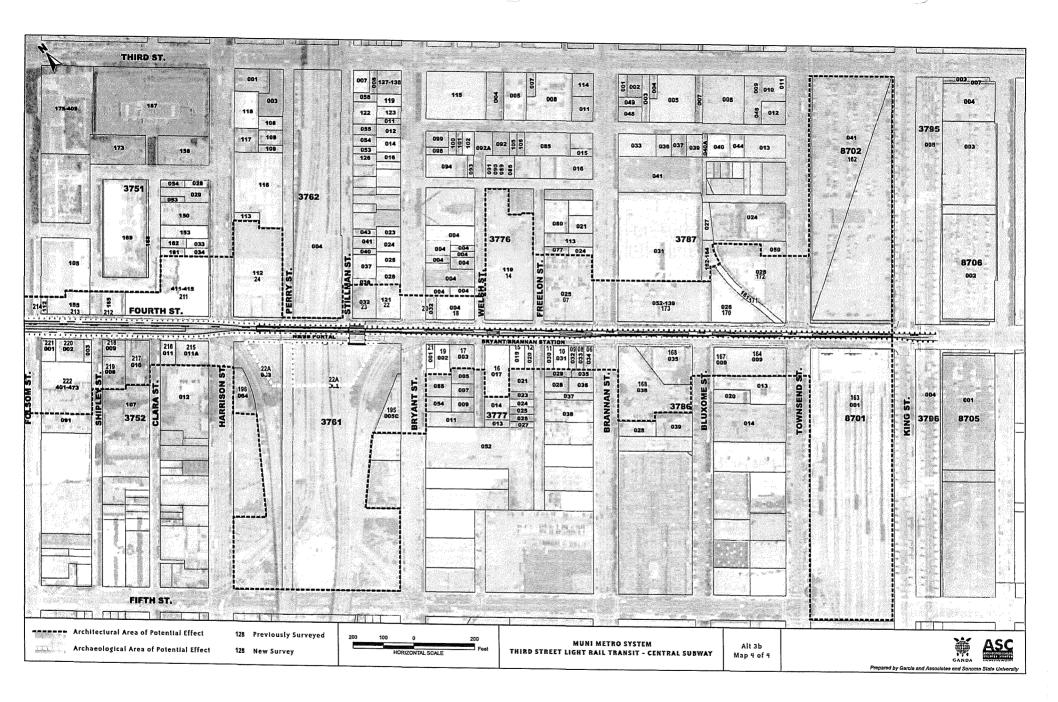


Prepared by Garcia and Associates and Sonoma State University










## OFFICE OF HISTORIC PRESERVATION DEPARTMENT OF PARKS AND RECREATION

P.O. BOX 942896 SACRAMENTO, CA 94296-0001 (916) 653-6624 Fax: (916) 653-9824 calshpo@ohp.parks.ca.gov www.ohp.parks.ca.gov

9 March 2007

Reply To: FTA970609A

Leslie Rogers, Regional Administrator US Department of Transportation Federal Transit Administration, Region IX 201 Mission Street, Suite 1650 San Francisco, CA 94105-1839





Re: APE Determination for the 3<sup>rd</sup> Street Light Rail, Initial Operating Segment, San Francisco, San Francisco County, CA

Dear Mr. Rogers:

Thank you for initiating consultation with me pursuant to Section 106 of the National Historic Preservation Act as amended and the implementing regulations codified in 36 CFR 800 with regards to the above referenced undertaking. You are requesting I review and comment on the revised APE for this undertaking.

As I presently understand it, the undertaking consists of extension of the light rail from the current terminus at Fourth and King Streets, primarily via subway, to a terminus in Chinatown on Stockton between Washington and Jackson Streets.

FTA had modified the APE for the undertaking as shown in the maps attached to your letter. After reviewing these maps, I find the determination of the APE satisfactory pursuant to 36 CFR 800.4(a)(1).

I look forward to continued consultation on this project. If you have any questions, please contact Amanda Blosser of my staff at (916) 653-9010 or e-mail at <a href="mailto:ablosser@parks.ca.gov">ablosser@parks.ca.gov</a>.

Sincerely,

Milford Wayne Donaldson, FAIA State Historic Preservation Officer

Susan K Stratton for

MWD:ab

Reply To: FTA080501A

## OFFICE OF HISTORIC PRESERVATION DEPARTMENT OF PARKS AND RECREATION

P.O. BOX 942896 SACRAMENTO, CA 94296-0001 (916) 653-6624 Fax: (916) 653-9824 calshpo@ohp.parks.ca.gov www.ohp.parks.ca.gov



July 9, 2008

Leslie T. Rogers, Regional Administrator Federal Transit Administration 201 Mission Street, Suite 1650 San Francisco, CA 94105-1839

RE: Finding of Effect for the Proposed San Francisco Municipal Transportation Agency Third Street Light Rail – Central Subway, San Francisco, CA

Dear Mr. Rogers:

You have provided me with the results of your efforts to determine whether the project described above may involve or affect historic properties. You have done this, and are consulting with me, in order to comply with Section 106 of the National Historic Preservation Act and implementing regulations codified at 36 CFR Part 800.

The Federal Transit Administration (FTA) has found that the proposed project will have an adverse effect on historic properties. I concur with this finding.

Thank you for considering historic properties as part of your project planning. If you have any questions, please contact Natalie Lindquist of my staff at your earliest convenience at (916) 654-0631 or e-mail at <a href="mailto:nlindquist@parks.ca.gov">nlindquist@parks.ca.gov</a>.

Sincerely,

Milford Wayne Donaldson, FAIA

Susan K Shatton for

State Historic Preservation Officer

## APPENDIX E TRANSPORTATION BACKUP

### APPENDIX E

## TRANSPORTATION ANALYSIS TECHNICAL MEMORANDUM

Tables E-1 through E-13 provide existing and 2030 Level of Service information, transit ridership, and parking conditions in the Central Subway Corridor. Figures E-1 through E-12 indicate proposed construction-related detours and truck restrictions in the Corridor.

TABLE E-1
ESTIMATED WEEKDAY A.M. PEAK HOUR TRANSIT RIDERSHIP COMPARISON

2000	2030 NO PROJECT /TSM	2030 Enhanced EIS/EIR ALIGNMENT	2030 FOURTH / STOCKTON ALIGNMENT OPTION A (LPA)	2030 FOURTH / STOCKTON ALIGNMENT OPTION B (MODIFIED LPA)
			<u> </u>	
	1	0.400.60.	0.0=0.6.460	0.400 (.000
	<del>-  </del>			<del>9,120</del> <u>6,32</u> 0
n/a	n/a			<del>5,520</del> <u>3,190</u>
<u>n/a</u>	<u>n/a</u>			<u>2,850</u>
	8,050 <u>5,650</u>	<u>13,450 12,490</u>	13,040 <u>12,510</u>	14,640 <u>12,360</u>
<del>3,680</del> <u>3,930</u>	n/a	n/a	n/a	n/a
<del>1,620</del> <u>1,720</u>	<del>5,100</del> <u>3,320</u>	<del>5,540</del> <u>3,290</u>	<del>5,090</del> <u>2,970</u>	<del>3,880</del> <u>3,070</u>
<del>12,700</del> <u>7,220</u>	<del>5,010</del> <u>10,950</u>	<del>3,170</del> <u>5,070</u>	<del>3,310</del> <u>5,060</u>	<del>3,220</del> <u>5,060</u>
<del>14,320</del> <u>12,870</u>	10,110 <u>14,270</u>	<del>8,710</del> <u>8,360</u>	8,400 <u>8,030</u>	<del>7,100</del> <u>8,130</u>
				<b></b>
<del>14,320</del> <u>12,870</u>		<del>22,160</del> <u>20,850</u>	<del>21,440</del> <u>20,540</u>	<del>21,740</del> <u>20,490</u>
0	<del>3,840</del> <u>7,050</u>	<del>7,840</del> <u>7,980</u>	<del>7,120</del> <u>7,670</u>	<del>7,420</del> <u>7,620</u>
0	0	<u>4,000 930</u>	<del>3,280 620</del>	<del>3,580</del> <u>570</u>
				T
20 500 10 620	22.260.26.600	25 650 26 760	27.060.27.540	29 190 27 200
				38,180 <u>37,390</u>
<del>01,330</del> <u>70,200</u>	<del>08,300</del> /0,/20	<del>03,390</del> <u>/0,330</u>	<u> </u>	<u>62,740 70,480</u>
81,940 89,820	<del>98,160</del> 103,710	<del>101,240</del> <u>107,290</u>	101,120 108,000	100,920 107,870
0	16,220 13,980	<del>19,300</del> <u>17,470</u>	19,180 18,180	18,980 18,050
0	0	3,080 3,580	2,960 4,290	<del>2,760</del> 4,160
	n/a n/a n/a  n/a  n/a  1.720  1.720  12,700  12,870  14,320  12,870  0  0  20,590  19,620  61,350  70,200  81,940  89,820  0	n/a     8,050 5,650       n/a     n/a       n/a     n/a       n/a     n/a       8,050 5,650       3,680 3,930     n/a       1,620 1,720     5,100 3,320       12,700 7,220     5,010 10,950       14,320 12,870     10,110 14,270       14,320 12,870     18,160 19,920       0     3,840 7,050       0     0       20,590 19,620     32,360 26,690       61,350 70,200     68,500 76,720       81,940 89,820     98,160 103,710       16,220 13,980	2000   2030 NO PROJECT   EIS/EIR   ALIGNMENT    n/a	2000 Z030 NO PROJECT EIS/EIR ALIGNMENT OPTION A (LPA)    1/2

n/a Not Applicable

Source: San Francisco Model, January 2007. Revised January 2008.

Notes: 1 Central Subways T-Third long-line to Visitacion Valley and T-Third short-line to 18th and Third Streets.

<sup>&</sup>lt;sup>2</sup> 15-Third Line shifts to 9X-San Bruno or to the T-Third line.

<sup>&</sup>lt;sup>3</sup> 45 Union/Stockton extended into Mission Bay.

TABLE E-2
ESTIMATED WEEKDAY P.M. PEAK HOUR TRANSIT RIDERSHIP COMPARISON

LRT/BUS LINE	2000	2030 NO PROJECT /TSM	2030 Enhanced EIS/EIR ALIGNMENT	2030 FOURTH / STOCKTON ALIGNMENT OPTION A (LPA)	2030 FOURTH / STOCKTON ALIGNMENT OPTION B (MODIFIED LPA)
CORRIDOR BOARDINGS		TI I			
RAIL					
T Long Line (1)	n/a	6,720-4,290	7,370 4,980	7,270-5,040	<del>7,850</del> 4,960
T Short line	n/a	n/a	4,530 2,630	4,080 2,640	4,810 2,620
T Very Short Line	n/a	n/a	2,370	2,350	2,350
Subtotal	255.45	6,720 4,290	<del>11,900</del> <u>9,980</u>	11,350 <u>10,030</u>	<del>12,660</del> - <u>9,930</u>
					,
BUS					
Line 15(2)	<del>3,500</del> <u>7,510</u>	n/a	n/a	n/a	n/a
Lines 9X, 9AX, 9BX	<del>1,300</del> <u>3,180</u>	<del>3,160</del> <u>1,980</u>	<del>3,190</del> <u>1,820</u>	<del>3,630</del> - <u>1,730</u>	<del>2,490</del> - <u>1,770</u>
Lines 30, 45(3)	<del>11,190</del> <u>5.020</u>	4 <del>,710</del> <u>8,560</u>	<del>2,550</del> <u>3,860</u>	<del>2,640</del> <u>3,810</u>	<del>2,500</del> <u>3,790</u>
Subtotal	<del>12,490</del> <u>15,170</u>	<del>7,870</del> <u>10,540</u>	<del>5,</del> 740 5,680	<del>6,270</del> <u>5,540</u>	4 <del>,990</del> <u>5,560</u>
TOTAL IN CORRIDOR:	<del>12,490</del> 15,170	14.590 14.830	<del>17,640</del> 15,660	<del>17.620</del> 15.570	<del>17,650</del> 15,490
	1 <del>2,490</del> 15,170	<del>2,100</del> 2,340	<del>5,150</del> <u>3,170</u>	5,130 3,080	<del>5.160</del> -3.000
Increase Over Existing:	0	0			
Increase Over No Project/TSM:	U	<u> </u>	<del>3,050</del> <u>830</u>	<del>3,030</del> <u>74</u> 0	<del>3,060</del> <u>66</u> 0
SYSTEM BOARDINGS	***************************************				
RAIL	<del>18,780</del> <u>16,690</u>	<del>27,130</del> <u>21,780</u>	<del>30,840</del> <u>29,600</u>	31,350 30.120	<del>32,620</del> <u>30,120</u>
BUS	4 <del>9,950</del> 51,400	<del>56,100</del> <u>58,830</u>	<del>57,650</del> <u>52,250</u>	54,750 52,310	<del>53,340</del> <u>52,260</u>
Increase Over Existing:	0	14,510 12,520	<del>19,760</del> 13,760	<del>17,370</del> 14,430	<del>17,230</del> 14,290
Increase Over No Project/TSM:	0	0	<del>5,250</del> 1,240	<del>2.860</del> 1.910	<del>2,720</del> - <u>1,770</u>

n/a Not Applicable

Source: San Francisco Model, January 2007. Revised January 2008.

Notes: 1 Central Subways T-Third long-line to Visitacion Valley and T-Third short-line to 18<sup>th</sup> and Third Streets.

<sup>&</sup>lt;sup>2</sup> 15-Third Line shifts to 9X-San Bruno or to the T-Third line.

<sup>&</sup>lt;sup>3</sup> 45 Union/Stockton extended into Mission Bay.

E-6

TABLE E-3

## ESTIMATED DAILY TRANSIT RIDERSHIP

# SUMMARY OF ORIGIN-DESTINATION PATTERNS FOR 15-THIRD BUS LINE

Total	3,911	5,701	520	695	2,473	2,054	4,954	1,060	±6±	384	878	805	99	24,289
North Bay						28								<del>38</del>
Enst Bay		<i>1</i> 7			88	59	115							<del>586</del>
South Bay	284	94			75	207	314	19	58		75	75		1,243
Superdistriet 4	187	121	48		911		45				<del>91</del>			533
Superdistrict 3	262	110	<del>17</del>	24	75		71				64			623
Superdistrict 2	101	139		39	7,	44	107		<del>5</del> 2		<del>12</del>		30	685
<del>Chinatown –</del> North Beach	476	999		75	553	<del>566</del>	935	321	184	14	43			3,832
Financial District  Civic Center	262	945		<del>560</del>	230	48	606				230			2,885
<del>VWOS</del>	762	1,775	37	107	53	7.5	926	19	135	28	<del>261</del>			4,204
<del>Potrero-</del> <del>Mission Bay</del>		163	28	32	182	195	136					<del>38</del>		764
Mission Bernal	62	б					408							496
Bayview Hunters Point	754	1,010	264	155	825	543	700	312	370	бб	681	174		5,346
Vis Valley- Crocker Amazon	744	640	115		250	289	500	€0€	24	243	16	675	$\theta\varepsilon$	3,460
	Vis Valley— Crocker Amazon	Bayview Hunters Point	Mission Bernal	Potrero- Mission Bay	SOMA	Financial District— Civic Center	Chinatown North Beach	Superdistrict 2	Superdistriet 3	Superdistrict 4	South Bay	East Bay	North Bay	Total
						<del>W</del>	FRO			L	L	!	L	

E-7

TABLE E-4

## ESTIMATED DAILY TRANSIT RIDERSHIP

# SUMMARY OF ORIGIN-DESTINATION PATTERNS FOR ALL CORRIDOR ROUTES

## (9AX, 9BX, 9X, 15, 30, 45)

		FROM													
	Vis-Valley— Crocker-Amazon	Bayview Hunters Point	Mission Bernal	Potrero- Mission Bay	SOMA	Financial District	Chinotown North	Beach	Superdistrict 2	Superdistrict 3	Superdistrict 4	South Bay	East-Bay	North Bay	Total
Vis Valley-	1,935	694	211	87	1,070	895		2,783	958	135	91.7	141	594	30	8,874
Bayview Hunters Point	178	1,010	264	1-55	£883	859	000	258	<del>716</del>	<del>085</del>	66	661	174		558.5
Mission Bernal	597	đ		49	+			674		$\theta \hat{\epsilon} \hat{\epsilon}$					<i>t</i> <del>1.3</del> 47
Potrero- Mission Bay	45	163	- 54	42	109	095		280		134		91	58		1,924
<del>VW0S</del>	1,587	2,268	516	347	1,324	227		4,012	547	2,220	103	485			13,150
Financial District  Civic Center	1,064	1,064		<del>§19</del>	1,433	727	î	2,633		2,768		404			10,122
Chinatown— North Beach	1,684	1,356	246	551	762,791	1 487	1,707	3,273	530	7,404	133	321	339	601	20.223
Superdistrict 2	<del>757</del>	155		39	787	70		376		48		<del>5</del> 2		30	1.203
Superdistrict 3	434	232	46	105	516	1 750	1,,70	2,904	44	<del>148</del>	91	153	961		7.784
8 Superdistrict	295	121	84		911	رر	7.77	251		+115		91			983
<del>Зопір Вау</del>	335	\$			356	191	107	387	88	581		85	7.5		656.1
Eust Bay	911	77.			148	0.5		173		<del>262</del>					815
<sub>И</sub> оци Вау	ı					٥٢	67								87
<del>Total</del>	8,831	   <del>1</del> 61,7	1,133	\$06'1	9766	170 7	0,001	18,405	189'1	15,149	97.9	1,782	1,406	691	74.268

## TABLE E-5

## LEVEL OF SERVICE DESCRIPTIONS

## FOR SIGNALIZED INTERSECTIONS

LEVEL OF SERVICE	CONTROL DELAY / VEHICLE (s/veh)	DESCRIPTION
A	≤ 10.0	Free flow and insignificant delays. No approach phase is fully used by traffic and no vehicle waits longer than one red signal indication.
В	> 10 - 20	Stable operation and minimum delays. An occasional approach phase is fully used. Many drivers begin to feel somewhat restricted.
С	> 20 - 35	Stable operation and acceptable delays. Major approach phases are fully used. Most drivers feel somewhat restricted.
D	> 35- 55	Approaching unstable and tolerable delays. Drivers may have to wait through more than one red signal indication. Vehicle queues may develop, but dissipate rapidly, without excessive delays.
Е	> 55 - 80	Unstable operation and significant delays. Vehicles may wait through several signal cycles.  Long queues sometimes form upstream from intersection.
F	> 80	Forced flow and excessive delays. Represents jammed conditions. Intersection operates below capacity with low volumes. Vehicles queues may block upstream intersections.
Source: H	ighway Capacity I	Manual 2000, Transportation Research Board, 2004.

## **TABLE E-6**

## LEVEL OF SERVICE DESCRIPTIONS

## FOR CLASS IV URBAN STREETS

LEVEL OF SERVICE	AVERAGE OPERATING SPEED (mph)	DESCRIPTION
A	> 25	Primarily free-flow operations at average travel speeds. Vehicles are unimpeded in their ability to maneuver within the traffic stream. Stopped delay at signalized intersections is minimal.
В	> 19-25	Reasonably unimpeded operations at average travel speeds. The ability to maneuver within the traffic stream is only slightly restricted and stopped delays are not bothersome.
С	> 13-19	Stable operations; but ability to maneuver and change lanes midblock may be more restricted. Longer queues and/or adverse signal coordination may contribute to lower travel speeds.
D	> 9-13	Range in which small increases in flow cause substantial increases in delay due to adverse signal progression, inappropriate signal timing, and/or high volumes.
Е	> 7-9	Combination of adverse progression, high signal density, high volumes, extensive delays at critical intersections, and inappropriate signal timing.
F	≤ 7	Extremely low speeds. Intersection congestion is likely at critical signalized locations, with high delays and extensive queuing. Adverse progression is frequently a contributor to this condition.
		fanual 2000, Exhibit 15-2.

Note: Class IV Urban Streets are those with speeds in the range of 25 to 35 miles per hour.

TABLE E-7
A. M. PEAK HOUR INTERSECTION PERFORMANCE COMPARISON

INTERSECTION	EXISTING CONDITIONS	2030 NO PROJECT / TSM ALTERNATIVE	2030 ENHANCED EIS/EIR ALTERNATIVE	2030 FOURTH / STOCKTON ALTERNATIVE OPTION A (LPA)	2030 FOURTH / STOCKTON ALTERNATIVE OPTION B (MODIFIED LPA)
Third Street / King Street	D	<del>D</del> <u>E</u>	F	F	F
Fourth Street / King Street	Е	Е	<del>D</del> E	Е	Е
Fourth Street / Harrison Street	В	<u> E-C</u>	С	С	F
Sixth Street / Brannan Street	F	F	F	F	F
Fourth Street/ Bryant Street	В	В	С	С	D

Note: Shaded cells indicate intersections where the Project would contribute more than five percent to the overall growth of an intersection with cumulative significant impacts.

Bold indicates a project-specific impact.

Source: San Francisco Department of Parking and Traffic, March and May 2007. Revised January 2008.

TABLE E-8
P. M. PEAK HOUR INTERSECTION PERFORMANCE COMPARISON

INTERSECTION	EXISTING CONDITIONS	2030 NO PROJECT / TSM ALTERNATIVE	2030 ENHANCED EISÆIR ALTERNATIVE	2030 FOURTH / STOCKTON ALTERNATIVE OPTION A (LPA)	2030 FOURTH / STOCKTON ALTERNATIVE OPTION B (MODIFIED LPA)
Third Street /					
King Street	F	F	F	F	F
Fourth Street /					
King Street	F	F	F	F	F
Fourth Street /					
Harrison Street	В	C	D	Е	F
Sixth Street /					
Brannan Street	F	F	F	F	F
Fourth Street /					
Bryant Street	<u>C-B</u>	С	В	<del>D</del> - <u>C</u>	D

Note: Shaded cells indicated intersections where the Project would contribute more than five percent to the overall growth of an intersection with cumulative significant impacts.

**Bold** indicates a project-specific impact.

Source: San Francisco Department of Parking and Traffic, March 2007. Revised January 2008.

TABLE E-9
EXISTING PARKING CONDITIONS

	APPROXIMATE NUMBER OF ON-STREET PARKING SPACES		PERCE	ER AND NTAGE JPIED		
SEGMENT	WEST	EAST	TOTAL	NO.	%	NOTES
Third Street:						
King to Townsend Streets	13	10	23	20	87	
Townsend to Brannan Streets	19	16	35	20	57	
Brannan to Bryant Streets	21	13	34	25	74	
Subtotal (Third Street)	53	39	92	65	71	
Fourth Street:						
King to Townsend Streets	0	0	0	0	0	
Townsend to Brannan Streets	5	15	20	14	70	
Brannan to Bryant Streets	20	16	36	30	83	
Bryant to Harrison Streets <sup>1</sup>	17	12	29	N/A	N/A	
	42	43	85			With Bryant and Harrison
Subtotal (Fourth Street)	(25)	(31)	(56)	(44)	(79)	(Without Bryant and Harrison)
	1	1				
Stockton Street:						
Geary to Post Streets	0	10	10	4	40	
Clay to Washington Streets	11	3	14	11	79	
Washington to Jackson Streets		<u>12</u>	<u>20</u>	<u>18</u>	<u>90</u>	
Subtotal (Stockton Street)	<del>11</del> - <u>19</u>	<del>13</del> - <u>25</u>	<del>24</del> <u>44</u>	<u>15-33</u>	63- <u>75</u>	
TOTAL CORRIDOR <sup>2</sup>	<del>106</del> - <u>114</u> <del>(89)</del> <u>(97)</u>	95- <u>107</u> (83) (95)	201-221 (172) (192)	(109) (142)	 (74)	With Bryant and Harrison (Without Bryant and Harrison

Source: San Francisco Department of Parking and Traffic, October 2006 and May 2007. Revised January 2008.

This segment of Fourth Street was under construction during the recent counts. Therefore, no parking occupancy data was available.

TABLE E-10
2030 PARKING CONDITIONS

	APPRO	XIMATE NUMBER	OF ON-STREET PAR	KING SPACES
SEGMENT	NO PROJECT / TSM ALTERNATIVE	ENHANCED EIS/EIR ALTERNATIVE	FOURTH / STOCKTON ALTERNATIVE OPTION A (LPA)	FOURTH / STOCKTON ALTERNATIVE OPTION B (MODIFIED LPA)
Third Street:				
King to Townsend Brannan Streets	23	0	23	23
Townsend to Brannan Streets	35	35	35	35
Brannan to Bryant Streets	34	0	34	34
Subtotal (Third Street)	92	35	92	92
Fourth Street:				
King to Townsend Streets	0	0	0	0
Townsend to Brannan Streets	20	20	2	Semi-Exclusive <del>0</del> - <u>2</u>
				Mixed-Flow 5
Brannan to Bryant Streets	36	0	36	Semi-Exclusive 7
				Mixed-Flow 3-7
Bryant to Harrison Streets	29	29	29	Both 0
Subtotal (Fourth Street)	85	49	67	Semi-Exclusive 7-9
				Mixed-Flow <u>8-12</u>
Stockton Street:				
Geary to Post Streets	10	2	5	10
Clay to Washington Streets	14	4	8	10
Washington to Jackson Streets	20	20	20	18
Subtotal	<del>24</del> - <u>44</u>	<del>6</del> - <u>26</u>	<del>13</del> - <u>33</u>	<del>20</del> - <u>38</u>
TOTAL CORRIDOR	201 221	00.110	172 100	Semi-Exclusive
	<del>201</del> - <u>221</u>	<del>90</del> - <u>110</u>	<del>172</del> <u>192</u>	119-139
				Mixed-Flow 120-142

Source: San Francisco Department of Parking and Traffic, October 2006 and May 2007. Revised January 2008.

NOTE: Under Alternative 3B up to three parking spaces would potentially be removed on the north side of Ellis Street to accommodate the expansion of One Stockton Street (the Apple Store) access/egress into the public sidewalk area.

#### TABLE E-11

#### ESTIMATED PM PEAK PERIOD RIDERSHIP BY CENTRAL SUBWAY STATION 2030 CONDITIONS

STATION	2030 NO PROJECT /TSM	2030 ENHANCED EIS/EIR ALIGNMENT	2030 FOURTH / STOCKTON ALIGNMENT OPTION A (LPA)	2030 FOURTH / STOCKTON ALIGNMENT OPTION B (MODIFIED LPA)
Fourth and King		9,580 8,200	9,750 9,800	9,400-8,900
Fourth and Brannan				3.840 1,500
Third (between King and Townsend)		1,880 <u>1,800</u>	***	
Moscone	***	2.830 2,400	1,800 1,700	1,740 1,300
Market Street		7,130 6,500	8,370 7,000	8,960 6,700
Union Square		1,140-800	0,570 7,000	0,700 0,700
Chinatown		2,510 2,700	<del>3,350</del> - <u>3,900</u>	3,130 <u>3,700</u>
TOTAL IN CORRIDOR:		25,070 22,400	23,270 22,400	27,070 22,100

Source: San Francisco Model, January 2007, Revised January 2008,

NOTE: Under Alternative 3B up to three parking spaces would potentially be removed on the north side of Ellis Street to accommodate the expansion of the One Stockton Street (the Apple Store) access/egress into the public sidewalk area.

TABLE E-12
TRAFFIC VOLUME PROJECT CONTRIBUTIONS

#### WEEKDAY AM PEAK HOUR

Intersection	N	orthbound		s	outhbour	ıd		Eastbound		W	estbound		Total
	L	Т	R	L	T	R	L	T	R	<u> </u>	T	R	
1. Fourth/King													
Existing	4	26	22	75	321	281	53	1805	32	48	779	24	3470
2030 No Project	11	149	88	158	922	406	63	1531	36	150	1232	78	4824
2030 Enhanced EIR/EIS	0	149	88	158	922	406	83	1536	36	150	1243	78	4849
Change from 2030 No Project	-11	0	0	0	0	0	20	5	0	0	11	0	25
Contribution to Total 2030 Volume	0.0%	0.0%	0.0%	0.0%	0.0%	0.0%	24.1%	0.3%	0.0%	0.0%	0.9%	0.0%	0.5%
Change as % of Growth Existing to EIR/EIS	275.0%	0.0%	0.0%	0.0%	0.0%	0.0%	66.7%	-1.9%	0.0%	0.0%	2.4%	0.0%	1.8%
2030 4th-Stockton Option A	0	149	88	0	922	376	63	1531	36	150	1243	78	4636
Change from 2030 No Project	-11	0	0	-158	0	-30	0	0	0	0	11	0	-188
Contribution to Total 2030 Volume Change as % of Growth Existing to Option	0.0%	0.0%	0.0%	0.0%	0.0%	-8.0%	0.0%	0.0%	0.0%	0.0%	0.9%	0.0%	-4.1%
ΑΑ	275.0%	0.0%	0.0%	210.7%	0.0%	-31.6%	0.0%	0.0%	0.0%	0.0%	2.4%	0.0%	-16.1%
2030 4th-Stockton Option B	0	299	88	0	872	306	63	1531	36	150	1293	78	4716
Change from 2030 No Project	-11	150	0	-158	-50	-100	0	0	0	0	61	0	-108
Contribution to Total 2030 Volume Change as % of Growth Existing to Option	0.0%	50.2%	0.0%	0.0%	-5.7%	-32.7%	0.0%	0.0%	0.0%	0.0%	4.7%	0.0%	-2.3%
В	275.0%	54.9%	0.0%	210.7%	-9.1%	-400.0%	0.0%	0.0%	0.0%	0.0%	11.9 <u>%</u>	0.0%	-8.7%
4. Fourth/Bryant													
Existing	0	0	0	127	595	0	0	1425	171	0	0	0	2318
2030 No Project	0	00	0	188	1095	0	0	1625	671	0	00	0	3579
2030 Enhanced EIR/EIS	0	0	0	188	1095	0	0	1625	621	0	0	0	3529
Change from 2030 No Project	0	0	0	0	0	0	0	0	-50	0	0	0	-50
Contribution to Total 2030 Volume	0.0%	0.0%	0.0%	0.0%	0.0%	0.0%	0.0%	0.0%	-8.1%	0.0%	0.0%	0.0%	-1.4%
Change as % of Growth Existing to EIR/EIS	0.0%	0.0%	0.0%	0.0%	0.0%	0.0%	0.0%	0.0%	-11.1%	0.0%	0.0%	0.0%	-4.1%
2030 4th-Stockton Option A	0	0	0	188	1015	0	0	1625	541	0	0	0	3369
Change from 2030 No Project	0	0	0	0	-80	0	0	0	-130	0	0	0	-210
Contribution to Total 2030 Volume Change as % of Growth Existing to Option	0.0%	0.0%	0.0%	0.0%	-7.9%	0.0%	0.0%	0.0%	-24.0%	0.0%	0.0%	0.0%	-6.2%
Α	0.0%	0.0%	0.0%	0.0%	-19.0%	0.0%	0.0%	0.0%	-35.1%	0.0%	0.0%	0.0%	-20.0%
2030 4th-Stockton Option B	0	0	155	188	845	0	0	1775	421	0	0	0	3384

Change from 2030 No Project	0	0	155	0	-250	0	0	150	-250	o	0	0	-195
Contribution to Total 2030 Volume Change as % of Growth Existing to Option	0.0%	0.0%	100.0%	0.0%	-29.6% -	0.0%	0.0%	8.5%	-59.4% -	0.0%	0.0%	0.0%	-5.8%
В	0.0%	0.0%	100.0%	0.0%	100.0%	0.0%	0.0%	42.9%	100.0%	0.0%	0.0%	0.0%	-18.3%
5. Fourth/Harrison													
Existing	0	0	0	0	1276	171	0	0	0	137	1034	0	2618
2030 No Project	0	0	0	0	1595	179	0	0	0	379	2295	0	4448
2030 Enhanced EIR/EIS	0	0	0	0	1595	179	0	0	0	379	2295	0	4448
Change from 2030 No Project	0	0	0	0	0	0	0	0	0	0	0	0	0
Contribution to Total 2030 Volume	0.0%	0.0%	0.0%	0.0%	0.0%	0.0%	0.0%	0.0%	0.0%	0.0%	0.0%	0.0%	0.0%
Change as % of Growth Existing to EIR/EIS	0.0%	0.0%	0.0%	0.0%	0.0%	0.0%	0.0%	0.0%	0.0%	0.0%	0.0%	0.0%	0.0%
2030 4th-Stockton Option A	0	0	0	0	1515	179	0	. 0	0	379	2295	0	4368
Change from 2030 No Project	0	0	0	0	-80	0	0	0	0	0	0	0	-80
Contribution to Total 2030 Volume Change as % of Growth Existing to Option	0.0%	0.0%	0.0%	0.0%	-5.3%	0.0%	0.0%	0.0%	0.0%	0.0%	0.0%	0.0%	-1.8%
A	0.0%	0.0%	0.0%	0.0%	-33.5%	0.0%	0.0%	0.0%	0.0%	0.0%	0.0%	0.0%	-4.6%
2030 4th-Stockton Option B	0	0	0	0	1495	179	0	0	0	229	2295	0	4198
Change from 2030 No Project	0	0	0	0	-100	0	0	0	0	-150	0	0	-250
Contribution to Total 2030 Volume Change as % of Growth Existing to Option	0.0%	0.0%	0.0%	0.0%	-6.7%	0.0%	0.0%	0.0%	0.0%	-65.5%	0.0%	0.0%	-6.0%
В	0.0%	0.0%	0.0%	0.0%	-45.7%	0.0%	0.0%	0.0%	0.0%	-163.0%	0.0%	0.0%	-15.8%
6. Third/King													
Existing	50	389	185	0	0	0	640	1250	12	187	773	16	3502
2030 No Project	142	401	296	0	0	0	419	1304	29	431	1318	32	4372
2030 Enhanced EIR/EIS	153	401	296	0	0	0	399	1304	29	431	1318	32	4363
Change from 2030 No Project	11	0	0	0	0	0	-20	0	0	0	0	0	-9
Contribution to Total 2030 Volume	7.2%	0.0%	0.0%	0.0%	0.0%	0.0%	-5.0%	0.0%	0.0%	0.0%	0.0%	0.0%	-0.2%
Change as % of Growth Existing to EIR/EIS	10.7%	0.0%	0.0%	0.0%	0.0%	0.0%	8.3%	0.0%	0.0%	0.0%	0.0%	0.0%	-1.0%
2030 4th-Stockton Option A	153	401	296	0	0	0	419	1304	29	431	1318	32	4383
Change from 2030 No Project	11	0	0	0	0	0	0	0	0	0	0	0	11
Contribution to Total 2030 Volume Change as % of Growth Existing to Option	7.2%	0.0%	0.0%	0.0%	0.0%	0.0%	0.0%	0.0%	0.0%	0.0%	0.0%	0.0%	0.3%
ΑΑ	10.7%	0.0%	0.0%	0.0%	0.0%	0.0%	0.0%	0.0%	0.0%	0.0%	0.0%	0.0%	1.2%
2030 4th-Stockton Option B	153	251	296	0	0	0	419	1254	29	431	1368	32	4233
Change from 2030 No Project	11	-150	0	0	0	0	0	-50	0	0	50	0	-139
Contribution to Total 2030 Volume Change as % of Growth Existing to Option	7.2%	-59.8%	0.0%	0.0%	0.0%	0.0%	0.0%	-4.0%	0.0%	0.0%	3.7%	0.0%	-3.3%
В	10.7%	108.7%	0.0%	0.0%	0.0%	0.0%	0.0%	-1250.0%	0.0%	0.0%	8.4%	0.0%	-19.0%

8. Sixth/Brannan		,											J
Existing	0	1456	925	0	871	138	0	348	242	261	314	149	4704
2030 No Project	0	1722	894	0	1201	225	0	214	354	468	668	138	5884
2030 Enhanced EIR/EIS	0	1722	894	0	1201	225	0	214	354	468	668	138	5884
Change from 2030 No Project	0	0	0	0	0	0	0	0	0	0	0	0	0
Contribution to Total 2030 Volume	0.0%	0.0%	0.0%	0.0%	0.0%	0.0%	0.0%	0.0%	0.0%	0.0%	0.0%	0.0%	0.0%
Change as % of Growth Existing to EIR/EIS	0.0%	0.0%	0.0%	0.0%	0.0%	0.0%	0.0%	0.0%	0.0%	0.0%	0.0%	0.0%	0.0%
2030 4th-Stockton Option A	0	1722	894	0	1231	225	0	214	354	468	668	138	5914
Change from 2030 No Project	0	0	0	0	30	0	0	0	0	0	0	0	30
Contribution to Total 2030 Volume Change as % of Growth Existing to Option	0.0%	0.0%	0.0%	0.0%	2.4%	0.0%	0.0%	0.0%	0.0%	0.0%	0.0%	0.0%	0.5%
Α.	0.0%	0.0%	0.0%	0.0%	8.3%	0.0%	0.0%	0.0%	0.0%	0.0%	0.0%	0.0%	2.5%
2030 4th-Stockton Option B	0	1722	894	0	1276	225	0	214	354	468	668	138	5959
Change from 2030 No Project	0	0	0	0	75	0	0	0	0	0	0	0	75
Contribution to Total 2030 Volume Change as % of Growth Existing to Option	0.0%	0.0%	0.0%	0.0%	5.9%	0.0%	0.0%	0.0%	0.0%	0.0%	0.0%	0.0%	1.3%
В	0.0%	0.0%	0.0%	0.0%	18.5%	0.0%	0.0%	0.0%	0.0%	0.0%	0.0%	0.0%	6.0%
Note: Shaded cells indicate intersection critical approaches where the Project contribution exceeds five percent of projected growth.													

TABLE E-13
TRAFFIC VOLUME PROJECT CONTRIBUTIONS

#### WEEKDAY PM PEAK HOUR

Intersection	1	Northbound	t	1	Southboun	d		Eastbound	d		Westbound	l	Total
	L	Т	R	L	Т	R	L	Т	R	L	Т	R	
1. Fourth/King													
Existing	43	57	43	63	235	577	178	2045	18	8	1151	47	4465
2030 No Project	88	177	104	80	423	629	249	2194	27	53	1325	78	5427
2030 Enhanced EIR/EIS	0	177	104	80	423	629	269	2164	27	53	1413	78	5417
Change from 2030 No Project	-88	0	0	0	0	0	20	-30	0	0	88	0	-10
Contribution to Total 2030 Volume	0.0%	0.0%	0.0%	0.0%	0.0%	0.0%	7.4%	-1.4%	0.0%	0.0%	6.2%	0.0%	-0.2%
Change as % of Growth Existing to EIR/EIS	204.7%	0.0%	0.0%	0.0%	0.0%	0.0%	22.0%	25.2%	0.0%	0.0%	33.6%	0.0%	-1.1%
2030 4th-Stockton Option A	0	177	104	80	423	629	99	2464	27	53	1413	78	5547
Change from 2030 No Project	-88	0	0	0	0	0	-150	270	0	0	88	0	120
Contribution to Total 2030 Volume Change as % of Growth Existing to Option	0.0%	0.0%	0.0%	0.0%	0.0%	0.0%	151.5%	11.0%	0.0%	0.0%	6.2%	0.0%	2.2%
A_	204.7%	0.0%	0.0%	0.0%	0.0%	0.0%	189.9%	64.4%	0.0%	0.0%	33.6%	0.0%	11.1%
2030 4th-Stockton Option B	0	247	104	186	313	399	269	2424	27	53	1473	78	5573
Change from 2030 No Project	-88	70	0	106	-110	-230	20	230	0	0	148	0	146
Contribution to Total 2030 Volume Change as % of Growth Existing to Option	0.0%	28.3%	0.0%	0.0%	-35.1%	-57.6%	7.4%	9.5%	0.0%	0.0%	10.0%	0.0%	2.6%
8 A F A I I D	204.7%	36.8%	0.0%	86.2%	-141.0%	129.2%	22.0%	60.7%	0.0%	0.0%	46.0%	0.0%	13.2%
4. Fourth/Bryant		•	•	104	004	•		0.40	405		•		4004
Existing	0	0	0	164	684	0	0	948	135	0	0	0	1931
2030 No Project	0	0	0	226	1013	0	0	1458	223	0	0	0	2920
2030 Enhanced EIR/EIS	0	0	0	226	1013	0	0	1508	223	0	0	0	2970
Change from 2030 No Project	0	0	0	0	0	0	0	50	0	0	0	0	50
Contribution to Total 2030 Volume	0.0%	0.0%	0.0%	0.0%	0.0%	0.0%	0.0%	3.3%	0.0%	0.0%	0.0%	0.0%	1.7%
Change as % of Growth Existing to EIR/EIS	0.0%	0.0%	0.0%	0.0%	0.0%	0.0%	0.0%	8.9%	0.0%	0.0%	0.0%	0.0%	4.8%
2030 4th-Stockton Option A	0	0	0	226	933	0	0	1578	223	0	0	0	2960
Change from 2030 No Project	0	0	0	0	-80	0	0	120	0	0	0	0	40
Contribution to Total 2030 Volume	0.0%	0.0%	0.0%	0.0%	-8.6%	0.0%	0.0%	7.6%	0.0%	0.0%	0.0%	0.0%	1.4%

Change as % of Growth Existing to Option A	0.0%	0.0%	0.0%	0.0%	-32.1%	0.0%	0.0%	19.0%	0.0%	0.0%	0.0%	0.0%	3.9%
2030 4th-Stockton Option B	0	0	85	276	583	0	0	1458	143	0	0	0	2545
Change from 2030 No Project	0	0	85	50	-430	0	0	0	-80	0	0	0	-375
Contribution to Total 2030 Volume	0.0%	0.0%	100.0%	18.1%	-73.8%	0.0%	0.0%	0.0%	-55.9%	0.0%	0.0%	0.0%	-14.7%
Change as % of Growth Existing to Option	0.0%	0.0%_	100.0%	44.6%	425.7%	0.0%	0.0%	0.0%	-1000.0%	0.0%	0.0%	0.0%	-61.1%
5. Fourth/Harrison													
Existing	0	0	0	0	1500	268	0	0	0	232	1569	0	3569
2030 No Project	0	0	0	0	1939	455	0	0	0	182	1626	0	4202
2030 Enhanced EIR/EIS	0	0	0	0	1939	455	0	0	0	182	1626	0	4202
Change from 2030 No Project	0	0	0	0	0	0	0	0	0	0	0	0	0
Contribution to Total 2030 Volume	0.0%	0.0%	0.0%	0.0%	0.0%	0.0%	0.0%	0.0%	0.0%	0.0%	0.0%	0.0%	0.0%
Change as % of Growth Existing to EIR/EIS	0.0%	0.0%	0.0%	0.0%	0.0%	0.0%	0.0%	0.0%	0.0%	0.0%	0.0%	0.0%	0.0%
2030 4th-Stockton Option A	0	0	0	0	1859	615	0	0	0	182	1626	0	4282
Change from 2030 No Project	0	0	0	0	-80	160	0	0	0	0	0	0	80
Contribution to Total 2030 Volume Change as % of Growth Existing to Option	0.0%	0.0%	0.0%	0.0%	-4.3%	26.0%	0.0%	0.0%	0.0%	0.0%	0.0%	0.0%	1.9%
A	0.0%	0.0%	0.0%	0.0%	-22.3%	46.1%	0.0%	0.0%	0.0%	0.0%	0.0%	0.0%	11.29
2030 4th-Stockton Option B	0	0	0	0	1559	775	0	0	0	182	1626	0	4142
Change from 2030 No Project	0	0	0	0	-380	320	0	0	0	0	0	0	-60
Contribution to Total 2030 Volume Change as % of Growth Existing to Option	0.0%	0.0%	0.0%	0.0%	-24.4%	41.3%	0.0%	0.0%	0.0%	0.0%	0.0%	0.0%	-1.49
B	0.0%	0.0%	0.0%	0.0%	-644.1%	63.1%	0.0%	0.0%	0.0%	0.0%	0.0%	0.0%	-10.59
6. Third/King				i I									
Existing	107	642	224	0	0	0	1032	1039	37	130	1153	45	4409
2030 No Project	199	1583	506	0	0	0	1178	1088	112	498	1257	64	6485
2030 Enhanced EIR/EIS	287	1553	536	0	0	0	1138	1098	112	498	1257	64	6543
Change from 2030 No Project	88	-30	30	0	0	0	-40	10	0	0	0	0	58
Contribution to Total 2030 Volume	30.7%	-1.9%	5.6%	0.0%	0.0%	0.0%	-3.5%	0.9%	0.0%	0.0%	0.0%	0.0%	0.9%
Change as % of Growth Existing to EIR/EIS	48.9%	-3.3%	9.6%	0.0%	0.0%	0.0%	-37.7%	16.9%	0.0%	0.0%	0.0%	0.0%	2.7%
2030 4th-Stockton Option A	287	1513	506	0	0	0	1428	1108	112	498	1257	64	6773
Change from 2030 No Project	88	-70	0	0	0	0	250	20	0	0	0	0	288
Contribution to Total 2030 Volume Change as % of Growth Existing to Option	30.7%	-4.6%	0.0%	0.0%	0.0%	0.0%	17.5%	1.8%	0.0%	0.0%	0.0%	0.0%	4.3%
A	48.9%	-8.0%	0.0%	0.0%	0.0%	0.0%	63.1%	29.0%	0.0%	0.0%	0.0%	0.0%	12.29
2030 4th-Stockton Option B	287	1513	506	0	0	0	1514	1088	112	498	1317	64	6899
Change from 2030 No Project	88	-70	0	0	0	0	336	0	0	0	60	0	414

Contribution to Total 2030 Volume Change as % of Growth Existing to Option	30.7%	-4.6%	0.0%	0.0%	0.0%	0.0%	22.2%	0.0%	0.0%	0.0%	4.6%	0.0%	6.0%
B	48.9%	-8.0%	0.0%	0.0%	0.0%	0.0%	69.7%	0.0%	0.0%	0.0%	36.6%	0.0%	16.6%
8. Sixth/Brannan													
Existing	0	1476	610	0	1611	84	0	331	486	769	684	42	6093
2030 No Project	0	1607	838	0	1948	263	0	404	541	569	769	18	6957
2030 Enhanced EIR/EIS	0	1657	898	0	1948	263	0	404	541	569	769	18	7067
Change from 2030 No Project	0	50	60	0	0	0	0	0	0	0	0	0	110
Contribution to Total 2030 Volume	0.0%	3.0%	6.7%	0.0%	0.0%	0.0%	0.0%	0.0%	0.0%	0.0%	0.0%	0.0%	1.6%
Change as % of Growth Existing to EIR/EIS	0.0%	27.6%	20.8%	0.0%	0.0%	0.0%	0.0%	0.0%	0.0%	0.0%	0.0%	0.0%	11.3%
2030 4th-Stockton Option A	0	1607	838	0	1948	263	0	404	541	569	769	18	6957
Change from 2030 No Project	0	0	0	0	0	0	0	0	0	0	0	0	0
Contribution to Total 2030 Volume Change as % of Growth Existing to Option	0.0%	0.0%	0.0%	0.0%	0.0%	0.0%	0.0%	0.0%	0.0%	0.0%	0.0%	0.0%	0.0%
ΑΑ	0.0%	0.0%	0.0%	0.0%	0.0%	0.0%	0.0%	0.0%	0.0%	0.0%	0.0%	0.0%	0.0%
2030 4th-Stockton Option B	0	1537	808	0	2138	263	0	404	541	569	709	18	6987
Change from 2030 No Project	0	-70	-30	0	190	0	0	0	0	0	-60	0	30
Contribution to Total 2030 Volume Change as % of Growth Existing to Option	0.0%	-4.6%	-3.7%	0.0%	8.9%	0.0%	0.0%	0.0%	0.0%	0.0%	-8.5%	0.0%	0.4%
В	0.0%	-114.8%	-15.2%	0.0%	36.1%	0.0%	0.0%	0.0%	0.0%	0.0%	-240.0%	0.0%	3.4%
Note: Shaded cells indicate intersection critical approaches where the Project contribution exceeds five percent of projected growth.													

FIGURE E-1
PROPOSED TRAFFIC DETOURS FOR THIRD STREEET CONSTRUCTION
ALTERNATIVE 2 – ENHANCED EIS/EIR ALIGNMENT

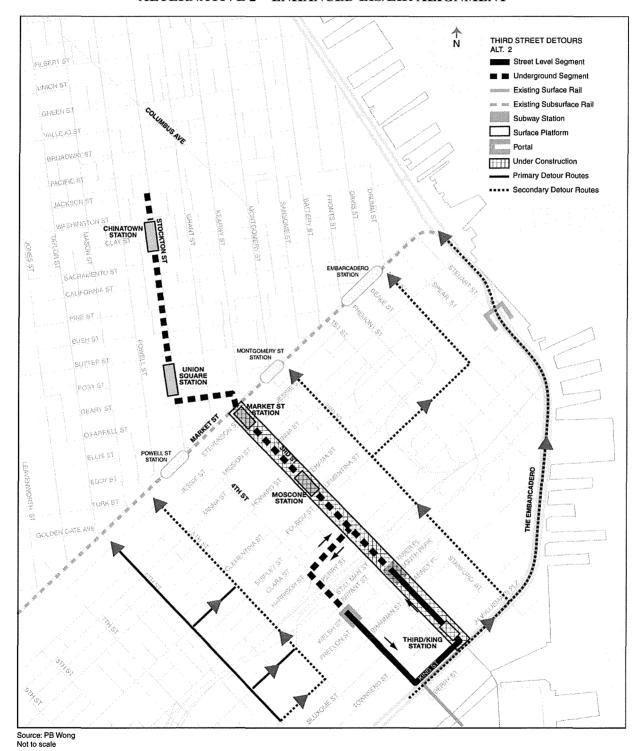


FIGURE E-2
PROPOSED TRAFFIC DETOURS FOR FOURTH STREET CONSTRUCTION
ALTERNATIVE 2 – ENHANCED EIS/EIR ALIGNMENT

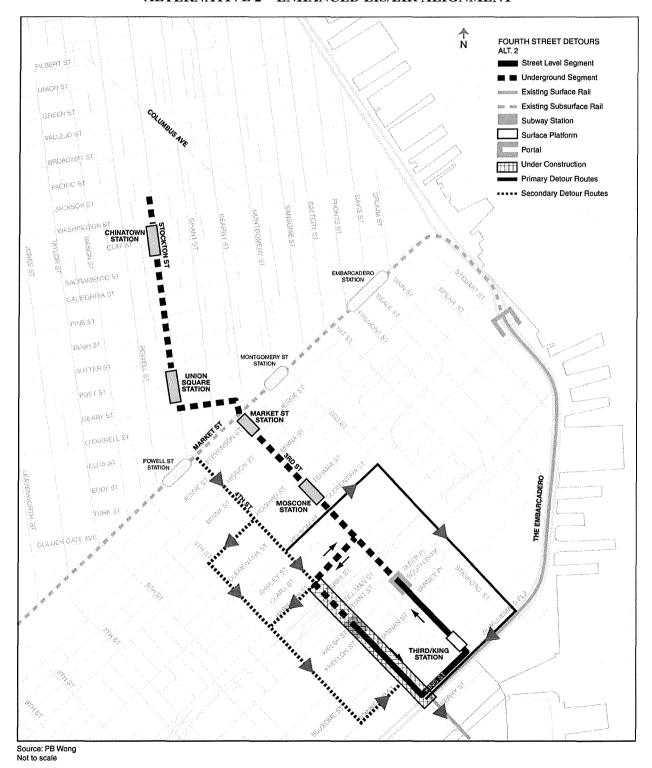


FIGURE E-3
PROPOSED TRAFFIC DETOURS FOR GEARY STREET CONSTRUCTION
ALTERNATIVE 2 – ENHANCED EIS/EIR ALIGNMENT

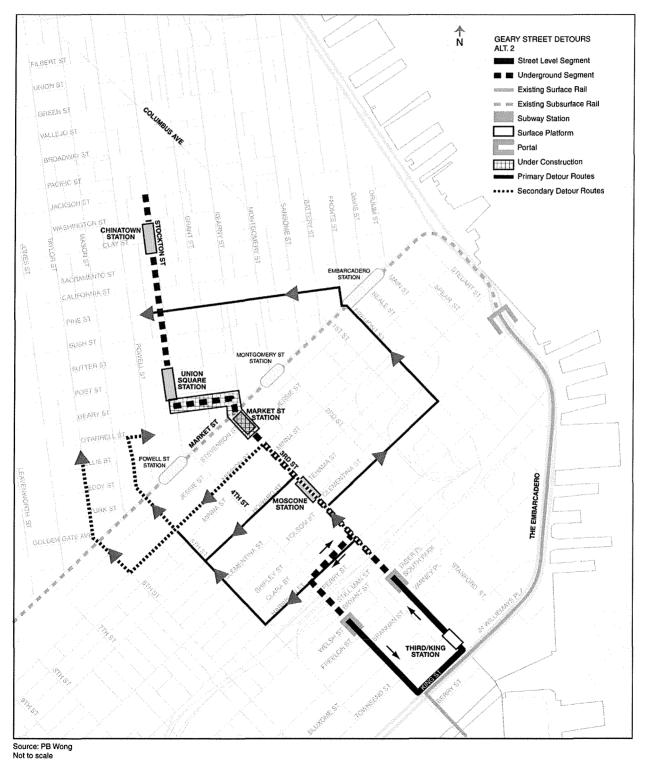


FIGURE E-4
PROPOSED TRAFFIC DETOURS FOR UNION SQAURE STATION CONSTRUCTOIN
ALTERNATIVE 2 – ENHANCED EIS/EIR ALIGNMENT

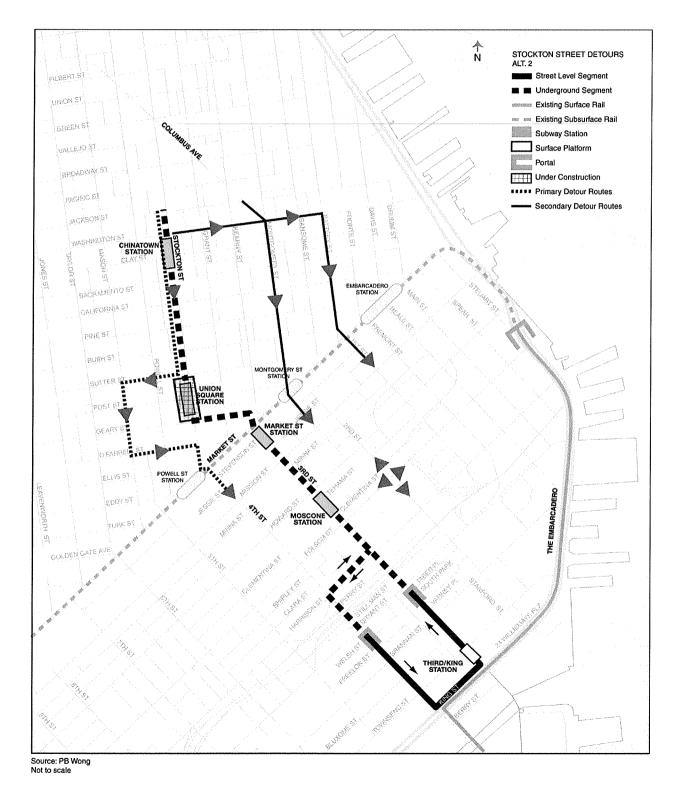


FIGURE E-5
PROPOSED TRAFFIC DETOURS FOR FOURTH STREET CONSTRUCTION
ALTERNATIVE 3 – FOURTH/STOCKTON ALIGNMENT OPTION A (LPA)

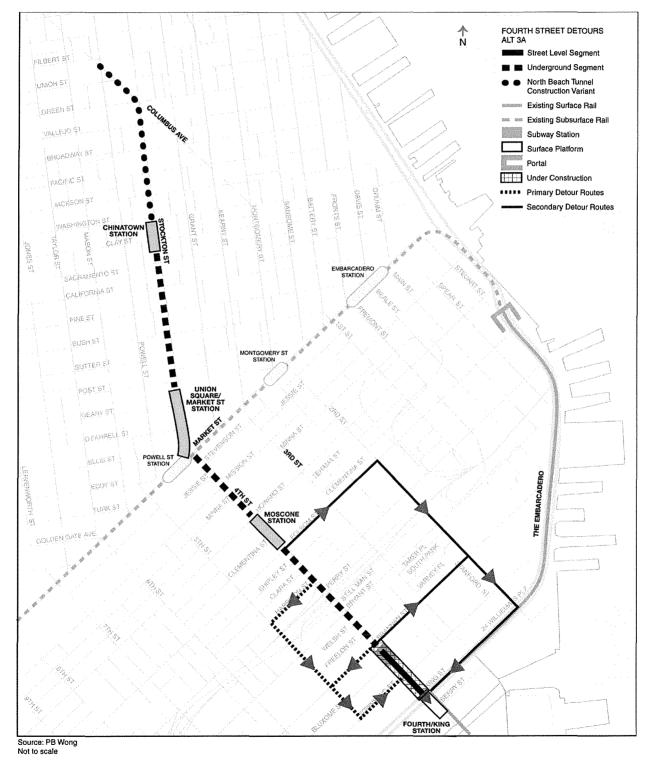


FIGURE E-6
PROPOSED TRAFFIC DETOURS FOR UNION SQUARE/MARKET STREET CONSTRUCTION

#### ALTERNATIVE 3 – FOURTH/STOCKTON ALIGNMENT OPTION A (LPA)

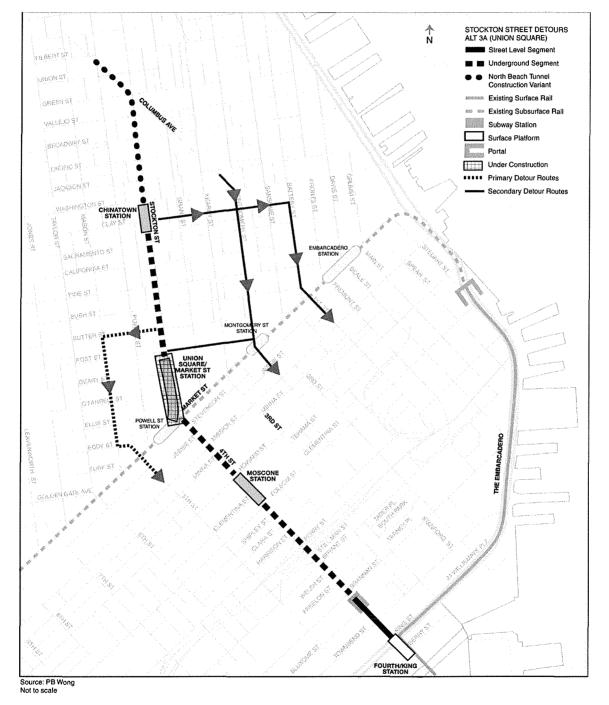


FIGURE E-7
PROPOSED TRAFFIC DETOURS FOR CHINATOWN STATION CONSTRUCTION
ALTERNATIVE 3 – FOURTH/STOCKTON ALIGNMENT OPTION A (LPA)

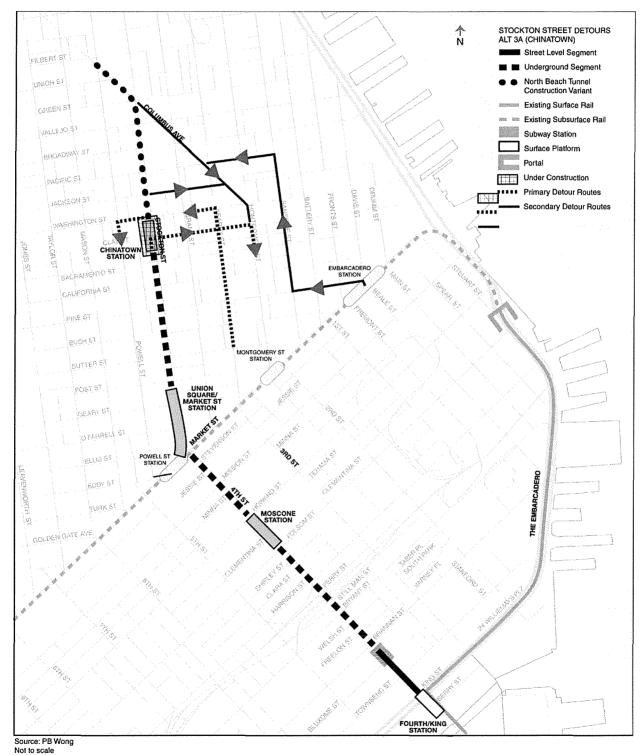
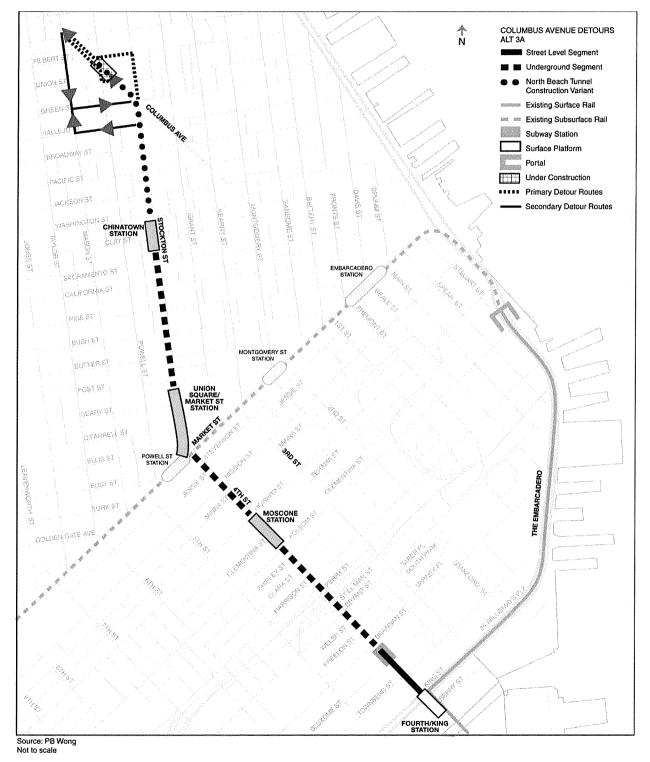
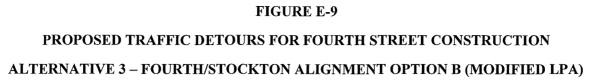
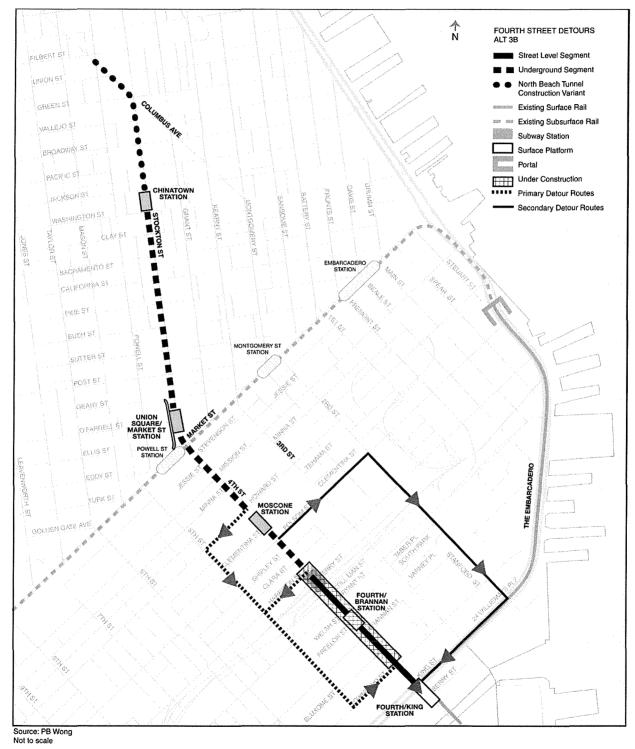


FIGURE E-8
PROPOSED TRAFFIC DETOURS FOR NORTH BEACH CONSTRUCTION VARIANT
ALTERNATIVE 3 – FOURTH/STOCKTON ALIGNMENT OPTION A (LPA)

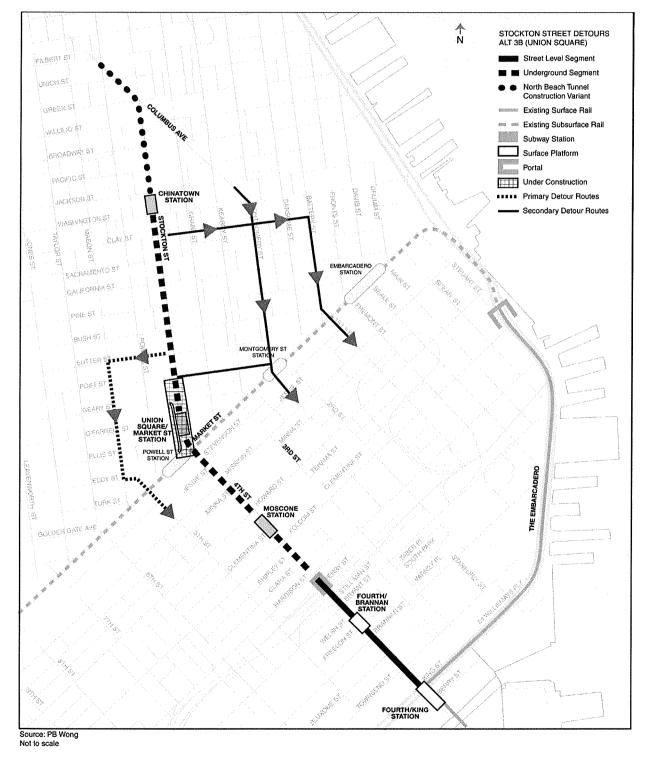






# FIGURE E-10 PROPOSED TRAFFIC DETOURS FOR UNION SQUARE/MARKET STREET CONSTRUCTION

# ALTERNATIVE 3 – FOURTH/STOCKTON ALIGNMENT OPTION B (MODIFIED LPA)





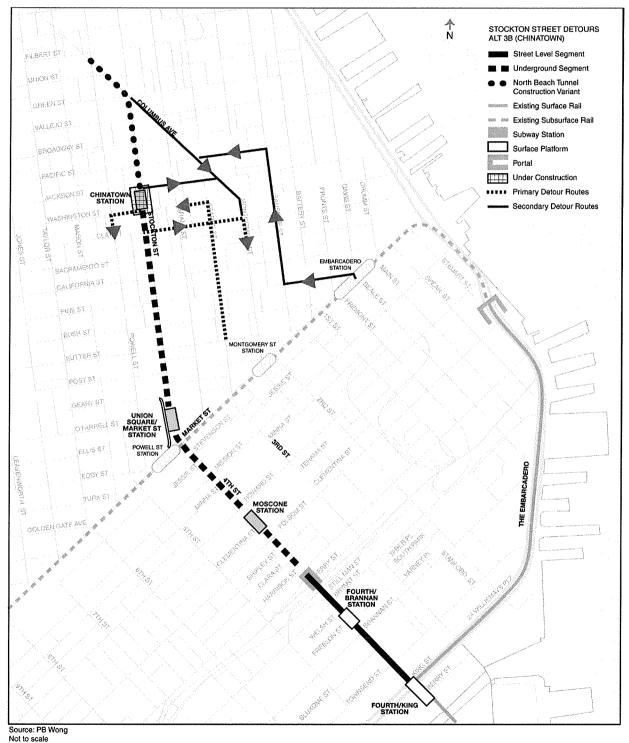
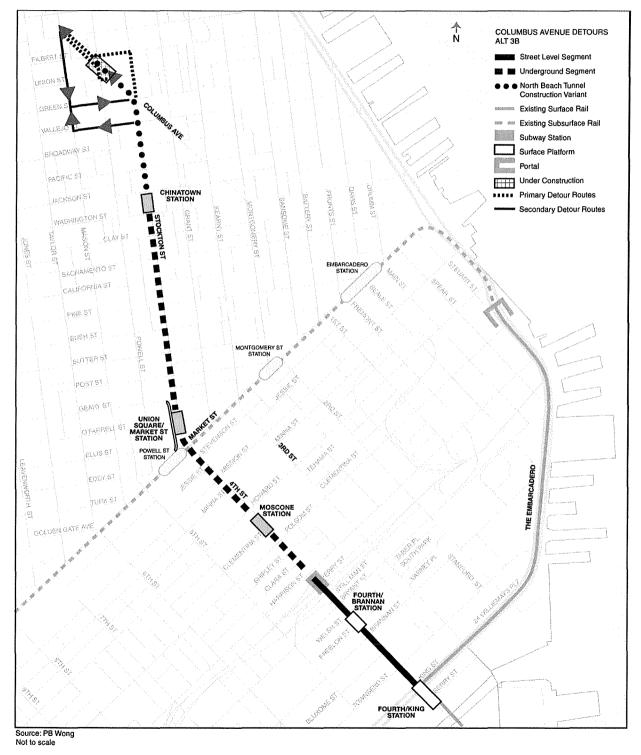


FIGURE E-12

PROPOSED TRAFFIC DETOURS FOR NORTH BEACH CONSTRUCTION VARIANT

ALTERNATIVE 3 – FOURTH/STOCKTON ALIGNMENT OPTION B (MODIFIED LPA)



# APPENDIX F

# HISTORICAL ARCHITECTURAL RESOURCES

- Historical Architectural Properties in APE
- Properties With Potential for Impacts
- Historic Architectural References

.

# OFFICE OF HISTORIC PRESERVATION DEPARTMENT OF PARKS AND RECREATION

P.O. BOX 942896 SACRAMENTO, CA 94296-0001 (916) 653-6624 Fax: (916) 653-9824 calshpo@ohp.parks.ca.gov www.ohp.parks.ca.gov

05 November 2007

Reply To: FTA980703A

Leslie Rogers, Regional Administrator US Department of Transportation Federal Transit Administration, Region IX 201 Mission Street, Suite 1650 San Francisco, CA 94105-1839

Re: Determination of Eligibility for Phase 2 of the 3<sup>rd</sup> Street Light rail, San Francisco, San Francisco County, CA

Dear Mr. Rogers:

Thank you for initiating consultation with me pursuant to Section 106 of the National Historic Preservation Act as amended and the implementing regulations codified in 36 CFR 800 with regards to the above referenced undertaking. You are requesting I review and concur with the determination of eligibility for 76 properties and 18 previously evaluated properties.

As I presently understand it, the undertaking consists of extension of the light rail from the current terminus at Fourth and King Streets, primarily via subway, to a terminus in Chinatown on Stockton between Washington and Jackson Streets.

I concurred with the delineation of the APE in our earlier consultation.

FTA has determined that 39 properties are eligible for inclusion in the National Register of Historic Places (NRHP). Of those properties the following were reevaluated and recommended as **eligible** for inclusion in the NRHP:

- 1. 920 Sacramento Street, (Reference 285), eligible under Criterion A and C both individual and as a contributor to the Chinatown Historic District. I concur with this determination but am unable to concur with the eligibility under Criterion B.
- 2. 950 Clay Street (Reference 292), eligible as a contributor to the Chinatown Historic District
- 3. 1325-1341 Stockton Street (Reference 337), eligible as a contributor to the North Beach Historic District
- 4. 470-480 Columbus Avenue (Reference 348), eligible under Criterion C as an example of Moderne Architecture. At this time I am unable to concur with the determination of eligibility under Criterion B.
- 5. 1435 Stockton Street (Reference 353), eligible as a contributor to the North Beach Historic District
- 6. 1455 Stockton Street (Reference 354), eligible individually under Criterion C for its architecture and as a contributor to the North Beach Historic District
- 7. 500-524 Columbus Avenue (Reference 360), eligible as a contributor to the North Beach Historic District



- 532 Columbus Street/1527 Stockton Street (Reference 362), eligible as a contributor to the North Beach Historic District
- 9. 548 Columbus Street/629 Union Street (Reference 364), eligible as a contributor to the North Beach Historic District and the Washington Square Historic District
- 10. 552-566 Columbus Street (Reference 365), eligible as a contributor the North Beach Historic District and the Washington Square Historic District
- 11. 600-668 Columbus Street (Reference 366), eligible as a contributor to the North Beach Historic District and Washington Square Historic District
- 12. 651 Columbus Avenue (Reference 367), eligible as a contributor to the North Beach Historic District and Washington Square Historic District
- 13. 701-705 Union Street (Reference 368), eligible as a contributor to the North Beach Historic District and Washington Square Historic District
- 14. 1701-1715 Powell Street (Reference 369), eligible as a contributor to the North Beach Historic District and Washington Square Historic District
- 15. 1717-1719 Powell Street (Reference 370), eligible as a contributor to the North Beach Historic District and Washington Square Historic District
- 16. 1731-1741 Powell Street (Reference 371), eligible as a contributor to the North Beach Historic District and Washington Square Historic District, but I am unable to concur with the determination that the building would be eligible if it were to be restored (7N1)

FTA has determined that two newly identified properties are **individually eligible** for listing in the NRHP:

- 17. 601 Fourth Street (Reference 173), eligible under Criterion A for its association with the Liggett and Meyers Tobacco Company and under Criterion C as a significant example of industrial architecture for the early twentieth century. I am able to concur with the determination under Criterion C but will need more justification under Criterion A to consider the building eligible.
- 18. 54 Fourth Street (Reference 238), at this time I am unable to concur with the eligibility under Criterion B and C unless more information is provided. Additionally FTA may want to consider eligibility under Criterion A for its association with construction of new commercial buildings and hotel to showcase San Francisco during the Panama-Pacific Exposition.

Additionally, FTA has determined that the following properties are **eligible as contributors** to historic districts and I concur with the following determinations:

- 19. 165-167 O'Farrell Street (Reference 256)
- 20. 918 Sacramento Street (Reference No. 286)
- 21. 910-914 Clay Street (Reference No. 289)
- 22. 916-918 Clay Street (Reference No. 290)
- 23. 868-870 Clay Street (Reference No. 294)
- 24. 45-53 Ross Alley (Reference No. 301)
- 25. 168-770 Jackson Street (Reference No. 317)
- 26. 1200-1206 Stockton Street (Reference No. 322)
- 27. 1208-1214 Stockton Street (Reference No. 323)
- 28. 1216-1218 Stockton Street (Reference No. 324)
- 29. 1220-1222 Stockton Street (Reference No. 325)
- 30. 1224-1226 Stockton Street (Reference No. 326)
- 31. 1230 Stockton Street (Reference No. 327)
- 32. 1238-1242 Stockton Street (Reference No. 328)
- 33. 1201-1217 Stockton Street (Reference No. 330)
- 34. 1241-1245 Stockton Street (Reference No. 332)
- 35. 1247 Stockton Street (Reference No. 333)
- 36. 1265 Stockton Street/705 Broadway (Reference No. 334)

- 37. 1301-1317 Stockton/700 Broadway (Reference No. 335)
- 38. 1319-1323 Stockton Street (Reference No. 336)
- 39. 1355-1365 Stockton Street (Reference No. 339)
- 40. 1300 Stockton Street (Reference No. 340)
- 41. 1318-1324 Stockton Street (Reference No. 341)
- 42. 1326-1328 Stockton Street (Reference No. 342)
- 43. 1334-1338 Stockton Street (Reference No. 344)
- 44. 637 Vallejo Street/1362 Stockton Street (Reference No. 345)
- 45. 1424 Stockton/401-451 Columbus Ave (Reference No. 346)
- 46. 1418 Stockton Street (Reference No. 347)
- 47. 702-712 Vallejo Street/1401-1405 Stockton Street (Reference No. 351)
- 48. 1411 Stockton Street (Reference No. 352)
- 49, 501-543 Columbus Ave (Reference No. 355)
- 50. 526 Columbus Ave/1521 Stockton Street (Reference No. 361)
- 51. 549-561 Columbus Ave (Reference No. 356)
- 52. 561-571 Columbus Ave (Reference No. 357)
- 53. 575-579 Columbus Ave (Reference No. 358)
- 54. 166 South Park (Reference No. 192)

Of the properties determined eligible for the NRHP as contributors to a historic district, I am unable to concur with the following:

55. Willie "Woo Woo" Wong Playground- 850 Sacramento Street (Reference No. 283), the property still has to maintain integrity to be considered a contributor to a historic district, and as the report states, the property does not maintain integrity.

As for archeological resources, FTA has determined there is potential for buried deposits and that a new Programmatic Agreement for deferred identification is appropriate. I agree with this approach.

I look forward to continuing consultation on this project. If you have any questions, please contact Amanda Blosser of my staff at (916) 653-9010 or e-mail at ablosser@parks.ca.gov.

Sincerely,

Milford Wayne Donaldson, FAIA

Susan K Stratton for

State Historic Preservation Officer

MWD:ab

APPENDIX F – HISTORICAL ARCHITECTURAL RESOURCE IMPACTS

#### APPENDIX F - HISTORIC ARCHITECTURAL RESOURCE IMPACTS

The following tables describe each of the historic architectural properties in areas identified for potential impacts from proposed project features (stations, tunnel portals) that are individually listed or appear eligible for an individual listing on the National Register of Historic Places, and properties that have been identified as contributors to a NRHP District, or an eligible Historic District. The shaded properties are in the first row of buildings adjacent to the project features, and the un-shaded properties in the tables are in the second row of properties, behind the first row of buildings.

# HISTORIC ARCHITECTURAL PROPERTIES IN POTENTIAL IMPACT AREAS THAT ARE INDIVIDUALLY LISTED OR APPEAR ELIGIBLE FOR AN INDIVIDUAL LISTING

Ref. No.	Potential Impact Area	Address/Parcel	Parcel No. (Block/Lot)	Building History, Description, and NRHP Eligibility
19	Alt 2- SB Portal; Alt 3B- Bryant/Brannan Station	508-514 Fourth	3777/002	508-514 Fourth Street was built in 1925 for owners William Hoelscher, an investor, and Frank J. Merschen, a painter. The architect was Walter C. Falch who worked for Bliss and Faville in 1910 and practiced in San Francisco from 1911 to the 1940s. The building is generally L-shaped and has façades on both Fourth and Bryant streets. In appearance, the building is designed as a Renaissance and Baroque pilaster order of three bays on the Fourth Street frontage and one bay on the Bryant Street frontage. The building appears eligible for the NRHP under Criteria A and C at the local level of significance. Under Criterion A it is an example of a widespread pattern of speculative industrial development south of Market street between the two world wars. Its significance under Criterion C relates to its fireproof, reinforced concrete construction, an effective use of Renaissance motifs to the façade design of an industrial building (Corbett et al. 1997). (NRHP Code 3S)
21	Alt 3B- Bryant/Brannan Station	500-504 Fourth	3777/001	Constructed in 1908, the Hotel Utah is a four-story wood-framed residential hotel with a ground floor saloon and two stores designed by John F. Deininger. The building displays a series of second floor-to-roof projected bays and a rounded corner bay. It is identified in the Office of Historic Preservation's Historic Properties Directory as eligible for listing on the NRHP as an individual property. (NRHP Code 3S)
26	Alt 2-TBM NB Portal	566-586 Third	3776/008	The Central Hotel at 566-586 Third Street is a three-story and basement building constructed of brick with wood interior columns, wood floors, and steel columns in the front walls. The building has a two-part composition with Renaissance-Baroque ornamentation. It was built in 1906-1907 for Edward Rolkin who co-owned several residential hotels. The architectural firm of Sutton and Weeks designed the 440-room building. Albert Sutton had attended the University of California and partnered with Charles Peter Weeks who had attended the prestigious Ecole des Beaux Arts in Paris. The Central Hotel appears eligible for the NRHP under Criterion A at the local level of significance for the period 1906 to 1943. This is one of the last surviving large buildings of this type, which was once common and played an important role in the history of the city. The hotel was built to house seasonal workers who had no permanent residence but moved frequently from farm to city following work. With the exception of aluminum framed windows replacing the original wood windows, the exterior still appears today much as it did during its period of significance (Corbett et al. 1997). (NRHP Code 3S)
31	Alt 2-TBM NB Portal	500 Third	3776/031	500 Third Street is a fireproof reinforced concrete building first built in 1920 by Lange & Bergstom and leased to the Schwabacher-Frey Stationary Company for a period of twenty years. The building was expanded in 1927 using identical architectural detailing. Schwabacher-Frey used the building as a printing plant and warehouse at least through 1959. The building appears eligible for the NRHP under criteria A and C at the local level of significance. Under Criterion A, it appears that Schwabacher-Frey was the largest printing plant in San Francisco at a time when printing was the largest major local industry (1920-1959). Under Criterion C, it is both the largest, and most characteristic, example in its

				structure and architectural design of the modern type of reinforced concrete printing building that began in the 1920s. The building is little changed and retains integrity (Corbett et al. 1997). (NRHP Code 3S)
58	Alt 2-Market Street Station	700-706 Mission	3706/093	The large ten-story Aronson Building was constructed in 1903 for real estate investor Abraham Aronson. The building was designed by Hemenway and Mille and consists of a glass base with skeletal shaft and embellished arcade and Renaissance/Baroque embellishments. It partly withstood the 1906 San Francisco earthquake and fire, but the tile-clad steel columns failed. The building was sold in the 1930s and was renamed the Mercantile Building. The building was determined eligible for a separate listing in the NRHP under Criterion A for its association with Abraham Aronson and under Criterion C for its fine architectural design (Corbett 1979). (NRHP Code 2S1)
62	Alt 2-Market Street Station	17-29 Third	3707/057	17-29 Third Street is a three-story brick masonry building designed by Arthur T. Ehrenfort for Herman Levy in 1907. This building is located on the same parcel as the Hearst Building, is linked to it internally, and its upper floors are only accessed via the Hearst Building. It appears to be eligible for the NRHP under Criterion C at the local level of significance for the period 1907 to 1919 and 1931 to 1975. This is the last building known to survive which housed a newspaper bar, a legendary type of establishment in San Francisco (Corbett 1979). (NRHP Code 3S)
63	Alt 2-Market Street Station	703-705 Market 26 Third	3706/001	The Reid Brothers designed the Call/Claus Spreckels Building constructed in 1898. The dome-towered steel-framed skyscraper was renowned as one of the finest in San Francisco. A remodel by Albert Roller in 1938 added six floors to the top of the building with an Art Moderne tower. The building is eligible for the NRHP under Criterion A at the local level for its association with the 1906 San Francisco earthquake, Criterion B for its association with structural engineer Charles Strobel, and under Criterion C for its association with noted architects and its architectural design (Corbett 1979). (NRHP Code 3S)
64	Alt 2-Market Street Station	691-699 Market	3707/057	The twelve-story San Francisco Examiner Building was constructed in 1909 for William Randolph Hearst, the American newspaper magnate. Architect Julia Morgan remodeled the building in 1937 by adding elaborate ornamentation to the façade and grand entrance. The building is eligible for the NRHP due to its association with William Randolph Hearst (Criterion B) and master architect Julia Morgan and her masterful architectural detailing (Criterion C). (NRHP Code 3S)
65	Alt 2-Market Street Station	673-687 Market	3707/051	Frederick H. Meyer designed the ten-story Monadnock Building. The building was only half built at the time, but it survived the 1906 earthquake. The large 1906 Beaux-Art style building is noted for its expansive use of glass and fireproof construction. It houses fine offices and retail spaces in the Financial District. The building is eligible for the NRHP under Criterion A at the local level for its association with the 1906 San Francisco earthquake and under Criterion C for its association with Frederick Meyer and its architectural design. (NRHP Code 3S)
85	Alt 3A, 3B,Union Square Station	150 Stockton	0313/018	The Neiman Marcus Building was constructed in 1908 and exhibits fine Beaux Art embellishments. It has been identified in the Office of Historic Preservation's Historic Properties Directory as eligible for listing on the NRHP as an individual property. (NRHP Code 3S)
92	Alt 3A- Union Square Station	160-170 Geary	0309/010	Shea and Shea Architects designed the Whittell Building, an early skyscraper fronting Geary Street near Union Square. Innovative engineering features of the prominent steel-framed building, under construction during the 1906 earthquake, enabled it to withstand the tremors.

				The building is eligible for the NRHP under Criterion A at the local level for its association with the 1906 San Francisco earthquake, Criterion B for its association with structural engineer J. B. C. Locke, and under Criterion C for its association with noted architects and its architectural design (Corbett 1979). (NRHP Code 3S)
94	Alt 3A, 3B- Union Square Station	233 Geary	0314/001	233 Geary Street began as the Butler Building in 1907. The building was under construction when the 1906 San Francisco Earthquake occurred, extending the total construction period to two years. The nine-story steel-framed building, at the corner of Geary and Stockton streets, featured Renaissance/Baroque embellishments. The kitchenware shop closed its doors in 1946 and the building was transformed into an architecturally Art Moderne building by architects Miller & Pflueger, with sleek walls of white marble to house the upscale I Magnin women's clothing store. I Magnin was housed in that same location until 1995. The building was proposed for listing in the NRHP as an individual property (Corbett 1997). (NRHP Code 3S)
94A	Alt 3A, 3B- Union Square Station	Geary, Grant, Kearny, Post, Stockton, Sutter		The Triangular District Street Lights were completed in the retail area of the city in 1919.  They are located on Kearny, Geary, Grant, Stockton, Post, and Sutter streets and in 1919 the area had the distinction of being "the best lighted business district in any city in the world."  The street lights have been identified in the Office of Historic Preservation's Historic Properties Directory as eligible for listing on the NRHP as an individual property. (NRHP Code 3S)
95	Alt 2, 3A, 3B- Union Square Station	333 Post	0308/001	The Union Square Garage was constructed at 333 Post Street in 1942. It was the first parking garage in the United States to be constructed underground with a park above it. The innovative design by architect Timothy Pfleuger provided a natural area within an urban space; however, today much of the grassy mound has been paved over (Corbett 1979). It is identified in the Office of Historic Preservation's Historic Properties Directory as eligible for listing on the NRHP as an individual property. (NRHP Code 3S)
97	Alt 2, 3A - Union Square Station	218-222 Stockton	0309/014	The A.M. Robertson Building was constructed at the corner of Stockton and Maiden Lane in 1908. A. B. Foulks designed the two-part vertical composition, which exhibits eighteenth century ornamentation. The building is eligible for the NRHP under Criterion C for its architectural design (Corbett 1979). (NRHP Code 3S)
98	Alt 2, 3A- Union Square Station	234-240 Stockton	0309/020	The Scroth Building (aka TWA Building) at 234-240 Stockton Street was constructed in 1908-1909 with modified Renaissance/Baroque decor. The early reinforced concrete building was designed by Cunningham and Politeo and exhibits ten stories with an Art Moderne parapet (Corbett 1979). It has been identified in the Office of Historic Preservation's Historic Properties Directory as eligible for listing on the NRHP as an individual property. (NRHP Code 3S)
100	Alt 2, 3A- Union Square Station	275-299 Post	0309/022	The Lathrop Building was constructed at the southeast corner of Stockton and Post streets in 1909 and occupies an important location at Union Square. The seven-story steel-framed brick building of stacked vertical composition displays Renaissance/Baroque embellishments (Corbett 1979). It has been identified in the Office of Historic Preservation's Historic Properties Directory as eligible for listing on the NRHP as an individual property. (NRHP Code 3S)
102	Alt 2- Union Square Station	278-298 Post	0294/011	The Joseph Fredericks Co. Building was built in 1910 at the northeast corner of Stockton and Post streets at Union Square. Willis Polk designed the six-story building with an attic for D. H. Burnham and Co. The building has a two-part vertical block composition and features Renaissance/Baroque embellishments. It bears a similar design to a building in Paris

	111			
				(Corbett 1979). This building is identified in the Office of Historic Preservation's Historic Properties Directory as eligible for listing on the NRHP as an individual property. (NRHP Code 3S)
173	Alt 3A- NB/SB Portal	601 Fourth	3787/052-139	This large three-story plus basement, reinforced concrete industrial loft was built at the southeast corner of Fourth and Brannan streets in 1916. The surface of the building is covered with stucco that has been lightly scored to suggest masonry construction. Paneled sheet metal spandrels can be found between the second and third stories and a molded cornice with dentils tops the composition of both façades. It appears the building was remodeled in 1945. By 1950, it housed the Liggett and Meyers Tobacco Company. Today, the building has been converted into residential lofts. This property appears NRHP-eligible as an individual property under Criterion C. (Proposed NRHP Code 3S)
249	Alt 3A, 3B- Union Square Station	760 Market/35 O'Farrell	0328/001	Prominent architect William Curlett designed the Phelan Building at 760 Market Street (also 35 O'Farrell Street) in 1908. The exquisite fire-proof, steel-framed ten-story building with Classical Revival embellishments was constructed for James Duvall Phelan, the mayor of San Francisco from 1897 to 1902 and U. S. Senator from 1913 to 1919 (Corbett 1979). The flatiron-shaped office building has ground floor retail storefronts. The top eight stories of this building are clad in glazed white terra cotta; the second story has ornamental cast iron over the steel frame; and the first story has paneled pilasters over a steel frame. The building was registered as Landmark No. 156 by the city of San Francisco. It is identified in the Office of Historic Preservation's Historic Properties Directory as eligible for listing on the NRHP as an individual property. (NRHP Code 3S)
251	Alt 3A, 3B- Union Square Station	77-81 O'Farrell	0328/003	77-81 O'Farrell Street was designed by Lansburgh & Joseph architects in 1909. The five- story steel-frame retail commercial building is at the southeast corner of O'Farrell and Stockton streets. The style is a blend of Classical Revival and Gothic Revival. By 1913, Newman & Levinson occupied the space along with the adjacent building. Later, Joseph Magnin Department Store occupied the building. It should be noted that although 77-81 O'Farrell Street was constructed as a separate building on the parcel next to 79 O'Farrell Street, they now appear as one building. It is identified in the Office of Historic Preservation's Historic Properties Directory as eligible for listing on the NRHP as an individual property. (NRHP Code 3S)
252	Alt 3A, 3B- Union Square Station	79 O'Farrell (previously 46-68 Stockton/77-79 O'Farrell)	0328/004	Lansburgh & Joseph architects designed 46-68 Stockton Street at the southeast corner of O'Farrell Street in 1909. Newman & Levinson dry goods/clothing store first housed the five-story building, but Joseph Magnin later moved into the building. The steel-framed building has a three-part vertical composition with a curved cornice, and arched five-part bays in the capital (Corbett 1979). It is identified in the Office of Historic Preservation's Historic Properties Directory as eligible for listing on the NRHP as an individual property. (NRHP Code 3S)
266	Alt 3A, 3B- Union Square Station	101 Stockton	0314/002; 0314/004	When constructed in 1928, Lewis Hobart designed the building at 101 Stockton. It originally housed the O'Connor-Moffatt Department Store, but Macy's later moved into the three-part vertical block building. The same architect, Lewis Hobart, designed a building expansion in 1948.  The building is identified in the Office of Historic Preservation's Historic Properties Directory as eligible for listing on the NRHP as an individual property. (NRHP Code 3S)
272	Alt 2, 3A- Union	177-179 Maiden	0309/012;	When constructed in 1907, Anna Whittell owned the small brick building at 177-179 Maiden
	Square Station		0309/010	Lane. It is a two-part commercial block with a Medieval corbelled brick cornice and

				Classical Revival storefront. It is eligible under Criterion C for its architectural design. The building is identified in the Office of Historic Preservation's Historic Properties Directory as eligible for listing on the NRHP as an individual property. (NRHP Code 3S)
273	Alt 2, 3A- Union Square Station	259 Post	0309/023	In 1909, 259 Post Street was constructed as a four-story department store using reinforced concrete framing. The three-part vertical block composition was retained in 1918 when architect G. Lansburg added four stories to the top of the building. In about 1940, the building was remodeled in Art Moderne styling to create a very elegant form clad with a gray stone veneer and accented by a tasteful bronze entrance and window frames. Ransohoffs Department Store was housed in the building continuously from 1909 until 1973 (Corbett 1979). This building is identified in the Office of Historic Preservation's Historic Properties Directory as eligible for listing on the NRHP as an individual property. (NRHP Code 3S)
276	Alt 2- Union Square Station	272 Post	0294/010	272 Post Street is a four-story reinforced concrete commercial building designed by Meyers and Ward and constructed in 1909. Over the years, it housed the Martin Sachs Company and then the Lengfeld Drug Company. Martin Sachs dabbled in real estate and was a stockholder of the North American Navigation Company. In form, the building is a two-part vertical composition with Renaissance/Baroque embellishments. It is identified in the Office of Historic Preservation's Historic Properties Directory as eligible for listing on the NRHP as an individual property. (NRHP Code 3S)
305	Alt 3B- Chinatown Station	940 Washington	0192/005	In 1911, prominent architect Julia Morgan designed this three-story red brick building that resembles a "Florentine villa." It features an arched entrance and a projected cornice, and contains 43 rooms. It became the Gum Moon Residential Hall and was operated by the Women's Home Mission Society of the Methodist Episcopalian Church. It served as an orphanage through the 1930s and as a residence for Asian women. The building is identified in the Office of Historic Preservation's Historic Properties Directory as eligible for listing on the NRHP as an individual property. (NRHP Code 3S)
359	Alt 3A, 3B-TBM Extraction Shaft	1636-1656 Powell	0117/016	The 1914 Verdi Apartment Building is a large three-story, light-colored brick building of Renaissance/Baroque styling located in North Beach. The building features storefronts on the ground level and residential flats on the upper floors. It is identified in the Office of Historic Preservation's Historic Properties Directory as eligible for listing on the NRHP as an individual property. (NRHP Code 3S)

#### CONTRIBUTORS TO A NRHP HISTORIC DISTRICT OR NRHP-ELIGIBLE HISTORIC DISTRICT

Ref. No.	Potential Impact Area	Address/Parcel	Parcel No. (Block/Lot)	Building History, Description, and NRHP Eligibility
132	Alt 2, 3A- Chinatown Station	801-805 Stockton	0224/006	In 1925, contractor H. A. Hogreve constructed the three-story reinforced concrete building for owner William D. Brown, a realtor (Corbett et al. 1997; Choy et al. 1994). The San Francisco Landmarks Preservation Advisory Board identified this building as a contributing element to the Chinatown District in 1994. In 1996, the FSF Landmarks Board noted its contextual importance to the Chinatown District. It is now listed in the Office of Historic Preservation's Historic Properties Directory as eligible for listing on the NRHP as a contributing element of the Chinatown Historic District. (NRHP Code 3D)
133	Alt 2, 3A- Chinatown Station	800-810 Stockton	0225/013	Constructed in 1911 by Walter K. Yorston for W. J. Gardner, the brick building with a basement is on a sloping lot that backs up to Hang Ah Alley (Pagoda Alley). The Stockton façade features four stories, but the rear of the building exhibits a fifth floor. A series of segmented arched windows and a projecting metal comice characterize the building. In the 1920s it was known as the Lewis Gasner Hotel (Corbett et al. 1997; Choy et al. 1994). It occupies a lot considered a part of Chinatown since the 1880s and, despite alterations—including some replacement aluminum windows and modifications to storefronts—the integrity is consistent with other contributors to the Chinatown Historic District. The building is identified in the Office of Historic Preservation's Historic Properties Directory as eligible for listing on the NRHP as a contributing element of the Chinatown Historic District. (NRHP Code 3D)
134	Alt 2, 3A- Chinatown Station	809-815 Stockton	0224/005	Architect Earl B. Scott designed the three-story brick building for owner H. Bruce Schroder in 1915. It housed storefronts and residential lodging. In 1923 it was known as the Burke Lodging House. The San Francisco Landmarks Preservation Advisory Board identified this building as a contributing element of the Chinatown Historic District in 1994; and the FSF Heritage staff noted its contextual importance to the Chinatown Historic District in 1996. It is now listed in the Office of Historic Preservation's Historic Properties Directory as eligible for listing on the NRHP as a contributing element of the Chinatown Historic District. (NRHP Code 3D)
135	Alt 2, 3A- Chinatown Station Proposed for demolition	812-828 Stockton	0225/014	812-828 Stockton Street is a one-story reinforced concrete building constructed in 1923-1924  - later than most of the buildings on the block. It is on a sloping lot that backs up to Hang Ah Alley (Pagoda Alley), and exhibits a second floor at the rear. A cast embellishment on the triangular-shaped parapet has been removed from the stuccoed façade wall; however, changes to the storefronts are minimal. Prior to 1930, there were three separate Chinese proprietors. In 1930 the Hoysan Ningyung Benevolent Society of America became the building's owners. There is a history of continuous Chinese occupation with current tenants that include a clothing factory, plumbing shop, and Chinese School in the basement. In the 1970s and 1980s, it housed a Chinese newspaper (Corbett et al. 1997).  This building is proposed for demolition and removal to make way for the Chinatown Station under Alternatives 2 and 3A. The building is identified in the Office of Historic Preservation's Historic Properties Directory as eligible for listing on the NRHP as a contributing element of

				the Chinatown Historic District. (NRHP Code 3D)
136	Alt 2, 3A- Chinatown Station	827-829 Stockton	0224/004	Constructed in 1908, 827-829 Stockton first housed the Chinese High School. It was originally a one-story building, but in the 1940s it was remodeled as Victory Hall. In 1970 a second story was added. The building has Chinese design elements that include a pagoda roof, flared roof, and bracketed Chinese eaves (Choy et al. 1994). Although not formally instituted, in 1986 the San Francisco Planning Department proposed nominating the building to an individual landmark status. The San Francisco Landmarks Preservation Advisory Board identified this building as a contributing element of the Chinatown Historic District in 1994; the FSF Heritage staff noted the building's major importance to the Chinatown Historic District in 1996. It is now listed in the Office of Historic Preservation's Historic Properties Directory as eligible for listing on the NRHP as a contributing element of the Chinatown Historic District. (NRHP Code 3D)
137	Alt 2, 3A- Chinatown Station	830-848 Stockton	0225/016	In 1915, the three-story brick building at 830-848 Stockton Street was constructed for Kuo Ming Tang, the Nationalist Party of the Republic of China. In 1932, there was a building remodel and expansion after Generalissimo Chian Kai Shek achieved control of the party (Choy et al. 1994). The building is identified in the Office of Historic Preservation's Historic Properties Directory as eligible for listing on the NRHP as a contributing element of the Chinatown Historic District. (NRHP Code 3D)
138	Alt 2, 3A- Chinatown Station	833-841 Stockton	0224/003	The three-story reinforced concrete building at 833-841 Stockton Street was constructed in 1914 for T. J. Gintjee, manager of the Standard Cigar Company. From the early 1920s to the 1950s, Kuo Ming Tang, the Chinese Nationalist Party, owned the building (Corbett 1997). The San Francisco Landmarks Preservation Advisory Board identified this building as a contributing element of the Chinatown Historic District in 1994; FSF Heritage staff noted the building's contextual importance to the Chinatown Historic District in 1996. It is now listed in the Office of Historic Preservation's Historic Properties Directory as eligible for listing on the NRHP as a contributing element of the Chinatown Historic District. (NRHP Code 3D)
139	Alt 2, 3A- Chinatown Station	843 Stockton	0224/002	843 Stockton Street was built in 1908 to house the Chinese Benevolent Society (Chinese Six Companies). Designed by architects Cuthbertson & Mahoney, the building is set back from the street and features lions at the entry and a flight of steps leading to the formal entrance. The lively building exhibits vibrant Chinese décor including balconies on the second and third floors and green-tiled projected eaves. Although not formally recorded, it was proposed as an individual City Landmark in 1986. The San Francisco Landmarks Preservation Advisory Board identified this building as a contributing element of the Chinatown Historic District in 1994, and was considered of highest importance to the Chinatown District by the FSF Heritage staff in 1996. It is now listed in the Office of Historic Preservation's Historic Properties Directory as eligible for listing on the NRHP as a contributing element of the Chinatown Historic District. (NRHP Code 3D)
140	Alt 2, 3A- Chinatown Station	850-898 Stockton	0225/017	850-888 Stockton occupies the lot at the southeast corner of Stockton and Clay streets. In 1910, contractor Walter K. Yorston constructed the three-story brick building with both storefronts and upper lodging for Sal Scheyer. In 1913, it was known as the Oriental Hotel and a print shop was housed there (Corbett et al. 1997; Choy et al. 1994). It occupies a lot considered a part of Chinatown since the 1880s and, despite alterations that include storefront modifications, the integrity is consistent with other contributors to the Chinatown Historic District. The building is identified in the Office of Historic Preservation's Historic Properties Directory as eligible for listing on the NRHP as a contributing element of the Chinatown

				Historic District. (NRHP Code 3D)
143	Alt 3B- Chinatown Station	901-907 Stockton	0211/004	Located at the northwest corner of Stockton and Clay streets, this four-story brick building was constructed in 1907. Sometime in the 1930s, the two-part vertical composition building was stuccoed and Art Deco design elements were added (Corbett et al. 1997). The San Francisco Landmarks Preservation Advisory Board identified this building as a contributing element of the Chinatown District in 1994, and was considered of contextual importance to the Chinatown Historic District by the FSF Heritage staff in 1996. It is now listed in the Office of Historic Preservation's Historic Properties Directory as eligible for listing on the NRHP as a contributing element in the Chinatown Historic District. (NRHP Code 3D)
144	Alt 3B- Chinatown Station	913-917 Stockton	0211/003	The O'Brien Brothers architects designed the three-story brick building for the Hop Wo Benevolent Society in 1910, an organization committed to helping recent Chinese immigrants to San Francisco (Corbett et al. 1997). The San Francisco Landmarks Preservation Advisory Board identified this building as a contributing element of the Chinatown Historic District in 1994, and the FSF Heritage staff considered the building to be of major importance to the Chinatown District in 1996. It is now listed in the Office of Historic Preservation's Historic Properties Directory as eligible for listing on the NRHP as a contributing element in the Chinatown Historic District. (NRHP Code 3D)
145	Alt 3B- Chinatown Station	925 Stockton	0211/002	In 1907, architect H. Starbuck designed the two-story concrete Chinese Presbyterian Church (and school) in the same location as an earlier one erected in 1858. In 1909, it was known as the Foreign Missions of Presbyterian Church. The Palladian style building displays Ionic pilasters, a portico, and roof pediment (Choy et al. 1994). In 1986 the San Francisco Planning Department proposed an individual landmark status, although the building was not formally recorded. The San Francisco Landmarks Preservation Advisory Board identified this building as a contributing element of the Chinatown Historic District in 1994, and the FSF Heritage staff considered the building to be of major importance to the Chinatown Historic District in 1996. It is now listed in the Office of Historic Preservation's Historic Properties Directory as eligible for listing on the NRHP as a contributing element in the Chinatown Historic District. (NRHP Code 3D)
146	Alt 3B- Chinatown Station	930 Stockton	0210/047 (0210/014)	The O'Brien Brothers architects designed 930 Stockton Street for Leo J. Borch in 1906 as a four-story brick and concrete storefront property with upper residential lodging. Beginning in 1920 the building was enlarged and remodeled with second floor triple-arched windows for St. Mary's School. The San Francisco Landmarks Preservation Advisory Board identified it as a contributing element of the Chinatown Historic District in 1994. In 1996, the FSF Heritage staff determined the building to be of major importance to the Chinatown Historic District by. It is now listed in the Office of Historic Preservation's Historic Properties Directory as eligible for listing on the NRHP as a contributing element of the Chinatown Historic District. (NRHP Code 3D)
147	Alt 3B- Chinatown Station Proposed for demolition	933-949 Stockton	0211/001	In 1908, S. H. Woodruff designed the two-part composition, two-story brick building at 933-949 Stockton Street for the Freeborn Estate. The ground floor has nine storefronts and the upper floors contain residential units. The building is clad with stucco that has been scored, and decorative plaster swags above the wood-framed double-hung windows on the second floor. The San Francisco Landmarks Preservation Advisory Board identified this building as a contributing element of the Chinatown Historic District in 1994, and the FSF Heritage staff noted its contextual importance to the Chinatown Historic District in 1996. It is now listed in the Office of Historic Preservation's Historic Properties Directory as eligible for listing on the

				NRHP as a contributing element of the Chinatown Historic District. (NRHP Code 3D)
148A	Alt 3B- Chinatown Station	Washington Street Street Lights		Constructed in 1925, the street lights on Washington Street are listed in the Office of Historic Preservation's Historic Properties Directory as eligible for listing on the NRHP as a contributing element of the Chinatown Historic District. (NRHP Code 3D)
149	Alt 3B- Chinatown Station	1003-1011 Stockton	0192/004	Henry H. Meyers designed the brick building that houses the Chinese Methodist Episcopal Church constructed at 1003-1011 Stockton Street in 1910. The building represents a fusion of Chinese and western ornamental elements including a pagoda cupola topped by a gold cross, stained glass windows, red tile cladding on storefront surrounds, projected red tile cornices and Asian motif balconies (Choy et al. 1994). In 1986 the San Francisco Planning Department proposed an individual landmark status, but it was not listed. The San Francisco Landmarks Preservation Advisory Board identified this building as a contributing element of the Chinatown Historic District in 1994, and the FSF Heritage staff noted its contextual importance to the Chinatown Historic District in 1996. It is now listed in the Office of Historic Preservation's Historic Properties Directory as eligible for listing on the NRHP as a contributing element in the Chinatown Historic District. (NRHP Code 3D)
151	Alt 3B- Chinatown Station	1013-1017 Stockton	0192/003	Built in 1910, 1013-1017 Stockton Street was designed by architect George Wagner. The brick two-part vertical block composition features Renaissance/Baroque embellishments that include an ornate cornice. The ground floor has been remodeled to accommodate Wells Fargo Bank, but the upper two residential flats exhibit wood-paired double-hung windows with a keystone centered above each pairing, and scored plaster walls (Choy et al. 1994). The San Francisco Landmarks Preservation Advisory Board identified this building as a contributing element of the Chinatown Historic District in 1994, and the FSF Heritage staff noted its contextual importance to the Chinatown Historic District in 1996. It is now listed in the Office of Historic Preservation's Historic Properties Directory as eligible for listing on the NRHP as a contributing element in the Chinatown Historic District. (NRHP Code 3D)
178	Alt. 2- Third Street Surface Tracks	660-670 Third	3787/008	The four-story South End Terminal Warehouse industrial building at 660-670 Third Street was constructed in c. 1906 and previously housed Butterfield and Butterfield. The building is presently a contributor to the local South End Historic District and appears to qualify for listing as a contributor to a NR-eligible district. (NRHP Code 3D)
185	Alt. 2- Third Street Surface Tracks	689-699 Third	3788/014	689-699 Third Street is a one-story brick masonry building at the corner of Third and Townsend streets constructed in 1917. Pent roofs with imitation clay tiles on top give the building a faint Mission Revival style. It is known as the Anna Davidow Building and Wall & Company has also been a tenant. The building is presently a contributor to the local South End Historic District and appears to qualify for listing as a contributor to a NR-eligible district. (NRHP Code 3D)
186	Alt. 2- Third Street Surface Tracks	679-685 Third	3788/015	Constructed in 1906, this five-story reinforced concrete industrial building one housed "A Nice Company," but is now an annex to the MJB Coffee Company. It has similar styling to 665 Third Street. The building is presently a contributor to the local South End Historic District and appears to qualify for listing as a contributor to a NR-eligible district. (NRHP Code 3D)
187	Alt. 2- Third Street Surface Tracks	665 Third	3788/041	G. Albert Lansburgh was the architect for this five-story reinforced concrete industrial building constructed in 1916. The building has a restrained Classical Revival style as exhibited by its cornice with block modillions and its entrance. The building houses the M.J. Brandenstein (MJB) Coffee Company. The building is presently a contributor to the local South End Historic District and appears to qualify for listing as a contributor to a NR-eligible

#### $APPENDIX\,F-HISTORICAL\,ARCHITECTURAL\,RESOURCE\,IMPACTS$

				district. (NRHP Code 3D)
188	Alt. 2- Third Street Surface Tracks	625 Third	3788/045	Constructed in 1909, this four-story brick building displays superior use of brickwork design
				patterns, with a corbelled brick cornice and pedimented parapet. There is an ornate frieze
				over the entrance with rinceaux surrounding the date "1908" and floral supporting brackets.
				From 1970 to 1977, the building housed the Rolling Stone Magazine offices. The building is
				presently a contributor to the local South End Historic District and appears to qualify for
				listing as a contributor to a NR-eligible district. (NRHP Code 3D)
189	Alt. 2- Third Street Surface Tracks	601 Third	3788/020	601 Third Street is a large two-story reinforced concrete industrial building constructed in 1920, which housed the General Cigar Company Building. It has Classical Revival styling with a grand entrance graced by an entablature with wreaths across the frieze supported by Corinthian pilasters. The building is presently a contributor to the local South End Historic District and appears to qualify for listing as a contributor to a NR-eligible district. (NRHP Code 3D)
250	Alt 3A- Union Square Station	790 Market	0328/002	Albert Pissis was the original architect when the building was constructed in 1907 using a Classical Revival design. Roos Brothers Clothing Store occupied the storefront from 1908 until 1950. Bliss & Fairweather revamped the building in Art Deco styling in 1937. In ca. 1990 the flatiron end of this building was sheared off and replaced by the current metal tower. Grodins was a later tenant, but Virgin Megastore now occupies the storefront. The building is listed in the Office of Historic Preservation's Historic Properties Directory as eligible for listing on the NRHP as a contributing element to a historic district. (NRHP Code 3D)
284	Alt 2, 3A- Chinatown Station	857-865 Clay	0225/019	857-865 Clay Street was constructed in 1913, housed two storefronts, and was known as the San Francisco Hotel. The Hang Ah Alley (Pagoda Alley) is located at the west side of the building and the Children's Playground is to the rear (Sanborn Map 1950; Choy et. al 1994). The San Francisco Landmarks Preservation Advisory Board identified it as a contributing element of the Chinatown Historic District in 1994 and the FSF Heritage staff noted its contextual importance to the Chinatown Historic District in 1996. It is now listed in the Office of Historic Preservation's Historic Properties Directory as eligible for listing on the NRHP as a contributing element of the Chinatown Historic District. (NRHP Code 3D)
289	Alt 3B- Chinatown Station	910-914 Clay	0211/005	In 1907, architects Samuel and Sydney B Newsom designed the three-story brick building that housed the Chinese Mission at 910-914 Clay Street. The building is a two-part vertical block composition with a storefront on the ground floor and apartments on the upper floors. Both this building and 916-918 Clay Street were constructed at the same time at the request of Toy Dong. Both of these buildings appear to be eligible for listing on the NRHP as contributing elements of the Chinatown Historic District. (NRHP Code 3D)
290	Alt 3B- Chinatown Station	916-918 Clay	0211/006	In 1907, architects Samuel and Sydney B Newsom designed the three-story brick building for Toy Dong, one of wealthiest members of the Chinese community. The building is a two-part vertical block composition with a storefront on the ground floor and apartments on the upper floors. The front of the building was used to house the Mission, and a cigar factory was in

#### APPENDIX F - HISTORICAL ARCHITECTURAL RESOURCE IMPACTS

				the rear. By the 1950s the building was a Chinese Laundry. This building and 910-914 Clay Street appear to be eligible for listing on the NRHP as contributing elements of the Chinatown Historic District. (NRHP Code 3D)
292	Alt 3B- Chinatown Station	950 Clay	0211/007	The Oriental School was constructed in 1913, but renamed the Commodore Stockton School in 1924. In 1998 it became known as the Gordon J. Lau Elementary School in honor of the late advocate for the Chinese community. The San Francisco Landmarks Preservation Advisory Board identified it as a contributing element of the Chinatown Historic District in 1994, and the FSF Heritage staff noted its highest/major importance to the Chinatown Historic District in 1996. It is now listed in the Office of Historic Preservation's Historic Properties Directory as requiring evaluation. (NRHP Code 7N)
294	Alt 3B- Chinatown Station	868-870 Clay	0210/012	Between 1911-1912, the 54 room, four-story reinforced concrete building was constructed on Clay Street. It housed storefronts and residential lodging upstairs. The San Francisco Landmarks Preservation Advisory Board identified it as a contributing element of the Chinatown Historic District in 1994 and the FSF Heritage staff noted its contextual importance to the Chinatown Historic District in 1996. It has been identified as a possible contributor to the Chinatown Historic District . (NRHP Code 3D)
295	Alt 3B- Chinatown Station	31-37 Spofford	0210/015	Architects Albert C. J. and W. J. O'Brien designed the building at 31-37 Spofford Street in 1907. The three-story masonry building fronts Spofford Street and was constructed with two storefronts and lodging on the upper floors. It now features seventeen rooms in four units. The San Francisco Landmarks Preservation Advisory Board identified it as a contributing element of the Chinatown Historic District in 1994, and the FSF Heritage staff noted its contextual importance to the Chinatown Historic District in 1996. It is now listed in the Office of Historic Preservation's Historic Properties Directory as eligible for listing on the NRHP as a contributing element of the Chinatown Historic District. (NRHP Code 3D)
358	Alt 3A, 3B-TBM Extraction Shaft	575-579 Columbus	0117/017	When constructed in 1912, Meta Goedecke owned the property, but sold it to Italian immigrant, Guiseppe Torre, in 1924. Torre's four children received the property in 1931. It is not known who designed or built the three-story building. The exterior walls are wood siding, faced with stucco that has been scored to mimic block construction. The building is a blend of styles. There are three projected slanted bays, but the building is crowned with a parapet reminiscent of Mission Revival styling, and it expresses a projected cornice with dentils; medallions are centered below. This building appears to be a contributor to the proposed Washington Square Historic District, and it can also be considered a contributor to the overlapping proposed North Beach Historic District. (Proposed NRHP Code 3D)
366	Alt 3A, 3B- TBM Extraction Shaft	600-668 Columbus	0102/001	Washington Square park was a gift to the city of San Francisco in 1850 by John White Geary, the first mayor of the newly American San Francisco. Over the years it has served as a magnet for leisure and social events. The center of the park features a statue of Benjamin Franklin and near the west end there is a statue of a volunteer fireman given to the city by Lillie Hitchcock Coit in 1929. Washington Square is San Francisco Landmark # 226. The park has been identified as a contributor to the proposed Washington Square Historic District, and it can also be considered a contributor to the overlapping proposed North Beach Historic District. (NRHP Code 5S2; Proposed NRHP Code 3D)
367	Alt 3A, 3B- TBM Extraction Shaft	651 Columbus	0102/002	This is a triangular piece of park property created when Columbus (then Montgomery) street cut through North Beach diagonally in the mid-1870s. This portion of the park features mature trees, a birdbath and a small seasonal concrete-lined pond. The bisected park is a visual image that is familiar to residents. The park segment appears to be a contributor to the

#### APPENDIX F - HISTORICAL ARCHITECTURAL RESOURCE IMPACTS

			to the second se	
				proposed Washington Square Historic District, and it can also be considered a contributor to the overlapping proposed North Beach Historic District. (Proposed NRHP Code 3D)
369	Alt 3A, 3B- TBM Extraction Shaft	1701-1711 Powell 1715 Powell	0101/005A	This two-story wood-framed building was constructed in 1908 for Eliza Baum. It features slanted bay windows and a modillioned cornice. The storefronts housed drugstores, liquor and cigar stores, and restaurants, while the upper floor was used for residential purposes. By the mid-1930s it was known as the Milano Inn. The building is listed in the Office of Historic Preservation's Historic Properties Directory as requiring re-evaluation (NRHP Code 7N). This building appears to be a contributor to the proposed Washington Square Historic District, and it can also be considered a contributor to the overlapping proposed North Beach Historic District. (NRHP Code 7N; Proposed NRHP Code 3D)
370	Alt 3A, 3B- TBM Extraction Shaft	1717- 1719 Powell	0101/005	This three-story wood-framed building was constructed in 1914, and is a fine example of Art Deco architecture. Several Italians have owned the property and it has housed a grocery store and a macaroni factory. It is listed in the Office of Historic Preservation's Historic Properties Directory as requiring re-evaluation (NRHP Code 7N). This building appears to be a contributor to the proposed Washington Square Historic District, and it can also be considered a contributor to the overlapping proposed North Beach Historic District. (NRHP Code 3D)
371	Alt 3A, 3B- TBM Extraction Shaft	1731-1741 Powell	0101/004	J. P. Capurro designed the Washington Square Theatre at 1731-1741 Powell Street. Theatre was an important segment of the local Italian community. In 1925 it became the Milano Theatre, and in 1937 it was renamed the Palace Theatre. By 1974 it began to feature Chinese movies as the Pagoda Theatre. The two-story building was constructed in 1908 using a structural steel fireproof frame. The building has an Art Deco-style stepped parapet/marquee; however, the building's exterior was stripped as part of a renovation project that was halted. It is listed in the Office of Historic Preservation's Historic Properties Directory as requiring re-evaluation (NRHP Code 7N). Presently, the building has the potential to be eligible for the NR as an individual property and/or as a contributor to the proposed Washington Square Historic District, and also to the overlapping proposed North Beach Historic District, but not in its current state. The building may become eligible for the NR if it is restored to its original appearance. (NRHP Code 7N1)

APPENDIX F – HISTORICAL ARCHITECTURAL RESOURCE IMPACTS

Of the historic properties evaluated during both phases of work, 57 properties in the previous study (shaded entries) and 40 identified during the current study were determined to have some potential for impacts under either the Enhanced EIR/EIS Alternative, Alternative 3A, or Alternative 3B alignments. Some of these properties are within the listed or proposed historic districts; others are outside established district boundaries. A detailed analysis of historic properties with potential impacts by the project is included in Section 5.4 of this document.

APPENDIX F – HISTORICAL ARCHITECTURAL RESOURCE IMPACTS

### MASTER TABLE OF HISTORIC PROPERTIES WITH THE POTENTIAL FOR PROJECT IMPACTS

(Alt 2 = Enhanced EIR/EIS Alignment)

Ref.	(Alt 2 = Enhanced EIR/EIS Alignment)  Date Parcel No.								
No.	Potential Impact Area	Address	Historic Name	Built	(Block/Lot)	Historic District	NRHP Eligibility		
19	Alt 2- SB Portal; Alt 3B- Bryant/Brannan Station	508-514 Fourth	115,01101111111	1925	3777/002		3S		
21	Alt 3B- Bryant/Brannan Station	500-504 Fourth	The Hotel Utah	1908	3777/001		38		
26	Alt 2-NB Portal	566-586 Third	Central Hotel	1907	3776/008		3S		
31	Alt 2-NB Portal	500 Third	Schwabacher-Frey	1920	3776/031		3S		
58	Alt 2-Market Street Station	700-706 Mission	Aronson Bldg., Mercantile Bldg.	1906 (1903?)	3706/093		2S		
62	Alt 2-Market Street Station	17-29 Third	Herman Levy Bldg	1907	3707/057		3S		
63	Alt 2-Market Street Station	703-705 Market 26 Third	Claus Spreckels Bldg./ Call Bldg.	1898	3706/001		3S		
64	Alt 2-Market Street Station	691-699 Market	Hearst Building	1909	3707/057		3S		
65	Alt 2-Market Street Station	673-687 Market	Monadnock Building	1906	3707/051		3S		
66	Alt 2-Market Street Station	Market at Kearny	Lotta Crabtree Fountain	1875		Kearny-Market-Mason-Sutter	SF Landmark No. 73; NRHP No. 1975000475		
71	Alt 2- Geary and Stockton Streets	700-706 Market	Mutual Building, Citizen Savings	1902	0312/010	Kearny-Market-Mason-Sutter	3S, Art. 11, Cat. IV Bldg.		
78	Alt 2- Geary and Stockton Streets	722-742 Market	Banker's Investment Building	1912	0312/009	Kearny-Market-Mason-Sutter	3S, Art. 11, Cat. IV Bldg.		
85	Alt 3A, 3B- Market/Union Square Station	125-129 Geary (Corner of Geary and Stockton streets)	Former City of Paris Building	1908	0313/018	Kearny-Market-Mason-Sutter	3S, Art. 11, Cat. IV Bldg. NRHP No. 1975000471		
89	Alt 2 - Geary Street	146 Geary		1907	0309/007	Kearny-Market-Mason-Sutter	3S, Art. 11, Cat. IV Bldg.		
90	Alt 2 – Geary Street	152 Geary		1907	0309/008	Kearny-Market-Mason-Sutter	3S, Art. 11, Cat. IV Bldg.		
91	Alt 2 - Union Square Station, Alt 3A Market Street/Union Square Station	156 Geary		1907	0309/009	Kearny-Market-Mason-Sutter	3S, Art. 11, Cat. IV Bldg.		
92	Alt 3A Market Street/Union Square Station	160-170 Geary	Whittell Building	1906	0309/010	Kearny-Market-Mason-Sutter	3S, Art. 11, Cat. I Bldg.		
94	Alt 3A, 3B- Market/Union Square Station	233 Geary	I. Magnin	1907/ 1946	0314/001	4	3S		
94A	Alt 3A- Market/Union Square Station	Geary Grant, Kearny, Post, Stockton, Sutter	Triangular Street Lights		-		38		
95	Alt 2 - Union Square Station, Alt 3A, 3B Market Street/Union Square Station	333 Post	Union Square (including Garage)	1942	0308/001	Kearny-Market-Mason- Sutter; CA Landmark No. 623; SF Landmark No. 210	38		
97	Alt 2 - Union Square Station, Alt 3A, Market Street/Union Square Station	218-222 Stockton	A.M. Robertson Bldg.	1908	0309/014	Kearny-Market-Mason-Sutter	3S, Art. 11, Cat. IV Bldg.		
98	Alt 2 - Union Square Station, Alt 3A Market	234-240 Stockton	Scroth Bldg., TWA Bldg.	1908	0309/020	Kearny-Market-Mason-Sutter	3S, Art. 11, Cat. I Bldg.		

#### APPENDIX F - HISTORICAL ARCHITECTURAL RESOURCE IMPACTS

Ref. No.	Potential Impact Area	Address	Historic Name	Date Built	Parcel No. (Block/Lot)	Historic District	NRHP Eligibility
	Street/Union Square Station						
100	Alt 2- Union Square Station; Alt 3A- Market/Union Square Station	275-299 Post	Lathrop Bldg.	1909	0309/022	Kearny-Market-Mason-Sutter	3S , Art. 11, Cat. I Bldg.
102	Alt 2- Union Square Station	278-298 Post	Joseph Fredericks Co. Bldg.	1910	0294/011	Kearny-Market-Mason-Sutter	3S, Art. 11, Cat. 1 Bldg.
104	Alt 2 - Union Square Station, Alt 3A, 3B Market Street/Union Square Station	340 Stockton	Hotel Drake Wilshire Building	1909; 1984 remode led	0294/013	Kearny-Market-Mason-Sutter	3S, Art. 11, Cat. I Bldg.
108	Alt 2 – Fourth Street; Alt 3A, 3B – Fourth Street	417 Stockton	Hotel Navarre, All Seasons Hotel	1907	0285/004	Kearny-Market-Mason-Sutter and Lower Nob Hill Apartment Hotel District	ID, Art. 11, Cat. IV Bldg.
109	Alt 2 – Fourth Street; Alt 3A, 3B – Fourth Street	423-439 Stockton	Natalia Apartments	1911	0285/003	Kearny-Market-Mason-Sutter and Lower Nob Hill Apartment Hotel District	2D2, Art. 11, Cat. IV Bldg.
110 A	Alt 3A, 3B – Stockton Street	Stockton Tunnel	Stockton Tunnel	1914			2S; Listed in CR.
111	Alt 2 – Stockton Street; Alt 3A, 3B – Stockton Street	600-604 Bush		1915	0272/004	Lower Nob Hill Apartment Hotel District	ID
112	Alt 2 – Stockton Street; Alt 3A, 3B – Stockton Street	590-598 Bush	Victoria Hotel	1908	0271/015	Lower Nob Hill Apartment Hotel District	1S and 1D
113	Alt 2 – Stockton Street; Alt 3A, 3B – Stockton Street	510 Stockton		1920	0271/016	Lower Nob Hill Apartment Hotel District	1D
114	Alt 2 – Stockton Street; Alt 3A, 3B – Stockton Street	525 Stockton		1921	0272/002	Lower Nob Hill Apartment Hotel District	1D
115	Alt 2 – Stockton Street; Alt 3A, 3B – Stockton Street	530 Stockton		1925	0271/017	Lower Nob Hill Apartment Hotel District	ID
116	Alt 2 – Stockton Street; Alt 3A, 3B – Stockton Street	535 Stockton	Pon Apartments	1925	0272/001A	Lower Nob Hill Apartment Hotel District	1D
117	Alt 2 – Stockton Street; Alt 3A, 3B – Stockton Street	540 Stockton		1922	0271/018	Lower Nob Hill Apartment Hotel District	ID
118	Alt 2 – Stockton Street; Alt 3A, 3B – Stockton Street	701-737 Pine	Agatha Apartments	1925	0272/001	Lower Nob Hill Apartment Hotel District	1D
119	Alt 2 – Stockton Street; Alt 3A, 3B – Stockton Street	550 Stockton	Pinemont Apartments	1923	0271/019	Lower Nob Hill Apartment Hotel District	1D
121	Alt 2 – Stockton Street; Alt 3A, 3B – Stockton Street	600 Stockton	Metropolitan Life Building – Pacific Coast Head Office	1909	0257/012		SF Landmark No. 167
124 A	Alt 2 – Stockton Street; Alt 3A, 3B – Stockton Street	California and Kearny	San Francisco Cable Cars	1873			1S; Listed in CR.
132	Alt 2, 3A- Chinatown Station	801-805 Stockton		1925	0224/006	Chinatown	3D
133	Alt 2, 3A- Chinatown Station	800-810 Stockton	Lewis Gasner Hotel	1911	0225/013	Chinatown	3D
134	Alt 2, 3A- Chinatown Station	809-815 Stockton	Burke Lodging House	1915	0224/005	Chinatown	3D

#### $APPENDIX \ F-HISTORICAL \ ARCHITECTURAL \ RESOURCE \ IMPACTS$

Ref. No.	Potential Impact Area	Address	Historic Name	Date Built	Parcel No. (Block/Lot)	Historic District	NRHP Eligibility
135	Alt 2, 3A- Chinatown Station	812-828 Stockton		1924	0225/014	Chinatown DEMOLITION PROPOSED	3D
136	Alt 2, 3A- Chinatown Station	827-829 Stockton	Chinese High School, Victory Hall	1908	0224/004	Chinatown (1986-S.F. Planning Dept. proposed individual landmark status)	3D
137	Alt 2, 3A- Chinatown Station	830-848 Stockton	Kuo Ming Tang	1915	0225/016	Chinatown	3D
138	Alt 2, 3A- Chinatown Station	833-841 Stockton		1914	0224/003	Chinatown	3D
139	Alt 2, 3A- Chinatown Station	843 Stockton	Chinese Six Companies, Chinese Benevolent Society	1908	0224/002	Chinatown Proposed as an individual City Landmark-1986	-3D
140	Alt 2, 3A- Chinatown Station	850-898 Stockton	Oriental Hotel	1910	0225/017	Chinatown	3D
143	Alt 3B- Chinatown Station	901-907 Stockton		1907	0211/004	Chinatown	3D
144	Alt 3B- Chinatown Station	913-917 Stockton	Hop Wo Benevolent Society	1910	0211/003	Chinatown	3D
145	Alt 3B Chinatown Station	925 Stockton	Foreign Missions of Presbyterian Church (1909)	1907	0211/002	Chinatown (1986-S.F. Planning Dept. proposed individual landmark status)	3D
146	Alt 3B- Chinatown Station	930 Stockton	St. Mary's School	1906	0210/047 (0210/014)	Chinatown	3D
147	Alt 3B- Chinatown Station	933-949 Stockton	S. H. Woodruff	1908	0211/001	Chinatown DEMOLITION PROPOSED under Alt 3B	3D
148 A	Alt 3B- Chinatown Station	Washington Street Street Lights		1925		Chinatown	3D
149	Alt 3B- Chinatown Station	1003-1011 Stockton	Chinese Methodist Episcopal Church	1910	0192/004	Chinatown (1986-S.F. Planning Dept. proposed individual landmark status)	3D
151	Alt 3B- Chinatown Station	1013-1017 Stockton		1910	0192/003	Chinatown	3D
	Alt 2- Union Square Station; Alt 3A – Market/Union Square Station	590-1209 Bush 680-1156 Sutter 600-1099 Post, and intersecting streets	Lower Nob Hill Apartment Hotel District			Lower Nob Hill Apartment Hotel District	NRHP No. 1991000957
173	Alt 3A- NB/SB Portal	601 Fourth		1916	3787/052- 139	,	3S
178	Alt 2- Surface tracks	660-670 Third	South End Terminal Warehouse	1906	3787/008	Rincon Point/South Beach & South End	3D
185	Alt 2- Surface tracks	689-699 Third	Wall & Co./Anna Davidow Bldg.	1917	3788/014	Rincon Point/South Beach & South End	3D

#### APPENDIX F – HISTORICAL ARCHITECTURAL RESOURCE IMPACTS

Ref. No.	Potential Impact Area	Address	Historic Name	Date Built	Parcel No. (Block/Lot)	Historic District	NRHP Eligibility
186	Alt 2- Surface tracks	679-685 Third	A Nice Co.	1906	3788/015	Rincon Point/South Beach & South End	3D
187	Alt 2- Surface tracks	665 Third	M.J. Brandenstein Bldg.	1916	3788/041	Rincon Point/South Beach & South End	3D
188	Alt 2- Surface tracks	625 Third	Rolling Stones Magazine Ofc. 1970- 1977	1909	3788/045	Rincon Point/South Beach & South End	3D
189	Alt 2- Surface tracks	601 Third	General Cigar Co. Bldg.	1909	3788/020	Rincon Point/South Beach & South End	3D
217	At 3A, 3B – Fourth Street	360 Fourth	Salvation Army Senior Activities Center	1925	3752/010		2S; Listed in CR
238	Alt 3A – Fourth Street	54 Fourth	Keystone Hotel	1910	3705/004	-	3S
240	Alt. 3B- Market/Union Square Station	801 Market/ 12 Fourth		1907	3705/048A; now 3705/002		38
242	Alt. 3A – Fourth Street	825-833 Market	Commercial Building; California Academy of Sciences	1908	3705/037	Kearny-Market-Mason-Sutter	3S, Art. 11, Cat. II Bldg.
244	Alt. 3B- Market/Union Square Station	785 Market	Humboldt Savings Bank Building	1906	3706/075- 092	Kearny-Market-Mason-Sutter	3S, Art. 11, Cat. I Bldg.
249	Alt 3A, 3B- Market/Union Square Station	760 Market/35 O'Farrell	Phelan Building	1908	0328/001	Kearny-Market-Mason-Sutter SF Landmark No. 156	3S, Art. 11, Cat. I Bldg.
250	Alt 3A- Market/Union Square Station	790 Market	Roos Bros. (Grodins)	1907;	0328/002	Kearny-Market-Mason-Sutter	3D
251	Alt 3A, 3B- Market/Union Square Station	77-81 O'Farrell	Newman & Levinson Bldg.; Joseph Magnin	1909	0328/003	Kearny-Market-Mason-Sutter	38
252	Alt 3A, 3B- Market/Union Square Station	79 O'Farrell (previously 46-68 Stockton/77-79 O'Farrell)	·	1909	0328/004	Kearny-Market-Mason-Sutter	3S, Art. 11, Cat. I Bldg.
254	Alt. 3B- Market/Union Square Station	838 Market	Sommer & Kaufman Bldg.	1930	0329/002		3S
266	Alt 3A, 3B- Market/Union Square Station	101 Stockton	O'Connor-Moffatt	1928; additio n 1948	0314/002; 0314/004	Kearny-Market-Mason-Sutter	3S, Art. 11, Cat. I Bldg.
272	Alt 2- Union Square Station; Alt 3A – Market/Union Square Station	177-179 Maiden		1907	0309/012; portion of 0309/010	Kearny-Market-Mason-Sutter	3S, Art. 11, Cat. IV Bldg.
273	Alt 2- Union Square Station; Alt 3A – Market/Union Square Station	259 Post	New Hobart Building; Ransohoffs Dept. Store	1909	0309/023	Kearny-Market-Mason-Sutter	3S, Art. 11, Cat. IV Bldg.
274	Alt 3A- Market/Union Square Station	245-253 Post	Mercedes Building	1908	0309/024		38
275	Alt 2- Union Square	250 Post (246-268	Gumps Department	1865;	0294/009	Kearny-Market-Mason-Sutter	3S, Art. 11, Cat. II Bldg.

#### APPENDIX F – HISTORICAL ARCHITECTURAL RESOURCE IMPACTS

Ref.	ta jaafgaan			Date	Parcel No.		
No.	Potential Impact Area	Address	Historic Name	Built	(Block/Lot)	Historic District	NRHP Eligibility
	Station; Alt 3A and 3B – Stockton Street	Post)	Store	1906			
276	Alt 2- Union Square Station	272 Post	Lengfeld Drug Co Bldg Martin Sachs Co.	1909	0294/010	Kearny-Market-Mason-Sutter	3S, Art. 11, Cat. IV Bldg.
284	Alt 2, 3A - Chinatown Station	857-865 Clay		1913	0225/019	Chinatown	3D
285	Alt 3A – Chinatown	920 Sacramento	Donaldina Cameron House	1908	0224/008	Chinatown	SF Landmark No. 44
289	Alt 3B- Chinatown Station	910-914 Clay	Chinese Mission	1907	0211/005	Chinatown	3D
290	Alt 3B- Chinatown Station	916-918 Clay		1907	0211/006	Chinatown	3D
292	Alt 3B- Chinatown Station	950 Clay	Commodore Stockton School	1913	0211/007	Chinatown	3D
294	Alt 3B- Chinatown Station	868-870 Clay	5	1911- 1912	0210/012	Chinatown	3D
295	Alt 3B- Chinatown Station	31-37 Spofford		1907	0210/015	Chinatown	3D
297	Alt 3B- Chinatown Station	867-869 Washington		1929	0210/018	Chinatown	3D
305	Alt 3B- Chinatown Station	940 Washington	Gum Moon Residential Hall	1911	0192/005	Chinatown	38
358	Alt 3A, 3B-TBM Extraction Shaft	575-579 Columbus		1912	0117/017	Washington Square, North Beach	3D
359	Alt 3A, 3B-TBM Extraction Shaft	1636-1656 Powell	Verdi Apartments	1914	0117/016	Washington Square, North Beach	3S
366	Alt 3A, 3B-TBM Extraction Shaft	600-668 Columbus	Washington Square Park	Ca. 1860	0102/001	Washington Square SF Landmark # 226	5S2
367	Alt 3A, 3B-TBM Extraction Shaft	651 Columbus	Washington Square Park- triangle	Ca. 1860	0102/002	Washington Square, North Beach	3D
369	Alt 3A, 3B-TBM Extraction Shaft	1701-1711 Powell 1715 Powell		1908	0101/005A	Washington Square, North Beach	3D
370	Alt 3A, 3B-TBM Extraction Shaft	1717- 1719 Powell		1914	0101/005	Washington Square, North Beach	3D
371	Alt 3A, 3B-TBM Extraction Shaft	1731-1741 Powell	Pagoda Theatre	1908	0101/004	Washington Square, North Beach	7N1
	Alt 2- Union Square Station; Alt 3A – Market/Union Square Station	1-2490 Market Street	Path of Gold Standards (historic street lights)	1908, 1916, 1925			SF Landmark No. 200

#### References Cited for Historic Architectural - Section 4.4

ASC. 2007. Historic Context and Archaeological Survey Report for the Central Subway, Phase 2 of the Third Street Light Rail Project, San Francisco, California. Prepared for PB/Wong, San Francisco, California.

Bloomfield, Anne. 1982. North Beach Historical Project: Cultural Resources Inventory, 1981-1982. North Beach Historical Project, San Francisco.

California Office of Historic Preservation. 1995. California Historical Landmarks. Sacramento: Department of Parks and Recreation.

California Office of Historic Preservation. 2004. *California Points of Historical Interest*. Sacramento: Department of Parks and Recreation.

California Office of Historic Preservation. 2006. Directory of Properties in the Historic Property Data File for San Francisco County. Dated 18 September 2006.

California Office of Historic Preservation. 1995. Instructions for Recording Historical Resources. Sacramento: March 1995.

Choy, Philip, Patrick McGrew, and Vincent Marsh. 1994. *Chinatown Historic District Case Report*. Prepared for the San Francisco Landmarks Preservation Advisory Board (LPAB). March 1994.

Choy, Philip P. and Christopher Yip. 1979. San Francisco Chinatown Historic Resources Survey. Chinatown Neighborhood Improvement Resource Center, San Francisco,

Corbett, Michael R. 1979. Splendid Survivors: Downtown San Francisco Architectural Heritage. Prepared by Charles Hall Page and Associates for the Foundation for San Francisco's Architectural Heritage. San Francisco: California Living Books.

Corbett, Michael R., Denise Bradley, and William Kostura. 1997. *Draft Third Street Light Rail Project, San Francisco, California Historic Architectural Survey Report*. Prepared by Dames & Moore for ICF Kaiser Engineers Inc. San Francisco. December 1997.

FSF Heritage. 1982. San Francisco Downtown Architectural Survey: C-3 Zoning District, Final Evaluation List. December 1982.

Garcia and Associates. 2007. Historic Architectural Evaluation Report for the Central Subway, Phase 2 of the Third Street Light Rail Project, San Francisco, California. Prepared for PB/Wong, San Francisco, California.

Gardner, James B. 1979. *National Register of Historic Places- Inventory Nomination Form: Chinatown Historic District*. Prepared as a Historic Landmarks Project by the American Association of state and Local History, Nashville, Tennessee.

Hasbrouck, Charles J., and Charles Hall. 1978. *Completion Report: Inventory of Downtown San Francisco*. Prepared by Page & Associates on behalf of the Foundation for San Francisco's Architectural Heritage for the California Office of Historic Preservation. October 1978.

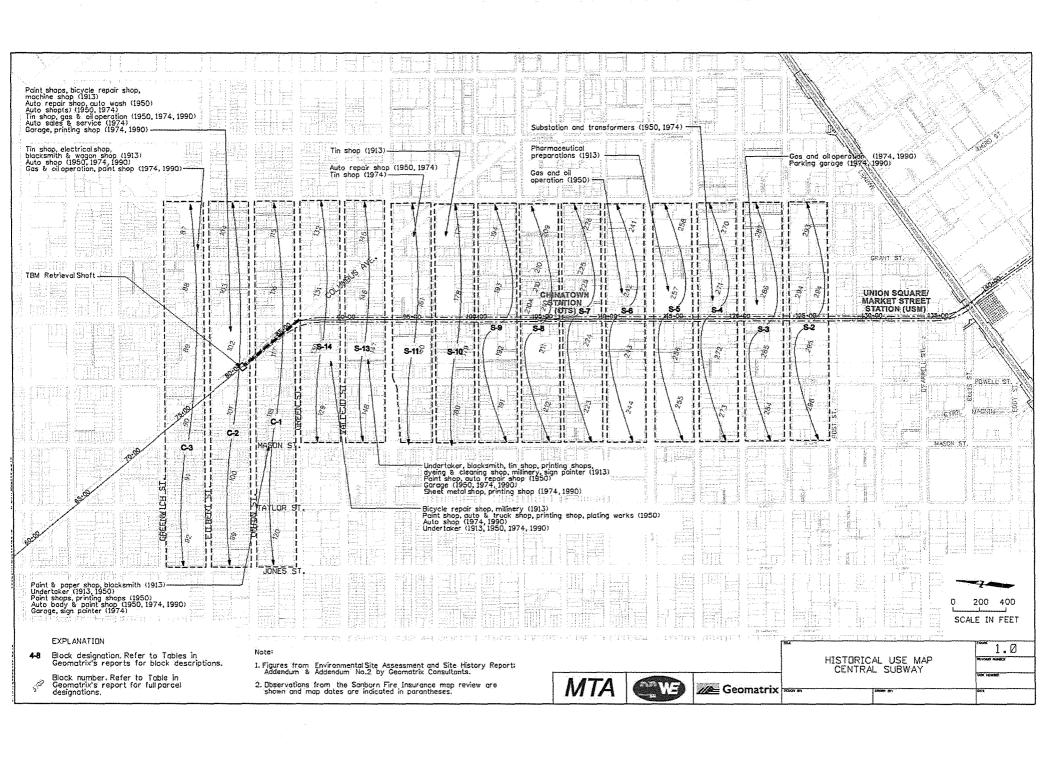
APPENDIX F – HISTORICAL ARCHITECTURAL RESOURCE IMPACTS

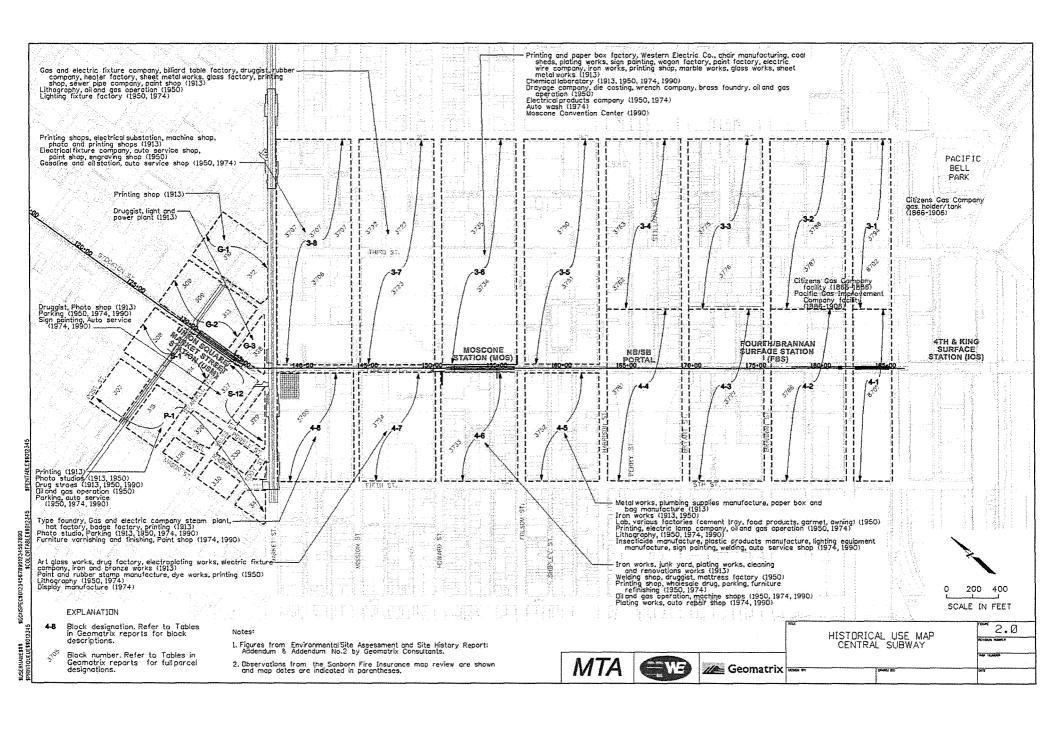
Hupman, Jan. M., and David Chavez. 1997. *Third Street Light Rail Project, San Francisco, California. Historic Property Survey Report.* Prepared for San Francisco Municipal Railway and Federal Transit Authority. Dames & Moore and David Chavez & Associates. December 1997.

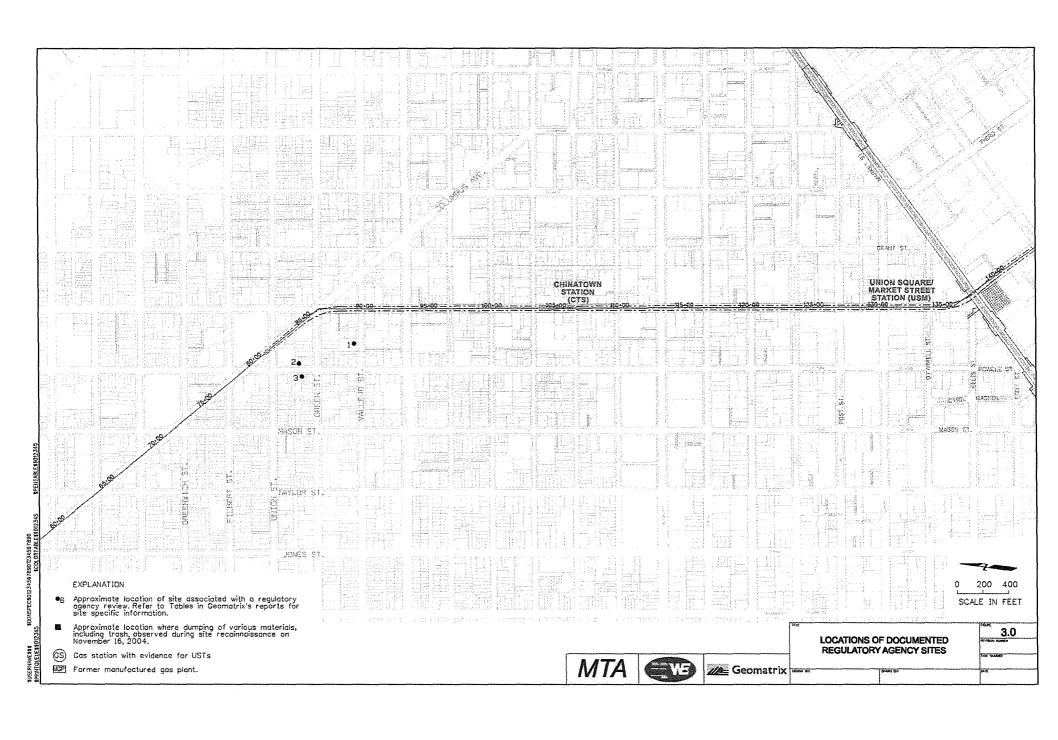
Marsh, Vincent. 1990. Architectural/Historical Survey of Unreinforced Masonry Building Construction from 1840 to 1940. Prepared for the Landmarks Preservation Board, November 1990.

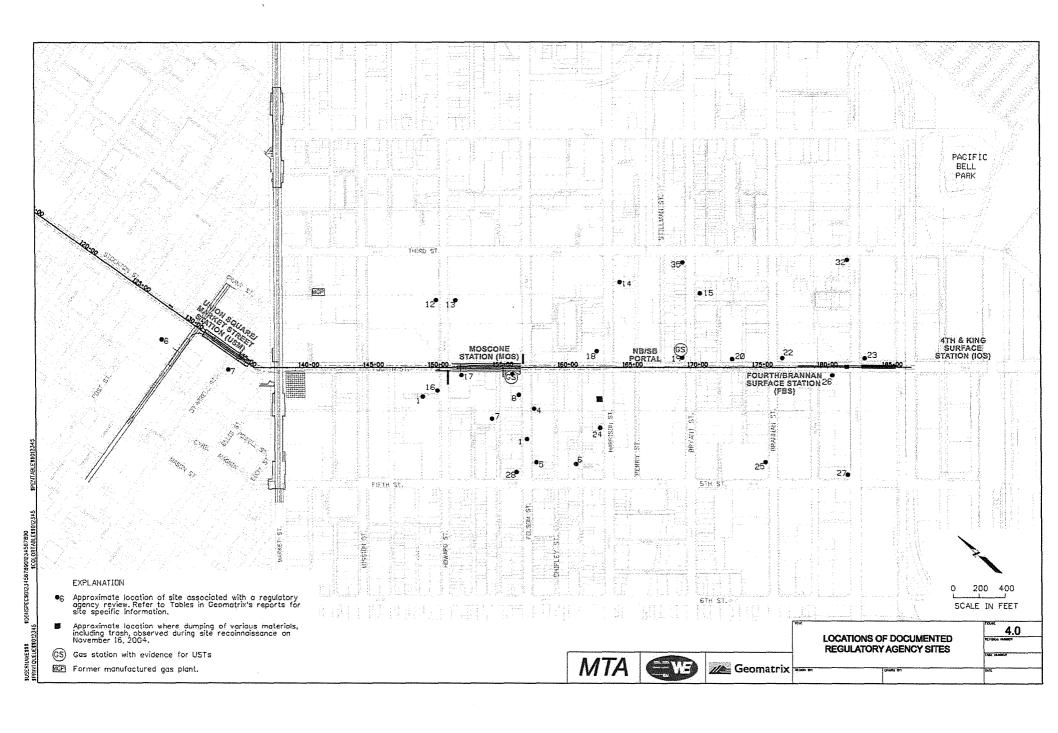
San Francisco Planning Department. 1976. San Francisco Citywide Architectural Survey. 1976.

# APPENDIX G HAZARDOUS MATERIALS BACKGROUND









# APPENDIX H 2009 NEW STARTS COST EFFECTIVENESS

#### <u>Difference in Cost Effectiveness Between the Draft SEIS/SEIR and</u> the Fiscal Year 2009 New Starts Submittal

Cost effectiveness calculations for the Draft SEIS/SEIR alternatives were based upon the Fiscal Year 2007 New Starts Submittal prepared in August 2006. The formula for calculating the project cost-effectiveness is based on annualized capital and operating cost per hour of user benefits and is captured in the following formula:

# (Change in Annualized Capital Costs) + (Change in Annual Operating Cost) Change in Transportation System User Benefit"

For Alternative 3B shown in Table 9-9 of the Draft SEIS/SEIR the numbers used to calculate the cost effectiveness were an Annualization Factor of 317, an annualized capital cost of \$73,832,000, an annual system-wide O&M cost for the baseline of \$519,432,667, and an annual system-wide O&M cost with the project built of \$508,643,005.

As part of Section V, Part 5 of the Fiscal Year 2009 New Starts Submittal the numbers used to calculate the cost effectiveness for Alternative 3B (Modified LPA) were updated. The revised base numbers are an Annualization Factor of 319, an annualized capital cost of \$76,225,000, an annual system-wide O&M cost for the baseline of \$634,976,277, and an annual system-wide O&M cost with the project built of \$633,466,740.

The annualization factor was adjusted from 317 to 319 due to changes to the model used to calculate this number.

The annual cost changed due to refinements made to the cost estimate. As the development of the project progressed, the cost estimate was updated accordingly.

The O&M costs changed due to refinements made to the estimate that defines these. Although the O&M cost for the baseline and the new starts submittal increased when compared to the Draft SEIS/SEIR numbers, the differences in the two, used to calculate the cost effectiveness, remained similar.

These overall changes resulted in the cost effectiveness for the Draft SEIS/SEIR being \$18.36 and the cost effectiveness for the Fiscal Year 2009 New Starts Submittal being \$20.60.

.

# APPENDIX I MITIGATION MONITORING AND REPORTING PROGRAM

## MITIGATION MONITORING AND REPORTING PROGRAM for the

#### Central Subway Project Locally Preferred Alternative 3B

City and County of San Francisco, California by the

San Francisco Municipal Transportation Agency

#### **July 2008**

The California Environmental Quality Act (CEQA) requires public agencies adopt mitigation measures and a Mitigation Monitoring and Reporting Program (MMRP) that would avoid or substantially lessen the identified significant impacts of the project, assuming such measures are feasible. This MMRP includes objectives, criteria, and specific responsibilities and procedures to administer responsibilities under the CEQA Act and the CEQA Guidelines. This document lists mitigation measures and commitments that will fulfill these requirements for the Central Subway project.

The mitigation measures table summarizes the significant impacts for construction and operations of the Central Subway Project as identified in the SEIS/SEIR and the action(s) that the Project will undertake to mitigate those effects. The mitigation actions will reduce the effects of the Project to less than significant levels, except as they relate to traffic, residential and small business displacement, archaeological resources, and historical architectural resources,. The table is organized as follows:

Impact Area: The table is divided into 29 sections (Operation - Transit, Operation - Traffic, Operation - Freight and Loading, Operation - Parking, Operation - Pedestrians, Operation - Bicycles, Operation - Emergency Vehicle Access, Operation - Socioeconomic, Operation - Community Facilities, Operation - Historic Architectural Resource Impacts, Operation - Visual and Aesthetic Resources, Operation - Noise and Vibration, Construction - Transit, Construction - Traffic, Construction - Freight and Loading, Construction - Parking, Construction - Pedestrians, Construction - Bicycles, Construction - Emergency Vehicle Access, Construction - Land Use, Construction - Community Facilities, Construction - Prehistoric and Historical Archaeological Resources, Construction - Historical Architectural Resources, Construction - Visual and Aesthetic Resources, Construction - Utilities, Construction - Geology and Seismicity, Construction - Hydrology and Water Quality, Construction - Biological and Wetland Resources, Construction - Hazardous Materials, Construction - Noise and Vibration. Each section identifies the potentially significant impacts and mitigation measures for a particular resource.

**Impact Summary:** Provides a brief description of the impact or effect of the Central Subway Alternative 3B project that is to be mitigated.

Mitigation Measures/Improvement Measures: Provides a brief description of the mitigation and/or improvement measures that San Francisco Municipal Transportation Agency (SFMTA) is required to implement to mitigate the significant impact or effect of the undertaking. Improvement measures are measures that will be undertaken to further reduce the project's less-than-significant impacts. The Final MMRP is part of the project Final SEIS/SEIR and adopted project and CEQA findings. The measures approved by SFMTA will be part of construction bid documents and will be enforced.

**Monitoring and Reporting Program:** Identifies the milestones at which the mitigation measure must be finalized and implemented.

- <u>Check Final Engineering Documents</u> indicates that the mitigation must be incorporated into the construction plans and specifications.
- Monitor Construction indicates that construction will be monitored to see that the project is constructed pursuant to the construction documents, that field modifications cannot be made

8/6/2008 Page 1

without review and concurrence, and that the change is consistent with the intent of the mitigation measures and that monitoring results will be reported monthly to SFMTA and quarterly to the Planning Department and the FTA.

- <u>Test Operations During Pre-Revenue Testing indicates that the mitigation has potential for adjustment and that the system must be tested for effectiveness during pre-revenue testing.</u>
- Real property acquisition, relocation, demolition, and clean-up will be performed by the SFMTA in accordance with Real Property Acquisition Procedures established by the Project. The Project will have to monitor and audit those activities to insure compliance with the established procedures and the federal law (Uniform Relocation Act).
- <u>Section 106 Memorandum of Agreement</u> requires the development of Research Design and Treatment Plans. The Mitigation Monitoring Plan will have to monitor both the development and implementation of these plans to insure conformity with the MOA.

**Responsibility**: In all instances SFMTA. Actions or activities are assigned to parties working for or reporting to the SFMTA.

- The Project Engineering Team (PE) is responsible for seeing that all mitigations that require design solutions and/or conditions in the construction specifications are implemented. An independent Environmental Compliance Manager will be retained by SFMTA to work with the PE to monitor construction activities and report to City Planning, SFMTA, and the FTA.
- The SFMTA is responsible for acquiring the real property necessary for the Project and delivering the necessary ROW to the Project free and clear of any physical or legal encumbrances. SFMTA is responsible for auditing the acquisition process for compliance with established procedures and federal law.
- Mitigation measures that are implemented pursuant to the Memorandum of Agreement will have to be accomplished in consultation with the City, FTA and the State Historic Preservation Coordinator ("SHPO") and reports will go to the SHPO.
- Construction activities will be overseen by SFMTA who will be responsible for ensuring that all construction related mitigation measures are implemented. The SFMTA may retain a construction management consultant (CMC) to assist in the mitigation oversight.
- Contractors will be responsible for the actual implementation of construction related mitigation measures.

**Enforcement Agency:** Identifies the agency responsible for ensuring that mitigation measures are implemented. In most cases it is the SFMTA.

**Monitoring Agency:** Identifies the agencies that must approve or concur with the method of implementation of the mitigation measure. In most cases this approval will come in the form of construction permits to develop the project, or in the form of an interagency agreement.

**Implementation Schedule:** Identifies the milestones at which the monitoring action must occur. Mitigation measures associated with system operations will have to be tested for effectiveness during prerevenue testing and monitored during on-going operational services. The SFMTA Mitigation Monitoring Manager must approve that the mitigation measure is adequately addressed at each phase of project development.

8/6/2008 Page 2

## PROJECT NAME AND CASE NO. <u>CENTRAL SUBWAY PROJECT</u> 96.28IE

		Mitigation Measures (MM) or	Monitoring and Reporting Program					
Impact No.	Impact Summary	Improvement Measures (IM)	Implementation and Reporting	Monitoring and Reporting Actions	Implementation Schedule			
OPERATIO	N – TRANSIT (TST)							
TST-1	In 2030 passenger demand could slightly exceed the capacity of proposed light rail service and 9AX bus services during certain peak hours.	IM TST-1a: SFMTA will monitor transit ridership and increase the number, frequency, and/or size of trains and buses through modification of the operating plan as warranted to increase the capacity.	Responsibility: SFMTA	Monitor operations post construction.	Post construction (2030)			
TST-2	The Powell Street Station may experience capacity issues at the concourse level due to increased passenger activity at the northeast end of the station.	IM TST-2a: The SFMTA and BART will prepare and enter into a Station Improvement Coordination Plan for the Powell Street Station that will provide for, at a minimum, implementation of the allocation of cost for any station infrastructure improvements necessary to maintain pedestrian safety and a pedestrian level of service of D or better at the Powell Street Station as a result of the Central Subway Project.	Responsibility: SFMTA	Monitor passenger flow on Concourse level of station in BART shared-use area.	Post construction			
OPERATIO	N – TRAFFIC (TRF)							
TRF-1	The Fourth/Harrison Street intersection would degrade to LOS F conditions during the p.m. peak hour due to the number of right turns from Fourth Street to Harrison Street.	MM TRF-1a: Improve conditions by adding, via striping changes, a shared through and right-turn lane from Fourth Street to Harrison Street. This migration measure would require parking removal on the east side of Fourth Street, from Harrison Street to a point about 200 feet to the north for lane transition purposes. Signal timing	Responsibility: SFMTA	Check Final Traffic Engineering documents for compliance.	Post construction			

#### PROJECT NAME AND CASE NO. CENTRAL SUBWAY PROJECT 96.28IE

		Mitigation Measures (MM) or	Monitoring and Reporting Program		
Impact No.	Impact Summary	Improvement Measures (IM)	Implementation and Reporting	Monitoring and Reporting Actions	Implementation Schedule
		changes would also help improve the operating conditions by allocating the appropriate amount of green time to all approaches. These improvements are projected to return intersection operations to LOS B.			
TRF-2	The portal at Fourth Street under I-80 may restrict large truck movements onto Stillman Street.	MM TRF-2a: SFMTA will explore with the TJPA, Caltrans, and Golden Gate Transit options, such as providing alternate truck routes, that will permit truck access to Stillman Street to reduce the impacts to a less-than-significant level	Responsibility: SFMTA with TJPA, Caltrans, and Golden Gate Transit.	Check Final Traffic Engineering documents for compliance.	Final Traffic Engineering documents.
OPERATIO:	N - FREIGHT AND LOADIN	NG (FRT)			
FRT-1	Provision of the light rail station platform on Fourth Street at Brannan Street, the surface alignment along Fourth Streets, and the location of the subway portal would displace some loading zones between King and Harrison Streets.	IM FRT-1a: Areas for new, permanent, on-street loading zones may be identified along Fourth Street (between King and Bryant Streets) and/or appropriate side streets. Some of the new loading zones may need to displace existing parking spaces.	Responsibility: SFMTA	Check Final Traffic Engineering documents for compliance.	Final Traffic Engineering documents
FRT-2	The portal at Fourth Street under I-80 may restrict large truck movements onto Stillman Street.	IM FRT-2a: SFMTA will coordinate with the TJPA and Golden Gate Transit to identify options, such as providing alternate truck routes that will permit truck access to Stillman Street.	Responsibility: SFMTA with TJPA, Caltrans, and Golden Gate Transit.	Check Final Engineering documents for compliance.	Final Traffic Engineering documents

### PROJECT NAME AND CASE NO. CENTRAL SUBWAY PROJECT 96.28IE

		Mitigation Measures (MM) or	N	Monitoring and Reporting Pro	gram
Impact No.	Impact Summary	Improvement Measures (IM)	Implementation and Reporting	Monitoring and Reporting Actions	Implementation Schedule
OPERATIO	N – PEDESTRIANS (PED)				
PED-1	Sidewalk widths on Geary Street would be reduced adjacent to the Union Square Station.	IM PED-1a: During final design, consideration will be given to ensure that stairways and escalators would not compete with sidewalk space for pedestrians.	Responsibility: SFMTA	Check Final Engineering documents for compliance.	Design has been changed to avoid reduction in sidewalk widths.
		IM PED-1b: Elevator shafts should be located so as not to block the line of sight of motorists exiting the garage to maximize pedestrian safety.	so as not to block the line of motorists exiting the garage to ize pedestrian safety.  D-1c: During final design, rs, escalators, and stairways be kept as close as possible to mary circulation path to facilitate		
		IM PED-1c: During final design, elevators, escalators, and stairways should be kept as close as possible to the primary circulation path to facilitate disabled access.			In-process design reviews.
OPERATIO	N – BICYCLES (BIC)				
BIC-1	Diversion of traffic from Fourth Street, resulting from increased congestion associated with the project implementation could permanently impact the proposed bicycle lanes on Second and Fifth Streets.	IM BIC-1a: Implementation of the Second and Fifth Street bicycle projects are recommended to facilitate bicycle travel in the South of Market area.	Responsibility: SFMTA	Monitor progress on these independent projects.	The Citywide Bicycle Plan is currently under environmental review. Implementation schedule will be monitored.
OPERATIO	OPERATION - EMERGENCY VEHICLE ACCESS (EMER)				
EMER-1	The introduction of a double-track median in the	IM EMER-1a: SFDPT will be upgrading traffic signals with	Responsibility: SFMTA	Traffic signal pre-emptions	Traffic signal pre-emptions

#### PROJECT NAME AND CASE NO. <u>CENTRAL SUBWAY PROJECT</u> 96.28IE

Tr. 4 N.T.	T4 C	Mitigation Measures (MM) or	N	Monitoring and Reporting Program	gram
Impact No.	Impact Summary	Improvement Measures (IM)	Implementation and Reporting	Monitoring and Reporting Actions	Implementation Schedule
	middle of Fourth Street would require emergency vehicles from Fire Station #8 (36 Bluxome Street) to cross the entire trackway to reach the intersection of Fourth and Brannan Streets.	emergency vehicle preemption equipment in order to minimize the emergency response time and to improve the signal operation at several intersections near fire stations along the Corridor.		have been implemented.	have been implemented.
OPERATIO	N - SOCIOECONOMIC (PO	PULATION AND HOUSING) (PH)			
PH-1	Acquisition of one parcel for the Chinatown Station at 933-949 Stockton would displace of 8 small businesses and 17 low income residential units.	MM PH-1a: Redevelopment of the Chinatown Station site will incorporate affordable housing and ground floor retail where possible.  MM PH-1b: State and federal relocation regulations will be implemented.	Responsibility: SFMTA	Redevelopment plans for the station areas are in the early stages of discussion by SFMTA Real Estate.	Pre-Construction coordination and construction or post construction implementation.
OPERATIO	N - COMMUNITY FACILIT	TES (CF)			
CF-1	The placement of station entries and elevators in Union Square Plaza would permanently remove 1,690 square feet of open space for transportation purposes in Union Square Park.	IM CF-1a: During final design, minimize the footprint of station entrances to the subway in Union Square plaza would be designed and located in such a manner as to minimize the station entrance footprint and minimize disruption to park users.  IM CF-1b: Design subway entrances so they are visually integrated with the existing park design.	Responsibility: SFMTA	Check Final Engineering documents for compliance.  Coordinate with Recreation and Parks Department Planners to review plans and monitor progress.	Post construction

#### PROJECT NAME AND CASE NO. CENTRAL SUBWAY PROJECT 96.28IE

_		Mitigation Measures (MM) or	Monitoring and Reporting Program		
Impact No.	Impact Summary	Improvement Measures (IM)	Implementation and Reporting	Monitoring and Reporting Actions	Implementation Schedule
OPERATION (HARC)	N - HISTORIC ARCHITEC	FURAL RESOURCE IMPACTS			
HARC-1	Demolition of the historic building at 933-949 Stockton Street, which is a contributor to a NRHP-eligible district, would create a visual break in the cohesive grouping of contextually-related buildings within the block.	MM HARC-1a: Partial preservation of 933-949 Stockton Street or incorporation of elements of the building into the design of the new station building; salvage significant architectural features from the building for conservation into a historical display or exhibit in the new Chinatown station or in museums; and/or develop a permanent interpretive display for public use on the T-Third line cars or station walls. Conform to MOA between SHPO, FTA, and SFMTA.  MM HARC-1b: The final design of the Chinatown Station will be reviewed by the Environmental Review Officer, the City Preservation Coordinator, and a historic architect hired by MTA for compliance with the Secretary of Interior's standards based on their compatibility with the character-defining features of the district.  MM HARC-1c: Prior to demolition of the 933-949 Stockton Street building a Historic American Buildings Survey/Historic American engineering Record documentation will be	Responsibility: SFMTA	Check Final Engineering documents for compliance.	In-process design reviews.

### PROJECT NAME AND CASE NO. <u>CENTRAL SUBWAY PROJECT</u> 96.28IE

Impact No.	<b>T</b> 4.5	Mitigation Measures (MM) or	N	Monitoring and Reporting Program		
	Impact Summary	Improvement Measures (IM)	Implementation and Reporting	Monitoring and Reporting Actions	Implementation Schedule	
		completed.				
HARC-2	Station entrances located in Union Square would permanently alter the recently redesigned plaza and parking garage.	IM HARC-2a: Less-than-significant visual impacts at Union Square Station will be minimized through the use of design and architectural materials that would be compatible with the surrounding structures and landscape. The final design for the station will be subject to review by the Recreation and Parks Department.	Responsibility: SFMTA	Check Final Engineering documents for compliance.  Coordinate with Recreation and Parks Department	In-process design reviews	
OPERATIO	N - VISUAL AND AESTHET	TIC RESOURCES (VAES)				
VAES-1	Station entrances for the Union Square Station would be visible in the plaza from Stockton and Geary Streets.	MM VAES-1a: Station architectural treatment for the exterior façade in the visually sensitive Union Square Park would be developed in consultation with the Planning, Recreation and Parks Departments, and the Union Square business associations.	Responsibility: SFMTA	Check Final Engineering documents for compliance.  Coordinate with city agencies and community/ business groups during design development.	In-process design reviews.	
VAES-1	The demolition of an existing building to accommodate the Chinatown Station and the construction of a new station entrance and transit-oriented development in the future would visually change the street façade along	Exterior treatment of the Chinatown Station and vent shaft would be developed in consultation with the Planning Department, Architectural historians, the City Historic Preservation Coordinator, and the Chinatown community during preliminary and final design.	Responsibility: SFMTA	Check Final Engineering documents for compliance.  Coordinate with city agencies and community/ business groups during design development.	In-process design reviews.	

#### PROJECT NAME AND CASE NO. <u>CENTRAL SUBWAY PROJECT</u> 96.28IE

	7	Mitigation Measures (MM) or		Monitoring and Reporting Pro	gram
Impact No.	Impact Summary	Improvement Measures (IM)	Implementation and Reporting	Monitoring and Reporting Actions	Implementation Schedule
	Stockton Street.				
OPERATIO	N - NOISE AND VIBRATIO	N (NV)			
NV-1	The FTA vibration criteria of 72 VdB would be exceeded at one residential building at 570 Fourth Street at Freelon Alley.	MM NV-1a: Vibration propagation testing will be conducted at this location during final engineering to determine the predicted impacts and finalize the mitigation measures. MTA will implement high resilience (soft) direct fixation fasteners at this location for embedded track. Implementation of this measure would reduce the vibration impacts to a less-thansignificant level.	Responsibility: SFMTA	Testing pre-construction.	In-process design reviews.
NV-2	Noise impacts could occur from operation of Emergency Vent Shafts and Traction Power Sub- stations (TPSS).	IM NV-2a: Noise control improvement measures used to meet the San Francisco Noise Ordinance will be determined during final design, but could include enclosing TPSS in masonry structures with sound-rated doors or gates and providing sound attenuation on all emergency ventilation openings of any ancillary facility buildings.	Responsibility: SFMTA	Design has already been modified to place TPSS substations underground to provide sound attenuation.  Check Final Engineering documents for compliance related to Emergency Vent Shafts.	Design has already been modified to place TPSS substations underground to provide sound attenuation.  In-process design reviews.
CONSTRUC	TION - TRANSIT (CNTST)				
CNTST-1	Temporary reduction in traffic lanes on Fourth and Stockton Streets during construction would disrupt transit operations. The	IM CNTST-1a: SFDPT would develop and implement detour routes for non- transit traffic to minimize disruption to transit routes.	Responsibility: SFMTA	Check Final Engineering documents for compliance.  Monitor construction.	In-process design reviews.  Construction.

### PROJECT NAME AND CASE NO. CENTRAL SUBWAY PROJECT 96.28IE

<b>T</b>	T	Mitigation Measures (MM) or		Monitoring and Reporting Pro	gram
Impact No.	Impact Summary	Improvement Measures (IM)	Implementation and Reporting	Monitoring and Reporting Actions	Implementation Schedule
	rerouting of the 30- Stockton and 45- Union/Stockton may be required.	IM CNTST-1b: Overhead wires for the 30-Stockton and the 45-Union/Stockton lines will be temporarily relocated or reconstructed to alternative routes where feasible or motor coaches would be temporarily substituted on alternative routes.			
CNTST-2	Excavation of the construction shaft under the I-80 freeway between Bryant and Harrison Streets would also impact Golden Gate Transit bus operations.	IM CNTST-2a: SFMTA would coordinate with Transbay Joint Powers Authority (TJPA) and Golden Gate Bridge, Highway, and Transit District (GGBHTD) to minimize construction impacts on Golden Gate Transit. SFMTA would stage excavation shaft construction and utility relocation to maintain access to the bus storage facility by Golden Gate buses and work with GGBHTD to develop bus detour routing plans for continued access. Access to the construction shaft would be scheduled to avoid conflict with the active bus periods.	Responsibility: SFMTA	Check Final Engineering documents for compliance.  Monitor construction.	In-process design reviews.  Construction.
CNTST-3	Temporary disruption of BART service could occur during construction. The BART entry at One Stockton Street would need to be closed temporarily during construction.	IM CNTST-3a: SFMTA and BART will prepare and enter into a Station Improvement Coordination Plan to include construction management procedures and processes to address any and all construction and operational impacts resulting from the tunnel boring. SFMTA will also	Responsibility: SFMTA	SFMTA monitoring and report to BART	Construction

#### PROJECT NAME AND CASE NO. CENTRAL SUBWAY PROJECT 96.28IE

Impact No.		Mitigation Measures (MM) or		Monitoring and Reporting Program	
	Impact Summary	Improvement Measures (IM)	Implementation and Reporting	Monitoring and Reporting Actions	Implementation Schedule
		coordinate with BART to develop bus bridges, if needed, public outreach, and other programs to minimize impacts to transit riders during construction.			
CONSTRUC	TION – TRAFFIC (CNTRF)				
CNTRF-1	Temporary reduction in traffic lanes on Fourth and Stockton Streets and the subway crossing of Market Street would disrupt traffic.	IM CNTRF-1a: SFMTA has identified potential traffic detours. Prior to final design, the SFMTA would select the most appropriate detour routes and develop temporary transportation system management measures along these routes, e.g., additions of turn lanes at key intersections, conversion of parking lanes into peak period travel lanes, etc. Detour routes would be advertised prior to construction in the appropriate media. When detours are initially implemented, traffic control police would monitor critical locations along the detours to promote uncongested traffic flow. All traffic detour measures would be implemented in coordination with other concurrent construction projects.	Responsibility: SFMTA	Check Final Engineering documents for compliance.  Monitor construction.	In-process design reviews.  Construction.
CONSTRUC	CONSTRUCTION - FREIGHT AND LOADING (CNFRT)				
CNFRT-1	During construction, temporary disruption to truck traffic flow and removal of on-street	IM CNFRT-1a: To alleviate some of the congestion that would result adjacent to construction of the light rail line, the SFDPT has identified potential	Responsibility: SFMTA	Check Final Engineering documents for compliance.  Monitor construction.	In-process design reviews.  Construction.

#### PROJECT NAME AND CASE NO. CENTRAL SUBWAY PROJECT 96.28IE

		Mitigation Measures (MM) or	N	Monitoring and Reporting Pro	gram
Impact No.	Impact Summary	Improvement Measures (IM)	Implementation and Reporting	Monitoring and Reporting Actions	Implementation Schedule
	loading zones adjacent to construction work areas would occur along the Corridor on Fourth and Stockton Streets.	traffic detours.  MM CNFRT-1b: A portion of the curb parking lanes remaining open in the construction area, or just upstream or downstream of the construction area, may be converted to short-term loading zones to enable truck loading and unloading and delivery of goods to nearby businesses.			
		MM CNFRT-1c: Temporary truck loading zones on the side streets may need to be established for the duration of the Project construction to offset any impacts along the streets that are directly affected by construction.			
CNFRT-2	Cumulative construction impacts could occur on the block bounded by Perry, Third, Stillman, and Fourth Streets due to sequential construction of the I-80 retrofit, Golden Gate Transit bus storage facility, and the Central Subway projects.	MM CNFRT-2a: SFDPT will work with the property and business owners on Perry and Stillman Streets to develop temporary detour routes for traffic to maintain property access during construction and reduce the impacts to a less-than-significant level.	Responsibility: SFMTA	Check Final Engineering documents for compliance.  Monitor traffic during construction.	In-process design reviews.  Construction.
CONSTRUC	TION - PARKING (CNPRE				
CNPRK-1	All on-street parking would be temporarily prohibited in construction	IM CNPRK-1a: During construction signs denoting alternative parking areas (e.g., public parking garages) could be	Responsibility: SFMTA	Check Final Engineering documents for compliance.	In-process design reviews.

#### PROJECT NAME AND CASE NO. CENTRAL SUBWAY PROJECT 96.28IE

		Mitigation Measures (MM) or	M	Ionitoring and Reporting Pro	gram
Impact No.	Impact Summary	Improvement Measures (IM)	Implementation and Reporting	Monitoring and Reporting Actions	Implementation Schedule
	zones.	placed upstream of and through the construction zones.		Monitor construction.	Construction.
		IM CNPRK-1b: To improve the accessibility to businesses in the Corridor, it is recommended that retained and added (where applicable) parking spaces be designated for short-term parking and loading, especially in commercial districts.			
CONSTRUC	TION - PEDESTRIANS (C	NPED)			
CNPED-1	There will be temporary sidewalk closures during excavation of each of the subway stations and the west sidewalk of Stockton Street would be closed during construction of the Chinatown Station.	IM CNPED-1a: During excavation of the subway stations, access to all abutting businesses would be maintained either through the existing or a reduced sidewalk area or via temporary access ways, e.g., ramps, planking, etc. Signs would be installed indicated that the businesses are "open during construction." All temporary access ways would be in compliance with the ADA. Temporary pedestrian walkways, as required by the City, would be covered to help protect pedestrians from noise, dust, and visual annoyances during construction.	Responsibility: SFMTA	Check Final Engineering documents for compliance.  Monitor construction.	In-process design reviews.  Construction.
CONSTRUC	TION - BICYCLES (CNBI				
CNBIC-1	During construction, congestion on Fourth Street resulting from the	IM CNBIC-1a: Retain a wide curb or outside travel lane to facilitate bicycle travel. Where this is not possible,	Responsibility: SFMTA	Check Final Engineering documents for compliance.	In-process design reviews.

#### PROJECT NAME AND CASE NO. CENTRAL SUBWAY PROJECT 96.28IE

Y	<b>T</b> 4 G	Mitigation Measures (MM) or	M	Ionitoring and Reporting Pro	gram
Impact No.	Impact Summary	Improvement Measures (IM)	Implementation and Reporting	Monitoring and Reporting Actions	Implementation Schedule
	temporary lane reduction could divert traffic to Second and Fifth Streets, thereby impacting bicycle travel on Bicycle Routes #11 and #19, respectively. Temporary diversion of traffic from Geary and Stockton Streets could impact bicycle travel, especially on Route #17.	signage could be erected indicating temporary alternative routes, e.g. Second and Fifth Streets for bicyclists.  IM CNBIC-1b: Implementation of the new bicycle routes on Second and Fifth Streets would facilitate bicycle travel on these streets.		Monitor bicycle use on 2 <sup>nd</sup> and 5 <sup>th</sup> Streets construction.	Construction.
CONSTRUC	TION - EMERGENCY VEH	IICLE ACCESS (CNENE)			
CNEMER-	Emergency response times from Fire Station #8 (36 Bluxome Street) would be impacted by construction along Fourth Street for approximately 18 to 24 months and from Fire Station #2 (1340 Powell Street) by temporary lanes closures on the west side of Stockton Street between Washington and Jackson Streets for the construction of the Chinatown Station.	IM CNEMER-1a: DPT will develop and implement alternative detour routes for all general traffic to minimize the construction disruption to traffic flows.  IM CNEMER-1b: Contractor will be required to develop a site specific emergency access response plan as part of compliance with bid specifications.	Responsibility: SFMTA	Check Final Engineering documents for compliance.  Monitor emergency access during construction.	In-process design reviews.  Construction.
CONSTRUC	TION - LAND USE (CNLNI				
CNLND-1	There will be temporary construction impacts	IM CNLND-1a: Public information programs, including signage, as well as	Responsibility: SFMTA	Check Final Engineering documents for compliance.	In-process design reviews.

#### PROJECT NAME AND CASE NO. CENTRAL SUBWAY PROJECT 96.28IE

		Mitigation Measures (MM) or	Monitoring and Reporting Program		
Impact No.	Impact Summary	Improvement Measures (IM)	Implementation and Reporting	Monitoring and Reporting Actions	Implementation Schedule
	associated with parking and access to land uses in the Study Area.	steps to ensure uninterrupted access to all uses along the Corridor, shall be used to minimize the construction impacts on neighboring land uses.		Monitor parking in study area during construction.	Construction.
CONSTRUC	TION - COMMUNITY FAC	ILITIES (CNCF)	Tally and the state of the stat		
CNCF-1	Construction could temporarily disrupt access to community facilities and parks along the Corridor (Union Square).	IM CF-1a: Pedestrian access would be maintained to all community facilities, parks, and recreation areas during construction.  IM CF-1b: Traffic detours will be put in place to minimize disruption to traffic and public transit along the Corridor.	Responsibility: SFMTA	Check Final Engineering documents for compliance.  Monitor construction.	In-process design reviews.  Construction.
CNCF-2	Lane closures during construction could affect emergency vehicle access time, particularly for Fire Station #8 (36 Bluxome Street) which is located on Bluxome.	IM CF-2a: Alternative vehicular and pedestrian circulation patterns that permit continued access to community and public facilities in these locations during construction would be developed and clearly identified during final design, in consultation with Department of Parking and Traffic (DPT) staff.	Responsibility: SFMTA	Check Final Engineering documents for compliance.  Monitor construction.	In-process design reviews.  Construction.
CNCF-3	Construction of the entrance to the Union Square/Market Street Station and construction adjacent to Yerba Buena Gardens would result in	IM CF-3a: City noise regulations will be included in the bid specifications to ensure that construction is in compliance.	Responsibility: SFMTA	Check Final Engineering documents for compliance.  Monitor noise levels during construction.	In-process design reviews.  Construction.

#### PROJECT NAME AND CASE NO. CENTRAL SUBWAY PROJECT 96.28IE

		act Summary  Mitigation Measures (MM) or Improvement Measures (IM)	Monitoring and Reporting Program		
Impact No.	Impact Summary		Implementation and Reporting	Monitoring and Reporting Actions	Implementation Schedule
	temporary noise and dust impacts for park users.				,,,,,,,,,,,,,,,,,,,,,,,,,,,,,,,,,,,,,,,
CNCF-4	Emergency access and circulation could be temporarily disrupted on streets leading to construction sites.	IM CNCF-4a: Use a traffic control officer, at construction sites to facilitate traffic flows if circulation is disrupted.	Responsibility: SFMTA	Monitor construction.	Construction.
1	TION - PREHISTORIC AN LOGICAL RESOURCES (C				
CNPRE-1	Excavation for the project will potentially affect Historical Archaeological Resources, including: 6 locations identified for the possible presence of sensitive prehistoric archaeological resources, one known archaeological resource, and 13 locations where historical archaeological resources might be uncovered.	MM CNPRE-1a: Consistent with the SHPO MOA with the City, FTA, and SFMTA shall work with a qualified archaeologist to ensure that all state and federal regulations regarding cultural resources and Native American concerns are enforced.  MM CNPRE-1b: Limited subsurface testing in identified archaeologically sensitive areas shall be conducted once an alignment has been selected.  MM CNPRE-1c: During construction, archaeological monitoring shall be conducted in those sections of the alignment identified in the completed HCASR and through pre-construction testing as moderately to highly sensitive for prehistoric and historic-era archaeological deposits.	Responsibility: SFMTA	Check Final Engineering documents for compliance.  Monitor construction.	In-process design reviews.  Construction.
		MM CNPRE-1d: Upon completion of archaeological field investigations, a			

#### PROJECT NAME AND CASE NO. CENTRAL SUBWAY PROJECT 96.28IE

T	I 2.4 C	Mitigation Measures (MM) or	Monitoring and Reporting Program		
Impact No. Impact Su	Impact Summary	Improvement Measures (IM)	Implementation and Reporting	Monitoring and Reporting Actions	Implementation Schedule
		comprehensive technical report shall be prepared for approval by the San Francisco Environmental Review Officer that describes the archaeological findings and interpretations in accordance with state and federal guidelines.  MM CNPRE-1e: If unanticipated cultural deposits are found during subsurface construction, soil disturbing activities in the vicinity of the find shall be halted until a qualified archaeologist can assess the discovery and make recommendations for evaluation and appropriate treatment to the ERO for approval in keeping with adopted regulations and policies.			
CONSTRUC (CNHARC)	TION - HISTORICAL ARC	HITECTURAL RESOURCES			
CNHARC-1	One historic architectural resource located at 933-949 Stockton Street will be demolished and replaced by the proposed Chinatown Station during construction of the project.	MM CNHARC-1a: Partial preservation of 933-949 Stockton Street or incorporation of elements of the building into the design of the new station building; salvage significant architectural features from the building for conservation into a historical display or exhibit in the new Chinatown station or in museums; and/or develop a permanent interpretive display for public use on the T-Third line cars or station walls.	Responsibility: SFMTA  The level of documentation in the HABS/HAER will be prescribed in consultation with the City Historic Preservation Coordinator, FTA, and SHPO.	Check Final Engineering documents for compliance.  Monitor construction.	In-process design reviews.  Construction.

#### PROJECT NAME AND CASE NO. CENTRAL SUBWAY PROJECT 96.28IE

		Mitigation Measures (MM) or		Monitoring and Reporting Pro	gram
Impact No.	Impact Summary	Improvement Measures (IM)	Implementation and Reporting	Monitoring and Reporting Actions	Implementation Schedule
		MM CN-HARC-1b: If the 933-949 Stockton Street building is demolished, perform a Historic American Buildings Survey/Historic American engineering Record documentation.			
CNHARC-2	There are 25 historic architectural resources along the alignment that could be impacted by construction-related ground borne vibration and visual disturbance.	<ul> <li>MM CNHARC-2a: Pre-drilling for pile installation in areas that would employ secant piles with ground-supporting walls in the cut-and-cover areas would reduce the potential effects of vibration.</li> <li>MM CNHARC-2b: Vibration monitoring of historic structures adjacent to tunnels and portals will be specified in the construction documents to ensure that historic properties do not sustain damage during construction. Vibration impacts would be mitigated to a less-than-significant level. If a mitigation monitoring plan provides the following:</li> <li>The contractor will be responsible for the protection of vibrationsensitive historic building structures that are within 200 feet of any construction activity.</li> <li>The maximum peak particle vibration (PPV) velocity level, in any direction, at any of these historic structures should not exceed 0.12 inches/second for any length of</li> </ul>	Responsibility: SFMTA	Design team has selected a drilled pile system that minimizes vibration and the need for pre-drilling.  Check Final Engineering documents for compliance.  Monitor vibration during construction.	Design team has selected a drilled pile system that minimizes vibration and the need for pre-drilling.  In-process design reviews.  Construction.

#### PROJECT NAME AND CASE NO. <u>CENTRAL SUBWAY PROJECT</u> 96.28IE

Impact No.	T	Mitigation Measures (MM) or	Monitoring and Reporting Program		
	Impact Summary	Improvement Measures (IM)	Implementation and Reporting	Monitoring and Reporting Actions	Implementation Schedule
		<ul> <li>time.</li> <li>The Contractor will be required to perform periodic vibration monitoring at the closest structure to ground disturbing construction activities, such as tunneling and station excavation, using approved seismographs.</li> <li>If at any time the construction activity exceeds this level, that activity will immediately be halted until such time as an alternative construction method can be identified that would result in lower vibration levels.</li> </ul>			
CONSTRUC	The presence of construction equipment at the Moscone, Union Square, and Chinatown Station locations and the North Beach tunnel excavation shaft would temporarily obstruct public views of these scenic landscapes and would temporarily change the streetscape along the Corridor.	IM CNVAES-1a: Construction staging areas and excavation sites in these areas may be screened from view during construction to minimize potential visual impacts.  IM CN-VAES-1b: In visually sensitive landscapes, like Union Square and Chinatown, temporary screening or physical barriers around the station construction sites and shaded night lights may be used to reduce the visual effects of construction equipment and to reduce glare.	Responsibility: SFMTA	Check Final Engineering documents for compliance.  Monitor construction.	In-process design reviews.  Construction.

#### PROJECT NAME AND CASE NO. CENTRAL SUBWAY PROJECT 96.28IE

	T4 C	Mitigation Measures (MM) or Improvement Measures (IM)	Monitoring and Reporting Program			
Impact No.	Impact Summary		Implementation and Reporting	Monitoring and Reporting Actions	Implementation Schedule	
CONSTRUC	TION – UTILITES (CNUTL					
CNUTL-1	Construction of the subway and stations would require major utility relocation work, which could affect private parcel connections to main utility lines and result in short-term utility service disruption as relocated utility lines are reconnected to the utility system.  Utility relocation would require street and sidewalk excavations that would impact traffic and pedestrian flows adjacent to the relocation areas.  Permanent vacation of subsurface sidewalk basements may be required.	IM CNUT-1a: Utility relocation coordination would take place during detailed design in consultation with the utility agencies and the design team and would be phased to ensure that pedestrian and vehicular traffic flows are maintained.	Responsibility: SFMTA	Check Final Engineering documents for compliance.  Monitor construction.	In-process design reviews.  Construction.	
CONSTRUC	CTION - GEOLOGY AND S	EISMICITY (CNSET)				
CNSET-1	Construction period settlement could cause damage to existing building foundations, subsurface utilities, and surface improvements.	MM CNSET-1a: Provisions such as concrete diaphragm walls to support the excavation and instrumentation to monitor settlement and deformation would be used to ensure that structures adjacent to tunnel alignments are not affected by excavations.	Responsibility: SFMTA	Check Final Engineering documents for compliance.  Monitor construction.	In-process design reviews.  Construction.	

#### PROJECT NAME AND CASE NO. CENTRAL SUBWAY PROJECT 96.28IE

*	T	Mitigation Measures (MM) or	Monitoring and Reporting Program		
Impact No.	Impact Summary	Improvement Measures (IM)	Implementation and Reporting	Monitoring and Reporting Actions	Implementation Schedule
		MM CNSET-1b: Tunnel construction methods that minimize ground movement, such as pressure-faced TBMs, Sequential Excavation Method, and ground improvement techniques such as compensation grouting, jet grouting or underpinning will be used.  MM CNSET-1c: Rigorous geomechanical instrumentation would be used to monitor underground excavation and grouting or underpinning will be employed to avoid displacement of structures.			
CNSET-2	Construction of the deep subway crossing under the BART tunnel could result in the potential displacement of the BART structures.	MM CNSET-2a: Automated ground movement monitoring will be used to detect distortion on the BART/Muni Metro tunnels and grout pipes will be placed prior to tunnel excavation to allow immediate injection of compensation grouting to replace ground losses if deformation exceeds established thresholds.	Responsibility: SFMTA	Check Final Engineering documents for compliance.  Monitor construction.	In-process design reviews.  Construction.
CONSTRUC	TION – HYDROLOGY AN	D WATER QUALITY (CNHWQ)		w a liverity site.	
CNHWQ-1	Construction activities at the Union Square Station could increase or otherwise disrupt flow of ground water to the Powell Street Station.	MM CNHWWQ-1a: Watertight shoring and fully waterproof station structures will be designed and constructed to avoid compounding ground water inflows to the Powell Street Station.	Responsibility: SFMTA	Check Final Engineering documents for compliance.  Monitor construction.	In-process design reviews.  Construction.

#### PROJECT NAME AND CASE NO. CENTRAL SUBWAY PROJECT 96.28IE

_		Mitigation Measures (MM) or	Monitoring and Reporting Program		
Impact No.	Impact Summary	Improvement Measures (IM)	Implementation and Reporting	Monitoring and Reporting Actions	Implementation Schedule
CONSTRUC	TION - BIOLOGICAL AND	WETLAND RESOURCES (CNBIO)			
CNBIO-1	Construction could result in the removal of existing street trees along the surface segment of Fourth Street, at station entries on Fourth and Stockton Streets, and at the One Stockton entrance to Chinatown.	IM CNBIO-1a: Any street trees removed or damaged as part of construction would be replaced along the street at a 1:1 ratio.	Responsibility: SFMTA	Check Final Engineering documents for compliance.  Monitor construction.	In-process design reviews.  Construction.
CNBIO-2	During construction of the North Beach Tunnel Variant for removal of the tunnel boring machine at Columbus Avenue and Union Street, adjacent to Washington Square Park, exposure of roots of mature trees could occur.	IM CNBIO-2a: A certified arborist would be present as needed during excavation of the Columbus Avenue TBM retrieval shaft to monitor protection of tree roots.	Responsibility: SFMTA	Check Final Engineering documents for compliance.  Monitor construction.	In-process design reviews.  Construction.
CONSTRUC	TION - HAZARDOUS MAT	ERIALS (CNHAZ)			
CNHAZ-1	Previous subsurface soils investigations indicate the potential for exposure of site workers and the public to potentially hazardous materials, including metals, volatile organic compounds (VOCs), and	MM CNHAZ-1a: Implementation of mitigation measures similar to those required for properties under the jurisdiction of Article 20: preparation of a Site History Report; Soil Quality Investigation, including a Soils Analysis Report and a Site Mitigation Report (SMR); description of	Responsibility: SFMTA	Check Final Engineering documents for compliance.  Monitor construction.	In-process design reviews.  Construction.

#### PROJECT NAME AND CASE NO. CENTRAL SUBWAY PROJECT 96.28IE

Y (N)	T 45	Mitigation Measures (MM) or Monitoring and Reportin			ig Program	
Impact No.	Impact Summary	Improvement Measures (IM)	Implementation and Reporting	Monitoring and Reporting Actions	Implementation Schedule	
	semi-VOCs, during site excavation or transport of excavated soil materials (13,000 cubic yards) which would be disposed of at a Class I facility. Servicing and fueling of dieselpowered construction equipment on-site could result in exposure to lubricants, diesel fuel, antifreeze, motor oils, degreasing agents, and other hazardous materials. Properties landside of the 1851 highwater mark that are not subject to Article 20 would have potential for exposure to hazardous materials.	Environmental Conditions; Health and Safety Plan (HSP); Guidelines for the Management and Disposal of Excavated Soils; and a Certification Statement that confirms that no mitigation is required or the SMR would mitigate the risks to the environment of human health and safety. This measure would ensure that the project impacts are mitigated to a less-than-significant level.				
CONSTRUC	TION - NOISE AND VIBRA	TION (CNNV)		A Company of the Comp		
CNNV-1	Historic buildings within 200 feet of a construction area may be subject to adverse vibration impacts if the maximum peak particle vibration (PPV) velocity level in any direction exceeds 0.12 inches/second for any	MM CNNV-1a: The Contractor shall be required to perform periodic vibration monitoring using approved seismographs at the historic structure closest to the construction activity. If the construction activity exceeds a 0.12 inches/second level, the construction activity shall be immediately halted until an alternative construction method that would result in lower vibration	Responsibility: SFMTA	Check Final Engineering documents for compliance.  Monitor construction.	In-process design reviews.  Construction.	

#### PROJECT NAME AND CASE NO. CENTRAL SUBWAY PROJECT 96.28IE

T		Mitigation Measures (MM) or	Monitoring and Reporting Program		
Impact No.	Impact Summary	Improvement Measures (IM)	Implementation and Reporting	Monitoring and Reporting Actions	Implementation Schedule
	length of time.	levels can be identified.  MM CNNV-1b: During construction, an acoustical consultant will be retained by the contractor to prepare a more detailed construction noise and vibration analysis to address construction staging areas, tunnel portals, cut-and-cover construction, and underground mining and excavation operations.			
CNNV-2	Noise in the range of 85 to 89 dBA at 100 feet would be generated from construction activities along surface portions of the alignment and staging areas and station or portal construction areas.  Vibration levels of 58 to 112 Lv at 25 feet would be experienced as a result of equipment used during atgrade construction activities.  Vibration impacts on buildings could result from equipment used for underground construction, particularly from tunneling.	IM CNNV-2a: The incorporation of noise control measures would minimize noise impacts during construction: noise control devices such as equipment mufflers, enclosures, and barriers; stage construction as far away from sensitive receptors as possible; maintain sound reducing devices and restrictions throughout construction period; replace noisy with quieter equipment; schedule the noisiest construction activities to avoid sensitive times of the day; the contractor will hire an acoustical consultant to oversee the implementation of the Noise Control and Monitoring Plans; prepare a Noise Control Plan; comply with the nighttime noise variance provisions; conduct periodic noise measurements to ensure compliance with the Noise	Responsibility: SFMTA	Check Final Engineering documents for compliance.  Monitor noise during construction at 100 feet from activity.	In-process design reviews.  Construction.

#### PROJECT NAME AND CASE NO. CENTRAL SUBWAY PROJECT 96.28IE

	Impact Summary	Mitigation Measures (MM) or	Monitoring and Reporting Program		
Impact No.		Improvement Measures (IM)	Implementation and Reporting	Monitoring and Reporting Actions	Implementation Schedule
		Monitoring Plan; and use equipment certified to meet specified lower noise level limits during nighttime hours.			

#### APPENDIX J

### SECTION 4(F) "DE MINIMIS" CONCURRENCE LETTERS FROM RECREATION AND PARKS DEPARTMENT

		A control of the cont
		MONTALA LA CONTRACTOR DE CONTR

July 12, 2007

Mr. Yomi Agunbiade General Manager San Francisco Recreation and Park Department McLaren Lodge 501 Stanyan Street San Francisco, CA 94117 Rev. Dr. James McCray Jr. | Chairman Tom Nolan | Vice-Chairman

Gavin Newsom | Mayor

Cameron Beach | Director
Shirley Breyer Black | Director
Wil Din | Director
Peter Mezey | Director
Leah Shahum | Director

Nathaniel P. Ford, Sr. | Executive Director/CEO

SUBJECT: Central Subway Supplemental EIR/EIS; Section 4(f) Report

Dear Mr. Agunbiade:

The Major Environmental Analysis (MEA) section of the City's Planning Department has completed the Administrative Draft of the Supplemental EIR/EIS (SEIR/SEIS) and the document is now being reviewed by Federal Transit Administration (FTA) staff before it is released to the public in late September 2007. John Funghi is the Project Manager for San Francisco Municipal Transportation Agency (SFMTA) and Marilyn Duffey is the Project Lead for our consultant team at PB/Wong. John and Marilyn have met with Daniel LaForte of your department to review the proposed project and to discuss potential impacts to Union Square and to Willie Woo Woo Wong Playground in Chinatown. Mr. LaForte is a member of the City review team for the SEIR/SEIS and has previously issued review comments on two Administrative Drafts.

Administrative Draft No. 3 has responded to previous comments from Recreation and Park Department staff by including information to clarify the potential impacts from additional shadows on Willie Woo Woo Wong playground, increased pedestrian use of the playground and Union Square caused by the proposed entrances for the Union Square/Market Street and Chinatown stations, and use of a small portion (1,517 to 1,690 sq. ft., dependent upon the final environmental alternative chosen) of Union Square for an off-sidewalk escalator and elevators. The Section 4(f) Report, required for a federally sponsored/funded transportation project, describes potential effects to the parks and possible mitigation and improvement measures to reduce impacts.

In accordance with recent guidance under SAFETEA-LU (Section 6009(a)) issued in 2005, the Section 4(f) process has been simplified for projects that are determined to have minor impacts to 4(f) properties, with concurrence from the officials with jurisdiction over the parks. A "de minimus" finding applies when the project would not adversely affect the activities, features and attributes of the parks. SFMTA is seeking concurrence from the Recreation and Park Department on the "de minimus" finding described in the Section 4(f) Report. We would be pleased to discuss this with you, and your staff, if you have any questions about this request or the Section 4(f) report. Concurrence from your department will greatly help to move this important transit project forward in a timely manner. If possible, we would like to receive your concurrence by July 20, 2007.

If you have questions, please contact my Environmental Coordinator, David Greenaway, at (415) 701-4237.

Sincerely,

Nathaniel P. Ford, Sr/

Executive Director/CEO

cc: Daniel LaForte, Planner, San Francisco Recreation and Park Dept.

James Barr, Project Manager, FTA Headquarters

Raymond Sukys, Director of Planning and Program Development, FTA Region IX

John Funghi, Central Subway Project Manager, SFMTA

Joan Kugler, Environmental Planner, City of San Francisco Planning Dept.

David Greenaway, Environmental Coordinator, SFMTA

Gary Griggs, Project Manager, PB/Wong

Rebecca Kohlstrand, Environmental Task Manager, ETS

Marilyn Duffey, Environmental Lead, PB/Wong



#### City and County of San Francisco Recreation and Park Department

McLaren Lodge in Golden Gate Park

501 Stanyan Street, San Francisco, CA 94117

TEL: 415.831.2700 FAX: 415.831.2096 WEB: http://parks.sfgov.org

DATE:

February 21, 2008

TO:

Recreation and Park Commission

THRU:

Yomi Agunbiade, General Manager Dawn Kamalanathan, Planning Director

FROM:

Daniel LaForte, Park Planner

RE:

SFMTA Central Subway Project

#### Agenda Wording:

Discussion and possible action to support the Federal Transit Administration's finding of de minimis, or minor, impacts on Union Square, Washington Square and Willy Woo Wong Playground (Section 4(f) properties) for San Francisco's Municipal Transportation Agency's Central Subway Project.

#### Background:

In 1998, the San Francisco Municipal Transportation Agency (SFMTA) completed a Final Environmental Impact Statement /Environmental Impact Report (EIS/EIR) to describe and summarize the environmental and transportation impacts for both the Initial Operating Segment and Central Subway phases of the project, along with measures to improve, avoid, minimize or mitigate impacts for both phases of the project. The SFMTA is in the process of preparing a Draft Supplemental EIS/EIR to update information in the Central Subway Project study area and to address impacts focused on changes to the Central Subway portion of the Third Street Light Rail Project that have occurred since the 1998 environmental document. These changes include a new segment along Fourth and Stockton Street between Brannan and Geary Streets, extensions of the planning year from 2015 to 2030; above ground vent shafts for the subway; a need to locate station entries off sidewalks, where possible; use of tunnel boring equipment rather than cut-and-cover construction to minimize surface disruption during construction and a potential construction tunnel extension to Columbus and Union Streets to extract the tunnel boring equipment.

The Central Subway Project is the second phase of the Third Street Light Rail Project and would provide MUNI service from the present terminus of the T-Third Line at Fourth and King Streets along either Third or Fourth Streets through South of Market with a station at Moscone Center and a station with connections to BART at Market Street/Union Square in subway through Downtown and in subway under Stockton Street to Chinatown with a station between Clay and Jackson Street. A possible tunnel extension with a portal in the middle two lanes of Columbus Street, just north of Union Street, to extract the tunneling equipment is also being considered. There are seven Recreation and Park Department parks within two blocks of the alignment alternatives: South Park, Yerba Buena Gardens, Union Square, Willy Woo Woo Wong Playground, Woh Hei Yuen Recreation Center, Portsmouth Square, and Washington Square. Only Union Square would be directly affected and other parks may have indirect impacts.

#### Proposal:

The Central Subway project is designed to address mobility and transit deficiencies in the northeastern part of San Francisco by improving connections to communities in the southeastern part for the City and improving reliability of transit services. The project is also consistent with City Policy to give priority to public transportation and other alternatives in meeting San Francisco's transportation needs.

The Draft Supplemental EIS/EIR considers three project build alternatives that include varying track alignments and station locations. The project alternatives include a downtown subterranean passenger platform under Stockton Street between Market Street and Post Streets with an entry at Union Square, and a station under Stockton Street between Clay and Jackson Streets with an above-ground joint development building and station entry adjacent to Willy Woo Woo Wong Playground. The station building would be limited to 40 feet to meet Prop K shadow limits for buildings that could cast shadows on public parks. An alternative Chinatown station would be located at Stockton and Washington Streets, with no impacts to Willie Woo Woo Wong Playground. The downtown station entry would include a direct take of between 1,517 and 1,690 square feet (1.35% to 1.51%) of Union Square Plaza for the escalator, elevators and vent shafts, and the Chinatown station would have an indirect impact to Willy Woo Woo Wong Playground during construction of the station and during operation for use of a proposed second station entry on the Hang Ah Alley side of the station, adjacent to the playground.

Under Federal Law enacted as part of the Department of Transportation Act of 1966, known as Section 4(f), an assessment must be prepared when a transportation project affects a public park or recreation area, wildlife or waterfowl refuges or significant historic sites. The SFMTA prepared a Section 4(f) assessment for this project and concluded that the impacts on the parks are considered de minimus under Section 4(f) - de minimus impacts are those that would not adversely affect the activities, features and attributes of the Section 4(f) resource. Additionally, under Section 4(f) the landholder of the Section 4(f) resource - in this case, the San Francisco Recreation and Park Department - must concur with the findings of the assessment before action on the Supplemental EIS/EIR by the approval authorities (see attached letter from Executive Director Nathaniel Ford addressed to Yomi Agunbiade, July 12, 2007).

#### **Issues:**

Staff raised concerns to the SFMTA over potential impacts to Willy Woo Woo Wong Playground and Union Square. The issues of primary concern were related to removing Union Square parking spaces, using Hang Ah Alley to access a secondary entrance to the Chinatown Station, shadow impacts to Willy Woo Wong Playground, locating vent shafts on Union Square, Union Station design, and construction impacts to parks and park users.

The SFMTA Board will select Alternative 3B as the revised Locally Preferred Alternative on February 19, 2008 (see attached Project Alternatives Maps). Alternative 3B incorporates measures to minimize or avoid potential impacts to Union Square and Washington Square. The station entry at Union Square is on the Geary Street side of the park, with the vent shafts outside of the park located in the Ellis/O'Farrell garage. In addition, Alternative 3B would have no impacts to the Hang Ah Alley, as it would be located away from the park on Stockton and Washington Streets. The environmental document has also been changed to include mitigations for the loss of parking and construction impacts, and a commitment to work with Recreation and Park Department on the conceptual and final station design (See attached Comment Letter on SEIS/SEIR, December 5, 2007, and Response to Letter AI).

Therefore, the Recreation and Park Department staff recommends supporting Federal Transit Administration finding of de minimis, or minor, impacts on Section 4(f) properties (park land) for the

project because feasible measures to minimize or avoid potential impacts to Union Square and Washington Square parks have been incorporated into the Locally Preferred Alternative 3B as mitigation measures or design modifications.

#### Cost and Source Funding:

The capital cost of the Central Subway project, including the purchase of 4 vehicles, is estimated between \$1.025 billion and \$1.314 billion. Operating and maintenance costs would be an estimated \$1.121 million per year, which would be about \$23.6-\$24.2 million less than the No Project Alternative per year. Funding would be a combination of federal New Starts funds (\$762 million), state transportation funds (\$106 million), and Local transportation funds (\$126 million).

#### Schedule:

The Administrative Draft Supplemental EIR/EIS is currently under review by the Federal Transit Administration. A public Draft EIR/EIS is scheduled for distribution in April, 2008 followed by a 45-day review period and public hearing. The Final SEIR/SEIS is scheduled to be available by June of 2008, with a federal Record of Decision in August of 2008.

Supported By: Unknown

Opposed By: Unknown

#### Recommendation:

Staff recommends that the Commission support the Federal Transit Administration's finding of de minimis, or minor, impacts on Section 4(f) properties for San Francisco's Municipal Transportation Agency's Central Subway Locally Preferred Alternative 3B.

Attachments:

Project Alternatives Maps

Comment Letter to SFMTA on SEIS/SEIR

Response to Comment Letter SFMTA Response to Letter

#### RECREATION AND PARK COMMISSION City and County of San Francisco Resolution No. 0802-011

#### CENTRAL SUBWAY PROJECT

**RESOLVED,** That this Commission does support the Federal Transit Administration's finding of de minimis, or minor, impacts on Union Square, Washington Park and Willie Woo Woo Wong Playground (Section 4(f) properties) for San Francisco's Municipal Transportation Agency's Central Subway Project Preferred Alternative 3B.

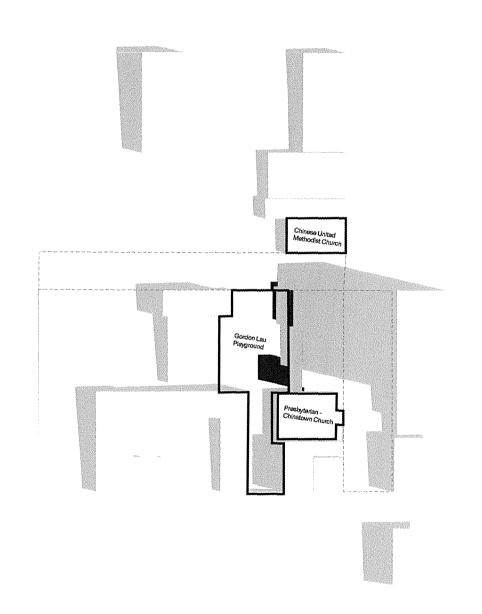
Adopted by the	following vote:
Ayes	7
Noes	0
Absent	0

I hereby certify that the foregoing resolution was adopted at the Regular Meeting of the Recreation and Park Commission held on February 21, 2008.

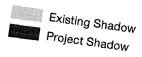
Margaret A. McArthur, Commission Liaison

## APPENDIX K SHADOW ANALYSIS, ALTERNATIVE 3B, CHINATOWN STATION

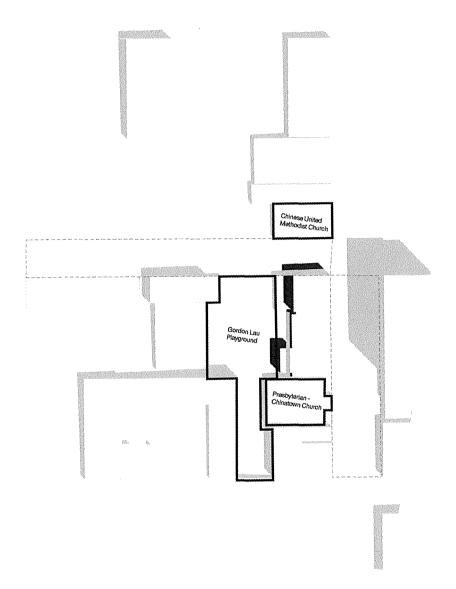
# June 21st



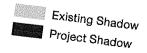
10:00 AM



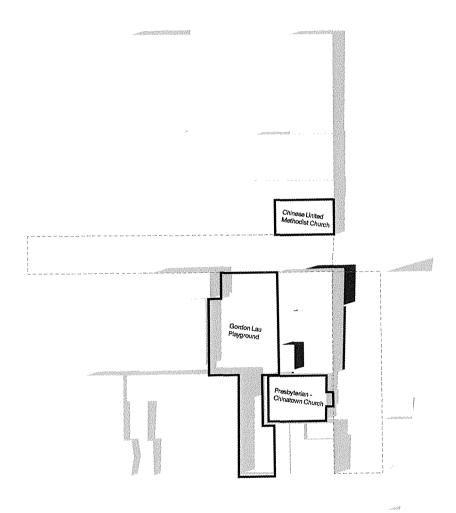
## June 21st



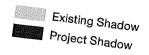
12:00 PM



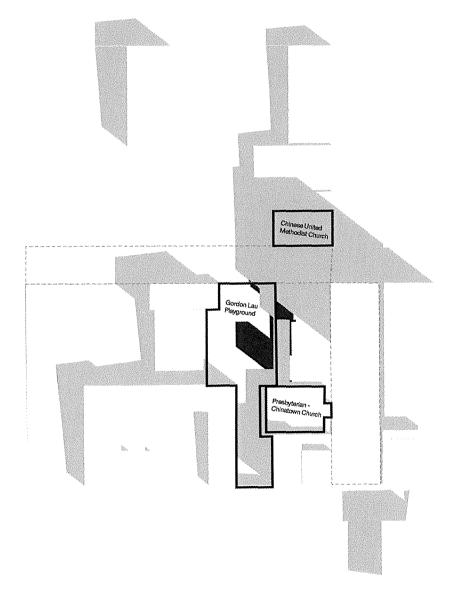
## June 21st



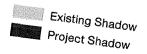
15:00 PM



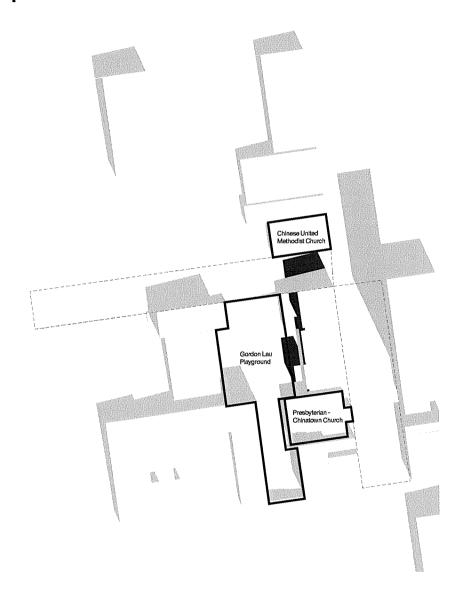
# September 21st



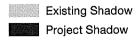
10:00 AM



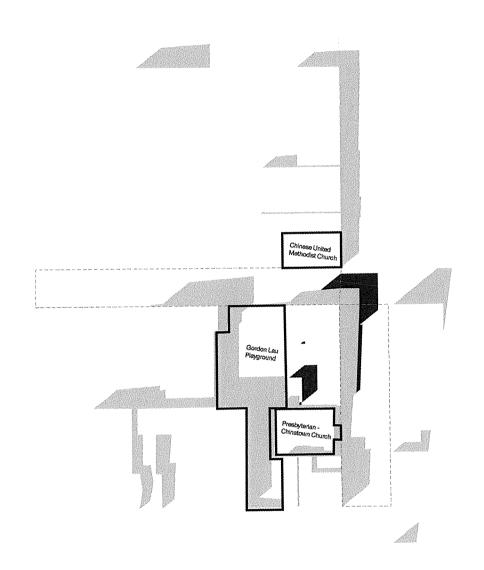
## September 21st



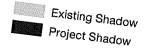
12:00 PM



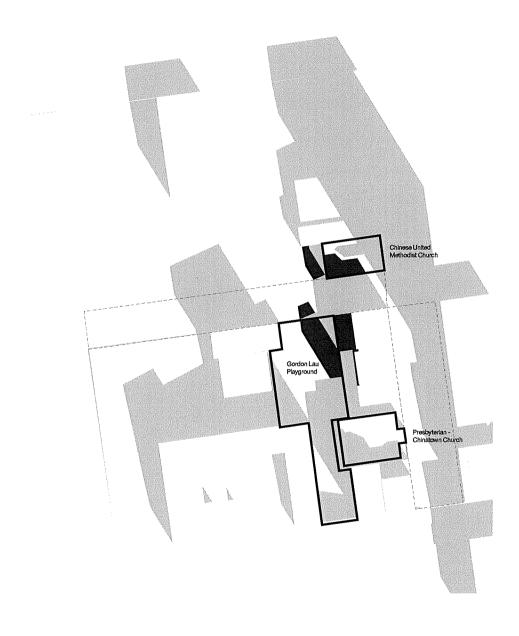
# September 21st



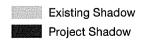
15:00 PM



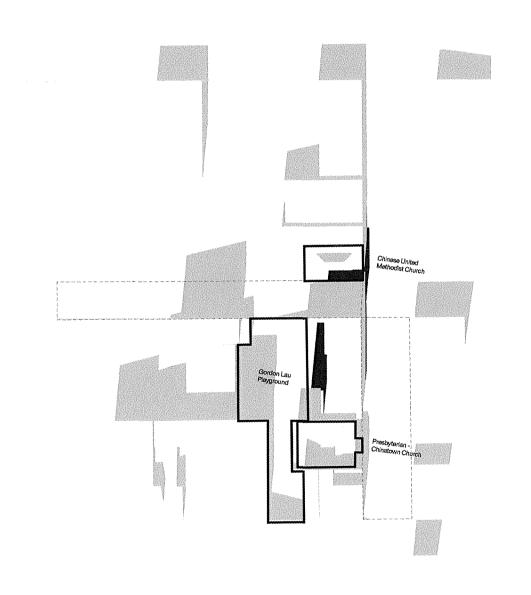
### December 21st



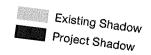
10:00 AM



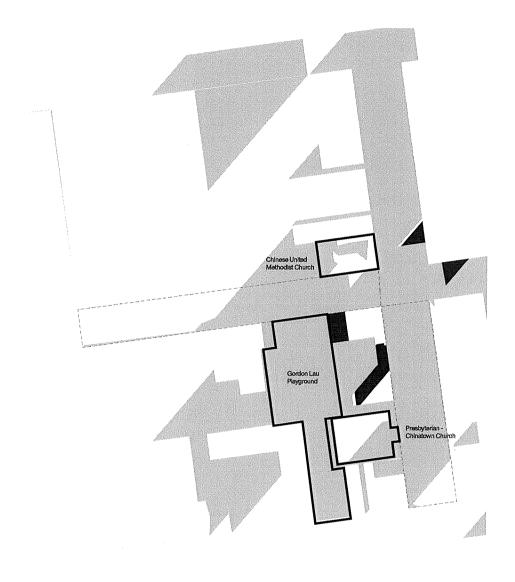
# December 21st



12:00 PM

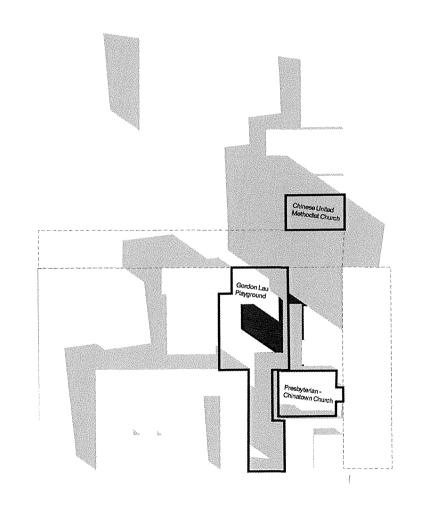


### December 21st

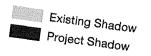


15:00 PM Existing Shadow Project Shadow

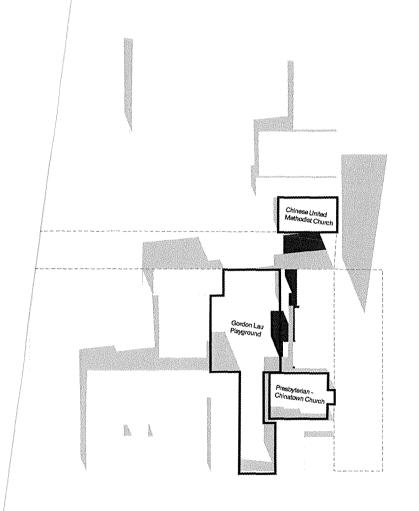
# March 21st



10:00 AM



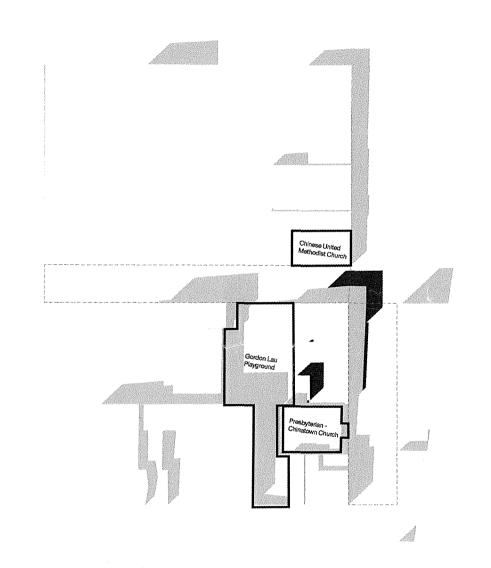
# Marcist



12.3M



# March 21st



15:00 PM

