OWNER'S STATEMENT:

WE HEREBY STATE THAT WE ARE THE ONLY OWNERS OF AND HOLDERS OF RECORD TITLE INTEREST IN THE REAL PROPERTY SUBDIVIDED AND SHOWN UPON THIS MAP, AND DO HEREBY CONSENT TO THE PREPARATION AND RECORDATION OF SAID MAP.

WE HEREBY IRREVOCABLY OFFER FOR DEDICATION IN FEE FOR STREET, SIDEWALK AND RIGHT-OF-WAY PURPOSES THAT CERTAIN REAL PROPERTY SHOWN HEREIN AS LOT A AND WE IRREVOCABLY OFFER ANY IMPROVEMENTS THEREIN AND THEREON TO BE CONSTRUCTED BY THE SUBDIVIDER IN ACCORDANCE WITH THE APPROVED IMPROVEMENT PLANS. SAID FEE SHALL BE CONVEYED BY SEPARATE INSTRUMENT.

WE HEREBY IRREVOCABLY OFFER FOR DEDICATION A NONEXCLUSIVE PUBLIC SIDEWALK EASEMENT OVER THAT AREA SHOWN HEREIN FOR PEDESTRIAN ACCESS, PASSAGE, INGRESS AND EGRESS FOR PUBLIC SIDEWALK PURPOSES. SAID EASEMENT IS SUBJECT TO SUBSEQUENT APPROVAL BY THE BOARD OF SUPERVISORS AND SHALL BE CONVEYED BY SEPARATE INSTRUMENT.

IN WITNESS THEREOF, WE, THE UNDERSIGNED, HAVE CAUSED THIS STATEMENT TO BE EXECUTED.

OWNER: OTIS PROPERTY OWNER, LLC, A DELAWARE LIMITED LIABILITY COMPANY

> BY: OTIS TOWER HOLDINGS, LLC, A DELAWARE LIMITED LIABILITY COMPANY, ITS MANAGING MEMBER

BY: ALIGN OTIS, LLC, A CALIFORNIA LIMITED LIABILITY COMPANY, ITS MANAGING MEMBER

> BY: ALIGN REAL ESTATE, LLC, A CALIFORNIA LIMITED LIABILITY COMPANY, ITS MANAGER

NAME: DAVID BALDUCCI

TITLE: MANAGER

OWNER'S ACKNOWLEDGMENT:

A NOTARY PUBLIC OR OTHER OFFICER COMPLETING THIS CERTIFICATE VERIFIES ONLY THE IDENTITY OF THE INDIVIDUAL WHO SIGNED THE DOCUMENT TO WHICH THIS CERTIFICATE IS ATTACHED AND NOT THE TRUTHFULNESS, ACCURACY, OR VALIDITY OF THAT DOCUMENT.

STATE OF California

COUNTY OF San Francisco

ON May 20

2021 BEFORE ME, Europa Banis Baldevia

PERSONALLY APPEARED David Balducci

WHO PROVED TO ME ON THE BASIS OF SATISFACTORY EVIDENCE TO BE THE PERSON(S) WHOSE NAME(S) IS/ARE SUBSCRIBED TO THE WITHIN INSTRUMENT AND ACKNOWLEDGED TO ME THAT HE/SHE/THEY EXECUTED THE SAME IN HIS/HER/THEIR AUTHORIZED CAPACITY(IES), AND THAT BY HIS/HER/THEIR SIGNATURE(S) ON THE INSTRUMENT THE PERSON(S), OR THE ENTITY UPON BEHALF OF WHICH THE PERSON(S) ACTED, EXECUTED THE INSTRUMENT.

I CERTIFY UNDER PENALTY OF PERJURY UNDER THE LAWS OF THE STATE OF CALIFORNIA THAT THE FOREGOING PARAGRAPH IS TRUE AND CORRECT.

WITNESS MY HAND AND OFFICIAL SEAL

SIGNATURE: Junpa Bomi Baldin

NOTARY PUBLIC, STATE OF California COMMISSION NO .: 2204058

MY COMMISSION EXPIRES: July 3, 2021

COUNTY OF PRINCIPAL PLACE OF BUSINESS: Sam Francisco

ON _____, 20__, THE BOARD OF SUPERVISOR'S OF THE CITY AND COUNTY OF SAN FRANCISCO, STATE OF CALIFORNIA APPROVED AND PASSED MOTION NO. _____, A COPY OF WHICH IS ON FILE IN THE OFFICE OF THE BOARD OF SUPERVISOR'S IN FILE NO. ___

CLERK'S STATEMENT:

I, ANGELA CALVILLO, CLERK OF THE BOARD OF SUPERVISORS OF THE CITY AND COUNTY OF SAN FRANCISCO, STATE OF CALIFORNIA, HEREBY STATE THAT SAID BOARD OF SUPERVISORS BY ITS MOTION NO. _____, ADOPTED___ _____, 20___, APPROVED THIS MAP ENTITLED "FINAL MAP 10606", AND CONDITIONALLY ACCEPTED ON BEHALF OF THE PUBLIC THE OFFER OF DEDICATION IN FEE OF LOT A AND OFFER OF IMPROVEMENTS WITHIN LOT A SUBJECT TO CITY ENGINEER CERTIFIED COMPLETION OF SAID IMPROVEMENTS AND BOARD OF SUPERVISORS ACCEPTANCE OF THE IMPROVEMENTS FOR CITY MAINTENANCE AND LIABILITY.

THE CLERK CONFIRMS THAT THE BOARD OF SUPERVISORS ALSO CONDITIONALLY ACCEPTED THE OFFER OF DEDICATION OF A NONEXCLUSIVE PUBLIC SIDEWALK EASEMENT SUBJECT TO SUBSEQUENT APPROVAL BY THE BOARD OF SUPERVISORS.

THE OFFICE TO BE AFFIXED.

BY:	DATE:		
CLERK OF THE BOARD OF SUPERVIS CITY AND COUNTY OF SAN FRANCISC STATE OF CALIFORNIA	ORS		
APPROVALS: THIS MAP IS APPROVED THIS	DAY OF		, 20
BY ORDER NO.	 DATE:	June	14,2021
ALARIC DEGRAFINRIED ACTING DIRECTOR OF PUBLIC WORKS CITY AND COUNTY OF SAN FRANCISCO STATE OF CALIFORNIA			
APPROVED AS TO FORM:			
DENNIS J. HERRERA. CITY ATTORNEY			

DEPUTY CITY ATTORNEY CITY AND COUNTY OF SAN FRANCISCO

TAX STATEMENT:

I. ANGELA CALVILLO. CLERK OF THE BOARD OF SUPERVISORS OF THE CITY AND COUNTY OF SAN FRANCISCO, STATE OF CALIFORNIA, DO HEREBY STATE THAT THE SUBDIVIDER HAS FILED A STATEMENT FROM THE TREASURER AND TAX COLLECTOR OF THE CITY AND COUNTY OF SAN FRANCISCO, SHOWING THAT ACCORDING TO THE RECORDS OF HIS OR HER OFFICE THERE ARE NO LIENS AGAINST THIS SUBDIVISION OR ANY PART THEREOF FOR UNPAID STATE, COUNTY, MUNICIPAL OR LOCAL TAXES, OR SPECIAL ASSESSMENTS COLLECTED AS TAXES.

DATED

CLERK OF THE BOARD OF SUPERVISORS CITY AND COUNTY OF SAN FRANCISCO STATE OF CALIFORNIA

IN TESTIMONY WHEREOF, I HAVE HEREUNTO SUBSCRIBED MY HAND AND CAUSED THE SEAL OF

__ DAY OF _____. 20___.

CITY AND COUNTY SURVEYOR'S STATEMENT:

I HEREBY STATE THAT I HAVE EXAMINED THIS MAP; THAT THE SUBDIVISION AS SHOWN IS SUBSTANTIALLY THE SAME AS IT APPEARED ON THE TENTATIVE MAP, AND ANY APPROVED ALTERATIONS THEREOF; THAT ALL PROVISIONS OF THE CALIFORNIA SUBDIVISION MAP ACT AND ANY LOCAL ORDINANCES APPLICABLE AT THE TIME OF APPROVAL OF THE TENTATIVE MAP HAVE BEEN COMPLIED WITH; AND THAT I AM SATISFIED THIS MAP IS TECHNICALLY CORRECT.

JAMES M. RYAN, ACTING CITY AND COUNTY SURVEYOR CITY AND COUNTY OF SAN FRANCISCO

DATE: 5-26-2021

JAMES M. RYAN, PLS 8630

RYAN

No. 9690

NAL LAND

BENJAMIN F RON PLS 5015 Exp. 12/31/

OFCAL

SHEET 1 OF 12

SURVEYOR'S STATEMENT:

THIS MAP WAS PREPARED BY ME OR UNDER MY DIRECTION AND IS BASED UPON A FIELD SURVEY IN CONFORMANCE WITH THE REQUIREMENTS OF THE SUBDIVISION MAP ACT AND LOCAL ORDINANCE AT THE REQUEST OF OTIS PROPERTY OWNER, LLC, A DELAWARE LIMITED LIABILITY COMPANY, ON APRIL 9, 2019. I HEREBY STATE THAT ALL THE MONUMENTS ARE OF THE CHARACTER AND OCCUPY THE POSITIONS INDICATED OR THAT THEY WILL BE SET IN THOSE POSITIONS BEFORE DECEMBER 31, 2021 AND THAT THE MONUMENTS ARE, OR WILL BE, SUFFICIENT TO ENABLE THE SURVEY TO BE RETRACED, AND THAT THIS FINAL MAP SUBSTANTIALLY CONFORMS TO THE CONDITIONALLY APPROVED TENTATIVE MAP.

Benjamin B. Ron DATE: 5-20-2021

BENJAMIN B. RON PLS No. 5015

RECORDER'S STATEMENT:

FILED THIS _____ DAY OF _____ _, 20__ AT ______ M. IN BOOK _____ OF FINAL MAPS, AT PAGES _

AT THE REQUEST OF MARTIN M. RON ASSOCIATES.

SIGNED: ____

COUNTY RECORDER CITY AND COUNTY OF SAN FRANCISCO STATE OF CALIFORNIA



A 4 LOT VERTICAL SUBDIVISION AND 429 MIXED-USE CONDOMINIUM PROJECT BEING A MERGER AND SUBDIVISION OF THE CERTAIN REAL PROPERTY DESCRIBED IN THOSE CERTAIN GRANT DEEDS RECORDED APRIL 6, 2018 IN DOCUMENT NO. 2018-K598496, APRIL 25. 2018 IN DOCUMENT NO. 2018-K607021. JULY 19. 2018 IN DOCUMENT NO. 2018-K641246 AND SEPTEMBER 12, 2018 IN DOCUMENT NO. 2018-K672232 OFFICIAL RECORDS

BEING A PORTION OF MISSION BLOCK 13

CITY AND COUNTY OF SAN FRANCISCO, STATE OF CALIFORNIA

MARTIN M. RON ASSOCIATES, INC. Land Surveyors 859 Harrison Street, Suite 200 California San Francisco

MAY 2021

APN 3505-013, APN 3505-016 14-18 OTIS STREET, 30-32 OTIS S	
& APN 3505-018 & 36 0115 STREET	74 12TH STREET, 98 12TH STREET, 14–18 OTIS STREET, 30–32 OTIS S & 38 OTIS STREET



NOTES:

1. DIMENSIONS ARE IN FEET AND DECIMALS THEREOF.

- 2. ALL ANGLES ARE 90 DEGREES UNLESS NOTED OTHERWISE.
- 3. DETAILS NEAR PROPERTY LINES MAY NOT BE TO SCALE.
- 4. ALL SURVEY POINTS REFERENCING PERTINENT PROPERTY LINES PER MAP REFERENCE ITEMS [1] THRU [11] THAT ARE NOT SHOWN HEREON WERE SEARCHED FOR AND NOT FOUND.
- 5. THE SUBDIVISION SHOWN HEREON IS SUBJECT TO THE TERMS AND CONDITIONS OF THE FOLLOWING DOCUMENT OR AS DESCRIBED BELOW:
 - a. "NOTICE OF SPECIAL RESTRICTIONS UNDER THE PLANNING CODE" RECORDED OCTOBER 2, 2018, DOCUMENT NO. 2018-K679254, OFFICIAL RECORDS.
 - b. "NOTICE OF SPECIAL RESTRICTIONS UNDER THE PLANNING CODE" RECORDED OCTOBER 2, 2018, DOCUMENT NO. 2018-K679255, OFFICIAL RECORDS.
 - c. "NOTICE OF SPECIAL RESTRICTIONS UNDER THE PLANNING CODE" RECORDED OCTOBER 2, 2018, DOCUMENT NO. 2018-K679256, OFFICIAL RECORDS.
 - d. "NEIGHBOR LICENSE AGREEMENT REGARDING 53 COLTON STREET" RECORDED DECEMBER 21, 2018, DOCUMENT NO. 2018-K713850, OFFICIAL RECORDS.
 - e. "SHORING, TOWER CRANE AND FLASHING CAP LICENSE AGREEMENT" RECORDED DECEMBER 21, 2018, DOCUMENT NO. 2018-K713851, OFFICIAL RECORDS.
 - f. "NEIGHBOR LICENSE AGREEMENT REGARDING 77-79 BRADY STREET" RECORDED DECEMBER 21, 2018, DOCUMENT NO. 2018-K713852, OFFICIAL RECORDS.
 - g. "NEIGHBOR LICENSE AGREEMENT REGARDING 65-75 BRADY STREET" RECORDED DECEMBER 21, 2018, DOCUMENT NO. 2018-K713853, OFFICIAL RECORDS.
 - h. "NEIGHBOR LICENSE AGREEMENT REGARDING 42 OTIS STREET" RECORDED DECEMBER 21, 2018, DOCUMENT NO. 2018-K713854, OFFICIAL RECORDS.
 - i. "AGREEMENT REGARDING RESTRICTIONS ON SALE OF UNITS" RECORDED FEBRUARY 12, 2019, DOCUMENT NO. 2019-K730597, OFFICIAL RECORDS.
 - "DECLARATION OF USE" MINOR SIDEWALK ENCROACHMENT PERMIT FOR TEMPORARY SHORING AND TIEBACKS RECORDED JANUARY 2, 2019, DOCUMENT NO. 2019-K718010, OFFICIAL RECORDS.
- k. "MEMORANDUM OF IN-KIND AGREEMENT" RECORDED JANUARY 21, 2021, DOCUMENT NO. 2021008431, OFFICIAL RECORDS.
- I. "GAS ROOM AGREEMENT" RECORDED APRIL 16, 2021, DOCUMENT NO. 2021064467, OFFICIAL RECORDS.
- m. "OFFER OF DEDICATION (30 OTIS STREET LOT A)" RECORDED . DOCUMENT NO. _____ ___, OFFICIAL RECORDS.
- n. "OFFER OF IMPROVEMENTS (30 OTIS STREET LOT A)" RECORDED ___ DOCUMENT NO. _____, OFFICIAL RECORDS.
- o. "EASEMENT AGREEMENT (PUBLIC SIDEWALK EASEMENT)" TO BE RECORDED.
- P. THE SUBDIVISION IS SUBJECT TO PERMITS ISSUED UNDER THE SAN FRANCISCO MUNICIPAL CODE INCLUDING, BUT NOT LIMITED TO, A SIDEWALK ENCROACHMENT PERMIT AND A VAULT PERMIT. THE OWNER(S) SHALL BE RESPONSIBLE FOR PAYING ANY AND ALL APPLICABLE ANNUAL PERMIT FEES AND/OR ASSESSMENT FEES. SUCH RESPONSIBILITIES SHALL BE MEMORIALIZED AND BUDGETED FOR IN THE SUBDIVISION OWNERS' FUTURE DECLARATION OF COVENANTS, CONDITIONS, AND RESTRICTIONS, OR EQUIVALENT INSTRUMENT.

MAP REFERENCES:

- [1] BLOCK DIAGRAM OF MISSION BLOCK 13 DATED MARCH 25, 1910 ON FILE AS 3505c.TIF IN THE OFFICE OF THE CITY AND COUNTY SURVEYOR.
- [2] "MAP OF A PORTION OF THE MISSION DISTRICT OF THE CITY AND COUNTY OF SAN FRANCISCO FROM NINTH ST. TO FOURTEENTH ST." APPROVED IN MAY 1914. LAST AMENDED OCTOBER 29. 1940 ON FILE AS B-18 IN THE OFFICE OF THE CITY AND COUNTY SURVEYOR.
- [3] SURVEY NO. 6882 DATED NOVEMBER 29, 1922 BY HUGH DONEGAN ON FILE AS 3505d.TIF IN THE OFFICE OF THE CITY AND COUNTY SURVEYOR.
- [4] UNRECORDED SURVEY NO. 5742 DATED MAY 19, 1920 BY DONEGAN ON FILE IN THE OFFICE OF MARTIN M. RON ASSOCIATES INC.
- [5] UNRECORDED SURVEY NO. 11,925 DATED FEBRUARY 29, 1936 BY DONEGAN ON FILE IN THE OFFICE OF MARTIN M. RON ASSOCIATES, INC.
- [6] "FINAL MAP NO. 5548" FILED JANUARY 13, 2010 IN BOOK 113 OF CONDOMINIUM MAPS AT PAGES 9-10, SAN FRANCISCO COUNTY RECORDS.
- [7] "PARCEL MAP 9292" FILED JULY 3, 2017 IN BOOK 49 OF PARCEL MAPS AT PAGES 110-130, OFFICIAL RECORDS.
- [8] "MAP OF THE PACIFIC IMPROVEMENTS COMPANY'S SUBDIVISION OF MISSION BLOCKS NUMBER 13 AND 14" FILED FEBRUARY 8, 1896 IN MAP BOOK "E" AND "F", AT PAGE 66, OFFICIAL RECORDS.
- [9] OFFICIAL GRADE MAP NO. 284 ON FILE IN THE OFFICE OF THE CITY AND COUNTY SURVEYOR.
- [10] "PARCEL MAP 9640" RECORDED FEBRUARY 12, 2020 IN BOOK 50 OF PARCEL MAPS, AT PAGES 41-45, OFFICIAL RECORDS.
- [11] "FINAL MAP 10166" RECORDED MAY 3, 2021 IN BOOK 1 OF FINAL MAPS AT PAGES 192-195, OFFICIAL RECORDS.

NOTE:

d) IN THE EVENT THE AREAS IDENTIFIED IN (c) (ii) ARE NOT PROPERLY MAINTAINED, REPAIRED, AND REPLACED ACCORDING TO THE CITY REQUIREMENTS, EACH HOMEOWNER SHALL BE RESPONSIBLE TO THE EXTENT OF HIS/HER PROPORTIONATE OBLIGATION TO THE HOMEOWNERS' ASSOCIATION FOR THE MAINTENANCE, REPAIR, AND REPLACEMENT OF THOSE AREAS. FAILURE TO UNDERTAKE SUCH MAINTENANCE, REPAIR, AND REPLACEMENT MAY RESULT IN CITY ENFORCEMENT AND ABATEMENT ACTIONS AGAINST THE HOMEOWNERS' ASSOCIATION AND/OR THE INDIVIDUAL HOMEOWNERS, WHICH MAY INCLUDE, BUT NOT BE LIMITED TO IMPOSITION OF A LIEN AGAINST THE HOMEOWNER'S PROPERTY.

e) APPROVAL OF THIS MAP SHALL NOT BE DEEMED APPROVAL OF THE DESIGN, LOCATION, SIZE, DENSITY OR USE OF ANY STRUCTURE(S) OR ANCILLARY AREAS OF THE PROPERTY ASSOCIATED WITH STRUCTURES, NEW OR EXISTING, WHICH HAVE NOT BEEN REVIEWED OR APPROVED BY APPROPRIATE CITY AGENCIES NOR SHALL SUCH APPROVAL CONSTITUTE A WAIVER OF THE SUBDIVIDER'S OBLIGATION TO ABATE ANY OUTSTANDING MUNICIPAL CODE VIOLATIONS. ANY STRUCTURES CONSTRUCTED SUBSEQUENT TO APPROVAL OF THIS FINAL MAP SHALL COMPLY WITH ALL RELEVANT MUNICIPAL CODES, INCLUDING BUT NOT LIMITED TO THE PLANNING, HOUSING AND BUILDING CODES, IN EFFECT AT THE TIME OF ANY APPLICATION FOR REQUIRED PERMITS.

BASIS OF SURVEY:

THE CITY MONUMENT LINE ON MISSION/OTIS STREETS AS SHOWN HEREON ON SHEET 4 IS THE BASIS OF SURVEY. SEE MAP REFERENCE [2].

FIELD SURVEY COMPLETION:

THE FIELD SURVEY FOR THIS MAP WAS COMPLETED ON NOVEMBER 1, 2020. ALL PHYSICAL DETAILS INCLUDING CITY AND PRIVATE MONUMENTATION SHOWN HEREON EXISTED AS OF THE FIELD SURVEY COMPLETION DATE, UNLESS OTHERWISE NOTED. NAIL AND TAGS STAMPED PLS 5015 THAT REFERENCE THE PROPERTY CORNERS WILL BE SET PRIOR TO 12/31/21.

THIS SUBDIVISION OF LAND CONTAINS A VERTICAL SUBDIVISION OF AIRSPACE. VERTICAL SUBDIVISIONS OFTEN NECESSITATE RECIPROCAL EASEMENT AGREEMENTS SUCH AS BUT NOT LIMITED TO ACCESS, MAINTENANCE, UTILITIES, SUPPORT, ENCROACHMENTS, EMERGENCY INGRESS AND EGRESS, PERMITTED USES, NO BUILD ZONES, ENVIRONMENTAL HAZARDS, ETC. SOME OF THESE REQUIREMENTS MAY HAVE A PUBLIC NATURE TO WHICH THE CITY AND COUNTY OF SAN FRANCISCO IS OR SHOULD BE A BENEFICIARY. THESE ARE OFTEN NOT OF A NATURE TO BE DISCLOSED GRAPHICALLY ON A SURVEY MAP. USERS OF THIS MAP ARE THEREFORE ADVISED TO CONSULT THEIR TITLE COMPANY AND LEGAL COUNSEL TO DETERMINE WHETHER ADEQUATE PROVISIONS EXIST AND ARE SUFFICIENT AND ENFORCEABLE.

CONDOMINIUM NOTES:

a) THIS MAP IS THE SURVEY MAP PORTION OF THE CONDOMINIUM PLAN AS DESCRIBED IN CALIFORNIA CIVIL CODE SECTIONS 4120 AND 4285. THIS CONDOMINIUM PROJECT IS LIMITED TO A MAXIMUM NUMBER OF 416 DWELLING UNITS AND 5 COMMERCIAL UNITS WITHIN LOT 1 AND A MAXIMUM NUMBER OF 8 COMMERCIAL UNITS WITHIN LOT 2.

b) ALL INGRESS(ES), EGRESS(ES), PATH(S) OF TRAVEL, FIRE/EMERGENCY EXIT(S) AND EXITING COMPONENTS, EXIT PATHWAY(S) AND PASSAGEWAY(S), STAIRWAY(S), CORRIDOR(S), ELEVATOR(S), AND COMMON USE ACCESSIBLE FEATURE(S) AND FACILITIES SUCH AS RESTROOMS THAT THE BUILDING CODE REQUIRES FOR COMMON USE SHALL BE HELD IN COMMON UNDIVIDED INTEREST.

c) UNLESS SPECIFIED OTHERWISE IN THE GOVERNING DOCUMENTS OF A CONDOMINIUM HOMEOWNERS' ASSOCIATION, INCLUDING ITS CONDITIONS, COVENANTS AND RESTRICTIONS, THE HOMEOWNERS ASSOCIATION SHALL BE RESPONSIBLE, IN PERPETUITY, FOR THE MAINTENANCE, REPAIR, AND REPLACEMENT OF:

(i) ALL GENERAL USE COMMON AREA IMPROVEMENTS; AND

(ii) ALL FRONTING SIDEWALKS, ALL PERMITTED OR UNPERMITTED PRIVATE ENCROACHMENTS AND PRIVATELY MAINTAINED STREET TREES FRONTING THE PROPERTY, AND ANY OTHER OBLIGATION IMPOSED ON PROPERTY OWNERS FRONTING A PUBLIC RIGHT-OF-WAY PURSUANT TO THE PUBLIC WORKS CODE OR OTHER APPLICABLE MUNICIPAL CODES

f) BAY WINDOWS, FIRE ESCAPES AND OTHER ENCROACHMENTS (IF ANY SHOWN HEREON, THAT EXIST, OR THAT MAY BE CONSTRUCTED) ONTO OR OVER OTIS STREET, 12TH STREET, CHASE COURT AND COLUSA PLACE, ARE PERMITTED THROUGH AND ARE SUBJECT TO THE RESTRICTIONS SET FORTH IN THE BUILDING CODE AND PLANNING CODE OF THE CITY AND COUNTY OF SAN FRANCISCO. THIS MAP DOES NOT CONVEY ANY OWNERSHIP INTEREST IN SUCH ENCROACHMENT AREAS TO THE CONDOMINIUM UNIT OWNER(S).

g) SIGNIFICANT ENCROACHMENTS, TO THE EXTENT THEY WERE VISIBLE AND OBSERVED, ARE NOTED HEREON. HOWEVER, IT IS ACKNOWLEDGED THAT OTHER ENCROACHMENTS FROM/ONTO ADJOINING PROPERTIES MAY EXIST OR BE CONSTRUCTED. IT SHALL BE THE RESPONSIBILITY SOLELY OF THE PROPERTY OWNERS INVOLVED TO RESOLVE ANY ISSUES THAT MAY ARISE FROM ANY ENCROACHMENTS WHETHER DEPICTED HEREON OR NOT. THIS MAP DOES NOT PURPORT TO CONVEY ANY OWNERSHIP INTEREST IN AN ENCROACHMENT AREA TO ANY PROPERTY OWNER.

BENCHMARK:

BM 11212, CCSF STANDARD 1/2" DOMED STAINLESS STEEL ANCHOR SCREW WITH WASHER STAMPED "CCSF CONTROL" AT THE NORTHEAST CORNER OF SOUTH VAN NESS AVENUE AND MISSION STREET, #1580 MISSION STREET. ELEVATION = 39.17 FEET CCSF 2013 NAVD88 VERTICAL DATUM.

ASSESSOR'S PARCEL NUMBERS FOR PROPOSED CONDOMINIUM UNITS

LOT 1 =	APN 3505-084
RESIDE	NTIAL UNITS
CONDOMINIUM UNIT NO.	PROPOSED ASSESSOR'S PARCEL NUMBER
1 THRU 416	APN 3505-087 THRU 502
COMME	RCIAL UNITS
CONDOMINIUM UNIT NO.	PROPOSED ASSESSOR'S PARCEL NUMBER
1 THRU 5	APN 3505-503 THRU 507

LOT 2 =	APN 3505-085
COMME	RCIAL UNITS
CONDOMINIUM UNIT NO.	PROPOSED ASSESSOR'S PARCEL NUMBER
1 THRU 8	APN 3505-508 THRU 515

NOTE: THE PROPOSED ASSESSOR'S PARCEL NUMBERS SHOWN HEREON ARE FOR INFORMATIONAL USE ONLY AND SHOULD NOT BE RELIED UPON FOR ANY OTHER PURPOSE.

FINAL MAP 10606

A 4 LOT VERTICAL SUBDIVISION AND 429 MIXED-USE CONDOMINIUM PROJECT BEING A MERGER AND SUBDIVISION OF THE CERTAIN REAL PROPERTY DESCRIBED IN THOSE CERTAIN GRANT DEEDS RECORDED APRIL 6, 2018 IN DOCUMENT NO. 2018-K598496, APRIL 25, 2018 IN DOCUMENT NO. 2018-K607021, JULY 19, 2018 IN DOCUMENT NO. 2018-K641246 AND SEPTEMBER 12, 2018 IN DOCUMENT NO. 2018-K672232 OFFICIAL RECORDS

BEING A PORTION OF MISSION BLOCK 13

CITY AND COUNTY OF SAN FRANCISCO, STATE OF CALIFORNIA

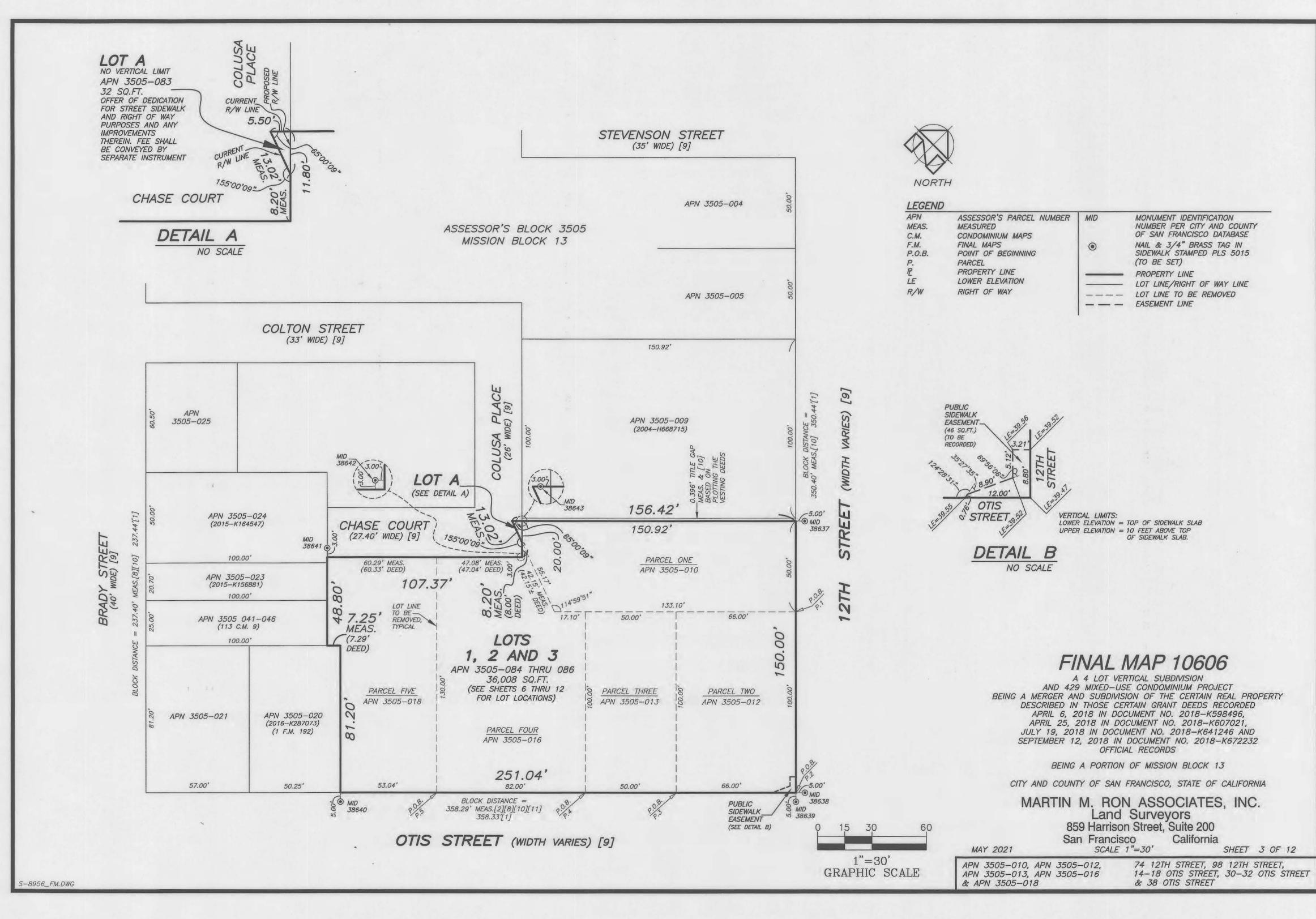
MARTIN M. RON ASSOCIATES, INC. Land Surveyors 859 Harrison Street, Suite 200 San Francisco California SHEET 2 OF 12

MAY 2021

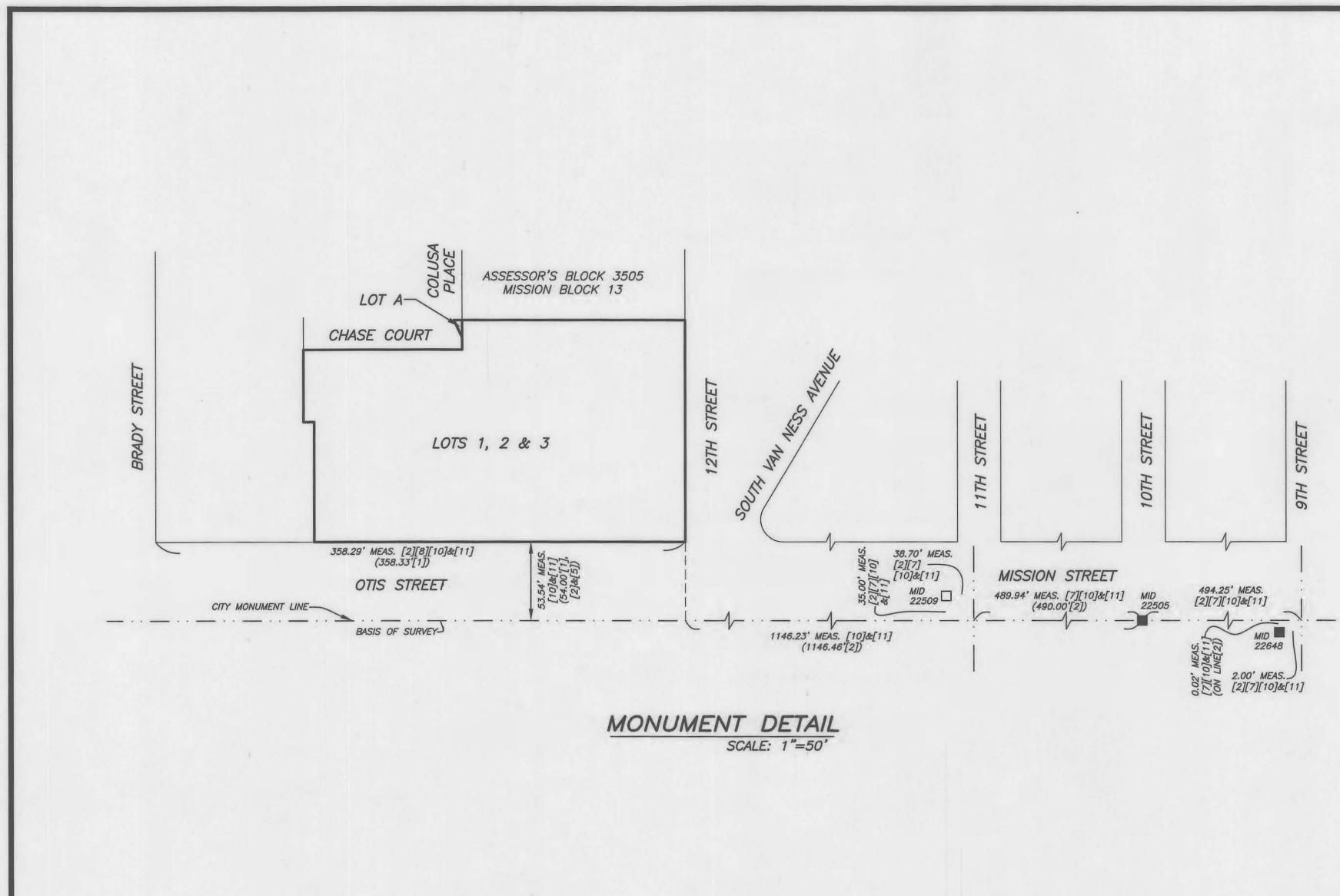
APN 3505-010, APN 3505-012, APN 3505-013, APN 3505-016 & APN 3505-018

74 12TH STREET, 98 12TH STREET, 14-18 OTIS STREET, 30-32 OTIS STREET & 38 OTIS STREET









S-8956_FM.DWG

14 191



LEGEND MEAS. MEASURED MID MONUMENT NUMBER PE OF SAN FR FOUND BRA IN MONUME IN MONUME

MONUMENT IDENTIFICATION NUMBER PER CITY AND COUNTY OF SAN FRANCISCO DATABASE FOUND BRASS PIN IN LEAD PLUG IN MONUMENT WELL FOUND BRASS PIN IN LEAD PLUG IN MONUMENT WELL IN 2018. CURRENTLY DESTROYED PROPERTY LINE

_____ RIGHT OF WAY LINE _____ MONUMENT LINE



A 4 LOT VERTICAL SUBDIVISION AND 429 MIXED-USE CONDOMINIUM PROJECT BEING A MERGER AND SUBDIVISION OF THE CERTAIN REAL PROPERTY DESCRIBED IN THOSE CERTAIN GRANT DEEDS RECORDED APRIL 6, 2018 IN DOCUMENT NO. 2018-K598496, APRIL 25, 2018 IN DOCUMENT NO. 2018-K607021, JULY 19, 2018 IN DOCUMENT NO. 2018-K641246 AND SEPTEMBER 12, 2018 IN DOCUMENT NO. 2018-K672232 OFFICIAL RECORDS

BEING A PORTION OF MISSION BLOCK 13

CITY AND COUNTY OF SAN FRANCISCO, STATE OF CALIFORNIA

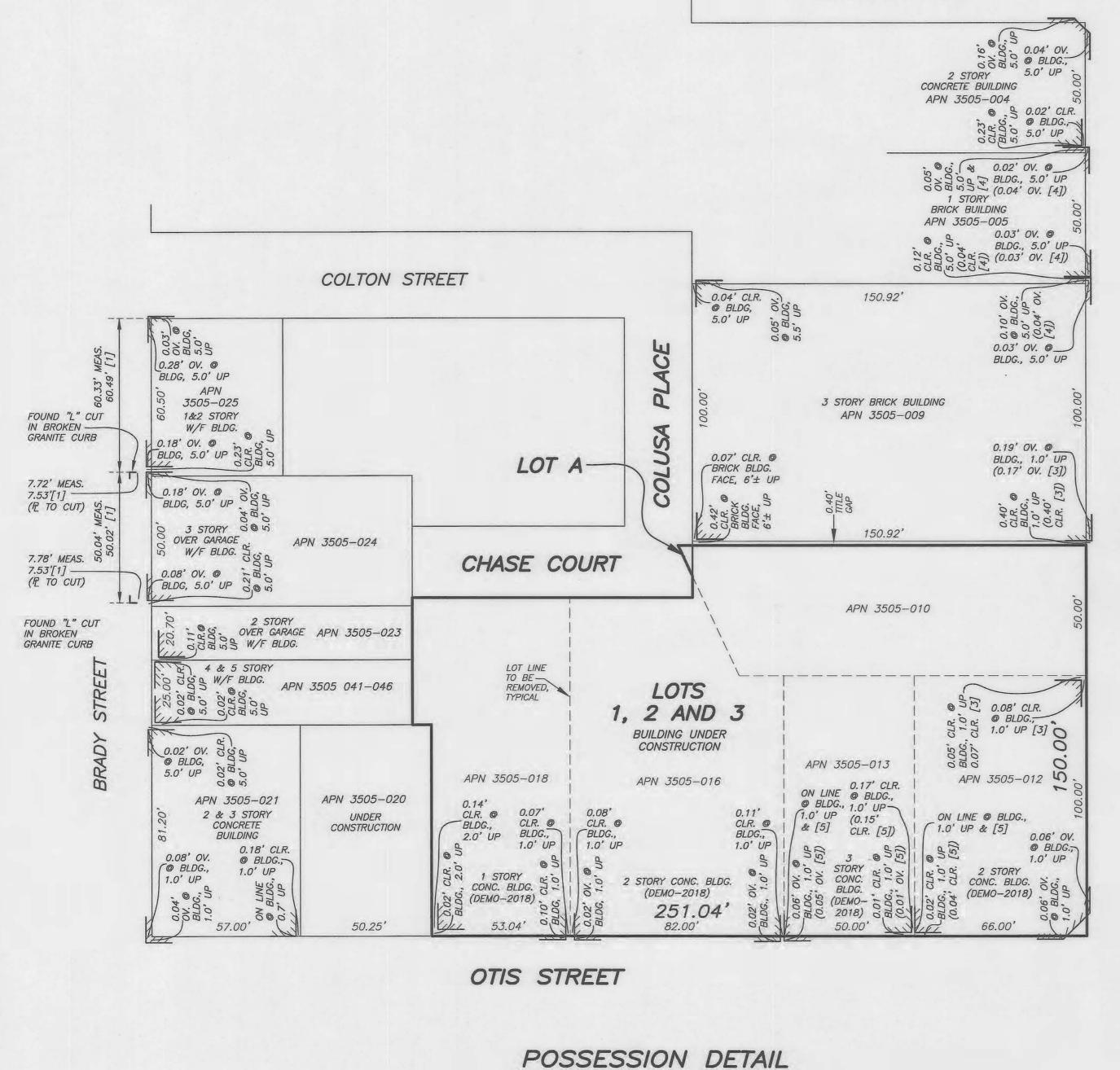
MARTIN M. RON ASSOCIATES, INC. Land Surveyors 859 Harrison Street, Suite 200 San Francisco SCALE 1"=50' California SHEET 4 OF 12

0 25 50 100 1"=50' GRAPHIC SCALE

MAY 2021

	and the second
APN 3505–010, APN 3505–012, 74 12TH STREET, 9 APN 3505–013, APN 3505–016 14–18 OTIS STREET 8 38 OTIS STREET 8 38 OTIS STREET 14 STREET 14 14 STREET 14 14 STREET 14 15 STREET 14 14 15 STREET 14 15 14 15 14 15 14 15 15 14 15 15 14 15 15 15 15 14 15 15 14 15 15 15 14 15 15 14 15 15 15 15 15 15 14 15	T, 30-32 OTIS STREET





SCALE: 1"=30'

S-8956_FM.DWG

4

STEVENSON STREET



NORTH

LEGEND

CLR.	CLEAR OF PROPERTY LINE	
OV.	OVER PROPERTY LINE	
BLDG.	BUILDING	
CONC.	CONCRETE	
W/F	WOOD FRAME	
DEMO-2018	DEMOLISHED, MEASUREMENTS TAKEN IN 2018	
APN MEAS.	ASSESSOR'S PARCEL NUMBER MEASURED	

PROPERTY LINE LOT LINE/RIGHT OF WAY LINE LOT LINE TO BE REMOVED BUILDING LINE

BUILDING MEASUREMENTS NOTE: BUILDING CORNER TIES ON PROPERTIES ARE SHOWN TO SUPPORT A PREVAILING PATTERN OF OCCUPATION WHICH SUPPORT THE SUBJECT BOUNDARY RESOLUTION AND SHOULD NOT BE USED FOR ANY OTHER PURPOSES.

FINAL MAP 10606

A 4 LOT VERTICAL SUBDIVISION AND 429 MIXED-USE CONDOMINIUM PROJECT BEING A MERGER AND SUBDIVISION OF THE CERTAIN REAL PROPERTY DESCRIBED IN THOSE CERTAIN GRANT DEEDS RECORDED APRIL 6, 2018 IN DOCUMENT NO. 2018-K598496, APRIL 25, 2018 IN DOCUMENT NO. 2018-K607021, JULY 19, 2018 IN DOCUMENT NO. 2018-K641246 AND SEPTEMBER 12, 2018 IN DOCUMENT NO. 2018-K672232 OFFICIAL RECORDS

BEING A PORTION OF MISSION BLOCK 13

CITY AND COUNTY OF SAN FRANCISCO, STATE OF CALIFORNIA

MARTIN M. RON ASSOCIATES, INC. Land Surveyors 859 Harrison Street, Suite 200 San Francisco California

SCALE 1"=30'

1"=3	60
1''=3	
1 0	0'

L

STREI

TH

N

-

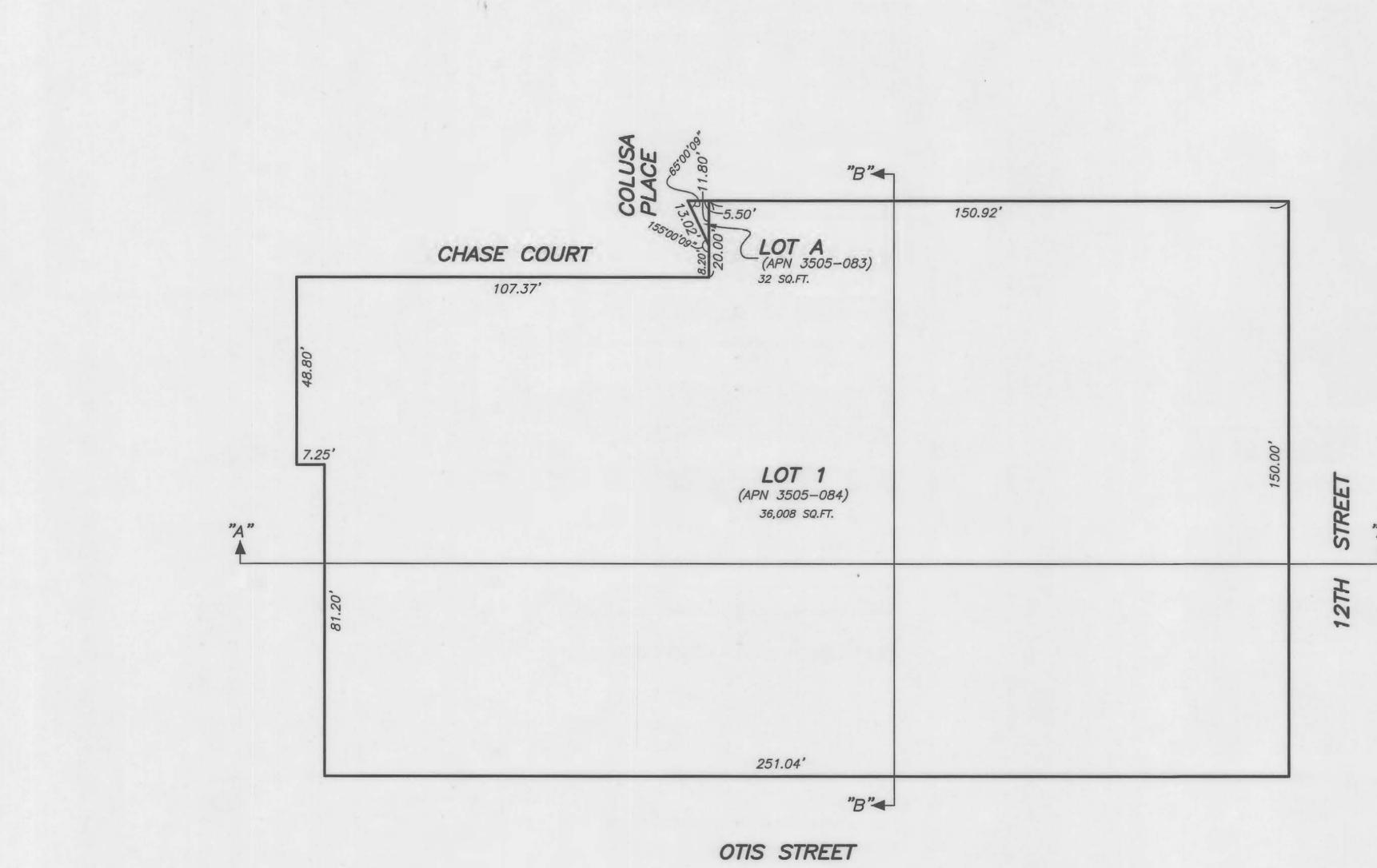
MAY 2021

APN 3505-010, APN 3505-012, APN 3505-013, APN 3505-016 & APN 3505-018

74 12TH STREET, 98 12TH STREET, 14-18 OTIS STREET, 30-32 OTIS STREET & 38 OTIS STREET

SHEET 5 OF 12





LEVEL A (EARTH) LOWER ELEVATION = CENTER OF THE EARTH UPPER ELEVATION = 15.50



LEGEND

APN

ASSESSOR'S PARCEL NUMBER LOT LINE

FINAL MAP 10606

A 4 LOT VERTICAL SUBDIVISION AND 429 MIXED-USE CONDOMINIUM PROJECT BEING A MERGER AND SUBDIVISION OF THE CERTAIN REAL PROPERTY DESCRIBED IN THOSE CERTAIN GRANT DEEDS RECORDED APRIL 6, 2018 IN DOCUMENT NO. 2018-K598496, APRIL 25, 2018 IN DOCUMENT NO. 2018-K607021, JULY 19, 2018 IN DOCUMENT NO. 2018-K641246 AND SEPTEMBER 12, 2018 IN DOCUMENT NO. 2018-K672232 OFFICIAL RECORDS

BEING A PORTION OF MISSION BLOCK 13

CITY AND COUNTY OF SAN FRANCISCO, STATE OF CALIFORNIA

MARTIN M. RON ASSOCIATES, INC. Land Surveyors 859 Harrison Street, Suite 200 San Francisco SCALE 1"=20' California SHEET 6 OF 12

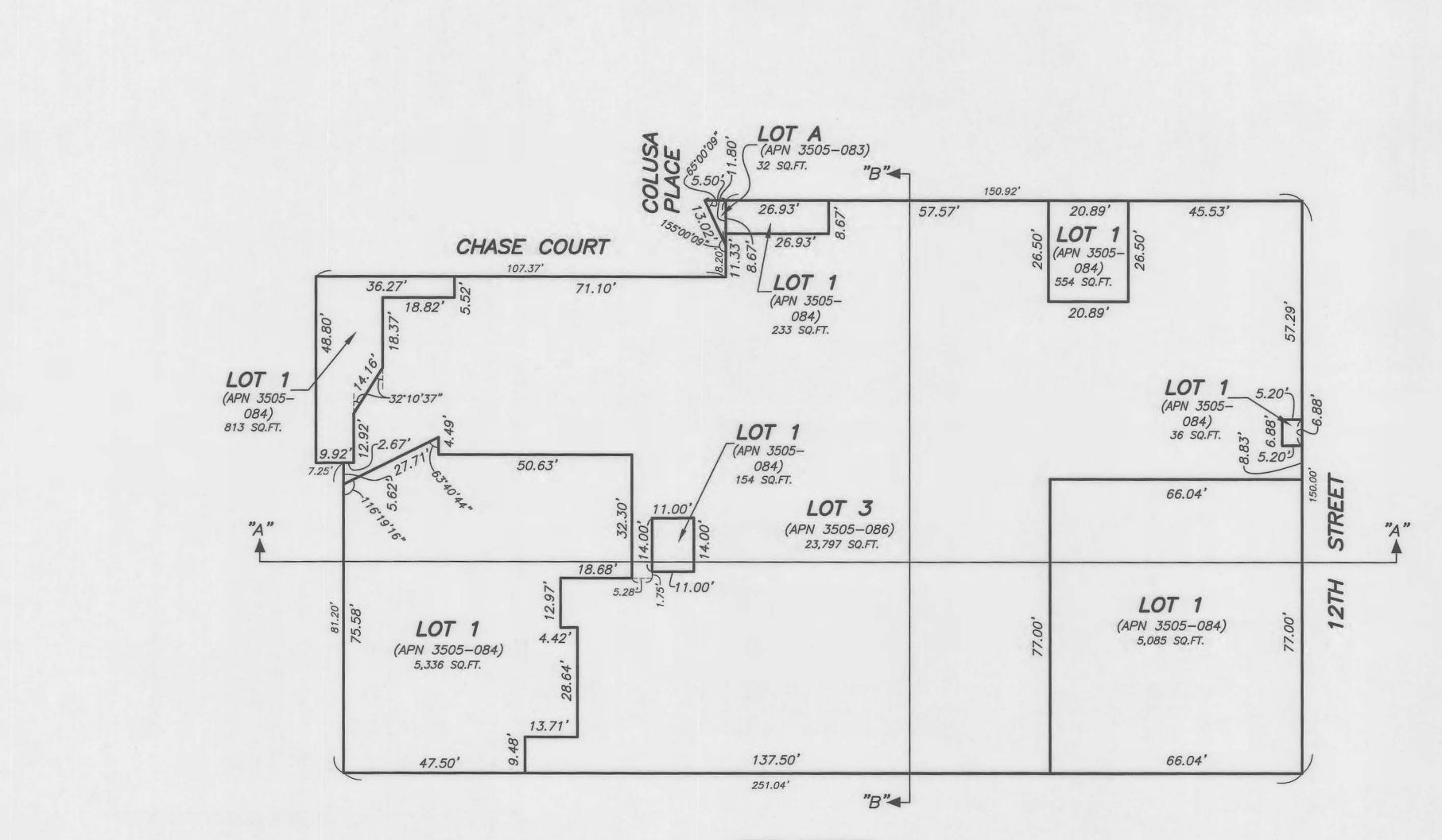
10 1"=20'

MAY 2021

74 12TH STREET, 98 12TH STREET, 14–18 OTIS STREET, 30–32 OTIS STREET & 38 OTIS STREET APN 3505-010, APN 3505-012, APN 3505-013, APN 3505-016 & APN 3505-018

GRAPHIC SCALE





OTIS STREET

LEVEL B (B2) LOWER ELEVATION = 15.50UPPER ELEVATION = 26.00



LEGEND			
APN	ASSESSOR'S	PARCEL	NUMBER
	LOT LINE		
	TIE LINE		

FINAL MAP 10606

A 4 LOT VERTICAL SUBDIVISION AND 429 MIXED-USE CONDOMINIUM PROJECT BEING A MERGER AND SUBDIVISION OF THE CERTAIN REAL PROPERTY DESCRIBED IN THOSE CERTAIN GRANT DEEDS RECORDED APRIL 6, 2018 IN DOCUMENT NO. 2018-K598496, APRIL 25, 2018 IN DOCUMENT NO. 2018-K607021, JULY 19, 2018 IN DOCUMENT NO. 2018-K641246 AND SEPTEMBER 12, 2018 IN DOCUMENT NO. 2018-K672232 OFFICIAL RECORDS

BEING A PORTION OF MISSION BLOCK 13

CITY AND COUNTY OF SAN FRANCISCO, STATE OF CALIFORNIA

MARTIN M. RON ASSOCIATES, INC. Land Surveyors 859 Harrison Street, Suite 200 San Francisco SCALE 1"=20' California SHEET 7 OF 12 MAY 2021

& 38 OTIS STREET

APN 3505-010, APN 3505-012, APN 3505-013, APN 3505-016

& APN 3505-018

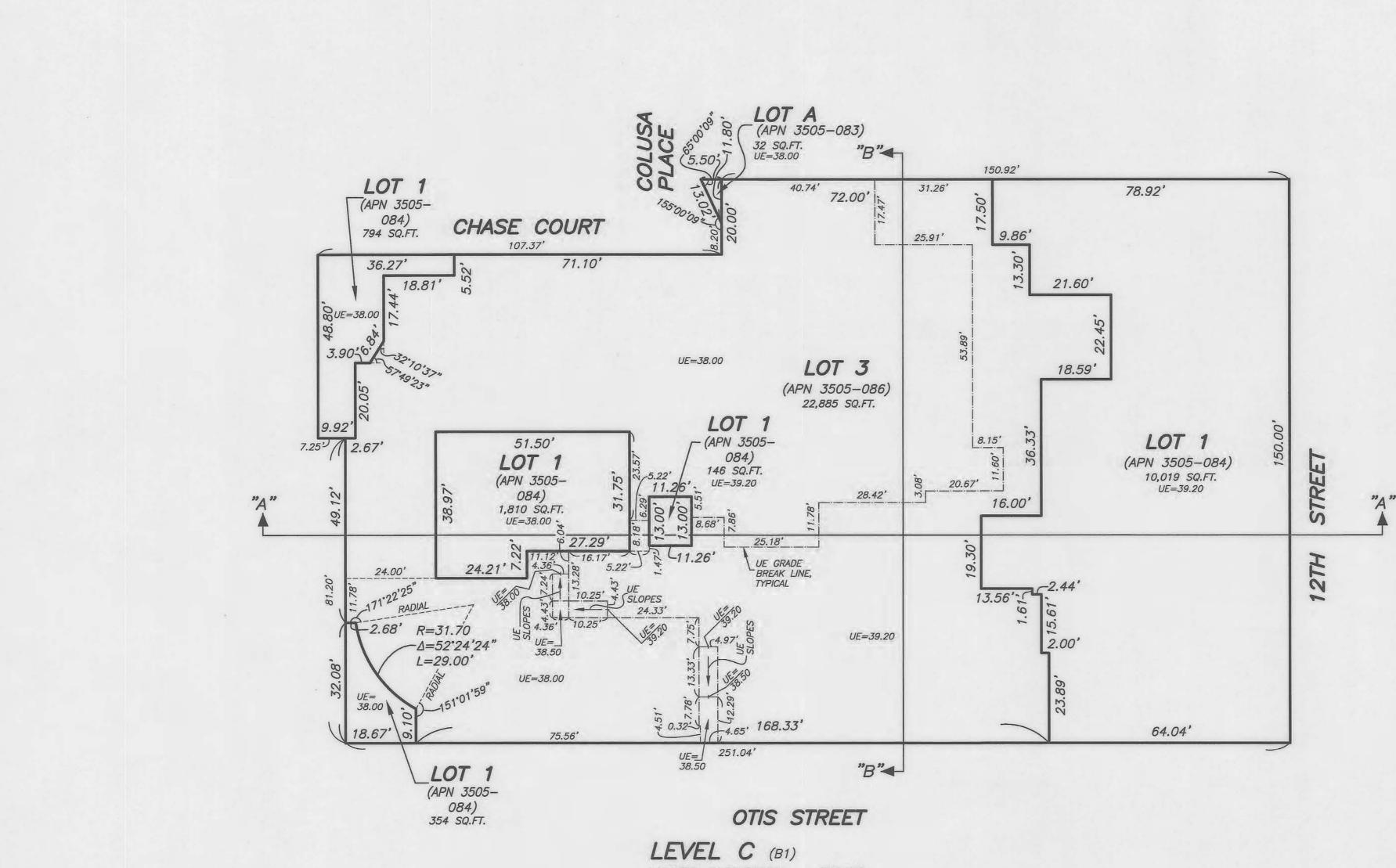
10 20 40

GRAPHIC SCALE

1"=20'

0





LOWER ELEVATION = 26.00UPPER ELEVATION = 39.20 (EXCEPT AS SHOWN)



APN	ASSESSOR'S PARCEL NUMBER
UE	UPPER ELEVATION
	- LOT LINE
	TIE LINE
	- UPPER ELEVATION GRADE BREAK LIN

FINAL MAP 10606

A 4 LOT VERTICAL SUBDIVISION AND 429 MIXED-USE CONDOMINIUM PROJECT BEING A MERGER AND SUBDIVISION OF THE CERTAIN REAL PROPERTY DESCRIBED IN THOSE CERTAIN GRANT DEEDS RECORDED APRIL 6, 2018 IN DOCUMENT NO. 2018-K598496, APRIL 25, 2018 IN DOCUMENT NO. 2018-K607021, JULY 19, 2018 IN DOCUMENT NO. 2018-K641246 AND SEPTEMBER 12, 2018 IN DOCUMENT NO. 2018-K672232 OFFICIAL RECORDS

BEING A PORTION OF MISSION BLOCK 13

CITY AND COUNTY OF SAN FRANCISCO, STATE OF CALIFORNIA

MARTIN M. RON ASSOCIATES, INC. Land Surveyors 859 Harrison Street, Suite 200 San Francisco SCALE 1"=20' California SHEET 8 OF 12

1"=20' GRAPHIC SCALE

10 20

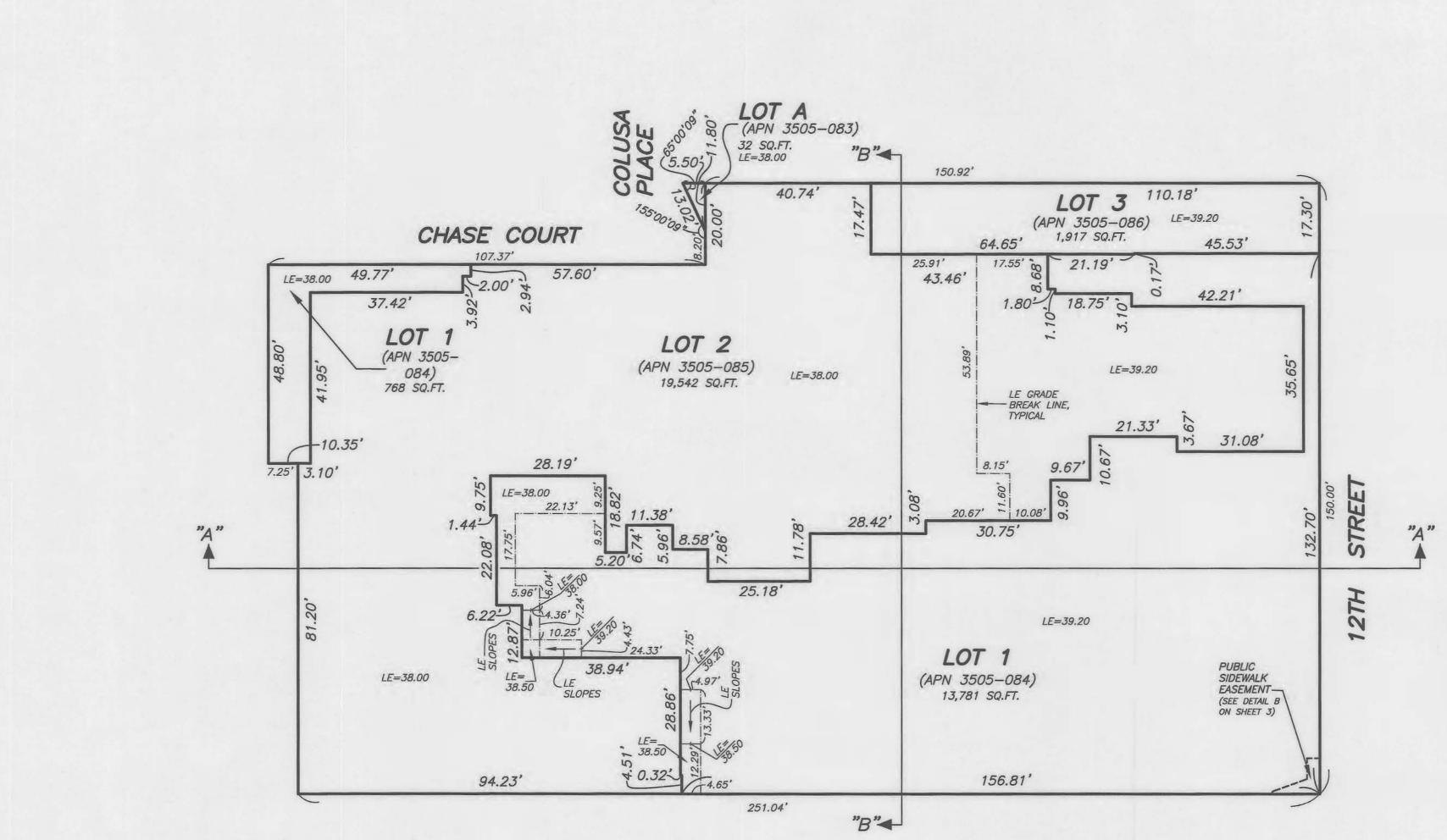
MAY 2021

& APN 3505-018

APN 3505-010, APN 3505-012, APN 3505-013, APN 3505-016

74 12TH STREET, 98 12TH STREET, 14–18 OTIS STREET, 30–32 OTIS STREET & 38 OTIS STREET





OTIS STREET

19

LEVEL D (1ST FLOOR) LOWER ELEVATION = 39.20 (EXCEPT AS SHOWN) UPPER ELEVATION = 51.80

S-8956_FM.DWG

NORTH

APN	ASSESSOR'S PARCEL NUMBER
LE	LOWER ELEVATION
	- LOT LINE
	- LOWER ELEVATION GRADE BREAK LINE

FINAL MAP 10606

A 4 LOT VERTICAL SUBDIVISION AND 429 MIXED-USE CONDOMINIUM PROJECT BEING A MERGER AND SUBDIVISION OF THE CERTAIN REAL PROPERTY DESCRIBED IN THOSE CERTAIN GRANT DEEDS RECORDED APRIL 6, 2018 IN DOCUMENT NO. 2018-K598496, APRIL 25, 2018 IN DOCUMENT NO. 2018-K607021, JULY 19, 2018 IN DOCUMENT NO. 2018-K641246 AND SEPTEMBER 12, 2018 IN DOCUMENT NO. 2018-K672232 OFFICIAL RECORDS

BEING A PORTION OF MISSION BLOCK 13

CITY AND COUNTY OF SAN FRANCISCO, STATE OF CALIFORNIA

MARTIN M. RON ASSOCIATES, INC. Land Surveyors 859 Harrison Street, Suite 200 San Francisco SCALE 1"=20' California MAY 2021

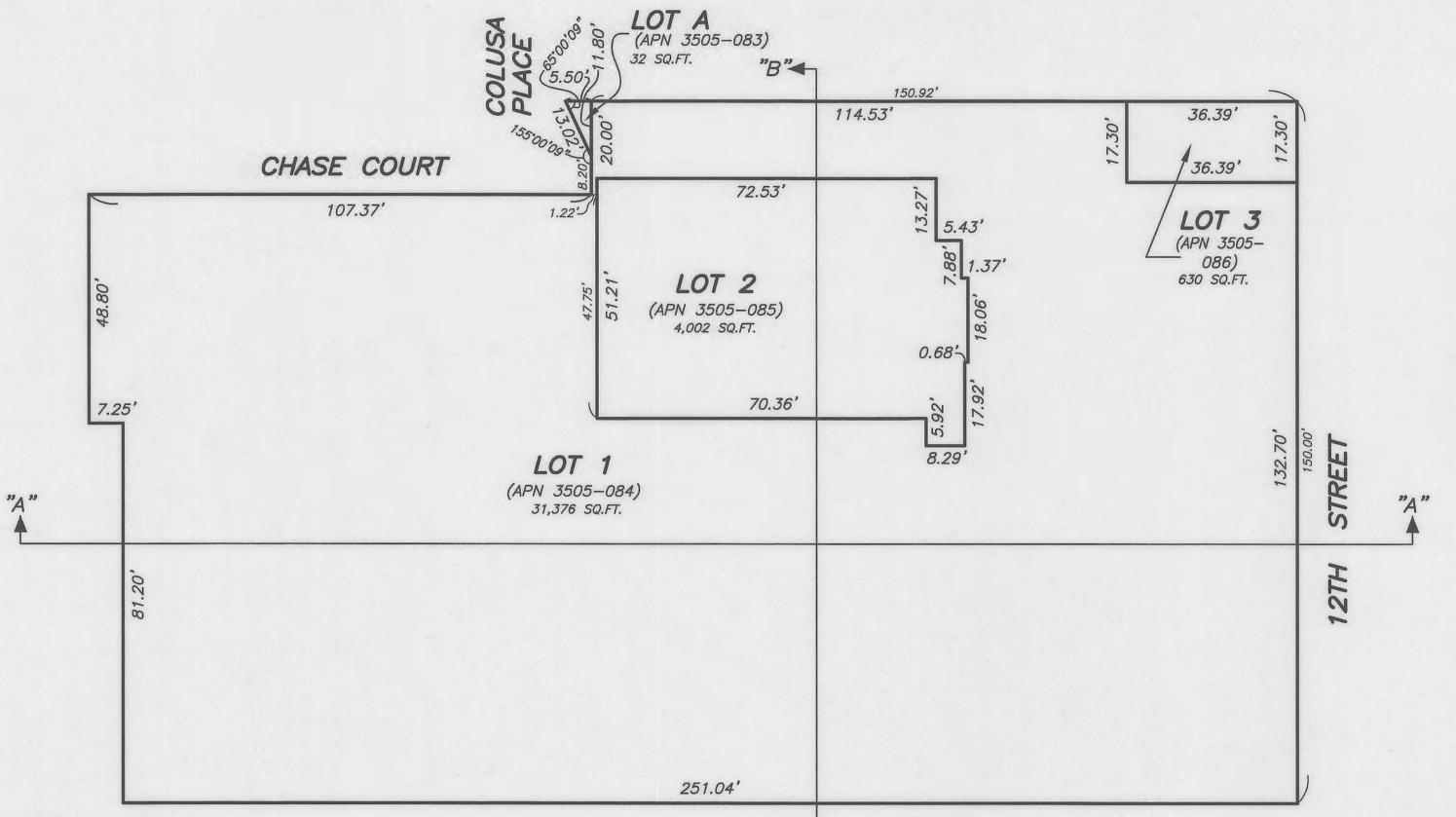
1"=20' GRAPHIC SCALE

40

0 10 20

SHEET 9 OF 12 APN 3505-010, APN 3505-012, APN 3505-013, APN 3505-016 & APN 3505-018 74 12TH STREET, 98 12TH STREET, 14–18 OTIS STREET, 30–32 OTIS STREET & 38 OTIS STREET





OTIS STREET

LEVEL E (2ND FLOOR) LOWER ELEVATION = 51.80UPPER ELEVATION = 61.20

2



APN

LEGEND ASSESSOR'S PARCEL NUMBER LOT LINE

"B"◀

FINAL MAP 10606

A 4 LOT VERTICAL SUBDIVISION AND 429 MIXED-USE CONDOMINIUM PROJECT BEING A MERGER AND SUBDIVISION OF THE CERTAIN REAL PROPERTY DESCRIBED IN THOSE CERTAIN GRANT DEEDS RECORDED APRIL 6, 2018 IN DOCUMENT NO. 2018-K598496, APRIL 25, 2018 IN DOCUMENT NO. 2018-K607021, JULY 19, 2018 IN DOCUMENT NO. 2018-K641246 AND SEPTEMBER 12, 2018 IN DOCUMENT NO. 2018-K672232 OFFICIAL RECORDS

BEING A PORTION OF MISSION BLOCK 13

CITY AND COUNTY OF SAN FRANCISCO, STATE OF CALIFORNIA

MARTIN M. RON ASSOCIATES, INC. Land Surveyors 859 Harrison Street, Suite 200 San Francisco SCALE 1"=20' California SHEET 10 OF 12

1"=20' GRAPHIC SCALE

20

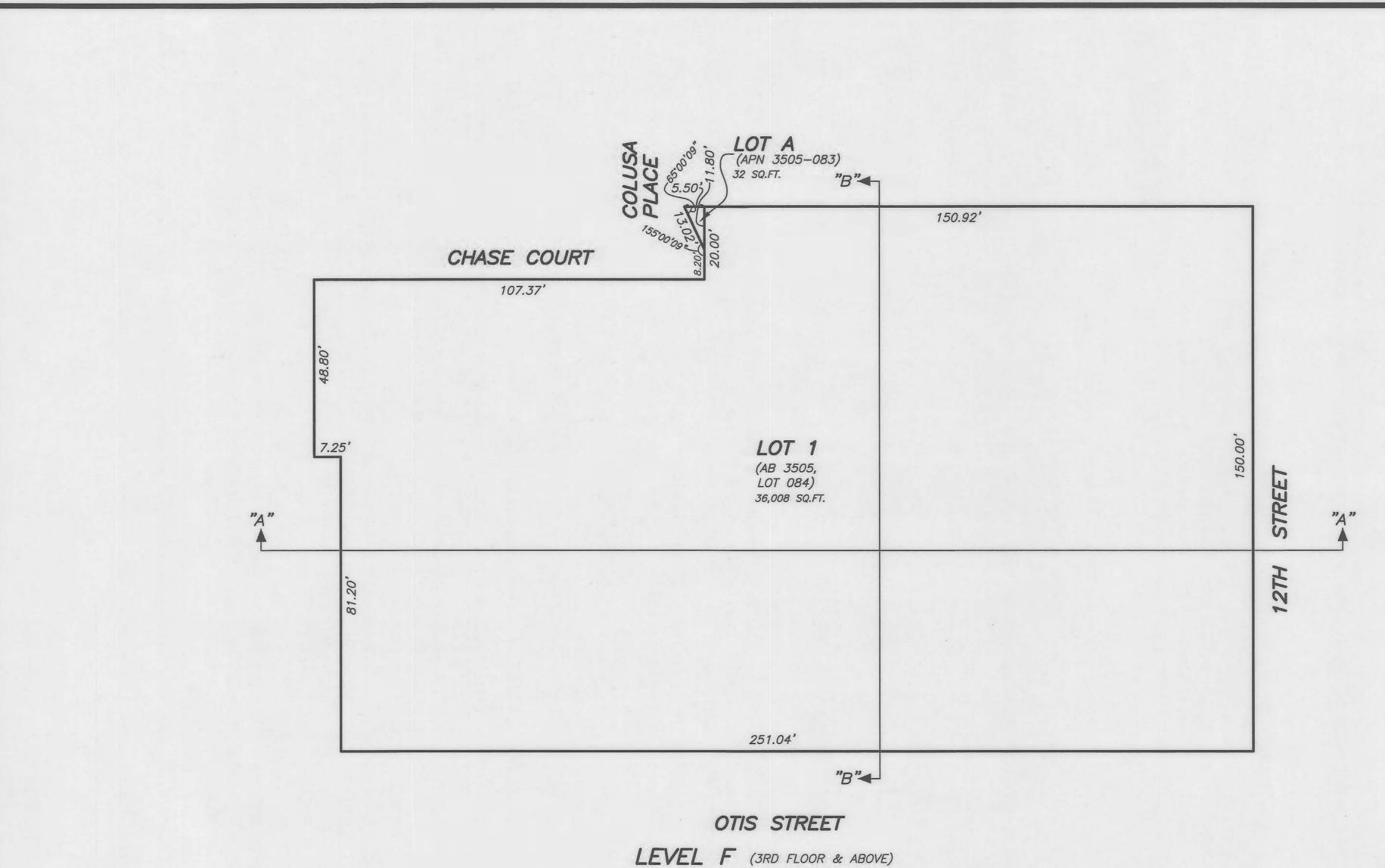
40

10

MAY 2021

APN 3505-010, APN 3505-012, APN 3505-013, APN 3505-016 & APN 3505-018 74 12TH STREET, 98 12TH STREET, 14–18 OTIS STREET, 30–32 OTIS STREET & 38 OTIS STREET





LOWER ELEVATION = 61.20UPPER ELEVATION = INFINITY ABOVE

FINAL MAP 10606

A 4 LOT VERTICAL SUBDIVISION AND 429 MIXED-USE CONDOMINIUM PROJECT BEING A MERGER AND SUBDIVISION OF THE CERTAIN REAL PROPERTY DESCRIBED IN THOSE CERTAIN GRANT DEEDS RECORDED APRIL 6, 2018 IN DOCUMENT NO. 2018-K598496, APRIL 25, 2018 IN DOCUMENT NO. 2018-K607021, JULY 19, 2018 IN DOCUMENT NO. 2018-K641246 AND SEPTEMBER 12, 2018 IN DOCUMENT NO. 2018-K672232 OFFICIAL RECORDS

BEING A PORTION OF MISSION BLOCK 13

CITY AND COUNTY OF SAN FRANCISCO, STATE OF CALIFORNIA

MARTIN M. RON ASSOCIATES, INC. Land Surveyors 859 Harrison Street, Suite 200 San Francisco SCALE 1"=20' California SHEET 11 OF 12

1"=20' GRAPHIC SCALE

40

10 20

0

MAY 2021

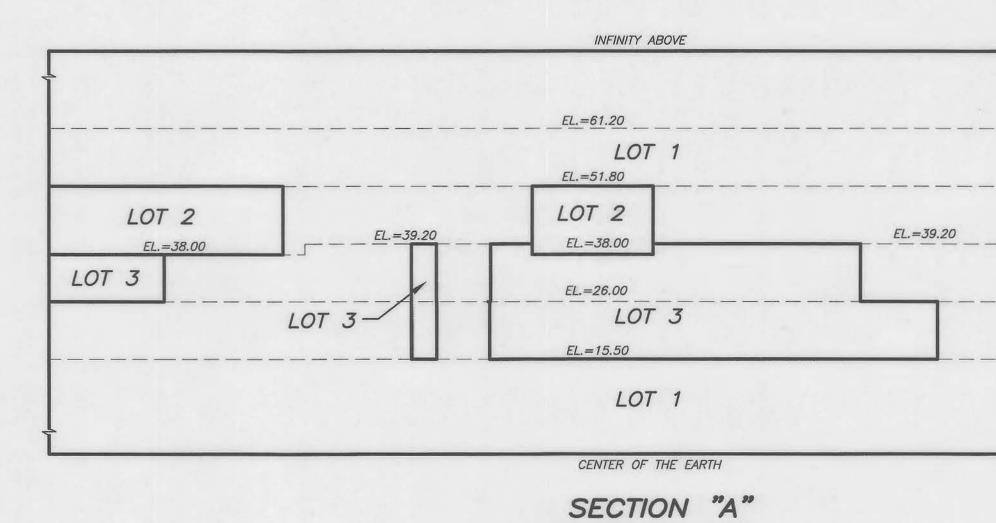
74 12TH STREET, 98 12TH STREET, 14–18 OTIS STREET, 30–32 OTIS STREET & 38 OTIS STREET APN 3505-010, APN 3505-012, APN 3505-013, APN 3505-016 & APN 3505-018

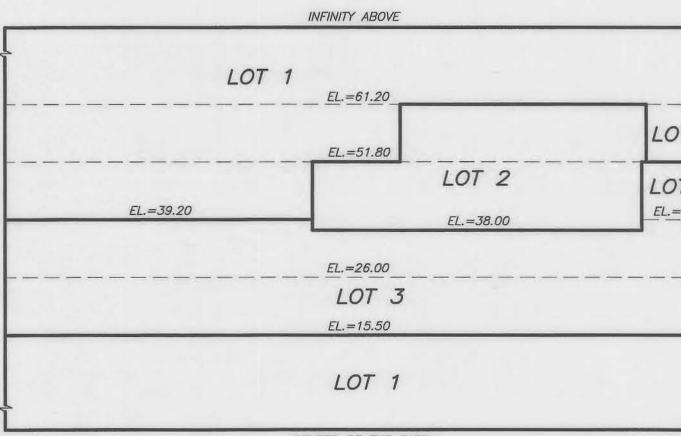


LEGEND APN ASSESSOR'S PARCEL NUMBER

LOT LINE





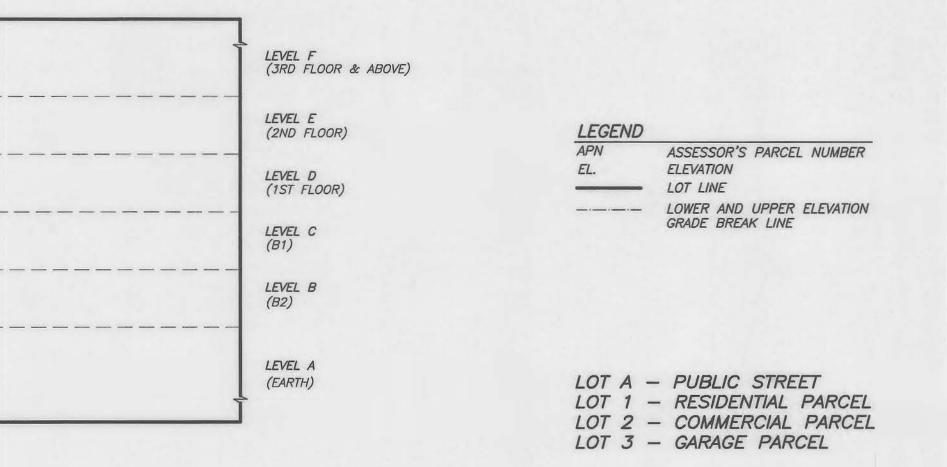


CENTER OF THE EARTH

SECTION "B"

S-8956_FM.DWG

1



		Γ		4	REA, SQUARE FOOTAGE	E
			LOT A	LOT 1	LOT 2	LOT 3
		LEVEL	APN 3505-083	APN 3505-084	APN 3505-085	APN 3505-086
		A	32 SQ.FT.	36,008 SQ.FT.		
LEVEL F		В	32 SQ.FT.	12,211 SQ.FT.		23,797 SQ.FT.
(3RD FLOOR & ABOVE)		C	32 SQ.FT.	13,123 SQ.FT.		22,885 SQ.FT.
		D	32 SQ.FT.	14,549 SQ.FT.	19,542 SQ.FT.	1,917 SQ.FT.
		E	32 SQ.FT.	31,376 SQ.FT.	4,002 SQ.FT.	630 SQ.FT.
LEVEL E (2ND FLOOR)		F	32 SQ.FT.	36,008 SQ.FT.		
(ZND TEOON)		TOTAL	192 SQ.FT.	143,275 SQ.FT.	23,544 SQ.FT.	49,229 SQ.FT.
(1ST FLOOR) LEVEL C (B1) LEVEL B (B2)				A 4 LO	L MAP 10	
LEVEL A (EARTH)			BEING	A MERGER AND SUE DESCRIBED IN THOS APRIL 6, 2018 IN APRIL 25, 2018 IN JULY 19, 2018 IN I SEPTEMBER 12, 2010	E CERTAIN GRANT DE I DOCUMENT NO. 20 N DOCUMENT NO. 20 DOCUMENT NO. 2018 8 IN DOCUMENT NO.	RTAIN REAL PROPERT EEDS RECORDED 18–K598496, 018–K607021, 8–K641246 AND
			BEING	A MERGER AND SUE DESCRIBED IN THOS APRIL 6, 2018 IN APRIL 25, 2018 IN JULY 19, 2018 IN I SEPTEMBER 12, 2010 C	BDIVISION OF THE CE E CERTAIN GRANT DE I DOCUMENT NO. 20 N DOCUMENT NO. 20 DOCUMENT NO. 2018 B IN DOCUMENT NO. DFFICIAL RECORDS	RTAIN REAL PROPERT EEDS RECORDED 18–K598496, 018–K607021, 8–K641246 AND 2018–K672232
			BEING	A MERGER AND SUE DESCRIBED IN THOS APRIL 6, 2018 IN APRIL 25, 2018 IN JULY 19, 2018 IN I SEPTEMBER 12, 2010 C	BDIVISION OF THE CE E CERTAIN GRANT DE I DOCUMENT NO. 20 N DOCUMENT NO. 20 DOCUMENT NO. 2018 B IN DOCUMENT NO.	RTAIN REAL PROPERT EEDS RECORDED 18–K598496, 018–K607021, 8–K641246 AND 2018–K672232
				A MERGER AND SUE DESCRIBED IN THOS APRIL 6, 2018 IN APRIL 25, 2018 IN JULY 19, 2018 IN I SEPTEMBER 12, 2010 C	BDIVISION OF THE CE E CERTAIN GRANT DE I DOCUMENT NO. 20 N DOCUMENT NO. 20 DOCUMENT NO. 2018 B IN DOCUMENT NO. OFFICIAL RECORDS RTION OF MISSION BL	RTAIN REAL PROPERT EEDS RECORDED 18-K598496, 018-K607021, 1-K641246 AND 2018-K672232
LEVEL A (EARTH)	0 10 20 1"=20'	40	C	A MERGER AND SUE DESCRIBED IN THOS APRIL 6, 2018 IN APRIL 25, 2018 IN JULY 19, 2018 IN I SEPTEMBER 12, 2013 C BEING A POR TTY AND COUNTY OF MARTIN M. I La 859 Har San Fra	CENTRIN OF THE CENTRIN GRANT DE CERTAIN GRANT DE DOCUMENT NO. 20 DOCUMENT NO. 20 DOCUMENT NO. 2018 B IN DOCUMENT NO. 2018 B IN DOCUMENT NO. 2018 B IN DOCUMENT NO. 2018 COCUMENT	RTAIN REAL PROPERT EEDS RECORDED 18-K598496, 018-K607021, 2018-K672232 LOCK 13 ATE OF CALIFORNIA ATES, INC.

