

# PLANNING COMMISSION MOTION NO. 20925

**HEARING DATE: MAY 27, 2021** 

Record No.: 2021-000603CUA

Project Address: 5 Leland Avenue / 2400 Bay Shore Boulevard

NC-3 (Moderate-Scale Neighborhood Commercial District) Zoning District Zoning:

55-X Height and Bulk District

Visitacion Valley/Schlage Special Use District

Block/Lot: 6249 / 001 **Project Sponsor:** Quentin Platt

Equinox Botanicals, Inc.

530 Divisadero Street, Suite 226

San Francisco, CA 94117

Property Owner: Rasmi & Bahjeh Ziedan Revocable Trust

6955 Skyline Blvd Hillsborough, CA 94010

**Staff Contact:** Michael Christensen - (628) 652-7567

Michael.Christensen@sfgov.org

ADOPTING FINDINGS RELATING TO THE DENIAL OF A CONDITIONAL USE AUTHORIZATION PURSUANT TO PLANNING CODE SECTIONS 190(B), 202.2, 303, AND 712, REQUESTING THE ESTABLISHMENT OF A 2,198-SQUARE-FOOT CANNABIS RETAIL USE WITH NO ON-SITE SMOKING OR VAPORIZING OF CANNABIS PRODUCTS WITHIN THE GROUND FLOOR COMMERCIAL SPACE OF A TWO-STORY MIXED USE BUILDING LOCATED AT 5 LELAND AVENUE / 2400 BAY SHORE BOULEVARD, LOT 001 IN ASSESSOR'S BLOCK 6249, WITHIN THE NC-3 (NEIGHBORHOOD COMMERCIAL, MODERATE SCALE) ZONING DISTRICT, THE SCHLAGE LOCK SPECIAL USE DISTRICT, AND A 55-X HEIGHT AND BULK DISTRICT, AND ADOPTING FINDINGS UNDER THE CALIFORNIA ENVIRONMENTAL QUALITY ACT.

#### **PREAMBLE**

On January 12, 2021, Quentin Platt (hereinafter "Project Sponsor") filed Application No. 2021-000603CUA (hereinafter "Application") with the Planning Department (hereinafter "Department") for a Conditional Use Authorization to establish a 2,198-square-foot Cannabis Retail use (hereinafter "Project") within the ground floor commercial space of a two-story mixed use building located at 5 Leland Avenue / 2400 Bay Shore Blvd, Block 6249 Lot 001 (hereinafter "Project Site").

The Project is categorically exempt from the California Environmental Quality Act (CEQA) under Class 1 and Class 3 exemptions.

On May 13, 2021, the Commission conducted a duly noticed public hearing at a regularly scheduled meeting on Conditional Use Authorization Application No. 2021-000603CUA and continued the hearing to the May 27, 2021 hearing.

On May 27, 2021, the Commission conducted a duly noticed public hearing at a regularly scheduled meeting on Conditional Use Authorization Application No. 2021-000603CUA.

The Planning Department Commission Secretary is the Custodian of Records; the File for Record No. 2021-000603CUA is located at 49 South Van Ness Avenue, Suite 1400, San Francisco, California.

The Commission has heard and considered the testimony presented to it at the public hearing and has further considered written materials and oral testimony presented on behalf of the applicant, Department staff, and other interested parties.

**MOVED,** that the Commission hereby DENIES the Conditional Use Authorization as requested in Application No. 2021-000603CUA, based on the following findings:

#### **FINDINGS**

Having reviewed the materials identified in the preamble above, and having heard all testimony and arguments, this Commission finds, concludes, and determines as follows:

- 1. The above recitals are accurate and constitute findings of this Commission.
- **2. Project Description.** The Project includes the establishment of a 2,198-square-foot Cannabis Retail Use with no on-site smoking or vaporizing of cannabis products, within the ground floor commercial space of a two-story mixed-use building located at 5 Leland Ave and 2400 Bay Shore Blvd. The Project includes the merger of two existing storefronts to create the new 2,198-square-foot space.
- 3. Site Description and Present Use. The project site is occupied by a two-story mixed-use building of approximately 18,000 square feet. The ground floor tenant spaces are currently vacant and were last occupied by two separate retail uses, dba "Golden 123 Zone" and "Shun Lee Market," both of which were small neighborhood convenience stores. The second floor contains ten residential units and one guest unit.
- **4. Surrounding Properties and Neighborhood.** The subject property is located at the western corner of Leland Avenue and Bayshore Boulevard. The property is within the Visitacion Valley Invest in Neighborhoods (IIN) Initiative Area. This corridor was rezoned during the Visitacion Valley planning process. The building is located within the Neighborhood Commercial, Moderate Scale (NC-3) Zoning District.



The NC-3 Zoning District is intended to offer a wide variety of comparison and specialty goods and services to a population greater than the immediate neighborhood, additionally providing convenience goods and services to the surrounding neighborhoods. The NC-3 Zoning District is a linear district located along a heavily trafficked thoroughfare (Bayshore Boulevard) that also serves as a major transit route. NC-3 Zoning Districts include some of the longest linear commercial streets in the City, with this one having continuous commercial (and some industrial development) for many blocks. Large-scale lots and buildings and wide streets distinguish the district from smaller-scaled commercial streets, although the District includes small as well as moderately scaled lots. Buildings typically range in height from two to four stories with occasional taller structures. The building standards in this district permit moderately large commercial uses and buildings. A diversified commercial environment is encouraged for the NC-3 District, and a wide variety of uses are permitted with special emphasis on neighborhood-serving businesses. Eating and drinking, entertainment, financial service and certain auto uses generally are permitted with certain limitations at the first and second stories. Other retail businesses, personal services, and offices are permitted at all stories of new buildings. Limited storage and administrative service activities are permitted with some restrictions.

The vicinity of 2400 Bayshore Boulevard/5 Leland Avenue contains medical uses including North East Medical Services and Visitacion Valley Pharmacy within two blocks. Other uses within the subject block include dwellings, vacant storefronts, banks, grocery markets, food uses, nail salon, cleaners, mobile phone retail store, post office, church, auto service centers, and a large future development site (Schlage Lock) across the street.

The Project Site is well-served by transit, with major buses running along Bayshore Boulevard, and crosstown and local-serving buses nearby. Given the area's accessibility to the City's transit network, parking is not required. The Project Site is located within one-quarter-mile of MUNI lines KT, 9R, 9, 8AX, 8BX, 8, and 56, within 0.6-miles of the regional-serving Caltrain Bayshore Station (which will be 0.2-miles when streets are developed on the Schlage Lock site, e.g. Visitacion Avenue extension to Tunnel Avenue), and within 3-miles of two regional-serving BART stations (Glen Park and Balboa Park). The General Plan includes Transit Preferential Streets: Bayshore Blvd is Transit Important and Visitacion Ave is Transit Oriented. There is metered parking on Leland Ave and Desmond Street with hours of 9am-6pm Mon-Sat and 12-6pm Sun. Two public parking garages are located within approximately one block. There is a bike lane along Bayshore Boulevard and nearby access to U.S. Highway 101.

- **5. Public Outreach and Comments.** The Project Sponsor conducted a community meeting with members of the public on April 21, 2021, and an additional outreach event is planned for May 8, 2021. The Department has received 80 comments expressing support for the Project and a total of 547 emails, form responses, and voicemails expressing opposition to the Project.
  - Letters in support of the Project cited support for the project team, support for the decriminalization of cannabis and inclusion of the industry in the neighborhood, and support for the addition of a second storefront in the area.
  - Letters in opposition to the Project stated that one storefront already exists at 2442 Bay Shore Blvd and that no additional outlets are needed, concern for youth access to cannabis products, concern that the storefront would preclude other vacant storefronts in the area from being used for certain business types such as childcare centers or after-school programs,



and opposition to the dispensary opening within 600' of 2442 Bay Shore Blvd. Additionally, the majority of comments in opposition cited opposition to an 'MCD' use, reflecting a continuation of the opposition to the Project when it was first proposed in 2016 as a Medical Cannabis Dispensary.

- **6. Planning Code Compliance.** The Commission finds that the Project is consistent with the relevant provisions of the Planning Code in the following manner:
  - A. Use. Planning Code Section 712 requires a Conditional Use Authorization to operate a Cannabis Retail use in the NC-3 Zoning District.
    - The Project is requesting Conditional Use Authorization for the establishment of a Cannabis Retail use, in compliance with this Section.
  - **B.** Use Size. Within the NC-3 Zoning District, the Planning Code principally permits individual Non-Residential Uses at up to 5,999 square feet.
    - The Project would provide a 2,198-square-foot (sq ft) Cannabis Retail use which is compliant with this requirement.
  - C. 600-Foot Buffer Rule: Planning Code Section 202.2(a)(5)(B) states that the parcel containing the Cannabis Retail Use shall not be located within a 600-foot radius of a parcel containing an existing public or private School or within a 600-foot radius of a parcel for which a valid permit from the City's Office of Cannabis for a Cannabis Retailer or a Medicinal Cannabis Retailer has been issued. There shall be no minimum radius from a Cannabis Retail Use to an existing day care center or youth center unless a State licensing authority specifies a minimum radius. Additionally, Planning Code Section 190(b) provides that locations where Medical Cannabis Dispensaries were proposed prior to July 20, 2017 and that never received a formal approval of the proposed Medical Cannabis Dispensary use prior to January 5, 2018 (when the City's regulations implementing adult use cannabis and establishing the 600-foot rule were established) are eligible for an exemption from the 600' buffer between Cannabis Retail storefronts and other Cannabis Retail Storefronts or Medical Cannabis Dispensaries, but does not provide any exemption from the 600-foot buffer from Schools. Additionally, the Section provides that such establishments may apply for a Cannabis Retail use, rather than Medical Cannabis Dispensary.

The subject parcel is not located within a 600-foot radius of a parcel containing an existing private or public school. The subject parcel is located within 600-feet of 2442 Bay Shore Blvd, which contains a Medical Cannabis Dispensary use operating with temporary authorization to conduct adult use sales pending conversion to Cannabis Retail under Section 190(a) of the Planning Code. The approval of this application would not preclude the conversion of 2442 Bay Shore Blvd to Cannabis Retail. This application qualifies for the exemption from the 600-foot rule under Section 190(b) and thus is compliant with the 600-foot rule

**D.** Hours of Operation. The NC-3 Zoning District sets no limits on hours of operation for any uses. State law limits hours of operation for Cannabis Retailers to between 6am and 10pm.



The Project is required under State law to cease operation between 10pm and 6am.

E. Street Frontage in Mixed Use Districts. Section 145.1 of the Planning Code requires that within Mixed Use Districts space for active uses shall be provided within the first 25 feet of building depth on the ground floor and 15 feet on floors above from any facade facing a street at least 30 feet in width. In addition, the floors of street-fronting interior spaces housing non-residential active uses and lobbies shall be as close as possible to the level of the adjacent sidewalk at the principal entrance to these spaces. Frontages with active uses that must be fenestrated with transparent windows and doorways for no less than 60 percent of the street frontage at the ground level and allow visibility to the inside of the building. The use of dark or mirrored glass shall not count towards the required transparent area. Any decorative railings or grillwork, other than wire mesh, which is placed in front of or behind ground floor windows, shall be at least 75 percent open to perpendicular view. Rolling or sliding security gates shall consist of open grillwork rather than solid material, so as to provide visual interest to pedestrians when the gates are closed, and to permit light to pass through mostly unobstructed. Gates, when both open and folded or rolled as well as the gate mechanism, shall be recessed within, or laid flush with, the building facade.

The subject commercial space complies with this requirement. No significant modification to the front façade was proposed, and the interior changes do not impact compliance with this Section.

- **7. Conditional Use Findings.** Planning Code Section 303 establishes criteria for the Planning Commission to consider when reviewing applications for Conditional Use authorization. On balance, the project complies with said criteria in that:
  - A. The proposed new uses and building, at the size and intensity contemplated and at the proposed location, will provide a development that is necessary or desirable, and compatible with, the neighborhood or the community.
    - The Project would provide a retail outlet that is typically required to be at least 600' from other outlets providing the same product (cannabis). While afforded an exemption from this requirement under the Planning Code Section 190(b), the location of the proposed Project is in such close vicinity to an existing cannabis storefront (2442 Bay Shore Blvd, less than 100-feet from the site) and is not considered to be necessary or desirable for this neighborhood. The immediate neighborhood is also served by an existing cannabis retailer. Additionally, by occupying two existing storefronts, located at a key corner gateway to the Leland Avenue neighborhood, the Project could preclude other uses at this site or near this site, which would be more desirable, such as after-school programs, day cares, or other types of retail services. As such, the use is neither necessary nor desirable at the proposed location.
  - B. The proposed project will not be detrimental to the health, safety, convenience or general welfare of persons residing or working in the vicinity. There are no features of the project that could be detrimental to the health, safety or convenience of those residing or working the area, in that:
    - (1) Nature of proposed site, including its size and shape, and the proposed size, shape and arrangement of structures;

The height and bulk of the existing building would remain the same and would not alter the



- existing appearance or character of the project vicinity. The proposed work would not affect the building envelope.
- (2) The accessibility and traffic patterns for persons and vehicles, the type and volume of such traffic, and the adequacy of proposed off-street parking and loading;
  - The Planning Code does not require parking for any uses.
- (3) The safeguards afforded to prevent noxious or offensive emissions such as noise, glare, dust and odor:
  - The proposed use does not propose on-site smoking or vaporizing of cannabis products. Even so, an odor mitigation plan will be submitted to the Office of Cannabis for review by the Department of Public Health prior to any license approval. Thus, adequate safeguards against odor are provided. The proposed use has no issues with noise or glare.
- (4) Treatment given, as appropriate, to such aspects as landscaping, screening, open spaces, parking and loading areas, service areas, lighting and signs;
  - No changes to landscaping, screening, open spaces, parking and loading areas, or lighting are proposed. Signage will be reviewed under a sign permit for compliance with the Sign Ordinance.
- C. That the use as proposed will comply with the applicable provisions of the Planning Code and will not adversely affect the General Plan.
  - The Project complies with all relevant requirements and standards of the Planning Code, except for the required Findings for Approval of Section 303 as noted herein. The Project is not consistent with the objectives and policies of the General Plan as detailed below.
- D. That use or feature as proposed will provide development that is in conformity with the stated purpose of the applicable Use District.
  - The proposed project is not consistent with the stated purposed of NC-3 Zoning District in that the intended use would not further the goal to "offer a wide variety of comparison and specialty goods and services" because it would concentrate two cannabis storefronts within the same block, thus decreasing the variety of goods and services offered in the immediate neighborhood.
- **8.** Additional Conditional Use Findings for Cannabis Retail. Planning Code Section 303(w) outlines additional findings for the Commission when reviewing proposals for new Cannabis Retail establishments. The Commission shall consider "the geographic distribution of Cannabis Retail Uses throughout the City, the concentration of Cannabis Retail and Medical Cannabis Dispensary Uses within the general proximity of the proposed Cannabis Retail Use, the balance of other goods and services available within the general proximity of the proposed Cannabis Retail Use, any increase in youth access and exposure to cannabis at nearby facilities that primarily serve youth, and any proposed measures to counterbalance any such increase."



In the December 2019 report titled "Cannabis in San Francisco: A Review Following Adult Use Legalization," the City Controller's Office identified the Mission and South of Market Neighborhoods as more concentrated with Cannabis Retail uses in comparison to the balance of San Francisco. The approval of this application would contribute to the balance and even distribution of Cannabis Retail uses in the City by providing an additional outlet in the far southeast of the City. This will reduce the need for customers to travel to other neighborhoods in the City for purchase cannabis products for medical or general use.

The closest approved Cannabis storefront is located at 2442 Bay Shore Blvd, approximately 68 feet from the Project Site. This site is a Medical Cannabis Dispensary with temporary authorization to conduct adult use sales while being converted to a Cannabis Retailer. The second closest Cannabis storefront is located at 3015 San Bruno Avenue, approximately 4,600 feet from the Project Site. Since an existing cannabis storefront is located on the same block face, the proposed Project is not necessary to provide access to cannabis products for the neighborhood.

There were no sensitive uses found within 600, so the impact on youth exposure from this approval is minimal.

**9. General Plan Compliance.** The Project is, on balance, not consistent with the following Objectives and Policies of the General Plan:

#### **COMMERCE AND INDUSTRY ELEMENT**

#### Objectives and Policies

#### **OBJECTIVE 2**

MAINTAIN AND ENHANCE A SOUND AND DIVERSE ECONOMIC BASE AND FISCAL STRUCTURE FOR THE CITY.

#### Policy 2.1:

Seek to retain existing commercial and industrial activity and to attract new such activity to the city.

#### **OBJECTIVE 3:**

PROVIDE EXPANDED EMPLOYMENT OPPORTUNITIES FOR CITY RESIDENTS, PARTICULARLY THE UNEMPLOYED AND ECONOMICALLY DISADVANTAGED.

#### Policy 3.1:

Promote the attraction, retention and expansion of commercial and industrial firms which provide employment improvement opportunities for unskilled and semi-skilled workers.

#### Policy 3.2:

Promote measures designed to increase the number of San Francisco jobs held by San Francisco residents.



#### **OBJECTIVE 4**

IMPROVE THE VIABILITY OF EXISTING INDUSTRY IN THE CITY AND THE ATTRACTIVENESS OF THE CITY AS A LOCATION FOR NEW INDUSTRY.

#### Policy 4.8:

Provide for the adequate security of employees and property.

#### **OBJECTIVE 6**

MAINTAIN AND STRENGTHEN VIABLE NEIGHBORHOOD COMMERCIAL AREAS EASILY ACCESSIBLE TO CITY RESIDENTS.

#### Policy 6.1

Ensure and encourage the retention and provision of neighborhood-serving goods and services in the city's neighborhood commercial districts, while recognizing and encouraging diversity among the districts.

Objective 6, Policy 6.1 of the Commerce and Industry Element of the General Plan establishes guidelines for all uses in the City. Such guidelines include:

- The use should contribute to the variety of uses in the district and avoid an undesirable concentration of one type of use in a certain location. In low-intensity districts, a balanced mix of various neighborhood-serving uses, with no concentration of a particular use, is desirable. In higher-intensity districts with a special orientation to one type of use (such as antique stores), clustering of such specialty uses may be appropriate. However, one type of use should not occupy an entire block frontage.
- In small-scale districts with limited amounts of commercial space, priority should be given to retail stores and services which primarily serve the needs of nearby residents. Larger-scale districts may include some larger or more specialized uses which serve a broader citywide or regional clientele in addition to convenience-oriented businesses. However, no district should include so many specialty stores that space is not available for businesses which serve the needs of nearby residents. The appropriate size of an individual use may vary depending on the type of merchandise or service offered and the volume or intensity of customer activity it generates.

The Commission finds that the proposed use is not consistent with these guidelines, in that it would create an undue concentration of Cannabis Retail uses on the subject block, limiting the availability of commercial space for stores and services which primarily serve the needs of nearby residents.

- **10. Planning Code Section 101.1(b)** establishes eight priority-planning policies and requires review of permits for consistency with said policies. On balance, the project complies with said policies in that:
  - A. That existing neighborhood-serving retail uses be preserved and enhanced and future opportunities for resident employment in and ownership of such businesses be enhanced.

The Project site will provide a new retail tenant and new use for the neighborhood. The addition of



this business will enhance foot traffic to the benefit neighboring businesses. Cannabis is one of the fastest growing job categories in the country and one of the few retail uses that is burgeoning even in the face of e-commerce.

B. That existing housing and neighborhood character be conserved and protected in order to preserve the cultural and economic diversity of our neighborhoods.

No housing is impacted by the Project. The building exterior is maintained, preserving neighborhood character.

C. That the City's supply of affordable housing be preserved and enhanced,

The Project has no effect on housing and does not convert housing to a non-residential use.

D. That commuter traffic not impede MUNI transit service or overburden our streets or neighborhood parking.

The Project site is extremely well-served by transit. It is presumable that the employees would commute by transit thereby mitigating possible effects on street parking.

E. That a diverse economic base be maintained by protecting our industrial and service sectors from displacement due to commercial office development, and that future opportunities for resident employment and ownership in these sectors be enhanced.

There is no commercial office development associated with the proposed project and there would be no displacement of any existing industrial or service businesses in the area. The Project would unduly concentrate Cannabis Retail uses in the Visitacion Valley neighborhood, which is contrary to the intent to maintain a diverse economic base.

F. That the City achieve the greatest possible preparedness to protect against injury and loss of life in an earthquake.

Any construction associated with Project will be designed and will be constructed to conform to the structural and seismic safety requirements of the Building Code. This proposal will not impact the property's ability to withstand an earthquake.

G. That landmarks and historic buildings be preserved.

Currently, the Project Site does not contain any City Landmarks or historic buildings.

H. That our parks and open space and their access to sunlight and vistas be protected from development.

The Project will have no negative impact on existing parks and open spaces. The Project does not have an impact on open spaces.

11. The Project is not consistent with and would not promote the general and specific purposes of the Code



provided under Section 101.1(b) in that, as designed, the Project would not contribute to the character and stability of the neighborhood and would not constitute a beneficial development.

**12.** The Commission hereby finds that approval of the Conditional Use Authorization would <u>not</u> promote the health, safety and welfare of the City.



#### **DECISION**

That based upon the Record, the submissions by the Applicant, the staff of the Department and other interested parties, the oral testimony presented to this Commission at the public hearings, and all other written materials submitted by all parties, the Commission hereby **DENIES Conditional Use Authorization Application No. 2021-000603CUA**, as proposed per the plans dated May 4, 2021, and stamped "EXHIBIT B", which is incorporated herein by reference as though fully set forth.

**APPEAL AND EFFECTIVE DATE OF MOTION:** Any aggrieved person may appeal this Conditional Use Authorization to the Board of Supervisors within thirty (30) days after the date of this Motion. The effective date of this Motion shall be the date of this Motion if not appealed (after the 30-day period has expired) OR the date of the decision of the Board of Supervisors if appealed to the Board of Supervisors. For further information, please contact the Board of Supervisors at (415) 554-5184, City Hall, Room 244, 1 Dr. Carlton B. Goodlett Place, San Francisco, CA 94102.

Protest of Fee or Exaction: You may protest any fee or exaction subject to Government Code Section 66000 that is imposed as a condition of approval by following the procedures set forth in Government Code Section 66020. The protest must satisfy the requirements of Government Code Section 66020(a) and must be filed within 90 days of the date of the first approval or conditional approval of the development referencing the challenged fee or exaction. For purposes of Government Code Section 66020, the date of imposition of the fee shall be the date of the earliest discretionary approval by the City of the subject development.

If the City has not previously given Notice of an earlier discretionary approval of the project, the Planning Commission's adoption of this Motion, Resolution, Discretionary Review Action or the Zoning Administrator's Variance Decision Letter constitutes the approval or conditional approval of the development and the City hereby gives **NOTICE** that the 90-day protest period under Government Code Section 66020 has begun. If the City has already given Notice that the 90-day approval period has begun for the subject development, then this document does not re-commence the 90-day approval period.

I he aby certify that the Planning Commission ADOPTED the foregoing Motion on May 27, 2021.

Jonas P. Ionin

Commission Secretary

AYES: Chan, Fung, Imperial, Moore

NAYS: Tanner, Diamond, Koppel

ABSENT: None

ADOPTED: May 27, 2021



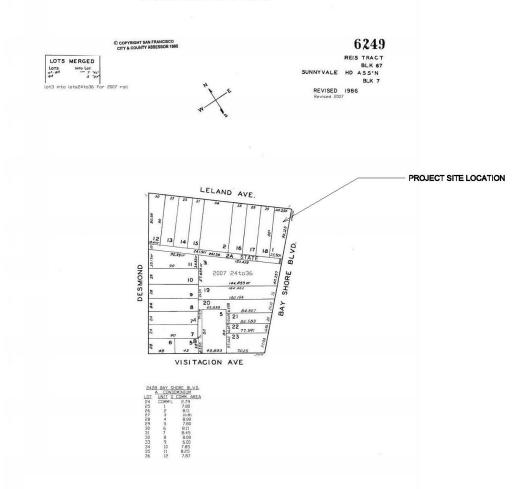


### **ABBREVIATIONS**

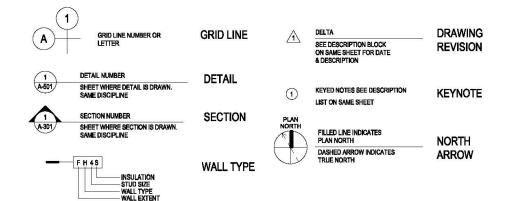
## JANITOR JUNCTION BOX JOINT TRENCH AT CENTER LINE LAB. LAM. LAVS. LB. LP. LS.D. LABORATORY LAMINATE LAVATORIES ANCHOR BOLT ASPHALTIC CONCRETE AIR CONDITIONING AIR CONDITIONING ACQUISTICAL TILE AREA DRAIN ADJUSTABLE ADDITIONAL ABOVE FINISH FLOOR AUTOMATIC FIRE SPRIN AGGREGATE ALUMINUM ANODIZED ASPHALT ASH TRAY MATERIAL MAXIMUM MACHINE BOLT MODIFIED BITUMEN ROOF MECHANICAL METAL MANUFACTURER MANHOLE MINIMUM MASONRY OPENING MACHINE SCREW MULLION MAT. MAX. M.B.R. M.B.R. MECH. MFR. M.H. MIN. M.O. M.S. MULL. B/ BD/ BITUM. BLDG. BLKG. BM. B.O.J. BOTT. B.U.R. BACK OF OR BOTTOM O BUILDING BLOCKING BEAM BOTTOM OF JOISTS BOTTOM BUILT-UP ROOF OBS. O.C. O.H. OPING OPIP. O.D. OPENING OPPOSITE OVERFLOW DRAIN CATCH BASKET OR CHALKBOARD CADMIUM PLATED CUP DISPENSER PUBLIC ADDRESS PANKE BAR PORTLAND CEMENT CONCRETE POWDER DRIVEN FASTENER PHILLIPS HEAD PLATE PLASTER PLASTIC LAMINATE PLYMOOD PANEL P.A. P.B. P.C.C. P.D.F. P.H. PL. PLAS. PLAS. LAM. PLY. POL POR POR POST. P.S.D. PT. P.T.D. P.V.C. PLYNOOD PANEL POLISHED PORCELAIN ENAMEL PRECAST POWDER SOAP DISPENSER POINT PAPER TOWEL DISPENSER POLYVINYL CHLORIDE CONTRACTOR CLEAN OUT TO GRADI COUNTERSUNK COLD WATER Q.T. QUARRY TILE DOUGLAS FIR DRINKING FOU R.A. RAD. R.C.P. R.D. REC. REINF. RES. R.H. RO. R.O. R.O. R.WL RESILIENT ROUND HEAD ROOM ROUGH ROUGH OPENING RIGHT OF WAY REDWOOD RAIN WATER LEADER EACH EXTERIOR INSULATING FINISH SYS EXPANSION JOINT ELECTRICAL ELEVATION, ELEVATOR ENCLOSURE ELECTRIC PANEL BOARD SEWER SEAT COVER DISPENS STORM DRAIN SECTION SQUARE FOOT / FEET S. C.D. SECT. S.F. S.D. SECT. S.F. SHT. SHTHG. SHVS. SIM. S. M.S. S.N.D. S.N.V. SPECS. STD. ST.STD. SHEET SHEATHING SHELVES SIMILAR SINK OR SKETCH FIRE ALARM FLAT BAR FIGERIQUAS FLOOR DRAIN FOUNDATION FIRE EXTINGUISHER CABINET FIRE EXTINGUISHER CABINET FIRE HODGAT OR FLAT HEAD FIRE HOSE CABINET FINISHED OPENING FACE OF GONCRETE FACE OF FIRE FACE OF FIRE FACE OF FIRE FACE OF HISH FACE OF MASONRY SINK OR SKETCH SHEET METAL SHEET METAL SHEET METAL SHEET METAL SKREW SANITARY MAPKIN DISPOS SANITARY MAPKIN VENDO SANITARY MAPKIN VENDO SHIT OF WALL SPECIFICATIONS SQUARE SANITARY SEWER STANDARD STEEL STORAGE STRUCTURAL STANIERS STANIERS STANIERS STEEL SUSPENDED T.C. T.D. T.D.D. TEL T.G.S. T.P. TR. TYP. T.W. GAUGE GALVANIZE(D) GALVANIZED IRON GLASS FIBER REINFOR GROUND OR GRADE GROSS SQUARE FEET GATE VALVE GATE VALVE IN CONCRETE BOX VITREOUS CLAY PIPE VERTICAL VESTIBULE VERTICAL GRAIN DOUGLAS FIR V.C.P. VERT. VEST. V.G.D.F WAINS WD. W.P. W.R. HOSE REEL CABINET HIGH STRENGTH BOLT W.S.

# **VIS VALLEY PARTNERS, LLC TENANT IMPROVEMENT**

#### ASSESSOR'S MAP



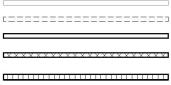
#### **DRAWING LEGEND**



#### **WALL LEGEND**

STRUCTURAL BEARING WALL

**EXISTING WALL TO REMAIN** EXISTING WALL TO BE DEMOLISHED NEW NON-RATED WALL NEW ONE HOUR FIRE RATED WALL



#### **PROJECT DATA**

PROJECT NAME: VIS VALLEY PARTNERS, LLC TENANT IMPROVEMENT

PROJECT DESCRIPTION: PROJECT DESCRIPTION:
INTERIOR TEMANT REMODEL AT GROUND FLOOR OF EXISTING 2 STORY MIXED
USE BUILDING. REMOVAL OF INTERIOR NON STRUCTURAL PARTITIONS,
CEILINGS AND DOORS, FULL INTERIOR REMODEL INCLUDING NEW WALLS,
CEILINGS AND DOORS, NEW ADA COMPLIANT RESTROOM, NEW BREAK ROOM
WITH NEW MILLWORK, ETC. INTERIOR BEARING WALL TO BE REPLACED WITH
NEW BEAM AND COLUMNS. EXTERIOR WORK INCLUDES REPLACEMENT WINDOWS TO MATCH EXISTING AND RESTORATION OF PARTIAL ELEVATION TO MATCH EXISTING ADJACENT WINDOWS, NEW EXTERIOR DOORS AND RELOCATION ON ONE EXTERIOR TO COMPLY WITH ADA REQUIREMENTS FOR

PROJECT LOCATION: 5-7 LELAND AVENUE + 2400 BAYSHORE BOULEVARD, SAN FRANCISCO, CA

BLOCK/LOT:

NC-3 MODERATE SCALE NEIGHBORHOOD COMMERCIAL DISTRICT 3

OCCUPANCY GROUP: EXISTING B - BUSINESS PROPOSED M - BUSINESS CANNABIS DISPENSARY

PROPOSED - VB SPRINKLERS:

CONSTRUCTION TYPE:

EXISTING - NONE PROPOSED - NONE

GOVERNING CODES: ALL WORK SHALL BE IN ACCORDANCE WITH ALL STATE AND LOCAL CODES, INCLUDING THE FOLLOWING: 2019 CALIFORNIA BUILDING CODE, INCLUDING SAN FRANCISCO 2019 CALIFORNIA PLUMBING CODE, INCLUDING SAN FRANCISCO 2019 CALIFORNIA MECHANICAL CODE, INCLUDING SAN FRANCISCO

AMMENDMENTS 2019 CALIFORNIA ELECTRICAL CODE, INCLUDING SAN FRANCISCO AMMENDMENTS

2019 CALIFORNIA ENERGY CODE, INCLUDING SAN FRANCISCO AMMENDMENTS 2019 CALIFORNIA GREEN BUILDING CODE, INCLUDING SAN FRANCISCO AMMENDMENTS 2019 CALIFORNIA FIRE CODE

AREA OF WORK: +/- 2198 SF

NUMBER OF FLOORS: EXISTING - 2 PROPOSED - 2 (NO CHANGE)

#### PROJECT DIRECTORY

BUILDING OWNER: RASMI N. ZEIDAN 6955 SKYLINE BOULEVARD HILLSBOROUGH,CA 94010

VIS VALLEY PARTNERS, LLC LUKE COLEMAN 7327 POCKET ROAD SACRAMENTO, CA 95831 415-936-3015

KYLE BRUNEL AIA 237 CLARA STREET SAN FRANCISCO, CA 94107


#### DRAWING INDEX

G-01 COVER SHEET G-03 PROPOSED RENDERINGS A-01 FLOOR PLANS, EXISTING AND NEW (AT AREA OF WORK)
A-02 ELEVATIONS, EXISTING AND NEW (AT AREA OF WORK)
A-03 ELEVATIONS, OVERALL BUILDING

#### **VICINITY MAP**

5-7 LELAND AVENUE + 2400 BAYSHORE BOULEVARD





237 CLARA STREET BAN FRANCISCO, CA 94167 415.562.4241



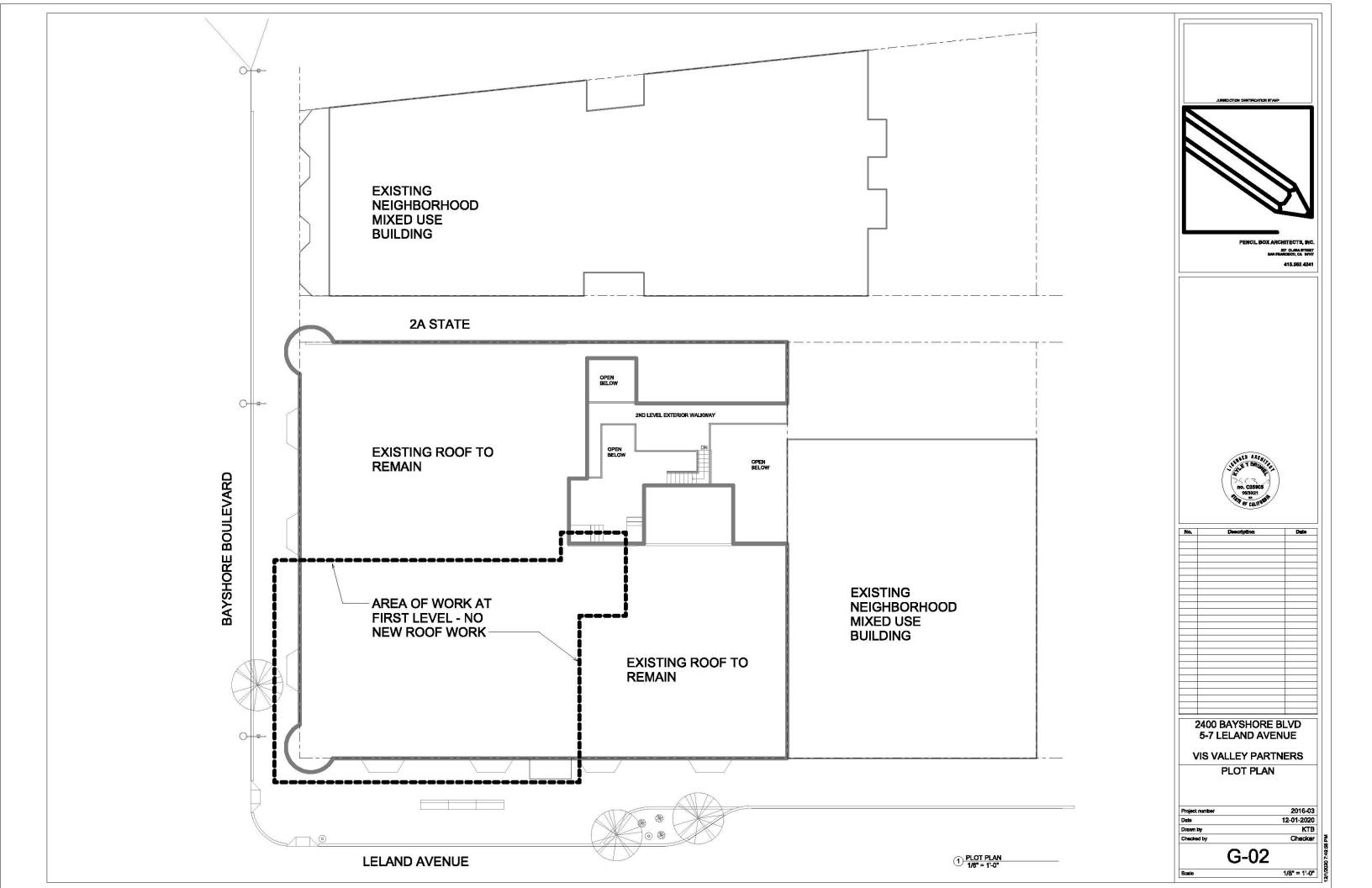
2400 BAYSHORE BLVD **5-7 LELAND AVENUE** 

**VIS VALLEY PARTNERS COVER SHEET** 

2016-03 12-01-2020 ктв Drawn by

G-01

As indicated





## **5 LELAND AVENUE / 2400 BAYSHORE BOULEVARD** SAN FRANCISCO, CA


**EXTERIOR RENDERING** PROPOSED





# **5 LELAND AVENUE / 2400 BAYSHORE BOULEVARD** SAN FRANCISCO, CA

INTERIOR RENDERINGS PROPOSED





No.	Description	Date
2400 BAYSHORE BLVD		

5-7 LELAND AVENUE

VIS VALLEY PARTNERS PROPOSED RENDERINGS

G-03

