OWNER'S STATEMENT THE UNDERSIGNED OWNERS ARE THE ONLY PARTIES HAVING RECORD TITLE INTEREST TO THE CONSENT, TO THE PREPARATION AND THE FILING OF THIS MAP COMPRISING OF THREE (3) SHEETS. BY OUR SIGNATURES HERETO WE HEREBY CONSENT TO THE PREPARATION AND RECORDATION OF SAID MAP AS SHOWN WITHIN THE DISTINCTIVE BORDER LINE. OWNER: 230 7th STREET, LLC, A DELAWARE LIMITED LIABILITY COMPANY HYUN SEAN SULLIVAN, MANAGER **OWNER'S ACKNOWLEDGMENT** A NOTARY PUBLIC OR OTHER OFFICER COMPLETING THIS CERTIFICATE VERIFIES ONLY THE IDENTITY OF THE INDIVIDUAL WHO SIGNED THE DOCUMENT TO WHICH THIS CERTIFICATE IS ATTACHED AND NOT THE TRUTHFULNESS, ACCURACY OR VALIDITY OF THAT DOCUMENT. STATE OF CALIFORNIA COUNTY OF San Francisco ON 10/21/2021 BEFORE ME, JASMINE Aluxin GARCIA A NOTARY PUBLIC, PERSONALLY APPEARED Hymn Stan Jullivan — WHO PROVED TO ME ON THE BASIS OF SATISFACTORY EVIDENCE TO BE THE PERSON(S)

WHOSE NAME(S) IS/ARE SUBSCRIBED TO THE WITHIN INSTRUMENT AND ACKNOWLEDGED TO ME THAT HE/SHE /THEY EXECUTED THE SAME IN HIS/HER/THEIR AUTHORIZED CAPACITY(IES) AND BY HIS/HER/THEIR SIGNATURE(S) ON THE INSTRUMENT THE PERSON(S), OR THE ENTITY UPON BEHALF OF WHICH THE PERSON(S) ACTED, EXECUTED THE INSTRUMENT. I CERTIFY UNDER PENALTY OF PERJURY UNDER THE LAWS OF THE STATE OF CALIFORNIA THAT THE FOREGOING PARAGRAPH IS TRUE AND CORRECT.

WITNESS MY HAND: SIGNATURE

(NOTE: SEAL OPTIONAL IF THE FOLLOWING INFORMATION IS COMPLETED)

NOTARY PUBLIC, STATE OF CA COMMISSION NO.: 2303304 MY COMMISSION EXPIRES: 8/29/2023

COUNTY OF PRINCIPAL PLACE OF BUSINESS: San Mateo

BENEFICIARY

MUFG UNIC	N BANK, N.A.	
SIGNED:	July	275
	50000 0	

PRINT NAME: JULIE JOJIC

BENEFICIARY'S ACKNOWLEDGMENT

A NOTARY PUBLIC OR OTHER OFFICER COMPLETING THIS CERTIFICATE VERIFIES ONLY THE IDENTITY OF THE INDIVIDUAL WHO SIGNED THE DOCUMENT TO WHICH THIS CERTIFICATE IS ATTACHED AND NOT THE TRUTHFULNESS, ACCURACY OR VALIDITY OF THAT DOCUMENT.

TITLE: OFFICER

BEFORE ME, JAMES L FYRRER

STATE OF CALIFORNIA COUNTY OF SAN DZEGO

ON 10-22-202

A NOTARY PUBLIC, PERSONALLY APPEARED JULZE JOJ2C

WHO PROVED TO ME ON THE BASIS OF SATISFACTORY EVIDENCE TO BE THE PERSON(S) WHOSE NAME(S) IS/ARE SUBSCRIBED TO THE WITHIN INSTRUMENT AND ACKNOWLEDGED TO ME THAT HE/SHE /THEY EXECUTED THE SAME IN HIS/HER/THEIR AUTHORIZED CAPACITY(IES) AND BY HIS/HER/THEIR SIGNATURE(S) ON THE INSTRUMENT THE PERSON(S), OR THE ENTITY UPON BEHALF OF WHICH THE PERSON(S) ACTED, EXECUTED THE INSTRUMENT. I CERTIFY UNDER PENALTY OF PERJURY UNDER THE LAWS OF THE STATE OF CALIFORNIA THAT THE FOREGOING PARAGRAPH IS TRUE AND CORRECT.

WITNESS MY HAND AND OFFICIAL SEAL

SIGNATURE (NOTE: SEAL OPTIONAL IF THE FOLLOWING INFORMATION IS COMPLETED)

NOTARY PUBLIC, STATE OF CA COMMISSION NO. 2247828

MY COMMISSION EXPIRES: 7.24.2022

COUNTY OF PRINCIPAL PLACE OF BUSINESS: SANDZEGO

SURVEYOR'S STATEMENT

THIS MAP WAS PREPARED BY ME OR UNDER MY DIRECTION AND IS BASED UPON A FIELD SURVEY IN CONFORMANCE WITH THE REQUIREMENTS OF THE SUBDIVISION MAP ACT AND LOCAL ORDINANCE AT THE REQUEST OF 230 7th STREET, LLC, A DELAWARE LIMITED LIABILITY COMPANY ON FEBRUARY 22, 2017. I HEREBY STATE THAT ALL THE MONUMENTS ARE OF THE CHARACTER AND OCCUPY THE POSITIONS INDICATED AND THAT THE MONUMENTS ARE SUFFICIENT TO ENABLE THE SURVEY TO BE RETRACED, AND THAT THIS FINAL MAP SUBSTANTIALLY CONFORMS TO THE CONDITIONALLY APPROVED TENTATIVE MAP

DANIEL J. WESTOVER, L.S. 7779

DATE

CITY AND COUNTY SURVEYOR'S STATEMENT

I HEREBY STATE THAT I HAVE EXAMINED THIS MAP; THAT THE SUBDIVISION AS SHOWN IS SUBSTANTIALLY THE SAME AS IT APPEARED ON THE TENTATIVE MAP. AND ANY APPROVED ALTERATIONS THEREOF; THAT ALL PROVISIONS OF THE CALIFORNIA SUBDIVISION MAP ACT AND ANY LOCAL ORDINANCE APPLICABLE AT THE TIME OF THE APPROVAL OF THE TENTATIVE MAP HAVE BEEN COMPLIED WITH; AND THAT I AM SATISFIED THIS MAP IS TECHNICALLY CORRECT.

JAMES M. RYAN L.S. 8630 CITY AND COUNTY OF SAN FRANCISCO

BY: for M. Ky

DATE: 10-27-2021

CLERK'S STATEMENT

I, ANGELA CALVILLO, CLERK OF THE BOARD OF SUPERVISORS OF THE CITY AND COUNTY OF SAN FRANCISCO, STATE OF CALIFORNIA, HEREBY STATE THAT SAID BOARD OF SUPERVISORS BY ITS MOTION NO. ADOPTED , 20

"FINAL MAP 10739".

IN TESTIMONY WHEREOF, I HAVE HEREUNTO SUBSCRIBED MY HAND AND CAUSED THE SEAL OF THE OFFICE TO BE AFFIXED.

BY:

CLERK OF THE BOARD OF SUPERVISORS CITY AND COUNTY OF SAN FRANCISCO STATE OF CALIFORNIA

RECORDER'S STATEMENT

FILED THIS	DAY OF	
AT	M. IN BOOK	OF
		_, AT THE

SIGNED





APPROVED THIS MAP ENTITLED

DATE:

,20 , FINAL MAPS AT PAGES REQUEST OF WESTOVER SURVEYING, INC.

COUNTY RECORDER

TAX STATEMENT

I. ANGELA CALVILLO. CLERK OF THE BOARD OF SUPERVISORS OF THE CITY AND COUNTY OF SAN FRANCISCO, STATE OF CALIFORNIA, DO HEREBY STATE THAT THE SUBDIVIDER HAS FILED A STATEMENT FROM THE TREASURER AND TAX COLLECTOR OF THE CITY AND COUNTY OF SAN FRANCISCO, SHOWING THAT ACCORDING TO THE RECORDS OF HIS OR HER OFFICE THERE ARE NO LIENS AGAINST THIS SUBDIVISION OR ANY PART THEREOF FOR UNPAID STATE, COUNTY, MUNICIPAL OR LOCAL TAXES. OR SPECIAL ASSESSMENTS COLLECTED AS TAXES.

DATED:

DAYOF

CLERK OF THE BOARD OF SUPERVISORS CITY AND COUNTY OF SAN FRANCISCO STATE OF CALIFORNIA

APPROVALS

THIS MAP IS APPROVED THIS 28th DAY OF October, 2021. 205635 BY ORDER NO.

CARLA SHORT INTERIM DIRECTOR OF PUBLIC WORKS, CITY AND COUNTY OF SAN FRANCISCO, STATE OF CALIFORNIA

APPROVED AS TO FORM

DAVID CHILL S-J. HERRERA, CITY ATTORNEY

DEPUTY CITY ATTORNEY

CITY AND COUNTY OF SAN FRANCISCO

BOARD OF SUPERVISOR'S APPROVAL

, 20 , THE BOARD OF SUPERVISOR'S ON OF THE CITY AND COUNTY OF SAN FRANCISCO, STATE OF CALIFORNIA APPROVED , A COPY OF WHICH IS ON FILE IN AND PASSED MOTION NO. THE OFFICE OF THE BOARD OF SUPERVISOR'S IN FILE NO.

FINAL MAP 10739

A 40 RESIDENTIAL AND 1 COMMERCIAL UNIT MIXED-USE CONDOMINIUM PROJECT

A SUBDIVISION OF THE REAL PROPERTY DESCRIBED IN GRANT DEED RECORDED JULY 31, 2018. AS DOCUMENT NUMBER 2018-K647075-00, ON FILE IN THE OFFICE OF THE CITY AND COUNTY RECORDER OF SAN FRANCISCO

BEING A PORTION OF 100 VARA BLOCK 408. CITY AND COUNTY OF SAN FRANCISCO CALIFORNIA SCALE: 1 INCH = 40 FEET NOV., 2021

WS	>
Westove	er
Surveyin	g

336 CLAREMONT BLVD. STE 1 SAN FRANCISCO, CA 94127 (415) 242-5400 www.westoversurveying.com

APN 3730-004

SHEET 1 OF 3 SHEETS 230 7TH STREET



CONDOMINIUM GENERAL NOTES

a) This map is the survey map portion of a condominium plan as described in California Civil Code Sections 4120 and 4285. This Condominium Project is limited to a maximum of forty (40) residential and one commercial (1) condominium units.

b) All ingress(es), egress(es), path(s) of travel, fire/emergency exit(s) and exiting components, exit pathway(s) and passageway(s), stairway(s), corridor(s), elevator(s), and common use accessible feature(s) and facilities such as restrooms that the Building Code requires for common use shall be held in common undivided interest.

c) Unless specified otherwise in the governing documents of a condominium homeowners' association, including its conditions, covenants, and restrictions, the homeowners association shall be responsible, in perpetuity, for the maintenance, repair, and replacement of:

(i) All general use common area improvements; and (ii) All fronting sidewalks, all permitted or unpermitted private encroachments and privately maintained street trees fronting the property, and any other obligation imposed on property owners fronting a public right-of-way pursuant to the Public Works Code or other applicable Municipal Codes.

d) In the event the areas identified in (c) (ii) are not properly maintained, repaired, and replaced according to the City requirements, each homeowner shall be responsible to the extent of his/her proportionate obligation to the homeowners' association for the maintenance, repair, and replacement of those areas. Failure to undertake such maintenance, repair, and replacement may result in City enforcement and abatement actions against the homeowners' association and/or the individual homeowners, which may include, but not be limited to imposition of a lien against the homeowner's property.

e) Approval of this map shall not be deemed approval of the design, location, size, density or use of any structure(s) or ancillary areas of the property associated with structures, new or existing, which have not been reviewed or approved by appropriate City agencies nor shall such approval constitute a waiver of the subdivider's obligation to abate any outstanding municipal code violations. Any structures constructed subsequent to approval of this Final Map shall comply with all relevant municipal codes, including but not limited to the planning, housing and building codes, in effect at the time of any application for required permits.

f) Bay windows, fire escapes and other encroachments (if any shown hereon, that exist, or that may be constructed) onto or over 7th Street and Langton Street are permitted through and are subject to the restrictions set forth in the Building Code and Planning Code of the City and County of San Francisco. This map does not convey any ownership interest in such encroachment areas to the condominium unit owner(s).

g) Significant encroachments, to the extent they were visible and observed, are noted hereon. However, it is acknowledged that other encroachments from/onto adjoining properties may exist or be constructed. It shall be the responsibility solely of the property owners involved to resolve any issues that may arise from any encroachments whether depicted hereon or not. This map does not purport to convey any ownership interest in an encroachment area to any property owner.

BASIS OF SURVEY

THE 7th STREET MONUMENT LINE WAS USED AS THE BASIS FOR THIS SURVEY AND THE SUBJECT LOT WAS ESTABLISHED PER [R1].

FIELD SURVEY COMPLETION STATEMENT

THE FIELD SURVEY AROUND THE BLOCK TO TIE IN MONUMENT MARKS WAS COMPLETED ON 01/21/2013 ON SURVEY {R5}. THE SURVEY OF THE SUBJECT LOT 1 WAS COMPLETED ON 09/30/2016. THE TAGS LS-7779 WERE SET ON OCT. 28, 2021.

ALL PHYSICAL DETAILS INCLUDING CITY AND PRIVATE MONUMENTATION SHOWN HEREON EXISTED AS OF THE FIELD SURVEY COMPLETION DATES SHOWN ABOVE, UNLESS OTHERWISE NOTED.

GENERAL NOTES

- 1. ALL ANGLES ARE 90 DEGREES UNLESS OTHERWISE NOTED.
- 2. ALL DISTANCES ARE MEASURED IN FEET AND DECIMALS THEREOF.
- ALL MEASURED VALUES ARE EQUAL TO RECORD VALUES SHOWN 3 ON ONE OR MORE OF THE REFERENCES UNLESS OTHERWISE NOTED.
- DIMENSIONS FROM PROPERTY LINES TO BUILDING CORNERS ARE 4. FOR INFORMATIONAL PURPOSES ONLY. THEY ARE NOT TO BE USED FOR RETRACEMENT OF THIS SURVEY.

NOTE:

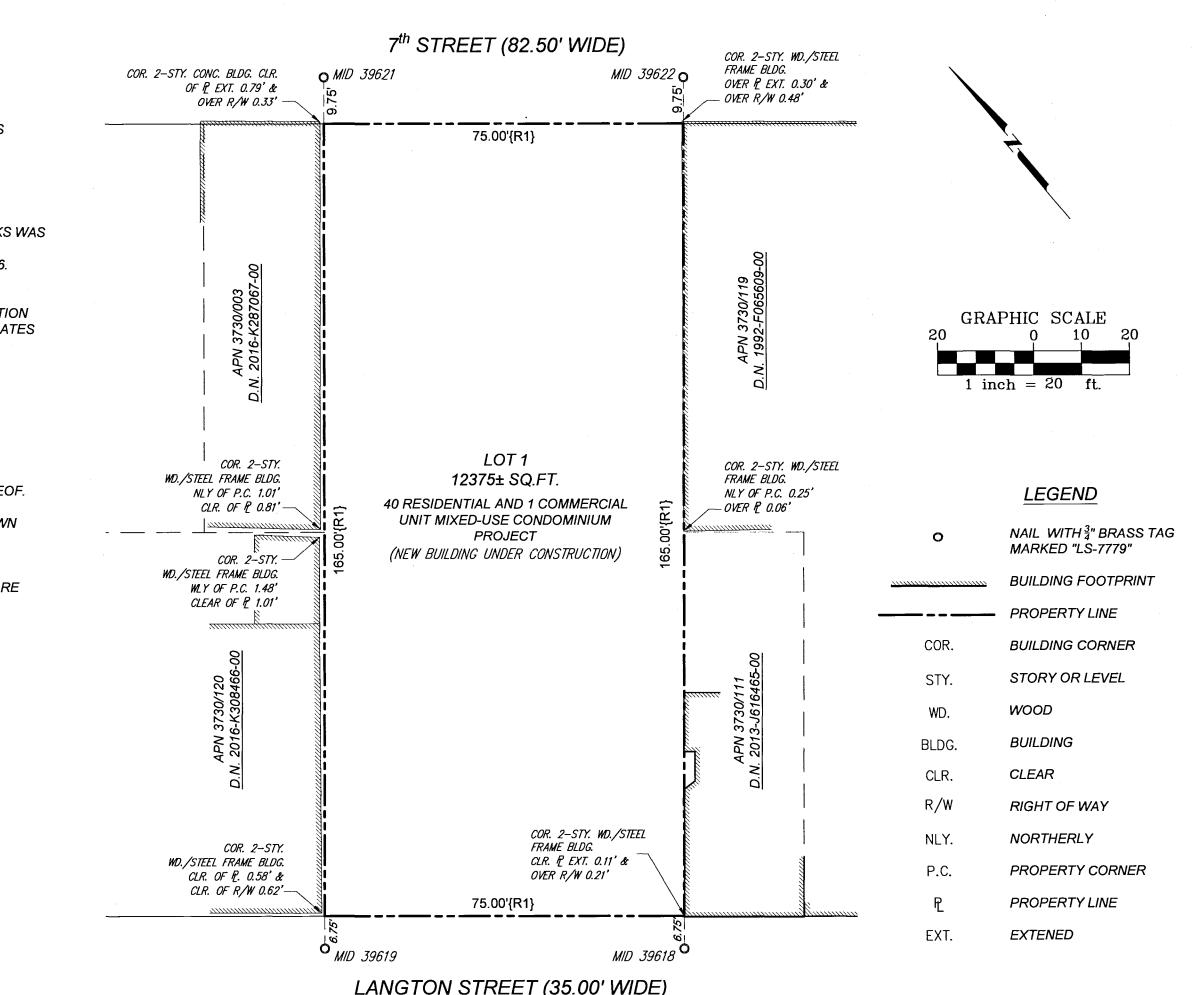
THE PROPOSED ASSESSOR PARCEL NUMBERS SHOWN HEREON ARE FOR INFORMATIONAL USE ONLY AND SHOULD NOT BE RELIED UPON FOR ANY OTHER PURPOSE.

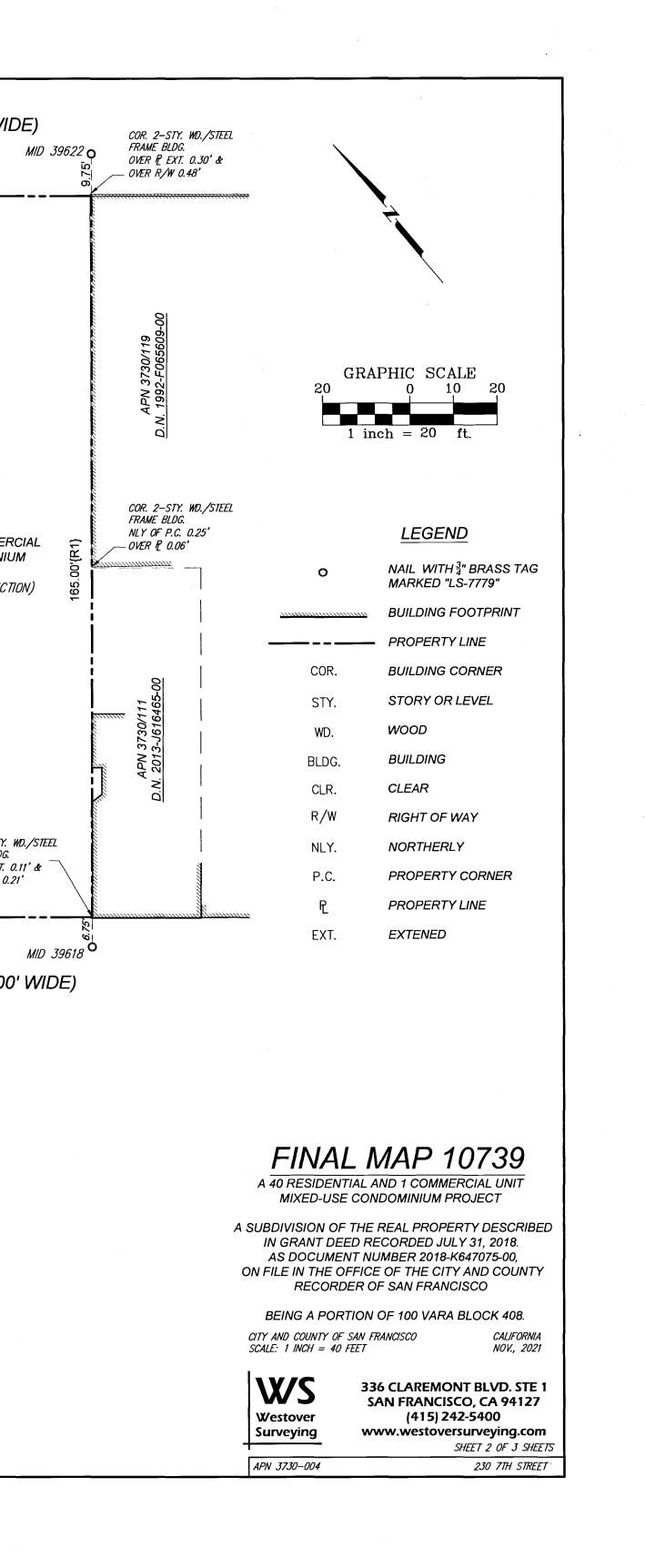
UNIT NO.	PROPOSED ASSESSOR PARCEL NUMBERS
UNIT CU	3730-416
UNITS 101-103	3730-417 THROUGH 3730-419
UNITS 301-308	3730-420 THROUGH 3730-427
UNITS 401-408	3730-428 THROUGH 3730-435
UNITS 501-508	3730-436 THROUGH 3730-443
UNITS 601-608	3730-444 THROUGH 3730-451
UNITS 701-705	3730-452 THROUGH 3730-456

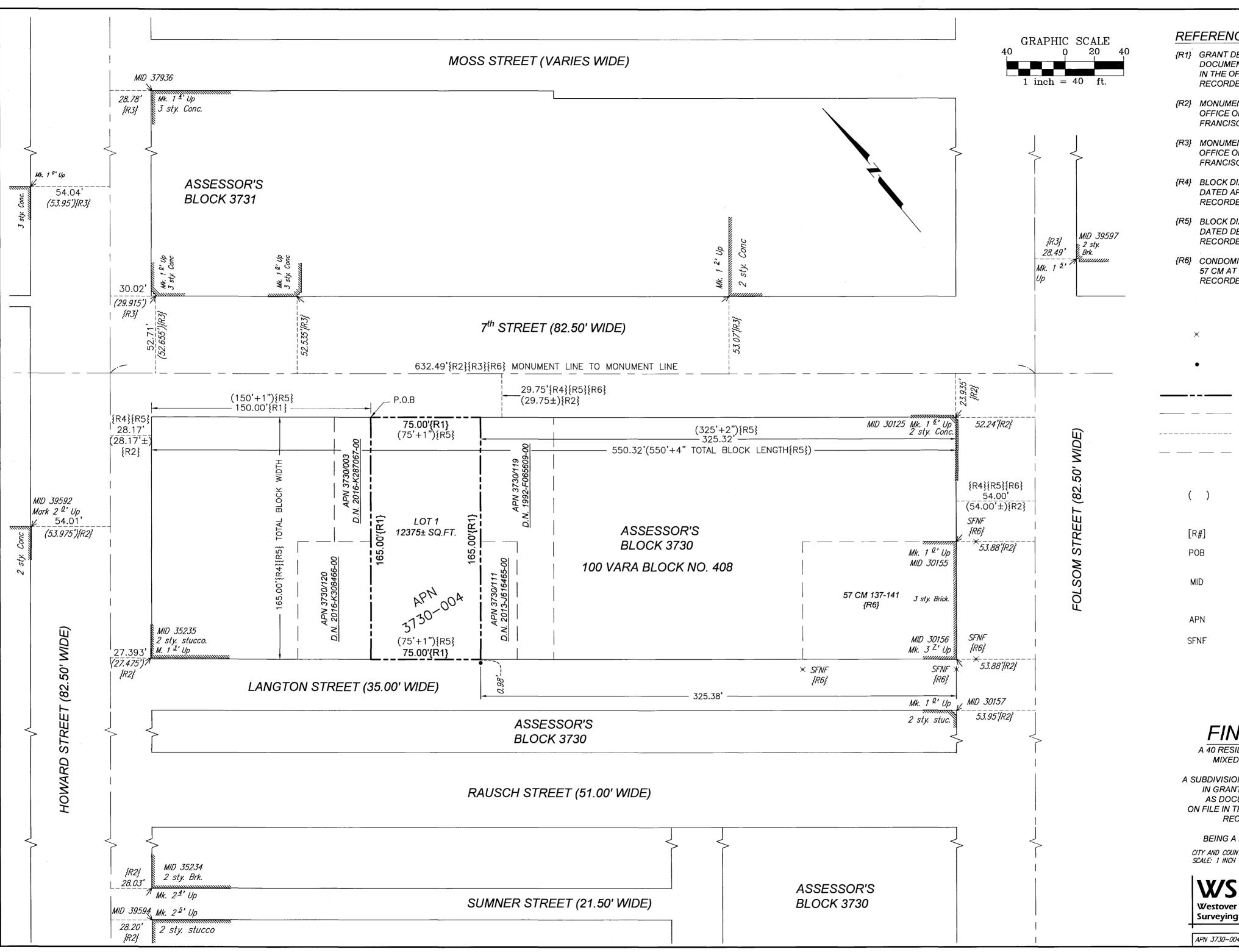
SPECIAL RESTRICTIONS:

THIS FINAL MAP IS SUBJECT TO THE CONDITIONS OF THE FOLLOWING RECORDED DOCUMENTS

- "NOTICE OF SPECIAL RESTRICTIONS UNDER THE PLANNING CODE" RECORDED JANUARY 19, 2018 IN DOCUMENT NO. 2018-K567946-00 IN THE CITY AND COUNTY OF SAN FRANCISCO RECORDER'S OFFICE.
- "NOTICE OF SPECIAL RESTRICTIONS UNDER THE PLANNING CODE" RECORDED SEPTEMBER 21, 2018 IN DOCUMENT NO. 2018-K675583-00 IN THE CITY AND COUNTY OF SAN FRANCISCO RECORDER'S OFFICE.
- "NOTICE OF SPECIAL RESTRICTIONS UNDER THE PLANNING CODE" RECORDED NOVEMBER 25, 2019 IN DOCUMENT NO. 2019-KK861559-00 IN THE CITY AND COUNTY OF SAN FRANCISCO RECORDER'S OFFICE.







REFERENCES:

- {R1} GRANT DEED RECORDED JULY 31, 2018 AS DOCUMENT NUMBER 2018-K647075-00, ON FILE IN THE OFFICE OF THE CITY AND COUNTY RECORDER.
- {R2} MONUMENT MAP NO. 285 ON FILE IN THE OFFICE OF THE CITY AND COUNTY OF SAN FRANCISCO SURVEYOR.
- {R3} MONUMENT MAP NO. 314 ON FILE IN THE OFFICE OF THE CITY AND COUNTY OF SAN FRANCISCO SURVEYOR.
- {R4} BLOCK DIAGRAM OF 100 VARA BLOCK NO. 408 DATED APRIL 26, 1910, ON FILE IN THE RECORDER'S OFFICE OF CCSF.
- {R5} BLOCK DIAGRAM OF 100 VARA BLOCK NO. 408 DATED DEC 15, 1927, ON FILE IN THE RECORDER'S OFFICE OF CCSF.
- {R6} CONDOMINIUM MAP, FILED 10/06/1998 IN BOOK 57 CM AT PAGES 137-141, ON FILE IN THE RECORDER'S OFFICE OF CCSF.

LEGEND

×	NAIL & TAG PER REFERENCE, SEARCHED FOR, NOT FOUND
•	FOUND ≩" BRASS TAG & NAIL "LS 3820", NO RECORD
	PROPERTY LINE
	MONUMENT LINE PER [R2]
	MEASUREMENT TIE LINE
	LOT LINES SHOWN AS REFERENCE ONLY, NOT SURVEYED
()	RECORD MEASUREMENT WHEN DIFFERENT THAN MEASURED ON THIS SURVEY
[R#]	REFERENCE ID
POB	POINT OF BEGINNING PER DEED REFERENCE
MID	MONUMENT IDENTIFICATION PER CITY AND COUNTY OF SAN FRANCISCO DATABASE
APN	ASSESSORS PARCEL NUMBER
SFNF	SEARCHED FOR, NOT FOUND

FINAL MAP 10739

A 40 RESIDENTIAL AND 1 COMMERCIAL UNIT MIXED-USE CONDOMINIUM PROJECT

A SUBDIVISION OF THE REAL PROPERTY DESCRIBED IN GRANT DEED RECORDED JULY 31, 2018. AS DOCUMENT NUMBER 2018-K647075-00, ON FILE IN THE OFFICE OF THE CITY AND COUNTY RECORDER OF SAN FRANCISCO

BEING A PORTION OF 100 VARA BLOCK 408. CITY AND COUNTY OF SAN FRANCISCO SCALE: 1 INCH = 40 FEET CALIFORNIA NOV., 2021

> 336 CLAREMONT BLVD. STE 1 SAN FRANCISCO, CA 94127 (415) 242-5400 www.westoversurveying.com

APN 3730-004

SHEET 3 OF 3 SHEETS 230 7TH STREET

